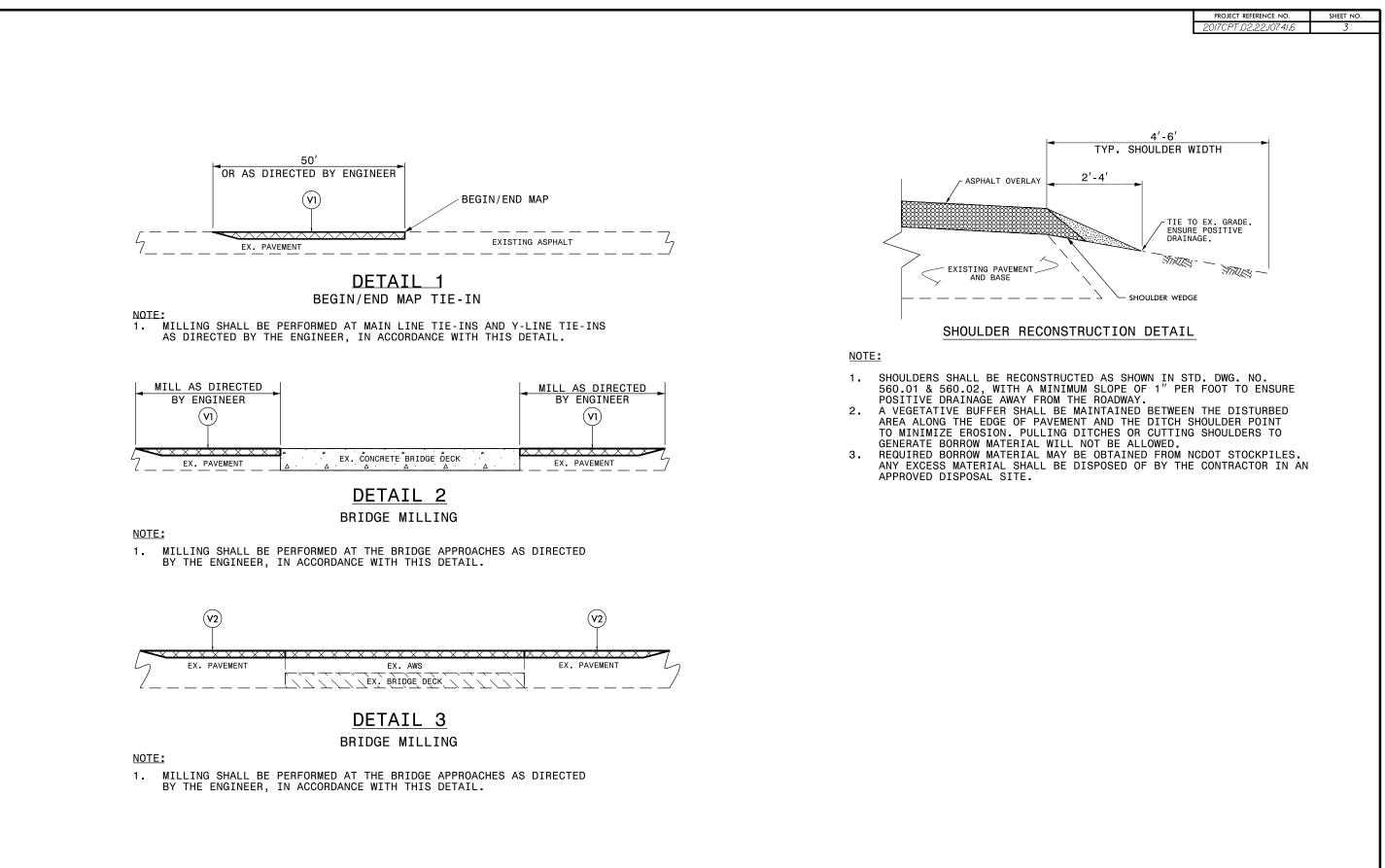
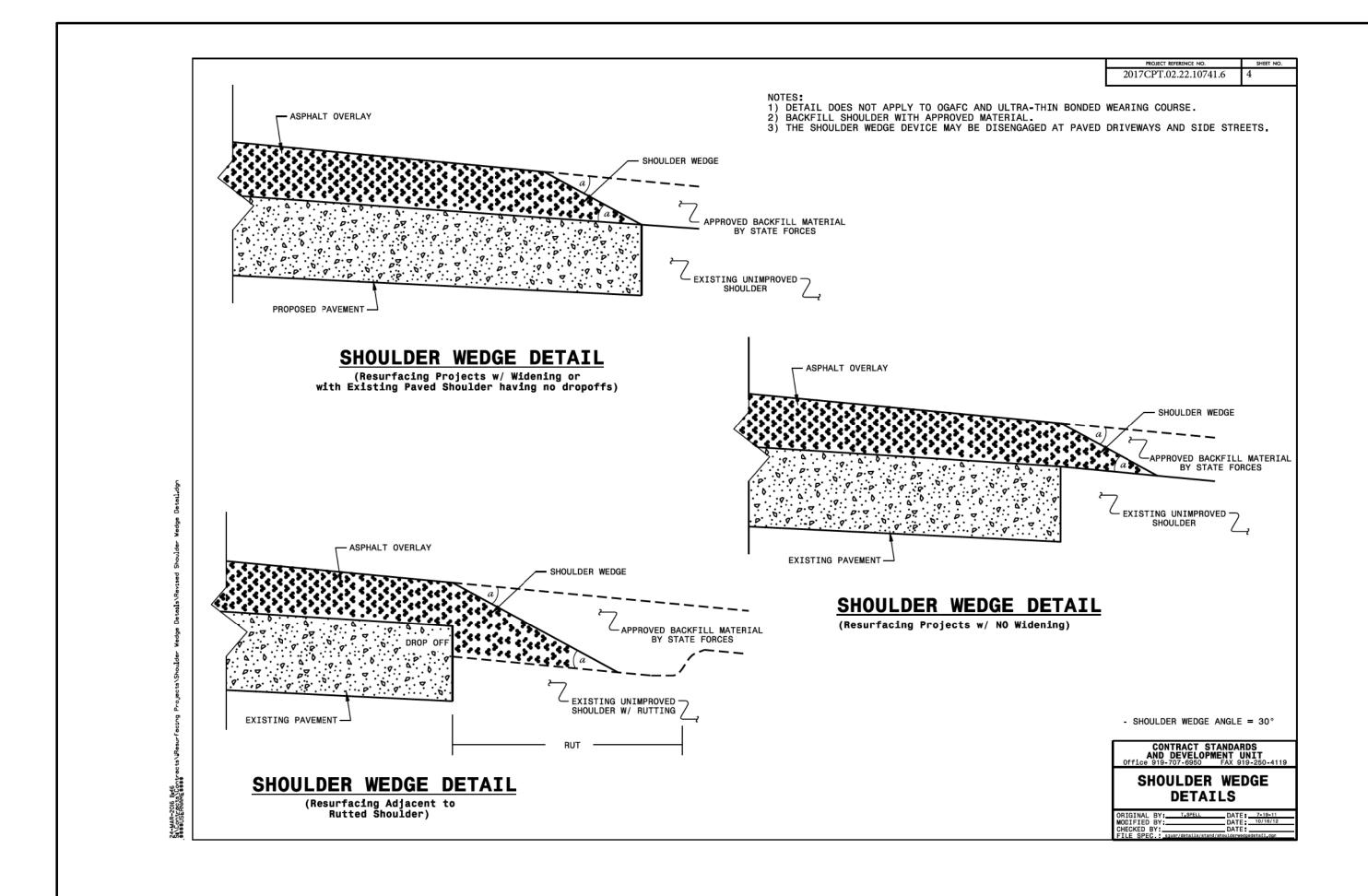
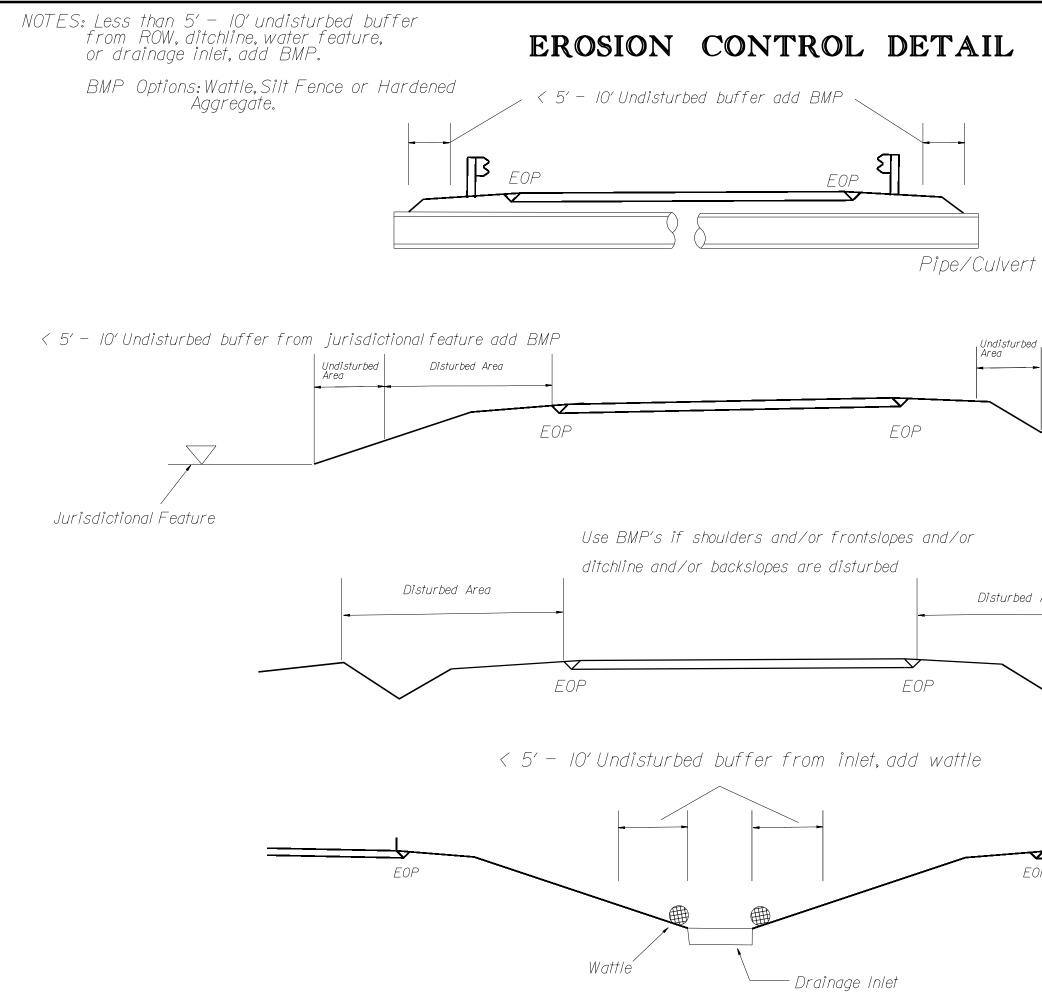


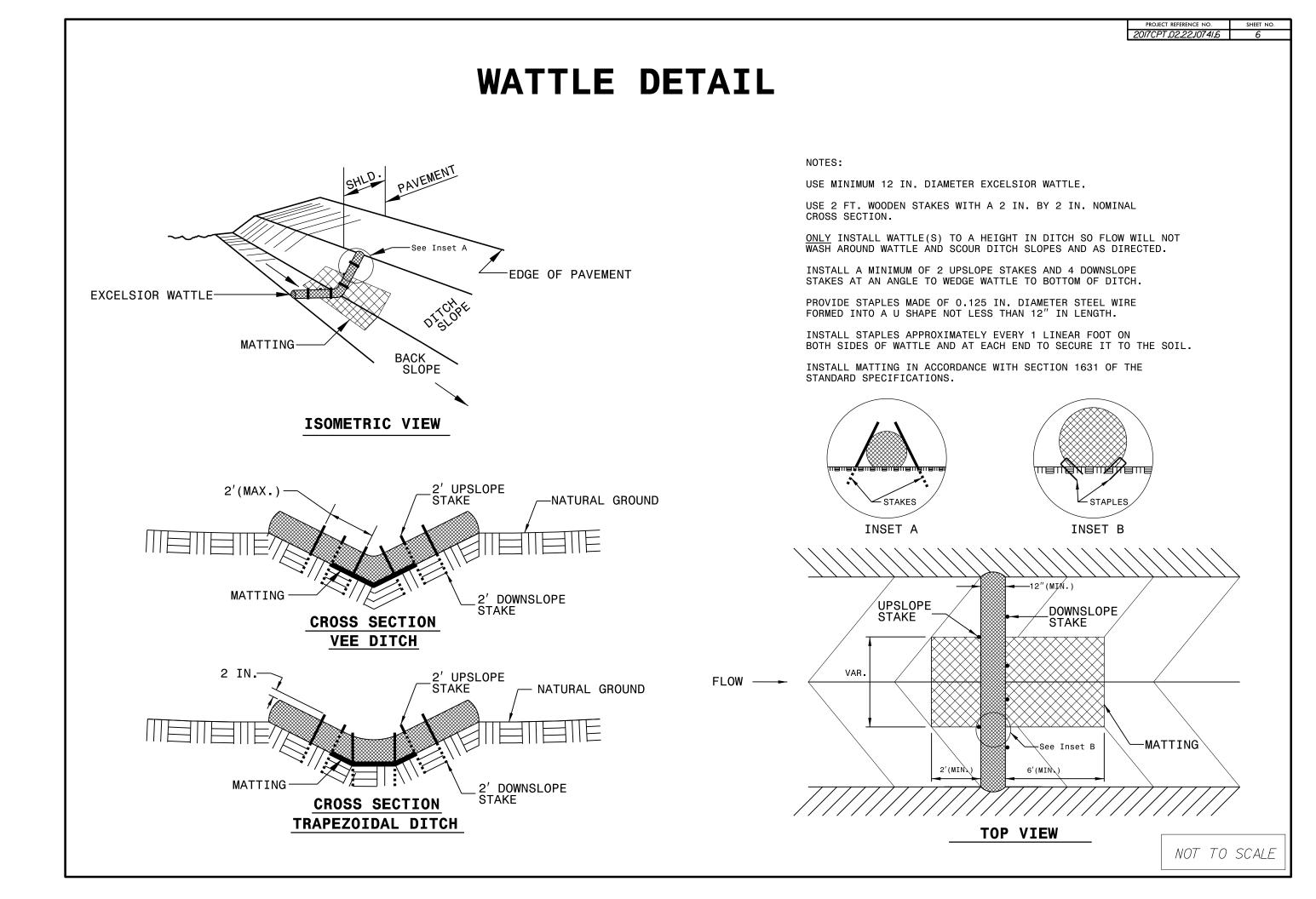
	PROJECT REFERENCE NO.	SHEET NO.
	2017CPT.02.22.10741.6	2
/EMENT SCHEDULE		
ASPHALT CONCRETE SURFACE COU	RSE, TYPE S9.5B,	
OF 168 LBS. PER SQ. YD.		
TION		
FOR THE ENTIRE WIDTH OF THE	ROADWAY.	
INGS NOT TO SCALE		
TINGS NUT TO SCALE		







	PROJECT REFERENCE NO. 2017CPT.02.22,10741,6	sheet no. 5
		<u> </u>
-+		
-†		
< 5′ – IO′ Undisturbed	buffer from	
ed   ditchline, add BMP		
~		
d Area		
-		
$\checkmark$		
-		
×		
EOP		
	NOT TO SCAL	$E \mid$



## SUMMARY OF QUANTITIES

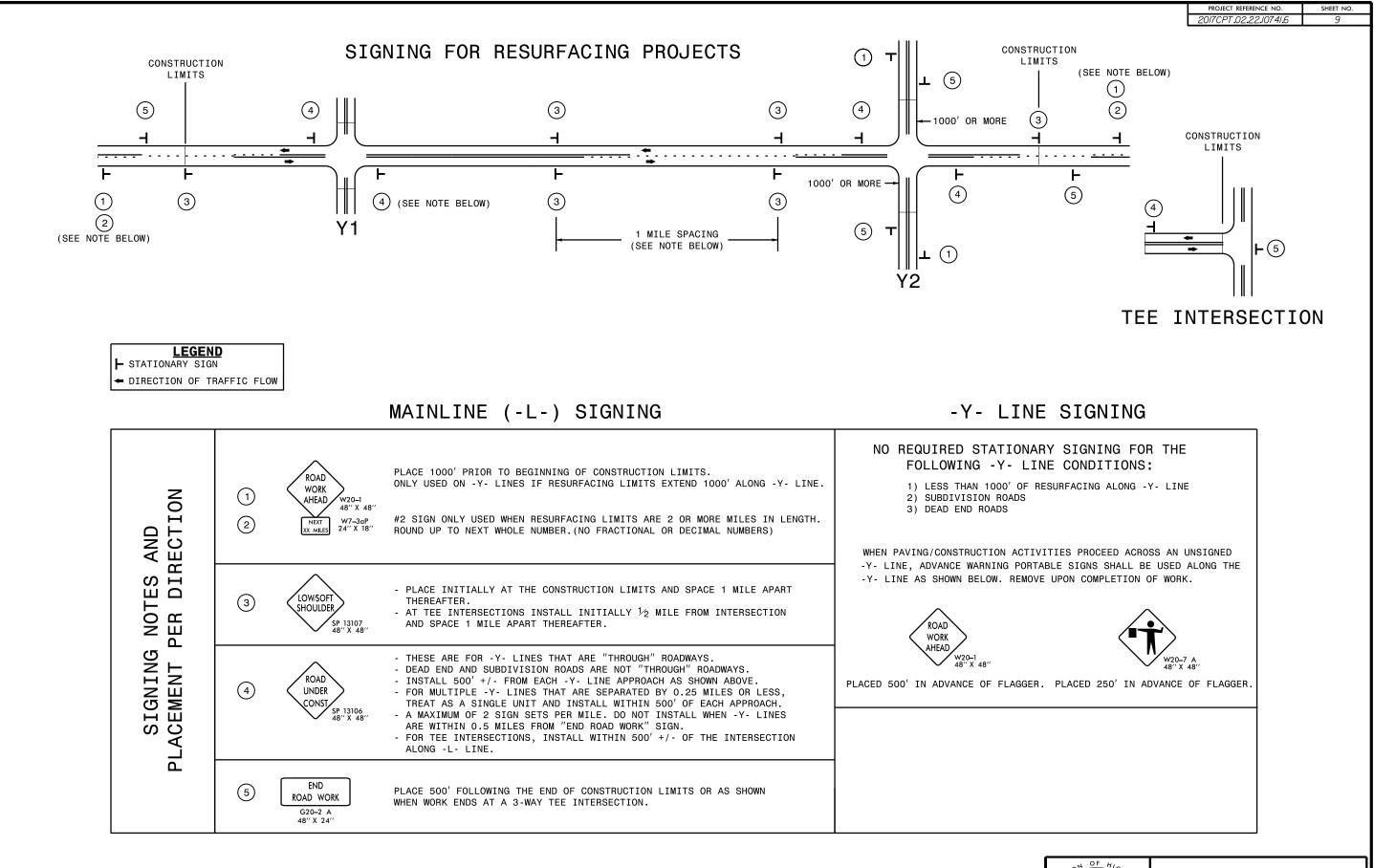
PROJECT	COUNTY	MAP	ROUTE	DESCRIPTION	ТҮР	LANES	LANE	FINAL	WARM MIX	LENGTH	WIDTH	INCIDENTAL	SHOULDER	1½"	INCIDENTAL	SURFACE	ASPHALT	TEMPORARY	WATTLE	SEED &
							TYPE	SURFACE	ASPHALT			STONE BASE	RECONSTRUCTION	MILLING	MILLING	COURSE,	BINDER FOR	SILT FENCE		MULCHING
								TESTING	REQUIRED							S9.5B	PLANT MIX			
								REQUIRED												
NO		NO			NO					МІ	FT	TONS	SMI	SY	SY	TONS	TONS	LF	LF	AC
2017.CPT.02.22.10741.6	Pitt	1	NC-222	FROM NC-43 TO NC-33	1	2	2WU	NO	NO	2.08	20-25	100	4.15	3,400	900	2,826	170	250.00	200.00	2.10
TOTAL FOR	MAP NO.	1								2.08		100	4.15	3,400	900	2,826	170	250.00	200.00	2.10
TOTAL FOR PROJ NO. 2	017.CPT.0	2.22.10	0741.6							2.08		100	4.15	3,400	900	2,826	170	250.00	200.00	2.10
GRAND	TOTAL									2.08		100	4.15	3,400	900	2,826	170	250.00	200.00	2.10

PROJECT REFERENCE NO.	SHEET NO.
2017CPT.02.22.10741.6	7

## THERMOPLASTIC AND PAINT QUANTITIES

										4413000000-E	4457000000-N	468600000-E	4688000000-E	4810	00000-Е	490500000-N
PROJECT	COUNTY	MAP	ROUTE	DESCRIPTION	ТҮР	LANES	LANE	LENGTH	WIDTH	WORK ZONE	TEMPORARY TRAFFIC	4" X 120 M YELLOW	6" X 90 M WHITE	4" WHITE	4" YELLOW PAINT	SNOW PLOWABLE
							TYPE			ADVANCE/GENERAL	CONTROL	THERMO	THERMO	PAINT		MARKERS
										WARNING SIGNING						
NO		NO			NO					SF	LS	LF	LF	LF	LF	EA
2017.CPT.02.22.10741.6	Pitt	1	NC-222	FROM NC-43 TO NC-33.	1	2	2WU	2.08	20-25	242	1.00	13,702	22,338	2,235	1,100	137
ΤΟΤΑΙ	L FOR MAP NO.	1						2.08		242	1	13,702	22,338	2,235	1,100	137
TOTAL FOR PROJ	NO 2017 CPT 0	2 22 10741						2.08		242	1	13,702	22,338	2,235	1,100	137
TOTAL FOR FROM	NO. 2017.CF1.0	2.22.10741													3,335	
e	RAND TOTAL							2.08		242	1	13,702	22,338	2,235	1,100	137
9															3,335	

	PROJECT REFERENCE NO. SHEET NO.
2017CP1.02.2210741.6 8	201711210222107416 8





RESURFACING ADVANCE WARNING SIGNS FOR RURAL AND SUBURBAN 2 LANE ROADWAYS