

Mid-Currituck Bridge Study

Currituck County Comprehensive Transportation Plan
Steering Committee Meeting
March 24, 2010





Topics

- Draft EIS
 - Status
 - Reader-Friendly Format
 - Recommended Alternative
- Purpose and Need
- Detailed Study Alternatives
- Travel Benefits
- Public Involvement Activities
- Schedule
- Questions






DEIS Status

- Signed and at the printer
- Will be available for review at:
- Currituck County Courthouse
- Corolla Library
- Currituck County Public Library
- Dare County Library
- Town of Duck Administrative Building
- Kitty Hawk Town Hall
- North Carolina Department of Transportation Maintenance Yard Office, Maple, North Carolina
- Southern Shores Town Hall
- NCTA web site: https://www.ncdot.gov/projects/mid-currituck-bridge/





Reader-Friendly Format



- 1/2-inch Thick:
 - Normal topics
 - Usual sections
 - Focus on bottom line and findings important to Preferred Alternative selection
 - Full set of technical appendices
 - Format Coordinated and Approved by FHWA headquarters





Technical Reports

On CD and Hard Copy at Public

Review Locations

Statement of Purpose and Need

- Alternatives Screening Report
- Air Quality Technical Report
- Community Impact Assessment Technical Report
- Essential Fish Habitat Technical Report
- Historical Architecture Resources
 Reports and Supplemental Materials
 - Historic Architectural Resources Report
 - Historic Architectural Resources Report Addendum
 - Historic Architectural Resources Supplemental Materials
- Indirect and Cumulative Effects Technical Report
- Natural Resources Technical Report






MID-CURRITUCK BRIDGE STUDY

Technical Reports

- Other Physical Features Technical Report
 - Energy
 - Accelerated Sea Level Rise Resulting From Climate Change
 - Visual Quality
 - Hazardous Materials and Underground Storage Tanks
 - Floodplains
- Phase I Terrestrial and Underwater Archaeological Background Study
- Stakeholder Involvement for Draft Environmental Impact Statement Technical Report
- Traffic Noise Technical Report
- 2035 Traffic Alternatives Report
- Public Hearing Maps







Purpose and Need

- Substantially improve traffic flow
- Substantially reduce travel time
- Substantially reduce hurricane evacuation times from the Outer Banks

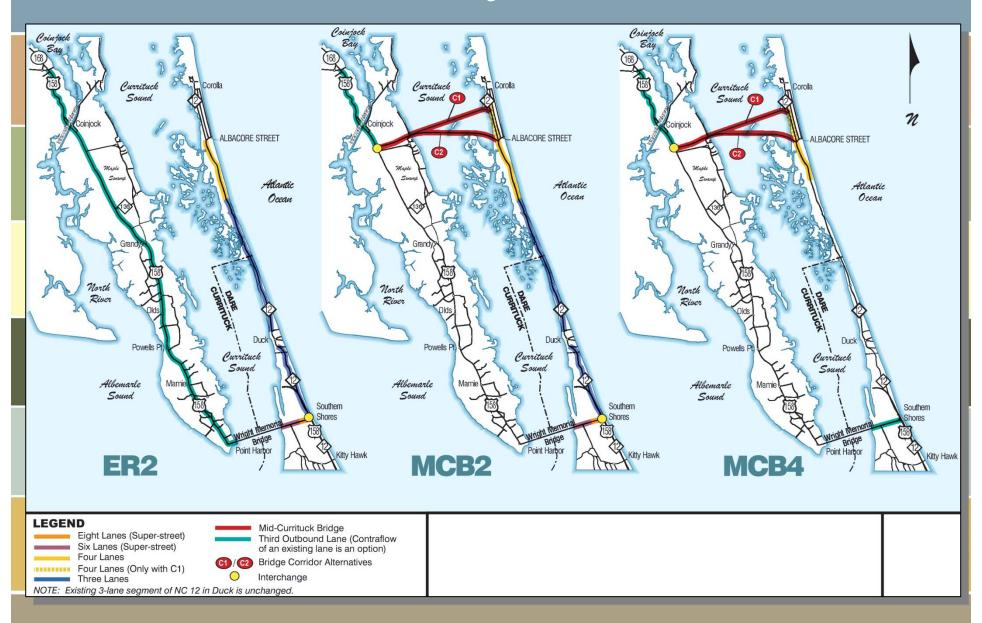




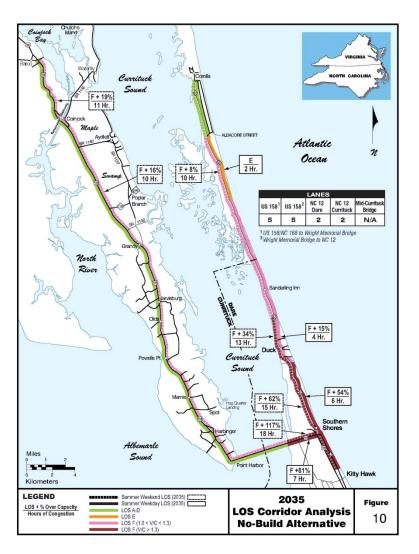


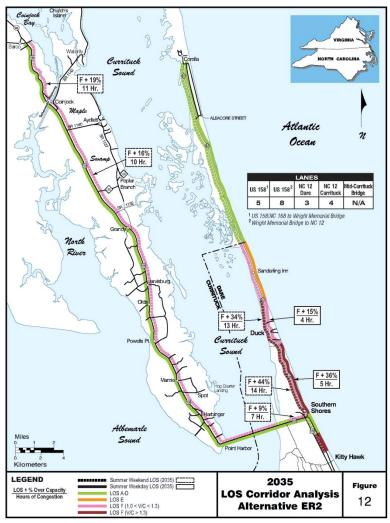


Detailed Study Alternatives

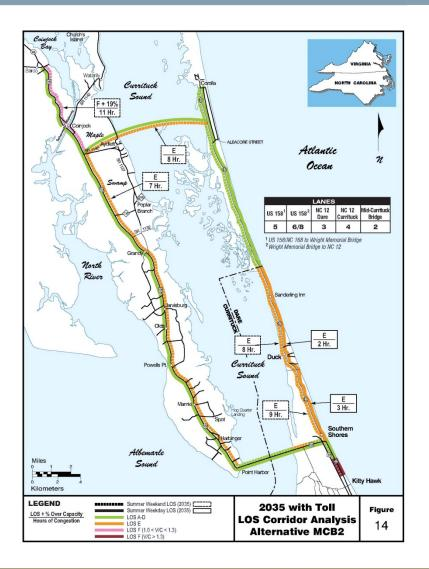


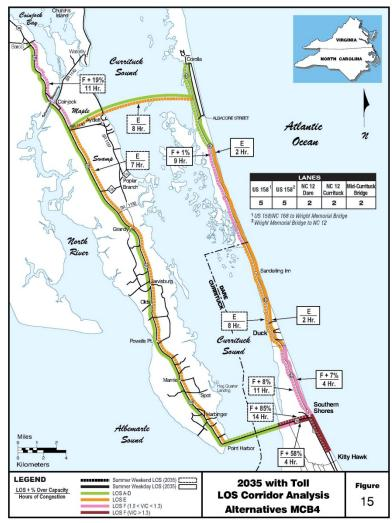
Travel Benefits





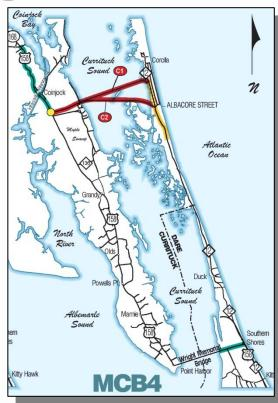
Travel Benefits





Recommended Alternative

- MCB4 Presented as "Recommended Alternative" in the Draft EIS
- No Recommendation On:
 - Bridge Corridor (C1 or C2)
 - Maple Swamp Crossing (Option A or B)
 - Hurricane Strategy
 (Third Outbound Lane or Center Lane Reversal)







Public Involvement

Public Hearings

Ramada Plaza Nags Head Beach (May 18)

 Outer Banks Center for Wildlife Education (May 19)

Currituck County Center (May 20)

Elected Officials Meetings





Schedule

DEIS: Completed

Public Hearings: May 2010

Preferred Alternative/LEDPA: August 2010

FEIS: September 2010

ROD: December 2010

Open to Traffic: 2015

(first full year)





Questions

Project Hotline: 1-800-961-5465 or midcurrituck@ncturnpike.org



