

Division 2

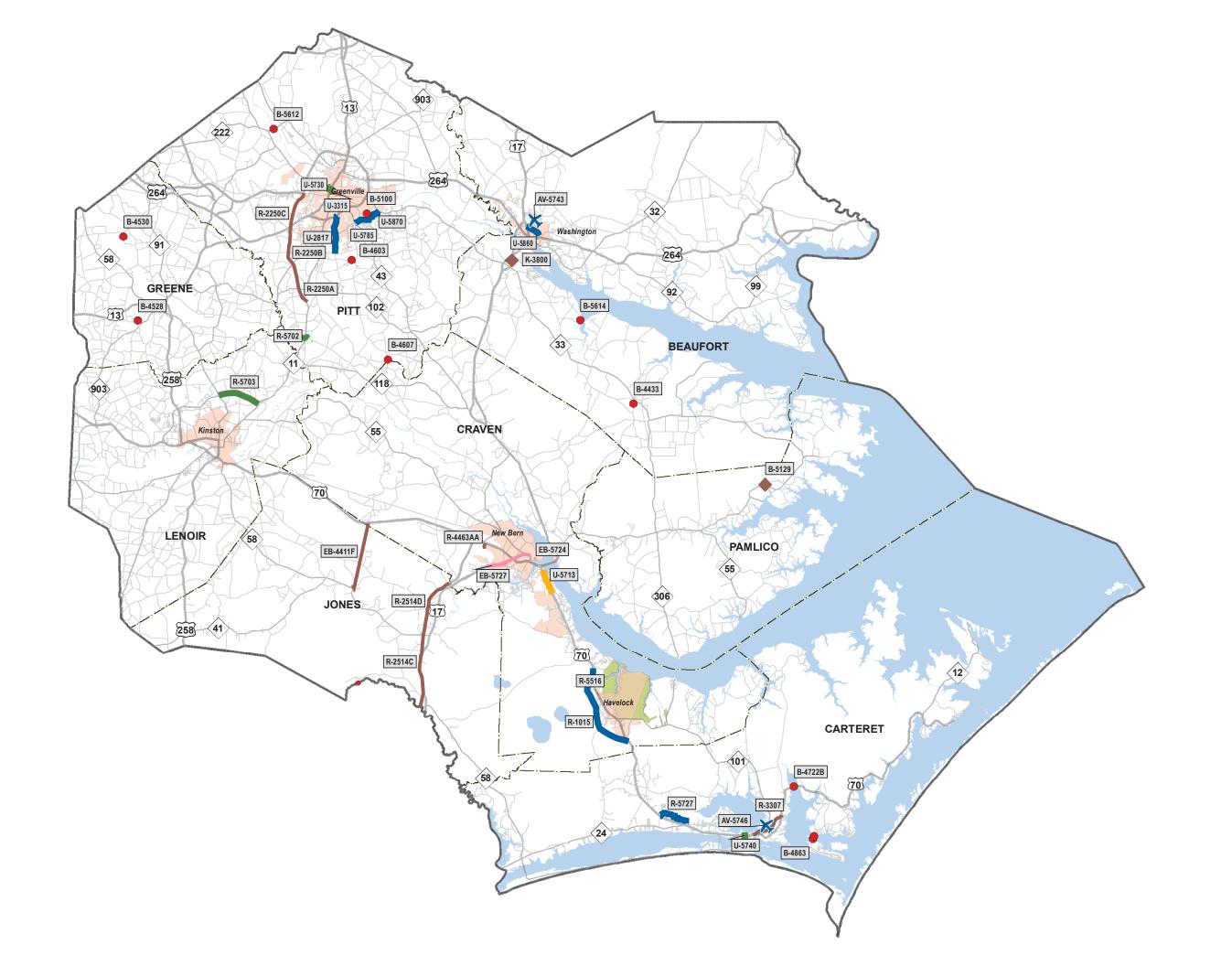
Beaufort Carteret

Craven Greene

Jones

Lenoir

Pamlico Pitt




DRAFT STIP FY 2015-2025 STI Projects

DIVISION 2



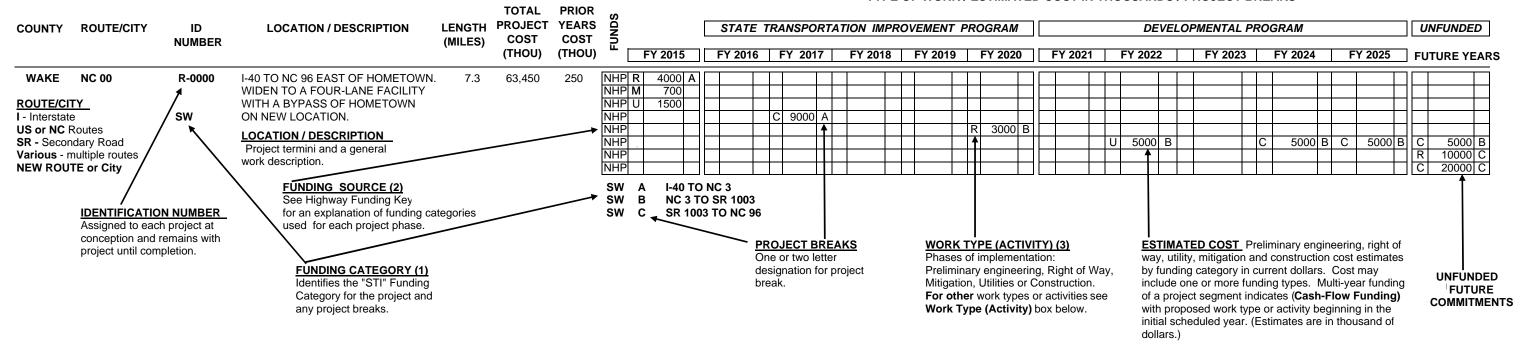
* Note: Reflects 108 of the Major Transition Projects

Note: FY 2015 projects represent major projects not let as of November 2014



DIVISION 00 HIGHWAY PROGRAM

TYPE OF WORK / ESTIMATED COST IN THOUSANDS / PROJECT BREAKS



(1) FUNDING CATEGORY

DIV - Division

EX - Exempt

HF - State Dollars (Non-STI)

REG - Regional

SW - Statewide

TRN -Transition Project FED - Federal Rail Funds FLPI - Federal Lands Program (Indian Reservation Roads)

HFB - Highway Fund Bridge Replacement Program

DP - Discretionary or Demonstration

HP - Federal-Aid High Priority

CMAQ - Congestion Mitigation

ER - Emergency Relief Funds

HRRR - High Risk Rural Roads

HSIP - Highway Safety Improvement Program

L - Local

NHP - National Highway Performance Program

(2) FUNDING KEY FOR HIGHWAY FUNDING SOURCES

APD - Appalachian Development **NHPB** - National Highway Performance Program (Bridge) BOND (R) - Revenue Bond

NHPIM - National Highway Performance Program (Interstate Maintenance)

O - Others

RR - Rail-Highway Safety

S (M) - State Match

SRTS - Safe Routes to School

STP - Surface Transportation Program

STPDA - Surface Transportation Program - Direct Attributable STPEB - Surface Transportation Program, Enhancements (Bike)

STPON - Surface Transportation Program Bridge (On System Bridge)

STPOFF -Surface Transportation Program (Off System Bridge)

T - State Highway Trust Funds

TAP - Transportation Alternatives Program

(3) WORK TYPE (ACTIVITY)

A - Acquisition

C - Construction

CG - Construction (GARVEE)

F - Feasibility Study

G - Grading and Structures

I - Implementation

L - Landscaping

M - Mitigation

O - Operations **P** - Paving

PE - Preliminary Engineering

R - Right of Way

RG - Right of Way (GARVEE)

S - Structure **U** - Utilities

DIVIDION					TOTAL	PRIOR					TYPE OF WO	ORK / ESTIMATE	D COST IN THO	USANDS /	PROJECT E	BREAKS			
		ID			PROJ COST	YEARS			STATE TI	RANSPORTATIOI	V PROGRAM				DEVEL	LOPMENTAL P	ROGRAM		UNFUNDED
COUNTY	ROUTE/CITY	NUMBER	R LOCATION / DESCRIPTION	LENGTH		(THOU) FUNDS	FY 2015	FY 2016	FY 2017	FY 2018	FY 2019	FY 2020	FY 2	021	FY 2022	FY 2023	FY 2024	FY 2025	FUTURE YEARS
RURA BEAUFORT	AL PROJECTS US 17 (WASHINGTON BYPASS)	R-2510*	SOUTH OF SR 1127 (POSSUM TRACK ROAD) TO NORTH OF NC 171. FOUR LANE DIVIDED FREEWAY, SOME NEW LOCATION.		332470	330962 NHP	RG 377 C	RG 377 C	RG 377 C	RG 377 C] 🗆 🗆
						B TRN C	SOUTH OF SR 114 US 17 NORTH OF	19 (PRICE ROAD) To	O US 17 NORTH OF ROAD) TO NORTH	H OF SR 1149 (PRIC F SR 1509 (SPRING F OF NC 171 - COMI	S ROAD) - COMP								
						SECTION C	, GARVEE BOND F	UNDING \$3.4 MILLI	ON; RIGHT OF WA	Y - PAYBACK FY 2	007 - FY 2018								
<u>URBA</u> BEAUFORT	N PROJECTS SR 1306 (15TH STREET)	U-5860 DIV	US 17 BUSINESS (CAROLINA AVENUE) TO BROWN STREET. WIDEN TO MULTI-LANES.	1.8	16200	T T T							R 588			C 9609			
	RAL BRIDGE PROJECTS																		
BEAUFORT	US 17	B-5302 HF	REPLACE BRIDGE NO. 3 OVER NORFOLK SOUTHERN RAILROAD.		6640	150 HFB HFB			R 590		C 5900]
BEAUFORT	US 264	B-5300 HF	REPLACE BRIDGE NO. 55 OVER PANTEGO CREEK.		1397	100 HFB HFB HFB	R 150 U 47		C 1100										
BEAUFORT	US 264	B-4414 HF	REPLACE BRIDGE NO. 43 OVER PUNGO CREEK.		2804	4 HFB HFB				R 250	C 2550		$\exists \blacksquare$						<u> </u>
BEAUFORT	NC 33	B-5620	REPLACE BRIDGE NO. 30 OVER CAMPBELL CREEK.		1321	HFB HFB HFB							3 ==	R	120	C 1200]
		HF				НГВ			1 1 1		1 1 1					C 1200			.] [
BEAUFORT	NC 33	B-5413 HF	REPLACE BRIDGE NO. 20 OVER SMITH CREEK.		1651	HFB HFB HFB				R 150 M 1	C 1500								
BEAUFORT	SR 1112 (MOUTH OF THE CREEK ROAD)	B-5614 DIV	REPLACE BRIDGE NO. 9 OVER BLOUNTS CREEK.		6701	STPOFF STPOFF											R 319	C 3191	C 3191
BEAUFORT	SR 1136 (GRAY ROAD)	B-4425 HF	REPLACE BRIDGE NO. 69 OVER BRANCH OF CHOCOWINITY CREEK.	=	1220	65 HFB HFB				R 105	C 1050] ====
BEAUFORT	SR 1422 (MARKET STREET)	B-4427	REPLACE BRIDGE NO. 6 OVER BIG SWAMP.		1287	22 HFB HFB				R 115	C 1150] ====
BEAUFORT	SR 1742 (POST ROAD)	HF B-4430 HF	REPLACE BRIDGE NO. 135 OVER BATH CREEK.		1297	32 HFB HFB				R 115	C 1150] ====
BEAUFORT	SR 1932 (DURHAM CREEK ROAD)	B-4433	REPLACE BRIDGE NO. 40 OVER HORSEPEN SWAMP.		1013	23 STPOFF STPOFF					R 90	C 300	C 30	00 C	300] ===
		DIV																	_

DIVISION 2					TOTAL	PRI∩R				TYPE OF	WORK / ESTIMATE	D COST IN THO	OUSANDS / PR	OJECT BRE	AKS			
		ID			PROJ	YEARS		STATE	TRANSPORTATIO	ON PROGRAM	1			DEVELOF	PMENTAL PRO	OGRAM		UNFUNDED
COUNTY	ROUTE/CITY	ID Numbe	R LOCATION / DESCRIPTION	LENGTH	COST (THOU)	(THOU) FUNDS FY 2015	FY 2016	FY 2017	FY 2018	FY 2019	9 FY 2020	FY 2	021 FY	2022	FY 2023	FY 2024	FY 2025	FUTURE YEARS
FEDER BEAUFORT	AL BRIDGE PROJECTS SR 1932 (DURHAM CREEK ROAD)	B-4709 HF	REPLACE BRIDGE NO. 14 OVER BRANCH OI DURHAM CREEK.	F	1101	1 HFB HFB				R 100	C 1000							
BEAUFORT	SR 1949 (LABOR CAMP ROAD)	B-5618 HF	REPLACE BRIDGE NO. 315 OVER DURHAM CREEK.		1845	HFB HFB							R	170	1675			
BEAUFORT CARTERET CRAVEN GREENE JONES LENOIR PAMLICO PITT	VARIOUS	BD-5102	DIVISION 2 PURCHASE ORDER CONTRACT BRIDGE REPLACEMENT PROJECTS AT SELECTED LOCATIONS.		11042	9042 STPOFF R 200 STPOFF C 1800												
		DIV																
MITICA	ATION PROJECTS					PART UNDER CONSTRUCTION	ON - BRIDGE PURC	CHASE ORDER CO	NTRACT (BPOC)									
BEAUFORT CARTERET CRAVEN GREENE JONES LENOIR PAMLICO PITT	VARIOUS	EE-4902	ECOSYSTEMS ENHANCEMENT PROGRAM FOR DIVISION 2 PROJECT MITIGATION.		1106	1106												
						IN PROGRESS												
HAZAR BEAUFORT	SR 1306 (15TH STREET)	W-5008 TRN	US 17 BUSINESS (CAROLINA AVENUE) TO PEARCE STREET IN WASHINGTON. WIDEN TO FOUR LANE DIVIDED FACILITY WITH MEDIAN.	0.64	2585	335 HSIP C 2250	D CONTRACT (PRO											
BEAUFORT	VARIOUS	W-5202	DIVISION 2 RUMBLE STRIPS, GUARDRAIL,		6368	DIVISION PURCHASE ORDER	K CONTRACT (DPC	JC)										
CARTERET CRAVEN GREENE JONES LENOIR PAMLICO PITT			SAFETY AND LIGHTING IMPROVEMENTS AT SELECTED LOCATIONS.															
						DIVISION PURCHASE ORDEI	S CONTRACT (DDC)C) - IN PROGRES	s									
						DIVISION I UNCHASE UNDER	CONTINUE (DEC	Joj - INT ROURLS										

DIVISION 2					TOTAL	PRI∩R					TY	PE OF W	ORK / ES	TIMATED	COST IN	I THOUS	ANDS / F	ROJEC	T BREAK	(S					
		ID			PROJ	YEARS		S	TATE TR	PANSPORTA	TION PRO	OGRAM			1			DE	/ELOPM	ENTAL PI	ROGRAM			UNF	FUNDED
COUNTY	ROUTE/CITY	ID Number	R LOCATION / DESCRIPTION	LENGTH	COST (THOU)	(THOU) FUNDS FY 2015	F	Y 2016 FY	2017	FY 2018	3	FY 2019	F	Y 2020		FY 2021	F	Y 2022	F	Y 2023	FY 2	2024	FY 2025	FUTUF	RE YEA
	NCEMENT (CALL PROJECTS)								1									1				1			
ALAMANCE BEAUFORT	VARIOUS	E-5501	FREEDOM ROADS. INSTALL INTERACTIVE WAYSIDE SIGNAGE FOR DESIGNATED SITES	S.	224	STPE C 96 O C 128	\vdash	- 		++			+		┥┝┥				++		++			$\dashv \vdash \vdash$	-+
BRUNSWICK				.		0 0 120			I .	1 1			1 1					<u> </u>							
BUNCOMBE																									
CAMDEN																									
CHOWAN																									
CRAVEN DARE																									
DURHAM																									
EDGECOMBE																									
GUILFORD																									
HALIFAX																									
LENOIR																									
PASQUOTANK WASHINGTON																									
WAYNE																									
		TRN																							
ROAD	OSIDE ENVIRONMENTAL PROJE	CTS (RES	T AREA)			_																			
BEAUFORT	US 17	K-3800	ACQUIRE RIGHT OF WAY AND RELOCATE		6725	6725																			
		TRN	REST AREA AT NEW LOCATION WITH MUNICIPAL WATER AND SEWER																						
			AVAILABLE. (COORDINATE WITH R-2510B).																						
						UNDER CONSTRUCTION																			
RURA	AL PROJECTS																								
CARTERET	US 70	R-3307	GALLANT'S CHANNEL BRIDGE, FOUR LANES AT RADIO ISLAND TO US 70 NORTH OF	S 2.2	115512	115512																			
		TRN	BEAUFORT NEAR SR 1429 (OLGA ROAD).																						
			MULTI-LANES, PART ON NEW LOCATION.																						
						UNDER CONSTRUCTION																			
CARTERET	SR 1176	R-5727	SR 1738 (BRIDGES STREET) TO SR 1147 (MCCABE ROAD). WIDEN EXISTING	3	44220	T	\vdash	-+++							$\downarrow \vdash \downarrow$		R	5491	R	5491	++			$\dashv \vdash \vdash$	\longrightarrow
	(BRIDGES STREET		ROADWAY AND CONSTRUCT PART ON NEW	1		 	H						+++		$\dashv \vdash \vdash$		U	1318			++		C 10640	C	21280
	EXTENSION)	DIV	LOCATION.			·			•	1 1			1 1					ı			-11		0 .00.0		2.200
		DIV																							
URBA	AN PROJECTS																								
CARTERET	US 70	U-5740	MOREHEAD CITY TO BEAUFORT	0.7	60081	NHP											R	2242							
	(ARENDELL STREET)		CAUSEWAY. WIDEN AND IMPROVE			NHP							\perp		\perp		U	269				2400	0 10100		10100
		REG	NEWPORT RIVER BRIDGE.			NHP															C 19	9190	C 19190		19190
		KLO													_										
	IBILITY STUDIES																								
CARTERET	US 70	FS-1002A	MOREHEAD CITY TO THE BEAUFORT CAUSEWAY. WIDEN TO MULTI-LANES.																						
			ONOSEWIT: WIDEN TO MOETI ENNES.			FEASIBILITY STUDY IN PROG	RESS																		
FEDE	RAL BRIDGE PROJECTS					TENOISIEITT OTOST INT NOC	, KLOO								_										
CARTERET	US 70	B-4722	REPLACE BRIDGE NO. 33 OVER NORTH		15150	2850 NHPB C 12300 B									\Box									\square \square	
		REG	RIVER AND REPAIRS TO EXISTING STRUCTURE TO SERVE AS DETOUR.			A REQUIRED REPA	IRS NEC	ESSARY FOR EXISTI	NG STRU	CTURE TO SE	RVE AS TI	HE DETOL	IR ROUTE	FOR B-472	2B - COM	IPLETE									
			S SOTONE TO SERVE AS DETOON.			REG B REPLACEMENT C								/-											
CARTERET	SR 1335	B-4863	REPLACE LIFT SPAN ON BRIDGE NO. 73 ANI	n	26100	100 T		l R	2200	TT		П	тт		7	Т	Т	ı	11		T			$\neg \vdash$	$\overline{}$
OMNIENEI	(ISLAND ROAD)	D-7003	BRIDGE NO. 96 OVER THE STRAITS AT	•	20100	T							С	7933	С	7933	С	7934	世		土上			╛╚	
	()	DIV	HARKERS ISLAND.												. —									<u> </u>	

						PRIOR							TYPE OF	WORK	/ ESTIMA	TED COS	ST IN THO	DUSANI	S / PROJ	ECT BRE	AKS					
		ID			PROJ	YEARS COST			5	STATE TRA	ANSPORTA	ATION P	ROGRAN	Л					L	DEVELOR	MENTAL P	ROGRAM				UNFUNDED
COUNTY	ROUTE/CITY	NUMBER	LOCATION / DESCRIPTION	LENGTH	(THOU)	(THOU) FUNDS	FY 2015	FY 201	6 FY	/ 2017	FY 201	18	FY 201	9	FY 2020)	FY 2	021	FY 202	22	FY 2023	FY 2	.024	FY 20)25	FUTURE YEAR
	RAL BRIDGE PROJECTS	DD 5400			44040	on to CTDOFF	DI 000																			
BEAUFORT CARTERET CRAVEN GREENE JONES LENOIR	VARIOUS	RD-9102	DIVISION 2 PURCHASE ORDER CONTRACT BRIDGE REPLACEMENT PROJECTS AT SELECTED LOCATIONS.		11042	9042 STPOFF STPOFF			+ + +			+ +		1 1							 	<u> </u>				
PAMLICO PITT		DIV																								
						DADT HNDI	ER CONSTRUCTIO	M DDIDCE DU	IDCHASE ODI	DED CONTR	MCT (DDOC)	2)														
MITIG	ATION PROJECTS					PARTUNDI	ER CUNSTRUCTIO	IN - BRIDGE PU	IKCHASE UKL	DER CONTR	ACT (BPOC	·)														
BEAUFORT CARTERET CRAVEN GREENE JONES LENOIR PAMLICO PITT	VARIOUS	EE-4902	ECOSYSTEMS ENHANCEMENT PROGRAM FOR DIVISION 2 PROJECT MITIGATION.		1106	1106																				
						IN PROGRE	SS																			
HAZAI	RD ELIMINATION PROJECTS					IIV ROOK																				
CARTERET	US 70	W-5319 TRN	WEST OF WILLIS ROAD TO BANKS STREET. CONSTRUCT A RAISED MEDIAN.		1926	HSIP	C 1926																			
CARTERET	SR 1124 (NINE FOOT ROAD)	W-4700	SR 1140 (ROBERTS ROAD) TO WEST OF SR 1127 (MASON TOWN ROAD). WIDEN TO 24 FEET.	3.5	1457	1457																				
							REPLACE BRIDG SR 1140 (ROBER)						MPLETE													
BEAUFORT CARTERET CRAVEN GREENE JONES LENOIR PAMLICO PITT	VARIOUS	W-5202	DIVISION 2 RUMBLE STRIPS, GUARDRAIL, SAFETY AND LIGHTING IMPROVEMENTS AT SELECTED LOCATIONS.		6368	6368																				
						DIVISION P	URCHASE ORDER	CONTRACT (D	POC) - IN PRO	OGRESS																
	SIDE ENVIRONMENTAL PROJ																									
CARTERET DARE HYDE	NC 12/US 70	S-5501	IMPLEMENTATION OF WAYSHOWING AND VISITOR ORIENTATION.		201	201																				
		EX																								
	NO 40/1/0 70	0.5500				IN PROGRE				1				1 1			1				1	1 1	ı	1 1		
CARTERET DARE HYDE	NC 12/US 70	S-5502	OUTER BANKS SCENIC BYWAY WAYSIDES AND INTERPRETIVE SIGNS.		212	DP	C 212					1 1		1 1		<u> </u>				1 1						
		TRN																								
RURA	L PROJECTS																									
CRAVEN JONES	US 17 (NEW BERN BYPASS)	R-2301*	US 17 SOUTH OF NEW BERN TO US 17 NORTH OF NEW BERN. FOUR LANE DIVIDED FREEWAY ON NEW LOCATION.	16.1 D	250166	T T TRN A	US 17 SOUTH OF US 70 TO US 17 N		US 70 - CON	3713 A MPLETE	CG 3713	3 A C	G 3713	3 A (G 3713	A										R 15800 B C 146000 B

SECTION A, GARVEE BOND FUNDING \$33.9 MILLION; PAYBACK FY 2009-2020

					TOTAL	PRIOR					TYPE OF V	VORK / ESTIMATED	COST IN	N THOUSAN	DS / PROJECT E	BREAKS			
		ID				YEARS			STATE 1	RANSPORTATIO	ON PROGRAM		1		DEVE	LOPMENTAL PR	OGRAM		UNFUNDED
COUNTY	ROUTE/CITY	NUMBER	R LOCATION / DESCRIPTION	LENGTH		(THOU) FUNDS	FY 2015	FY 2016	FY 2017	FY 2018	FY 2019	FY 2020		FY 2021	FY 2022	FY 2023	FY 2024	FY 2025	FUTURE YEARS
RURA CRAVEN	AL PROJECTS US 70	R-5516	SLOCUMB ROAD AT CHERRY POINT MILITARY BASE. CONSTRUCT INTERCHANGE.		23272	NHP	R 5000 C 17600 U 322												
		TRN																	
CRAVEN	US 70 (HAVELOCK BYPASS)	R-1015*	NORTH OF PINE GROVE TO NORTH OF CARTERET COUNTY LINE. CONSTRUCT MULTI-LANE FACILITY ON NEW LOCATION.	10.1	210811	10941 NHP NHP NHP S(M)		R 11425 U 845		CG 12300 CG 10000	CG 12300 CG 10000	CG 12300 CG 10000	CG CG	12300 10000	CG 12300	CG 12300	CG 12300	CG 12300	CG 49200
		DIV																	
CRAVEN	NC 43 CONNECTOR	R-4463	NC 43/NC 55 TO US 17 IN NEW BERN. CONSTRUCT ROUTE ON NEW LOCATION WITH INTERCHANGE AT US 70.	4.2	71768	56393 T T T	C 4000 AA												R 1275 A C 10100 A
							US 17 TO SOUTH (SOUTH OF US 70												
						В	US 70 TO NC 43/N	C 55 - COMPLETE											
LIRBA	AN PROJECTS					PLANNING/E	DESIGN IN PROGR	ESS											
CRAVEN STATE	US 70	U-5713	NEUSE RIVER BRIDGE TO GRANTHAM ROAD. UPGRADE ROADWAY TO FREEWAY.	2.5	66000	NHP NHP NHP							R U		R 12500	C 13333	C 13333	C 13334	
		SW																	
FEDE CRAVEN	SR 1232 (CICERO RIGGS	B-4483	REPLACE BRIDGE NO. 66 OVER CREEK.		1505	20 HFB HFB				R 135	C 1350								
	ROAD)	HF																	
CRAVEN	SR 1464	B-5617	REPLACE BRIDGE NO. 41 OVER SWIFT		1790	HFB						<u> </u>	, ,		R 165		1 1		
CRAVEN	(PUGHTOWN ROAD)	HF	CREEK.		1790	HFB							╛世		K 103	C 1625			
CRAVEN	SR 1470 (MAPLE CYPRESS ROAD)	B-4484 HF	REPLACE BRIDGE NO. 138 OVER NEUSE RIVER, AND BRIDGE NO. 139 OVER NEUSE RIVER OVERFLOW.		9200	400 HFB HFB			R 800	C 8000			3 🗏						
CRAVEN	SR 1621 (HILLS NECK ROAD)	B-4485 HF	REPLACE BRIDGE NO. 26 OVER BEAVER DAM SWAMP.		1018	28 HFB HFB					R 90	C 900							
CRAVEN	SR 1715 (BLADES ROAD)	B-4487 HF	REPLACE BRIDGE NO. 2 OVER FORK CLUBFOOT CREEK.		1609	14 HFB HFB			R 145	C 1450									
BEAUFORT CARTERET CRAVEN GREENE JONES LENOIR	VARIOUS	BD-5102	DIVISION 2 PURCHASE ORDER CONTRACT BRIDGE REPLACEMENT PROJECTS AT SELECTED LOCATIONS.		11042	9042 STPOFF STPOFF							3 🖯						
PAMLICO PITT																			
		DIV																	
						PART UNDE	R CONSTRUCTIO	N - BRIDGE PURCHA	SE ORDER CON	TRACT (BPOC)			_						

						PRIOR					TYPE OF WO	RK/ESTIMATED	COST IN THOUSA	NDS / PROJECT	BREAKS			
		ID				YEARS COST			STATE TH	RANSPORTATIO	N PROGRAM			DEVL	LOPMENTAL PI	ROGRAM		UNFUNDED
COUNTY	ROUTE/CITY	NUMBER	R LOCATION / DESCRIPTION	LENGTH	(THOU)	(THOU) FUNDS	FY 2015	FY 2016	FY 2017	FY 2018	FY 2019	FY 2020	FY 2021	FY 2022	FY 2023	FY 2024	FY 2025	FUTURE YEARS
	ATION PROJECTS							<u> </u>										
BEAUFORT	VARIOUS	EE-4902	ECOSYSTEMS ENHANCEMENT PROGRAM FOR DIVISION 2 PROJECT MITIGATION.		1106	1106												
CARTERET CRAVEN			TON BIVISION 21 NOSEST WITHOUTHOUT.															
GREENE																		
JONES																		
LENOIR																		
PAMLICO PITT																		
FILL																		
						IN PROG	RESS											_
	RD ELIMINATION PROJECTS																	
BEAUFORT CARTERET	VARIOUS	W-5202	DIVISION 2 RUMBLE STRIPS, GUARDRAIL, SAFETY AND LIGHTING IMPROVEMENTS AT		6368	6368												
CRAVEN			SELECTED LOCATIONS.															
GREENE																		
JONES																		
LENOIR																		
PAMLICO PITT																		
FILL																		
						50,000			»,									
FNHA	NCEMENT (CALL PROJECTS	3)				DIVISION	PURCHASE ORDER	R CONTRACT (DPOC	;) - IN PROGRESS				_					
ALAMANCE	VARIOUS	E-5501	FREEDOM ROADS. INSTALL INTERACTIVE		224	STPE	C 96											
BEAUFORT			WAYSIDE SIGNAGE FOR DESIGNATED SITES.	i.		0	C 128											
BRUNSWICK																		
BUNCOMBE																		
CAMDEN CHOWAN																		
CRAVEN																		
DARE																		
DURHAM																		
EDGECOMBE																		
GUILFORD																		
HALIFAX LENOIR																		
PASQUOTANK																		
WASHINGTON																		
WAYNE																		
		TRN						·										
	SIDE ENVIRONMENTAL PRO			_		F7F												
CRAVEN	US 70	K-5101	REST AREA RENOVATIONS - BUILDINGS AND GROUNDS. ENCLOSE LOBBY AND ADD ADA		5/5	575												
		TRN	COMPLIANT FAMILY RESTROOM.															
						UNDER (CONSTRUCTION											
	RAL BRIDGE PROJECTS	.	PEN 405 PRINCE NO. 31 2112			, luen		1	 		I DI col		, <u>, , , , , , , , , , , , , , , , , , </u>	 		 		
GREENE	SR 1140	B-4527	REPLACE BRIDGE NO. 26 OVER BEAR CREEK.		997	6 HFB HFB	++ +	┨┝┼	++-+	++-+	R 90 M 1	++-+	┨┞┼┼	++-+	++-+	++-+	++-+	┥┠┼╌┼┤
	(OAKDALE ROAD) SR 1705					HFB		1 🗀			IVI I	C 900	<u> </u>				11	<u> </u>
	(HOOD SWAMP														-			
	ROAD)																	
	,	HF																
GREENE	SR 1149	B-4528	REPLACE BRIDGE NO. 25 OVER TYSON		1598	3 STPOFF		1 	 	 	T T	R 145	1 	 	T 1 T	 	 	,
JILLINL	(WARRENTOWN	D-4320	MARSH.		1370	STPOFF		1 🗀 🕂				143	C 1450					<u> </u>
	ROAD)					<u> </u>		- <u> </u>										
	*	DIV																
								<u> </u>										

						PRIOR					TYPE OF WOI	RK / ESTIMATED (COST IN THOUSAN	IDS / PROJECT E	BREAKS			
		ID				YEARS			STATE TH	RANSPORTATION	PROGRAM			DEVE	LOPMENTAL PR	OGRAM		UNFUNDED
COUNTY	ROUTE/CITY	NUMBER	R LOCATION / DESCRIPTION	LENGTH		(THOU) FUNDS	FY 2015	FY 2016	FY 2017	FY 2018	FY 2019	FY 2020	FY 2021	FY 2022	FY 2023	FY 2024	FY 2025	FUTURE YEARS
	RAL BRIDGE PROJECTS	D 4755	DEDLACE DDIDGE NO. /E OVED ADDLETOR	-	/2/	43/												
GREENE	SR 1215 (APPLE TREE ROAD)	B-4755	REPLACE BRIDGE NO. 65 OVER APPLETRE SWAMP.	.E.	636	636												
	· ·,	DIV																
							ONSTRUCTION											
GREENE	SR 1222 (BEAMAN OLD	B-4530	REPLACE BRIDGE NO. 13 OVER BEAMAN RUN.		994	4 STPOFF STPOFF						R 90	C 900					
	CREEK ROAD)																	<u> </u>
		DIV																
GREENE	SR 1253	B-5112	REPLACE BRIDGE NO. 72 OVER APPLETRE	E	640	640												
	(LINDELL ROAD)		SWAMP.	_														
		DIV																
BEAUFORT	VARIOUS	BD-5102	DIVISION 2 PURCHASE ORDER CONTRACT		11042		ONSTRUCTION: FUN	IDING THROUGH B-4	1755		<u> </u>		i 				<u> </u>	
CARTERET	VAIGOUS	DD-3102	BRIDGE REPLACEMENT PROJECTS AT		11042	STPOFF												
CRAVEN			SELECTED LOCATIONS.															
GREENE JONES																		
LENOIR																		
PAMLICO PITT																		
		DIV																
						DADTIINI	NED CONSTRUCTION	N DDIDGE DIIDGUA	SE ODDED CONT	DACT (DDOC)								
MITIG	ATION PROJECTS					PAKTUNI	DER CONSTRUCTION	N - DRIDGE PUKCHA	ISL UKDEK CUNI	MACI (DPUC)								
BEAUFORT	VARIOUS	EE-4902	ECOSYSTEMS ENHANCEMENT PROGRAM FOR DIVISION 2 PROJECT MITIGATION.		1106	1106												
CARTERET CRAVEN			I OK DIVISION Z PKOJEC I MITIGATION.															
GREENE																		
JONES LENOIR																		
PAMLICO																		
PITT																		
						IN PROGR	RESS											
HAZA	RD ELIMINATION PROJECTS																	
GREENE	US 258	W-5329	NORTH OF SR 1117 (FRED HARRISON ROAL TO SOUTH OF SR 1101 (BROWNTOWN	D)	429	429												
		TRN	ROAD). WIDEN TO PROVIDE A LEFT TURN LANE.															
			LANL.			UNDER CO	ONSTRUCTION											
BEAUFORT	VARIOUS	W-5202	DIVISION 2 RUMBLE STRIPS, GUARDRAIL,		6368													
CARTERET			SAFETY AND LIGHTING IMPROVEMENTS AT SELECTED LOCATIONS.	Т														
CRAVEN GREENE																		
JONES																		
LENOIR PAMLICO																		
PITT																		
						DIVISION	PURCHASE ORDER	CONTRACT (DPOC)	- IN PROGRESS				. <u></u>					
	L PROJECTS	D 00044	LIC 17 COUTLI OF NEW PERMITS US 15	4/4	050411	(0004 AUT		00 2740 4	00 2740 4	00 2740 4	00 2740	00 2740 4	_ 					
CRAVEN JONES	US 17 (NEW BERN BYPASS)	R-2301*	US 17 SOUTH OF NEW BERN TO US 17 NORTH OF NEW BERN. FOUR LANE DIVIDE	16.1 ED	250166	69801 NHP T		CG 3713 A	CG 3713 A	CG 3713 A	CG 3713 A	CG 3713 A						R 15800 B
	(FREEWAY ON NEW LOCATION.			T												C 146000 B
							US 17 SOUTH OF I US 70 TO US 17 NO											
										/ 2000 2020								
						SECTION	A, GARVEE BOND F	UINIU \$33.9 MILLI	UN; PAYBACK FY	2009-2020			·					

Marie						TOTAL						TTPE OF W	URK / ESTIMATED (LOST IN THOUSA	INDS / PROJECT	DKEANS			
March Marc			ID							STATE TR	ANSPORTATIO	N PROGRAM			DEVE	LOPMENTAL PR	ROGRAM		UNFUNDED
10 10 10 10 10 10 10 10	COUNTY	ROUTE/CITY		LOCATION / DESCRIPTION	LENGTH			FY 2015	FY 2016	FY 2017	FY 2018	FY 2019	FY 2020	FY 2021	FY 2022	FY 2023	FY 2024	FY 2025	FUTURE YEARS
Second Process Seco																			
The Control of Contr		US 17	R-2514*	NEW BERN BYPASS. WIDEN TO MULTI- LANES WITH BYPASSES OF BELGRADE, MAYSVILLE AND POLLOCKSVILLE ON NEW	22.1	214808	T C T A M TRN B SO TRN C NO	L 16150 C 25033 D ULTI-LANE SECT OUTH OF BELGRA ORTH OF MAYSV	C 16150 C C 25033 D ION NORTH OF JAI ADE TO NORTH OF	C 25034 D CKSONVILLE TO S MAYSVILLE - RIG TNC 58 - RIGHT O	OUTH OF BELGRA GHT OF WAY IN PE F WAY IN PROGR	OGRESS ESS	E						
March Marc							PLANNING/DE	SIGN IN PROGRE	ESS										
MARINEST VARDISC PROSECUT PROJECT PR																			
MARIAN M	JONES					1494							R 135	C 1350					
MINION PROJECTS PART	CARTERET CRAVEN	VARIOUS		BRIDGE REPLACEMENT PROJECTS AT		11042													
PART MARCE PROJECTS PROJE	JONES LENOIR PAMLICO																		
MINIATION PROJECTS			DIV																
MINIATION PROJECTS							PART UNDER	CONSTRUCTION	- BRIDGE PURCHA	ASE ORDER CONTI	RACT (BPOC)								
CARTERI	MITIGA	ATION PROJECTS					.,		DINID DE L'ORGER	ion on bent don't	(5. 00)								
HAZARO ELIMINATION PROJECTS CARTENET CARVEN CARTENET CRAVEN GELEDOR PAULICO PITT RURAL PROJECTS LENOIR US 70 WAYNE (GOLDSBORO BYPASS) ENGINEEMEN ON NEW LOCATION. ENGINEEMEN ON NEW LOCATION. ENGINEEMEN ON NEW LOCATION. ENGINEEMEN ON NEW LOCATION. 205 344088 332763 WHE ST OF RCSPI IN WAYNE COUNTY TO LENOIR COUNTY. FOUR LAME DWIDED FREEWAY ON NEW LOCATION. ENGINEEMEN ON NEW LOCATION. END COUNTY FOUR LAME DWIDED FREEWAY ON NEW LOCATION. END COUNTY FOUR LAME DWIDED FREEWAY ON NEW LOCATION. END COUNTY FOUR LAME DWIDED FREEWAY ON NEW LOCATION. END COUNTY FOUR CARLED FOR EAST OF SR 1350 (SALEM CHURCH ROAD) - UNDER CONSTRUCTION BE AS AST OF SR 1350 (SALEM CHURCH ROAD) - UNDER CONSTRUCTION WHEN COUNTY FOUR CARLED FOR EAST OF SR 1350 (SALEM CHURCH ROAD) - UNDER CONSTRUCTION WHEN COUNTY FOUR CARLED FOR EAST OF SR 1350 (SALEM CHURCH ROAD) - UNDER CONSTRUCTION WHELMENTATION OF INTELLICENT TRANSPORTATION SYSTEMS (ITS) WHELMENTATION OF INTELLICENT TRANSPORTATION SYSTEMS (ITS)	CARTERET CRAVEN GREENE JONES LENOIR PAMLICO	VARIOUS	EE-4902			1106	1106												
HAZARO ELIMINATION PROJECTS CARTENET CARVEN CARTENET CRAVEN GELEDOR PAULICO PITT RURAL PROJECTS LENOIR US 70 WAYNE (GOLDSBORO BYPASS) ENGINEEMEN ON NEW LOCATION. ENGINEEMEN ON NEW LOCATION. ENGINEEMEN ON NEW LOCATION. ENGINEEMEN ON NEW LOCATION. 205 344088 332763 WHE ST OF RCSPI IN WAYNE COUNTY TO LENOIR COUNTY. FOUR LAME DWIDED FREEWAY ON NEW LOCATION. ENGINEEMEN ON NEW LOCATION. END COUNTY FOUR LAME DWIDED FREEWAY ON NEW LOCATION. END COUNTY FOUR LAME DWIDED FREEWAY ON NEW LOCATION. END COUNTY FOUR LAME DWIDED FREEWAY ON NEW LOCATION. END COUNTY FOUR CARLED FOR EAST OF SR 1350 (SALEM CHURCH ROAD) - UNDER CONSTRUCTION BE AS AST OF SR 1350 (SALEM CHURCH ROAD) - UNDER CONSTRUCTION WHEN COUNTY FOUR CARLED FOR EAST OF SR 1350 (SALEM CHURCH ROAD) - UNDER CONSTRUCTION WHEN COUNTY FOUR CARLED FOR EAST OF SR 1350 (SALEM CHURCH ROAD) - UNDER CONSTRUCTION WHELMENTATION OF INTELLICENT TRANSPORTATION SYSTEMS (ITS) WHELMENTATION OF INTELLICENT TRANSPORTATION SYSTEMS (ITS)							IN PROGRESS	;											
BEALFORT VARIOUS CARTERET CRAVEN GREENE JOINS A UNIBLE STRIPS, GLIARDBAIL, SELECTED LOCATIONS. SELECTED LOCATIONS. 6388 6388 6388 1 Selected Locations. SELECTED LOCATIONS.	HAZAR	RD ELIMINATION PROJECTS					IN I ROOKES	,											
RURAL PROJECTS LENOIR US 70 R-2554* WEST OF NC 581 IN WAYNE COUNTY TO EAST OF SR 1323 (PROMISE LAND ROAD) IN LENOIR COUNTY. FOUR LANE DIVIDED FREEWAY ON NEW LOCATION. TRN A WEST OF NC 18125 (PROMISE LAND ROAD) IN LENOIR COUNTY. FOUR LANE DIVIDED FREEWAY ON NEW LOCATION. TRN A WEST OF NC 581 TO EAST OF SR 1300 (SALEM CHURCH ROAD) TO EAST OF SR 1556 (WAYNE MEMORIAL DRIVE) - COMPLETE TRN BB EAST OF SR 1300 (SALEM CHURCH ROAD) TO EAST OF SR 15714 (CREEK ROAD) - UNDER CONSTRUCTION TRN C WEST OF NC 18123 (PROMISE LAND ROAD) - UNDER CONSTRUCTION TRN C WEST OF SR 1714 (CREEK ROAD) - UNDER CONSTRUCTION TRN D IMPLEMENTATION OF INTELLIGENT TRANSPORTATION SYSTEMS (ITS)	BEAUFORT CARTERET CRAVEN GREENE JONES LENOIR PAMLICO		W-5202	SAFETY AND LIGHTING IMPROVEMENTS AT		6368	6368												
RURAL PROJECTS LENOIR US 70 R-2554* WEST OF NC 581 IN WAYNE COUNTY TO EAST OF SR 1323 (PROMISE LAND ROAD) IN LENOIR COUNTY. FOUR LANE DIVIDED FREEWAY ON NEW LOCATION. TRN A WEST OF NC 18125 (PROMISE LAND ROAD) IN LENOIR COUNTY. FOUR LANE DIVIDED FREEWAY ON NEW LOCATION. TRN A WEST OF NC 581 TO EAST OF SR 1300 (SALEM CHURCH ROAD) TO EAST OF SR 1556 (WAYNE MEMORIAL DRIVE) - COMPLETE TRN BB EAST OF SR 1300 (SALEM CHURCH ROAD) TO EAST OF SR 15714 (CREEK ROAD) - UNDER CONSTRUCTION TRN C WEST OF NC 18123 (PROMISE LAND ROAD) - UNDER CONSTRUCTION TRN C WEST OF SR 1714 (CREEK ROAD) - UNDER CONSTRUCTION TRN D IMPLEMENTATION OF INTELLIGENT TRANSPORTATION SYSTEMS (ITS)							DIVISION PUR	CHASE ORDER (CONTRACT (DPOC)	- IN PROGRESS									
BA EAST OF SR 1300 (SALEM CHURCH ROAD) TO EAST OF SR 1556 (WAYNE MEMORIAL DRIVE) - COMPLETE TRN BB EAST OF SR 1556 (WAYNE MEMORIAL DRIVE) TO WEST OF SR 1714 (CREEK ROAD) - UNDER CONSTRUCTION TRN C WEST OF SR 1714 (CREEK ROAD) TO EAST OF SR 1323 (PROMISE LAND ROAD) - UNDER CONSTRUCTION TRN D IMPLEMENTATION OF INTELLIGENT TRANSPORTATION SYSTEMS (ITS)	LENOIR	US 70 (GOLDSBORO	R-2554*	EAST OF SR 1323 (PROMISE LAND ROAD) IN LENOIR COUNTY. FOUR LANE DIVIDED		364068	332763 NHP NHP C	1125 D	CG 7545 BA	CG 7545 BA									
UNDER CONSTRUCTION - SECTION BA - GARVEE BOND FUNDING \$68.8 MILLION; PAYBACK FY 2008 - FY 2019; PLANNING/DESIGN IN PROGRESS							BA EA TRN BB EA TRN C W	AST OF SR 1300 (AST OF SR 1556 (EST OF SR 1714	SALEM CHURCH R WAYNE MEMORIA (CREEK ROAD) TO	OAD) TO EAST OF L DRIVE) TO WEST EAST OF SR 1323	SR 1556 (WAYNE OF SR 1714 (CRE (PROMISE LAND	MEMORIAL DRI EK ROAD) - UN	VE) - COMPLETE DER CONSTRUCTION						
							UNDER CONS	TRUCTION - SEC	TION BA - GARVEE	BOND FUNDING \$	668.8 MILLION; PA	YBACK FY 2008	3 - FY 2019; PLANNING	G/DESIGN IN PROGE	RESS				

TYPE OF WORK / ESTIMATED COST IN THOUSANDS / PROJECT BREAKS

DIVISION 2					TOTAL PRIO)R							TYPE OF	WORK	/ ESTIMATE	D COST	IN THOUSA	NDS / PROJEC	T BREAKS				
		ID			PROJ YEAR	RS				STATE	TRANSPOR	RTATION	PROGRAN	И				DE	VELOPMENTA	L PROGRAM	1		UNFUNDEL
COUNTY	ROUTE/CITY	NUMBER	R LOCATION / DESCRIPTION	LENGTH	(THOU) (THOU		FY 2015	F	Y 2016	FY 2017	FY 2	2018	FY 201	9	FY 2020		FY 2021	FY 2022	FY 20	23 FY	2024	FY 2025	FUTURE YE
RURA LENOIR	L PROJECTS NC 148 (HARVEY PARKWAY)	R-5703 REG	NC 58 TO NC 11. CONSTRUCT MULTI-LANE FACILITY ON NEW LOCATION.	4.2	62858	T T												R 5332 U 640		C 2	8443	C 28443	
FFASI	BILITY STUDIES																						·
LENOIR	US 70	FS-1502A	US 70 AND US 258 (QUEEN STREET). CONSTRUCT OVERPASS WITH SQUARE LOOP DESIGN.	0																			
DUPLIN LENOIR	NC 241	FS-1202A	SR 1115 (BOB STROUD ROAD) TO NC 24. WIDEN NC 241 TO MULTI-LANES WITH IMPROVEMENTS TO NC 11 AND NC 24.			SCHEDULED	O FOR FEASIBILIT	TY <u>STUDY</u>	<u>'</u>														·
						FEASIBILITY	Y STUDY IN PROC	GRESS															
FEDE	RAL BRIDGE PROJECTS							J.11.200															
LENOIR	US 70 BUSINESS/ US 258 BUSINESS (SOUTH QUEEN STREET)	B-4565 REG	REPLACE BRIDGE NO. 42 AND BRIDGE NO. 43 OVER NEUSE RIVER. REPLACE BRIDGE NO. 26 AND BRIDGE NO. 28 OVER NEUSE RIVER OVERFLOW.		15193 15193	3																	
						UNDER CON	ISTRUCTION																
LENOIR	NC 55	B-4926 HF	REPLACE BRIDGE NO. 20 OVER NEUSE RIVER AND BRIDGE NO. 34 OVER NEUSE RIVER OVERFLOW.		8375 100	0 HFB HFB		\mathbf{H}					R 1275	5	C 7000	∃ E							
LENOIR	NC 903	B-4566 HF	REPLACE BRIDGE NO. 45 OVER NEUSE RIVER.		7154 4	4 HFB HFB		H								$\exists E$		R 650		C	6500		
LENOIR	SR 1389 (HARDY BRIDGE ROAD)	B-5619	REPLACE BRIDGE NO. 152 OVER NEUSE RIVER OVERFLOW.		2420	HFB HFB										3 E		R 220	C 220				
		HF																					
LENOIR	SR 1515 (ALDRIDGE STORE ROAD)	B-4569	REPLACE BRIDGE NO. 68 OVER GROUNDNUT CREEK.		1004 14	4 HFB HFB			H				R 90	0	C 900	3 E							
		HF																					
BEAUFORT CARTERET CRAVEN GREENE JONES LENOIR PAMLICO	VARIOUS	BD-5102	DIVISION 2 PURCHASE ORDER CONTRACT BRIDGE REPLACEMENT PROJECTS AT SELECTED LOCATIONS.		11042 9042	2 STPOFF STPOFF										3 E							
PITT		DIV																					
						PART LINDS	R CONSTRUCTIO	N - BRIDA	GE PURCHAS	E ORDER COI	ITRACT (RP	OC)											
	ATION PROJECTS						3011011100110	DRIDE	or i ortorias	_ ONDER OU		,											
BEAUFORT CARTERET CRAVEN GREENE JONES LENOIR PAMLICO PITT	VARIOUS	EE-4902	ECOSYSTEMS ENHANCEMENT PROGRAM FOR DIVISION 2 PROJECT MITIGATION.		1106 1106	6																	
						IN PROGRES	22																
	Catagory EV Ev					IN PROGRES	<i></i>															DDELIMINADY	

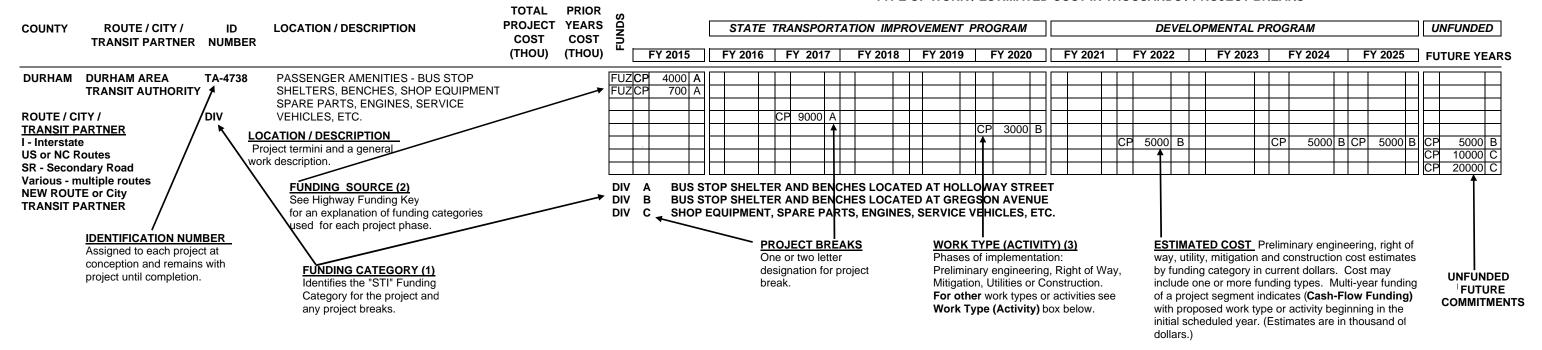
DIV - Division Category EX - Exempt Category
HF - State Dollars (Non STI)
SW - Statewide Category TRN - Transition Project

					TOTAL	PRIOR					TYPE OF WO	RK / ESTIMATED	COST IN THOUSA	NDS / PROJECT	BREAKS			
		ID			PROJ	YEARS COST			STATE TI	RANSPORTATIO	N PROGRAM			DEVL	ELOPMENTAL PI	ROGRAM		UNFUNDED
COUNTY	ROUTE/CITY	NUMBER	R LOCATION / DESCRIPTION	LENGTH		(THOU) FUNDS	FY 2015	FY 2016	FY 2017	FY 2018	FY 2019	FY 2020	FY 2021	FY 2022	FY 2023	FY 2024	FY 2025	FUTURE YEARS
	RD ELIMINATION PROJECTS	M/ F000	DIVISION A DUMBLE CEDIDS OF ADDRAIN			(0/0												
BEAUFORT CARTERET	VARIOUS	W-5202	DIVISION 2 RUMBLE STRIPS, GUARDRAIL, SAFETY AND LIGHTING IMPROVEMENTS AT		6368	6368												
CRAVEN			SELECTED LOCATIONS.															
GREENE																		
JONES LENOIR																		
PAMLICO																		
PITT																		
ENHAI	NCEMENT (CALL PROJECTS)					DIVISION P	URCHASE ORDER	R CONTRACT (DPOC)	- IN PROGRESS				-					
ALAMANCE	VARIOUS	E-5501	FREEDOM ROADS. INSTALL INTERACTIVE		224		C 96											
BEAUFORT BRUNSWICK			WAYSIDE SIGNAGE FOR DESIGNATED SITE	S.		0	C 128											
BUNCOMBE																		
CAMDEN																		
CHOWAN CRAVEN																		
DARE																		
DURHAM																		
EDGECOMBE GUILFORD																		
HALIFAX																		
LENOIR PASQUOTANK																		
WASHINGTON																		
WAYNE		TRN																
EEDEE	RAL BRIDGE PROJECTS	- IKW																
PAMLICO PAMLICO	NC 55	B-5613	REPLACE BRIDGE NO. 36 OVER SOUTH		3382	HFB							R 305					
			PRONG BAY RIVER.			HFB HFB		┨┝┼	++				M 2	C 3075		++-+	++-+	+
		HF					•			-			· · · · · · · · · · · · · · · · · · ·			<u> </u>		<u> </u>
PAMLICO	NC 55	B-4593	REPLACE BRIDGE NO. 38 OVER TRENT		3368	18 HFB					R 300							
		HF	CREEK.			HFB						C 3050						
PAMLICO	NC 55	B-5616	REPLACE BRIDGE NO. 37 OVER BRANCH O	 F	935	HFB							1 —		R 85			
			TRENT CREEK.			HFB										C 850		
		HF				DIVISION P	URCHASE ORDER	R CONTRACT										
PAMLICO	NC 304	B-5129	REPLACEMENT OF FIVE STRUCTURES ON		6424	5024 STPON												
		TRN	NC 304 AS A PILOT PROJECT.			TRN A	NORTH PRONG (OF BAY RIVER. REPL	ACE BRIDGE NO	24								
								REEK. REPLACE NO										
								MERE CREEK. REPLA REPLACE BRIDGE NO										
								EPLACE BRIDGE NO.										
							URCHASE ORDER	R CONTRACT (DPOC)		1 -1 '			,					,
PAMLICO	SR 1005 (NEUSE ROAD)	B-4596	REPLACE BRIDGE NO. 28 OVER FORK OF BEARD CREEK.		1029	39 HFB HFB		l 	++	R 90	C 900		┨┼┼┼┼	++-+	++-+		++-+	
	(NEOSE NOAD)	HF											· • • • • • • • • • • • • • • • • • • •					
PAMLICO	SR 1005	B-4595	REPLACE BRIDGE NO. 14 OVER BEARD		1503	18 HFB					R 135	0 4050						
	(NEUSE ROAD)	HF	CREEK.			HFB						C 1350						
PAMLICO	SR 1324	B-4598	REPLACE BRIDGE NO. 16 OVER FORK OF		1157	117 HFB		R 90			 	1 1 1) 	 	 	 		,
	(FLORENCE ROAD)	2 1070	BAY RIVER.		1137	HFB			C 950									
		HF																
·		·												· · · · · · · · · · · · · · · · · · ·	· · · · · · · · · · · · · · · · · · ·	· · · · · · · · · · · · · · · · · · ·		

					TOTAL						TYPE OF WO	ORK / ESTIMATEL	COST IN THOUS	SANDS / PROJECT	I BREAKS			
		ID			PROJ COST				STATE	TRANSPORTATIO	ON PROGRAM			DEV	/ELOPMENTAL PI	ROGRAM		UNFUNDED
COUNTY	ROUTE/CITY	NUMBER	LOCATION / DESCRIPTION	LENGTH	(THOU)	(THOU) FUNDS	FY 2015	FY 2016	FY 2017	FY 2018	FY 2019	FY 2020	FY 2021	FY 2022	FY 2023	FY 2024	FY 2025	FUTURE YEARS
	ERAL BRIDGE PROJECTS																	
BEAUFORT CARTERET CRAVEN GREENE JONES LENOIR PAMLICO	VARIOUS	BD-5102	DIVISION 2 PURCHASE ORDER CONTRACT BRIDGE REPLACEMENT PROJECTS AT SELECTED LOCATIONS.		11042	9042 STPOFF STPOFF			++ +	++ +	 	 	 	++++		++ +	++-+	
PITT		DIV																
						PART UNDE	ER CONSTRUCTIO	N - BRIDGE PURC	HASE ORDER COM	ITRACT (BPOC)			_					
	GATION PROJECTS																	
BEAUFORT CARTERET CRAVEN GREENE JONES LENOIR PAMLICO PITT	VARIOUS	EE-4902	ECOSYSTEMS ENHANCEMENT PROGRAM FOR DIVISION 2 PROJECT MITIGATION.		1106	1106												
						IN PROGRES	SS											
HAZ	ARD ELIMINATION PROJECTS												_					
BEAUFORT CARTERET CRAVEN GREENE JONES LENOIR PAMLICO PITT	VARIOUS	W-5202	DIVISION 2 RUMBLE STRIPS, GUARDRAIL, SAFETY AND LIGHTING IMPROVEMENTS AT SELECTED LOCATIONS.		6368	6368												
						DIVISION PL	URCHASE ORDER	R CONTRACT (DPO	C) - IN PROGRESS									
RUR	AL PROJECTS																	
PITT	NC 11	R-5702 REG	SR 1110 (HANRAHAN ROAD). UPGRADE INTERSECTION.		1550	T T				R 300		C 1250	<u> </u>					
PITT	NC 11/NC 903 (GREENVILLE SOUTHWEST BYPASS)	R-2250*	NC 11 TO US 264 (GREENVILLE BYPASS). CONSTRUCT FOUR LANE DIVIDED FACILITY ON NEW LOCATION WITH BYPASS OF WINTERVILLE.	12.4	242935	Т	R 27000 U 1785 C 43625	R 27000 U 1785 C 43625	C 43625	C 43625								
						PLANNING/[DESIGN IN PROG	RESS					_					
	AN PROJECTS	11 5700	NO 42 (ETH CIDEET) LIDORAGE		222	NILID				R 45								
PITT	US 13 (MEMORIAL DRIVE)	U-5730 REG	NC 43 (5TH STREET). UPGRADE INTERSECTION.		233	NHP NHP				К 45		C 188	<u> </u>					
PITT	SR 1700 (EVANS STREET/ OLD TAR ROAD)	U-2817 DIV	SR 1711 (WORTHINGTON ROAD) IN WINTERVILLE TO US 264A (GREENVILLE BOULEVARD) IN GREENVILLE. WIDEN TO MULTI-LANES.	3.8	35275	2135 STP STP STP									R 12840 U 1500		C 6267	C 12533
						PLANNING/F	DESIGN IN PROGI	RESS										
PITT	SR 1708 (FIRETOWER ROAD)	U-5870	SR 1704 (FOURTEENTH STREET) TO NC 33. WIDEN TO MULTI-LANES.		23755	STP STP STP											R 2768 U 332	R 2767 U 332 C 17556
		DIV											_					

					TOTAL	PRIOR							TYPE O	F WOR	K / ESTIMATED (COST II	N THOUSAN	OS / PROJECT E	BREAKS			
		ID			PROJ COST	YEARS				STATE	TRANSF	PORTATIO	N PROGRA	AM		1 🗆		DEVE	LOPMENTAL PR	POGRAM		UNFUNDED
COUNTY	ROUTE/CITY	NUMBER	R LOCATION / DESCRIPTION	LENGTH		(THOU) FUNDS	FY 2015	F'	Y 2016	FY 2017	' F	Y 2018	FY 20	019	FY 2020		FY 2021	FY 2022	FY 2023	FY 2024	FY 2025	FUTURE YEARS
<u>UI</u> PITT	RBAN PROJECTS SR 1708 (FIRETOWER ROAD)	U-5785 DIV	NC 43 (CHARLES BOULEVARD) TO SR 1704 (FOURTEENTH STREET). WIDEN TO MULTI-LANES.	0.6	6233	T T									R 1494 U 179			C 4560				
PITT	STANTONSBURG ROAD/ TENTH STREET CONNECTOR	U-3315 TRN	US 13/NC 11 (MEMORIAL DRIVE) TO SR 1702 (EVANS STREET) IN GREENVILLE. CONSTRUCT MULTI-LANES, SOME NEW LOCATION WITH GRADE SEPARATION AT CSX TRANSPORTATION SYSTEM.	1.2	51700	28400 STP	C 7767	С	7767	C 7766												
						PLANNING/	DESIGN AND RIGI	HT OF W	ay in Prog	RESS												_
PITT	EASIBILITY STUDIES US 264 (GREENVILLE BOULEVARD)	FS-1002B	NC 11 TO NC 33. WIDEN AND IMPROVE INTERSECTIONS.																			
						FEASIBILIT	Y STUDY IN PROG	RESS														
<u>FI</u> PITT	EDERAL BRIDGE PROJECTS US 13	B-4786 REG	REPLACE BRIDGE NO. 38 OVER TAR RIVER.		8530	230 NHPB NHPB		\Box			R	1000				С	2433	C 2433	C 2434			
PITT	NC 33	B-5301 HF	REPLACE BRIDGE NO. 87 OVER NORFOLK SOUTHERN RAILROAD.		2510	100 HFB HFB		R	460		С	1950										
PITT	NC 33	B-5418 REG	REPLACE BRIDGE NO. 50 OVER JOHNSON MILL RUN.		1146											_						
PITT	NC 222	B-5612 REG	REPLACE BRIDGE NO. 24 OVER TAR RIVER.		13990	T T	RCHASE ORDER	CONTRAC	CT (DPOC):	UNDER CONS	TRUCTION				R 666	=			C 4441	C 4441	C 4442	
PITT	SR 1401 (OLD RIVER ROAD)	B-4787 DIV	REPLACE BRIDGE NO. 95 OVER JOHNSON MILL RUN.		1791	1791																
PITT	SR 1418 (STATON HOUSE ROAD)	B-4788 HF	REPLACE BRIDGE NO. 171 OVER JOHNSON MILL RUN.		851	UNDER COI	NSTRUCTION	\Box					R	75	C 775	9 E						
PITT	SR 1424 (ALPINE-TAYLOR ROAD)	B-4789 HF	REPLACE BRIDGE NO. 164 OVER GRINDLE CREEK.		1070	80 HFB HFB		H		R 90	С	900				E						
							URCHASE ORDER	CONTRA	ACT (DPOC)													. ——
PITT	SR 1715 (JACK JONES ROAD)	B-4603 DIV	REPLACE BRIDGE NO. 29 OVER FORK SWAMP.		1050	60 STPOFF STPOFF							R	90		С	300	C 300	C 300			
PITT	SR 1756 (J. C. GALLOWAY ROAD)	B-5615 HF	REPLACE BRIDGE NO. 6 OVER COW SWAMP	D.	2125	HFB HFB										R	200	C 1925				
PITT	SR 1777 (BLACK JACK- GRIMESLAND ROAD)	B-4605 HF	REPLACE BRIDGE NO. 5 OVER CHICOD CREEK.		1601	6 HFB HFB		\Box					R 1	145	C 1450) E						
PITT	SR 1780 (BOYDS ROAD)	B-4606 HF	REPLACE BRIDGE NO. 17 OVER CHICOD CREEK.		1633	13 HFB HFB		\Box					R 1	145	C 1475							

Maria Mari	DIVIDION 2					ΤΟΤΔΙ	PRI∩R	TYPE OF WORK / ESTIMATED COST IN THOUSANDS / PROJECT BREAKS											
PRODUCTION MARICE LOCATION (POSSPIRED)			15			PROJ	YEARS		STATE 1	RANSPORTATIO	ON PROGRAM				DEVELOPM	ENTAL PRO	GRAM		UNFUNDED
19 19 19 19 19 19 19 19	COUNTY	ROUTE/CITY	NUMBEF	R LOCATION / DESCRIPTION	LENGTH	(THOU)	(THOU) FUNDS FY 2015	FY 2016	FY 2017	FY 2018	FY 2019	FY 2020	FY 20	21 FY	2022 F	FY 2023	FY 2024	FY 2025	FUTURE YEARS
Control Cont			D 4/07	DEDLACE DDIDGE NO. 42 OVED CHIET		20/2	r CTDOFF I				I DI 2/0								
MANISHER VANCUS RELIGION PROJECTS TO SUSPENSION STORES CONTRACT STORES CONTRAC	PIII	(GARDENVILLE	B-4007			2803					R 200		C 86	6 C	866 C	866			
SERIOR ESPUENTING PROJECTS			DIV																
SHART SERVICES WINDS MUNICIPAL BRIDGE PROJECTS RECORD 1 MUNICIPAL BRIDGE PROJECTS ROADS MUNICIPAL BRIDGE PROJECTS MUNICIPAL BRIDGE PR	BEAUFORT	VARIOUS	BD-5102			11042													
MALSO TO ROW TO R	CARTERET CRAVEN GREENE						STPOFF C 1800												
PART UNDER CONSTRUCTION - SHOULD FROM FROM FROM FROM FROM FROM FROM FROM	JONES LENOIR																		
MUNICIPAL BRIDGE PROJECTS	PAMLICO PITT																		
MUNICIPAL BRIDGE ROUGETS GREWINLE (NING GENOBLE) (NING GENEWALE (DIV																
TI GREAMALE (NONG GROUND TO THE PROJECTS (NOND PROJECTS) ANTIGATION PROJECTS ANTIGATION PROJECTS ANTIGATION PROJECTS THAT AND THE PROJECTS (NOND PROJECT) (NOND PROJECT							PART UNDER CONSTRUCTION	N - BRIDGE PURCHA	SE ORDER CON	TRACT (BPOC)									
MOUSE BRANCE MOUSE BRANCE STOPE SSO MOUSE BRANCE STOPE C SSO MOUSE BRANCE							[- - - - - - - - - -							1 1					
THE PROPERTY VARIOUS PROJECTS RAIFCRET VARIOUS PROJECTS PROVISION 2 PROJECT MITTORATION. THE PROPERTY VARIOUS PROJECT PROPERTY PROGRAM FOR OWNSION 2 PROJECT MITTORATION. THE PROPERTY VARIOUS PROJECT PROPERTY PROGRAM FOR OWNSION 2 PROJECT MITTORATION. THE PROPERTY PROPERTY PROGRAM FOR OWNSION 2 PROJECT MITTORATION. THE PROPERTY PROPERTY PROGRAM FOR OWNSION 2 PROJECT MITTORATION. THE PROPERTY PROPERTY PROGRAM FOR OWNSION 2 PROJECT MITTORATION. THE PROPERTY PROPERTY PROPERTY PROGRAM FOR OWNSION 2 PROJECT MITTORATION. THE PROPERTY PROPERTY PROPERTY PROGRAM FOR OWNSION 2 PROJECT MITTORATION. THE PROPERTY PROPERTY PROPERTY PROPERTY PROGRAM FOR OWNSION 2 PROJECT MITTORATION. THE PROPERTY PROPERTY PROPERTY PROGRAM FOR OWNSION 2 PROJECT MITTORATION. THE PROPERTY PROPERTY PROGRAM FOR OWNSION 2 PROJECT MITTORATION. THE PROPERTY PROPERTY PROGRAM FOR OWNSION 2 PROJECT MITTORATION. THE PROPERTY PROPERTY PROGRAM FOR OWNSION 2 PROJECT MITTORATION. THE PROPERTY PROGRAM FOR OWNSION 2 PROJECT MITTORATION. THE PROPERTY PROPERTY PROGRAM FOR OWNSION 2 PROJECT MITTORATION. THE PROPERTY PROPERTY PROGRAM FOR OWNSION 2 PROJECT MITTORATION. THE PROPERTY PROFITS PROGRAM FOR OWNSION 2 PROJECT MITTORATION. THE PROPERTY PROFITS PROGRAM FOR OWNSION 2 PROJECT MITTORATION. THE PROPERTY PROFITS PROGRAM FOR OWNSION 2 PROJECT MITTORATION. THE PROPERTY PROFITS PROGRAM FOR OWNSION 2 PROJECT MITTORATION. THE PROPERTY PROFITS PROGRAM FOR OWNSION 2 PROJECT MITTORATION. THE PROPERTY PROFITS PROGRAM FOR OWNSION 2 PROJECT MITTORATION. THE PROPERTY PROFITS PROFITS PROGRAM FOR OWNSION 2 PROJECT MITTORATION. THE PROFITS PROFITS PROFITS PROFITS PROGRAM FOR OWNSION 2 PROJECT PROGRAM FOR OWNSION	PITT	(KING GEORGE	B-5100			777													
MITIGATION PROJECTS AUTORIT VARIOUS E-4902 ECONSTEMS ENHANCEMENT PROGRAM FOR DIVISION 2 PROJECT MITIGATION. 1106 FOR DIVISION 2 PROJECT MITIGATION. 1107 IN PROGRESS MALICO		ROAD)	DIV																
EAUFORT VARIOUS E-4902 ECCSYSTERIS ENHANCEMENT PROGRAM 1106 1106 RETRIEDET RATERIES ENHANCEMENT PROJECTS EAUFORT VARIOUS SAFETY AND LIGHTING IMPROVEMENTS AT SELECTED LOCATIONS. ***SELECTED LOCATIONS** ***SELECTED LOCATIONS							CITY OF GREENVILLE - MUNIC	CIPAL BRIDGE: RIGH	HT OF WAY IN PI	ROGRESS									
RETERET FOR DIVISION 2 PROJECT MITIGATION. REALENE RESURE NINOR MAILCO TI HAZARD ELIMINATION PROJECTS SAFETY AND LICHTING IMPROVEMENTS AT SELECTED LOCATIONS. SELECTED LOCATIONS. ELECTED LOCATIONS. REENE REENE REENE REENE REENE REENE REINOR RMILCO TI			EE 4002	ECOSYSTEMS ENHANCEMENT DDOCDAM		1106	1106						-						
MEEN CONDR MAILCO TT MAZARD ELIMINATION PROJECTS EAUFORT VARIOUS SAFETY AND LIGHTING IMPROVEMENTS AT SELECTED LOCATIONS. KEENE MEENE MEENE MICH CONDR MAILCO TT MICH CONDR MAILCO	CARTERET	VARIOUS	LL-4702			1100	1100												
ENDIR AMLICO TT IN PROGRESS HAZARD ELIMINATION PROJECTS EAUFORT VARIOUS W-520 SAFETY AND LIGHTING IMPROVEMENTS AT SELECTED LOCATIONS. REENE NEES REENE NIES REENE NIES REINGIR RMILICO TT	CRAVEN GREENE																		
MALICO TT N PROGRESS IN PROGRESS HAZARD ELIMINATION PROJECTS EAUFORT VARIOUS W-5202 SAFETY AND LIGHTING IMPROVEMENTS AT SELECTED LOCATIONS. REENE SOMES NOIS	JONES																		
HAZARD ELIMINATION PROJECTS EAUFORT VARIOUS W-5202 DIVISION 2 RUMBLE STRIPS, GUARDRAIL, 6368 6368 ARTERET SAFETY AND LIGHTING IMPROVEMENTS AT SELECTED LOCATIONS. REENE RICKING MAILLOO TT	LENOIR PAMLICO																		
HAZARD ELIMINATION PROJECTS EAUFORT VARIOUS W-5202 DIVISION 2 RUMBLE STRIPS, GUARDRAIL, 6368 6368 ARTERET SAFETY AND LIGHTING IMPROVEMENTS AT RAVEN SELECTED LOCATIONS. ERENE DINES ENDIR AMILICO TT	PITT																		
EAUFORT VARIOUS W-5202 DIVISION 2 RUMBLE STRIPS, GUARDRAIL, 6368 6368 ARTERET SAFETY AND LIGHTING IMPROVEMENTS AT RAVEN SELECTED LOCATIONS. REENE SINES ENDIR AMILICO TT							IN PROGRESS												
ARTERET SAFETY AND LIGHTING IMPROVEMENTS AT SELECTED LOCATIONS. REENE DIES SELOUIR SELECTED LOCATIONS SELEC	HAZAI	RD ELIMINATION PROJECTS																	
DNES ENOIR AMLICO TT	BEAUFORT CARTERET CRAVEN	VARIOUS	W-5202	SAFETY AND LIGHTING IMPROVEMENTS AT	г	6368	6368												
ENOIR AMLICO TT	GREENE JONES																		
TT	LENOIR																		
	PAMLICO PITT																		
DIVISION PURCHASE ORDER CONTRACT (DPOC) - IN PROGRESS																			
							DIVISION PURCHASE ORDER	CONTRACT (DPOC)	- IN PROGRESS										



(1) FUNDING CATEGORY

DIV - Division

HF - State Dollars (Non-STI)

REG - Regional

SW - Statewide

(2) FUNDING SOURCES KEY

C - City L - Local CMAQ - Congestion Mitigation

DP - Discretionary or Demonstration FBUS - Capital Program - Bus Earmark (5309)

FED - Federal Rail Funds

FEPD - Elderly and Persons with Disablity (5310)

FF - Federal Ferry

FLAP - Federal Lands Access Program

FMOD - Fixed Guideway Modifications

FMPL - Metropolitan Planning (5303)

FNF - New Freedom Program

FNS - New Starts - Capital (5309)

FNU - Non Urbanized Area Formula Program (5311)

FSPR - State Planning and Research

FUZ - Urbanized Area Formula Program (5307)

HP - Federal-Aid High Priority

JARC - Job Assistance and Reverse Commute (3037)

O - Other

RR - Rail-Highway Safety

RTAP - Rural Transit Assistance Program

S - State

S (M) - State Match

SMAP - Operating Assistance and State Maintenance

SRTS - Safe Routes to School

STAT - State

STHSR - Stimulus High Speed Rail

STPDA - Surface Transportation Program - Direct Attributable

STPE - Surface Transportation Program, Enhancements

STPEB - Surface Transportation Program, Enhancements (Bike)

T - State Highway Trust Funds

T2001 - State Rail Funds

TAP - Transportation Alternatives Program

TIGER DISC - TIGER Discretionary Grants

(3) WORK TYPE (ACTIVITY)

A - Acquisition

AD - Administrative

C - Construction

CP - Capital

I - Impementation

O - Operations

Oc - OPS Funded Capital

PE - Preliminary Engineering

PL - Planning / Design R - Right-of-Way

					TOTAL	PRIOR	TYPE OF WORK / ESTIMATED COST IN THOUSANDS / PROJECT BREAKS											
		ID				YEARS			STATE	TRANSPORTATIO	ON PROGRAM			DEVE	LOPMENTAL PR	ROGRAM		UNFUNDED
COUNTY	ROUTE/CITY	NUMBER	R LOCATION / DESCRIPTION	LENGTH		(THOU) FUNDS	FY 2015	FY 2016	FY 2017	FY 2018	FY 2019	FY 2020	FY 2021	FY 2022	FY 2023	FY 2024	FY 2025	FUTURE YEARS
<u>aviatio</u> Beaufort	ON PROJECTS WARREN FIELD (OCW)	AV-5743 DIV	ACQUIRE LAND FOR AND CONSTRUCT RUNWAY 5-23 EXTENSION AND TAXIWAY.	0	3276	T 0				C 2948 C 328								
PUBLIC BEAUFORT	TRANSPORTATION PROJECT BEAUFORT COUNTY DEVELOPMENT CENTER, INC		ADMINISTRATION		1970	562 FNU FNU	O 280	0 141	0 141	0 141	0 141	0 141	0 141	0 141	0 141			
BEAUFORT	BEAUFORT COUNTY DEVELOPMENT CENTER,INC.	TA-6119 HF	CAPITAL		605	192 FNU	CP 413											
BEAUFORT BERTIE CHOWAN EDGECOMBE FRANKLIN MARTIN NASH PASQUOTANK PERQUIMANS	GREYHOUND LINES	TI-6104	INTERCITY BUS FROM RALEIGH TO NORFOLK, VA VIA ELIZABETH CITY ALONG US 64, US 301, US 264, AND US 17 WITH STOPS AT RALEIGH, ROCKY MOUNT, WILSON, GREENVILLE, WASHINGTON, WILLIAMSTON, EDENTON, AND ELIZABETH CITY		28273	6108 FNU	O 3669	O 2312	0 2312	0 2312	0 2312	0 2312	0 2312	O 2312	0 2312			
PITT Wake Wilson		HF																
AVIATIO CARTERET	DN PROJECTS MICHAEL J. SMITH FIELD (MRH)	AV-5746 DIV	FULL PARALLEL TAXIWAY 8-26.		1790	T 0					C 1611 C 179							
BICYCL CARTERET	E AND PEDESTRIAN PROJEC US 70 (ARENDELL STREET)		35TH STREET TO 25TH STREET. INSTALL SIDEWALKS ON THE NORTH SIDE.		215	5 STPEB												
FERRY BRUNSWICK CARTERET NEW HANOVER	PROJECTS VARIOUS	F-5301 TRN	CEDAR ISLAND, SOUTHPORT AND FORT FISHER DOCKS. REPLACE DOLPHINS.		980	980	VAY IN PROGRESS											
PUBLIC CARTERET	TRANSPORTATION PROJECT		CAPITAL		158	FNU L	NSTRUCTION CP 126 CP 16 C											
CARTERET	CARTERET COUNTY		ADMINISTRATION		1760	734 FNU FNU	O 426	O 75	0 75	O 75	O 75	O 75	O 75	O 75	O 75			
CARTERET	CARTERET COUNTY		OPERATING		100		O 50 O 50											
CARTERET	CARTERET COUNTY		OPERATING		200		O 100 O 100											
CARTERET	CARTERET COUNTY	TQ-6155 HF	OPERATING ASSISTANCE		20		0 10 0 10											

					NOR ARS		TYPE OF WORK / ESTIMATED COST IN THOUSANDS / PROJECT BREAKS													
Page Transformation products Transformation Trans						COST CO	OST													UNFUNDED
Section Sect				R LOCATION / DESCRIPTION	LENGTH	(THOU) (TH	IOU) FUNDS	FY 2015	FY 2016	FY 201	7 FY 20	18 FY 20)19 F	Y 2020	FY 2021	FY 2022	FY 2023	FY 2024	FY 2025	FUTURE YEARS
The control of the				ACCESSIBI E INFORMATION KIOSKS AST		22	FNF	CD 33				 			1 1					
Part		NODOTT ERRY DIVISION		TERMINAL CENTER FOR INFORMATION BY VARIOUS FORMS INCLUDING BRAILLE AND		32	<u>i wi</u>	OI 32			1 1 1						_1_1	1	<u> </u>	
Section Sect	BICY	CLE AND PEDESTRIAN PROJEC	TS	WIGETH EE EAROUAGES																
March Marc		US 17 BUS			4.4	2090	TAP													
Common C		•	DIV	MULII-USE PAIH.			L I			1 1	1 1 1	1 1 1				1 1 1	C 418			
Control Cont	CDAVEN	NC FF	CD EE03	NC 55 (407 CTDFFT) TO 0D 4200/CD 1402		420	CTDED	nl sl		1 1		 	1 1 1		1 1	1 1 1	T T T		 	
CAMONIN LANS ON CERET ROBIC CONTROL LANS ON CERET TO IN CERET TO IN CONTROL LANS ON CERET TO IN CERT	CRAVEN			(GLENBURNIE ROAD) IN NEW BERN.		430														
Manual Parameter Manual Para	CRAVEN		EB-5501	BOULEVARD) IN NEW BERN. CONSTRUCT		460														
Control Cont		(,	TRN	MULTI-USE PATH.																
FERRY PROJECTS	CRAVEN	LAWSON CREEK BRIDGE	EB-5724		0.1	450	TAP	\blacksquare	\Box					\blacksquare		C 360		$\overline{+}$		
CRANEN R. SAME P. SA			DIV				<u>-</u>			1 1		1 1				, 5, 75,				
PABLIC TRANSPORTATION POST PABLIC TRANSPO			E 5000	CHEDDA DOWNCH MISITODIS CENTED		900	т	CI onn		1	 	 					1 1 1			
CRAVEN MER ARMAL TRANSPORTATION SYSTEM FROM CRAVEN AREA RURAL TRANSPORTATION SYSTEM FROM FROM CRAVEN AREA RURAL TRANSPORTATION SYSTEM FROM FROM CRAVEN AREA RURAL TRANSPORTATION SYSTEM FROM FR	CRAVEN	NC 306				800	1	C 800			1 1 1	1 1 1	<u> </u>			1 1 1	1 1 1	1 1 1	1 1 1	
DIES TRANSPORTATION SYSTEM FEBRUARY TO AND A OFFICE OF PRATING ASSISTANCE 1210 300 EBU 0 172 0 20 0 20 0 20 0 20 0	· · · · · · · · · · · · · · · · · · ·			ODEDATING ASSISTANCE		94	ENE	0 86			1 1 1							111		
CRAVEN AREA RUBAL TRANSPORTATION SYSTEM FE CRAVEN CRAVEN AREA RUBAL TRANSPORTATION SYSTEM FF CRAVEN CRAVEN AREA RUBAL TRANSPORTATION SYSTEM FF CRAVEN CRAVEN AREA RUBAL TRANSPORTATION SYSTEM FF CRAVEN CRAVEN CRAVEN CRAVEN AREA RUBAL TRANSPORTATION SYSTEM FF CRAVEN CRAVE	JONES		114-0113	OF ENATING ASSISTANCE		00	<u> 1 W </u>	0 00			<u> </u>									
TRANSPORTATION SYSTEM HF			HF																	
CRAVEN RABEA RURAL TANISORY STITEM HF CRAVEN CRAVEN AREA RURAL TANISORY AND SYSTEM HF CRAVEN CRAVEN AREA RURAL TO 5500 ADAPARTRANSIT 159 L CP 120 CP 100 CP 38 CP	CRAVEN			OPERATING ASSISTANCE		1210	350 FNU	0 172	O 86	O 86	0 8	36 O	86 O	86	O 86	O 86	O 86			
TRANSPORTATION SYSTEM CRAVEN AGEA RURAL TRANSPORTATION SYSTEM CRAVEN AGEA RURAL TRANSPORTATION SYSTEM FE CRAVEN CRAVEN AGEA RURAL TRANSPORTATION SYSTEM FF CRAVEN CRAVEN AGEA RURAL TRA	CRAVEN	CRAVEN AREA RURAI		OPERATING ASSISTANCE		648	FII7		0 172	0 152	 	 			 	 			 	i
TRANSPORTATION SYSTEM	ORAVEN			OF EIGHTING ASSISTANCE		040	L			0 152										
CRAVEN AREA RURAL TA-6182 CAPITAL S53 T6 ENU CP 377	CRAVEN		TP-5122	SHORT RANGE PLANNING		20	FUZ L		PL 8											
TRANSPORTATION SYSTEM HF CRAVEN AREA RURAL TRANSPORTATION SYSTEM HF CRAVEN CRAVEN AREA RURAL TRANSPORTATION SYSTEM TRANSPORTATION SYSTEM HF CRAVEN CRAVEN AREA RURAL TRANSPORTATION SYSTEM TRANSPORTATION SYS		TRAINSFORTAION STSTEM	HF				<u>-</u>		<u> , </u>											<u> </u>
CRAVEN AREA RURAL TRANSPORTATION SYSTEM TRANSPORTATION SYSTEM TRANSPORTATION SYSTEM TRANSPORTATION SYSTEM TRANSPORTATION SYSTEM HF CRAVEN AREA RURAL TRANSPORTATION SYSTEM TRANSPORTATION SYSTEM HF CRAVEN AREA RURAL TRANSPORTATION SYSTEM TG-5256 PREVENTIVE MAINTENANCE 93 FUZ CP 36 CP 38 CP	CRAVEN			CAPITAL		553	176 FNU	CP 377												
HF CRAVEN AREA RURAL TG-5165 Expansion Vans Superior Superior Vans Superior Va	CRAVEN			MOBILITY MANAGEMENT		60	FUZ		CP 24	0								ПТ		
TRANSPORTATION SYSTEM HF		TRANSPORTATION SYSTEM	HF				<u>L</u>		CP 6	[CP] 6	1 1							11 1		
CRAVEN AREA RURAL TG-5257 ADA/PARATRANSIT 159 L L L CP 12 CP 20 L L CP 36 CP 38 L CP 36 CP 38 L CP 38 CP 48 CP 48 CP 48 CP CP 48 CP CP CP CP CP CP CP C	CRAVEN			Expansion Vans		390	FUZ L		CP 166 CP 29	CP 166										
HF	CRAVEN			ADA/PARATRANSIT		159	L	\Box												
TRANSPORTATION SYSTEM		TRANSPORTATION SYSTEM	HF				5		UP 48	[CP] 79	1 1 1	1 1 1				<u> </u>	<u> </u>	<u> </u>	11 1	
HF	CRAVEN			PREVENTIVE MAINTENANCE		93	FUZ L													
			HF						-											

Supplication Supp	DIVISION 2	<u>.</u>				TOTAL	COST COST		TYPE OF WORK / ESTIMATED COST IN THOUSANDS / PROJECT BREAKS										
Mile			ID			PROJ			STATE T	RANSPORTATI	ON PROGRAM	,		D	EVELOPMENTAL	. PROGRAM		UNFUNDED	
Control Cont	COUNTY	ROUTE/CITY		LOCATION / DESCRIPTION	LENGTH			S FY 2015	FY 2016	FY 2017	FY 2018	FY 2019	FY 2020	FY 202	1 FY 2022	FY 202	3 FY 2024	FY 2025	FUTURE YEA
Mark Color Mar				ADMINISTRATION		4747	405 (FNIII	1 01 (70)	0 220	1 01 2201	I ol 220	0 220			1 0 220	1 01 220			-
Part Transferont Properties Part Par	CRAVEN			ADMINISTRATION		4746		0 6/8	0 339	0 339	0 339	0 339	0 339	0 339	0 339	0 339			1
Control Color Control Colo	PUBL	IC TRANSPORTATION PROJEC																	_
PRINCE	GREENE		TA-6283	CAPITAL		218	172 FNU	CP 46											
Commonweight Comm	GREENE	GREENE COUNTY		ADMINISTRATION		1613		0 230	0 115	0 115	O 115	0 115	0 115	0 115	0 115	0 115			
TRANSPORTATION PROJECTS 16 ACC 17																			
S ONSLOW WITE TRANSPORT TO PROJECT S PUBLIC TRANSPORT ATTOM PROJECT S ONSLOW WITE TRANSPORT TO PROJECT S ONS ON THE PROJECT S ONS ON THE PROJECT S ON THE PROJECT S ON T	CRAVEN JONES PAMLICO			OPERATING ASSISTANCE		86	FNF	O 86	J		1 1 1								J [
SEC ORS.ON UNITED TRANSPORTATION PROJECTS FF PUBLIC TRANSPORTATI			•••																
S	JONES ONSLOW PAMLICO	ONSLOW UNITED TRANSIT		CAPITAL		675	384 <u>FNU</u>	CP 291											
FILE FI			HF																
HF HS TRANSPORTATION ADMIN A 4-228 THE PUBLIC TRANSPORTATION PROJECTS ORI LENOR COUNTY TA-478 AND	JONES ONSLOW	ONSLOW UNITED TRANSIT	TK-6150	ADMINISTRATION		3034	866 FNU FNU	0 432	0 217	0 217	0 217	0 217	0 217	0 217	0 217	0 217			
Subject Transportation Product Feature	PAMEICO		HF																
PUBLIC TRANSPORTATION PROJECTS	JONES ONSLOW	TRANSPORTATION ADMIN.	TA-6248	EXPANSION - LIGHT TRANSIT VEHICLE										_					_
LENOIR COUNTY TA 6130 CAPITAL 859 249 FNU CP 610	PAMLICO		HF																
HF CANOR COUNTY TK-6178 ADMINISTRATION 3694 1048 FNU O 550 O 2622	PUBL	IC TRANSPORTATION PROJEC	TS																
HE FIN	LENOIR	LENOIR COUNTY		CAPITAL		859	249 FNU	CP 610											
NOIR	LENOIR	LENOIR COUNTY		ADMINISTRATION		3694		O 550	0 262	0 262	0 262	0 262	0 262	0 262	0 262	0 262			
PUBLIC TRANSPORTATION PROJECTS AVEN	LENOIR	LENOIR COUNTY	TM-6154	SECTION 5316 OPERATING		110	JARC L												
CRAVEN AREA RURAL TN-6115 OPERATING ASSISTANCE 86	PIIRI	IC TRANSPORTATION PROJEC							-					_					_
NES ONSLOW UNITED TRANSIT TA-6204 CAPITAL 675 384 FNU CP 291	CRAVEN JONES PAMLICO	CRAVEN AREA RURAL	TN-6115	OPERATING ASSISTANCE		86	FNF	O 86											
SLOW MILCO HF NES ONSLOW UNITED TRANSIT TK-6150 ADMINISTRATION 3034 866 FNU 0 432 0 217			HF																
HF NES ONSLOW UNITED TRANSIT TK-6150 ADMINISTRATION 3034 86 FNU 0 432 O 217 0 217	JONES ONSLOW	ONSLOW UNITED TRANSIT	TA-6204	CAPITAL		675	384 FNU	CP 291											
FNU I I I I I I I I I I I I I I I I I I I	I AWILIOU		HF																
MLICO	JONES ONSLOW	ONSLOW UNITED TRANSIT	TK-6150	ADMINISTRATION		3034		O 432	0 217	0 217	0 217	0 217	0 217	0 217	0 217	0 217			Π
	PAMLICO		HF											_ —		-			
									·										

				TOTAL	TOTAL PRIOR	TYPE OF WORK / ESTIMATED COST IN THOUSANDS / PROJECT BREAKS											
		ID				YEARS COST		STATE T	RANSPORTATIO	N PROGRAM			DEV	ELOPMENTAL PR	POGRAM		UNFUNDED
COUNTY	ROUTE/CITY	NUMBER	R LOCATION / DESCRIPTION	LENGTH		(THOU) FUNDS FY 2015	FY 2016	FY 2017	FY 2018	FY 2019	FY 2020	FY 2021	FY 2022	FY 2023	FY 2024	FY 2025	FUTURE YEAR
	IC TRANSPORTATION PROJEC	TS															_
JONES ONSLOW PAMLICO	TRANSPORTATION ADMIN.	TA-6248	EXPANSION - LIGHT TRANSIT VEHICLE														
		HF															
	OL E AND DEDECTRIAN DDG 150																_
PITT	CLE AND PEDESTRIAN PROJECT GREENVILLE		SOUTH TAR RIVER GREENWAY. PHASE 3:		2116	313 DP R 60											1
1111	GREEWILL	ED-3337	PITT STREET TOWARD MOYE BOULEVARD IN VICINITY OF PITT MEMORIAL HOSPITAL.		2110	L R 15 DP C 660											
		TRN	CONSTRUCT GREENWAY USING EXISTING SIDEWALKS, ROADS AND ON NEW LOCATION ALONG THE RIVER.			L C 165 STPEB C 903											
PITT	GREENVILLE	FD F/10	PROVIDE PEDESTRIAN CROSSWALK	1	750	RIGHT OF WAY IN PROGRESS STPEB C 750		 	 	 			 	 	 	1 1	-
PILI	GREENVILLE	TRN	IMPROVIDE PEDESTRIAIN CROSSWALK IMPROVEMENTS AT MULTIPLE INTERSECTIONS.	'	750	SIFLE C 730								1 1 1	1 1 1		J L_LL
-						PLANNING, DESIGN, RIGHT OF	WAY, AND CONS	TRUCTION BY CIT	Y OF GREENVILLE								_
PITT	GREENVILLE	EB-4996 TRN	GREEN MILL RUN GREENWAY, CHARLES BOULEVARD TO EVANS PARK. CONSTRUC GREENWAY.	Т	1718	1718											
	IC TRANSPORTATION PRO IFO	TC				RIGHT OF WAY IN PROGRESS											
PITT PUBL	LIC TRANSPORTATION PROJECT GREENVILLE AREA TRANSIT		REPLACEMENT BUS		4330	950 FBUS											7
						FUZ CP 560 L CP 140 S CP			CP 2144 CP 268 CP 268								
		HF				S CF			CF 200	 					 		J _
PITT	GREENVILLE AREA TRANSIT	TD-4716	FACILITY - INTERMODAL CENTER - LAND, PLANNING, DESIGN, CONSTRUCTION		8100	FUZ CP 4185											
						L CP 523 S CP 523											1 -
		HF															
PITT	GREENVILLE AREA TRANSIT	TG-4767 HF	ROUTINE CAPITAL - BUS STOP SHELTERS, BENCHES, SHOP EQUIPMENT, SPARE		7738	1980 FUZ CP 1064	CP 551	CP 565	CP 580	CP 594	CP 601	CP 601	CP 601	CP 601			
			PARTS, ENGINES, FAREBOX, SERVICE VEHICLES, ETC														
PITT	GREENVILLE AREA TRANSIT		PREVENTIVE MAINTENANCE		8717	2025 FUZ Oc 1266	Oc 656	Oc 673	Oc 690	Oc 707	Oc 675	Oc 675	Oc 675	Oc 675			
		HF				see amendment #1 to 2012-201	8 STIP										
PITT	GREENVILLE AREA TRANSIT	TG-5107C	OPERATING ASSISTANCE - ADA PARATRANSIT SERVICE		2334	439 FUZ Oc 411	Oc 213	Oc 218	Oc 224	Oc 229	Oc 150	Oc 150	Oc 150	Oc 150			
PITT	GREENVILLE AREA TRANSIT	TO-4726	OPERATING ASSISTANCE		18975		0 1298	O 980	0 1057	O 1080	0 1080	O 1080	0 1080	O 1080			
		HF				SMAP 0 577	0 341	O 350	0 322	0 275	0 275	0 275	0 275	0 275			
						see amendment #1 to 2012-201		[] [111	I and and	111	[111			<u> </u>	
PITT	GREENVILLE AREA TRANSIT	TP-5107 HF	PLANNING ASSISTANCE - 5303		443	131 FMPL CP 66	CP 33	CP 33	CP 33	CP 33	CP 33	CP 27	CP 27	CP 27			
PITT	GREENVILLE AREA TRANSIT		PLANNING ASSISTANCE - 5 YEAR PLAN		200	100 FUZ		CP 100									
		HF															-
PITT	GREENVILLE AREA TRANSIT	TS-5112	SAFETY & SECURITY		177	72 FUZ CP 30	CP 15	CP 15	CP 15	CP 15	CP 15						
		HF															_
			<u> </u>														

NON HIGHWAY PROGRAM

DIVISION 2

TOTAL PRIOR											TYPE OF WORK / ESTIMATED COST IN THOUSANDS / PROJECT BREAKS												
		ID			PROJ					STATE 1	RANSPORTATI	ON PROGRAM				DE	VELOPMENTAL	L PROGRA	AM		UNFUNDED		
COUNTY	ROUTE/CITY	NUMBER	LOCATION / DESCRIPTION	LENGTH		(THOU) FUNDS	FY 2015	FY 2	2016	FY 2017	FY 2018	FY 2019	FY 2020)	FY 2021	FY 2022	FY 202	23 r	FY 2024	FY 2025	FUTURE YEARS		
PUBLI	C TRANSPORTATION PRO	JECTS																					
BEAUFORT	GREYHOUND LINES	TI-6104	INTERCITY BUS FROM RALEIGH TO		28273	6108 FNU	O 3669	0 2	2312	0 2312	0 2312	0 2312	0 2312		0 2312	0 2312	0 2312	<u>: </u>					
BERTIE			NORFOLK, VA VIA ELIZABETH CITY ALONG US 64, US 301, US 264, AND US 17 WITH																				
CHOWAN			STOPS AT RALEIGH, ROCKY MOUNT,																				
EDGECOMBE			WILSON, GREENVILLE, WASHINGTON,																				
FRANKLIN			WILLIAMSTON, EDENTON, AND ELIZABETH CITY																				
MARTIN			CITY																				
NASH PASQUOTANK																							
PERQUIMANS																							
PITT																							
WAKE																							
WILSON																							
WILDON		HF																					
PITT	PITT COUNTY	TA-6134	CAPITAL		717	546 FNU	CP 171																
		HF																					
PITT	PITT COUNTY	TA-9002	CAPITAL - PURCHASE OF SERVICE		97	FEPD	CP 77	1													7		
						L	CP 10																
						S	CP 10																
		HF																					
PITT	PITT COUNTY	TK-6154	ADMINISTRATION		2524	718 FNU	O 366	0	180	0 180	0 180	0 180	0 180		O 180	0 180	0 180				7 —		
						FNU																	
		HF																					