

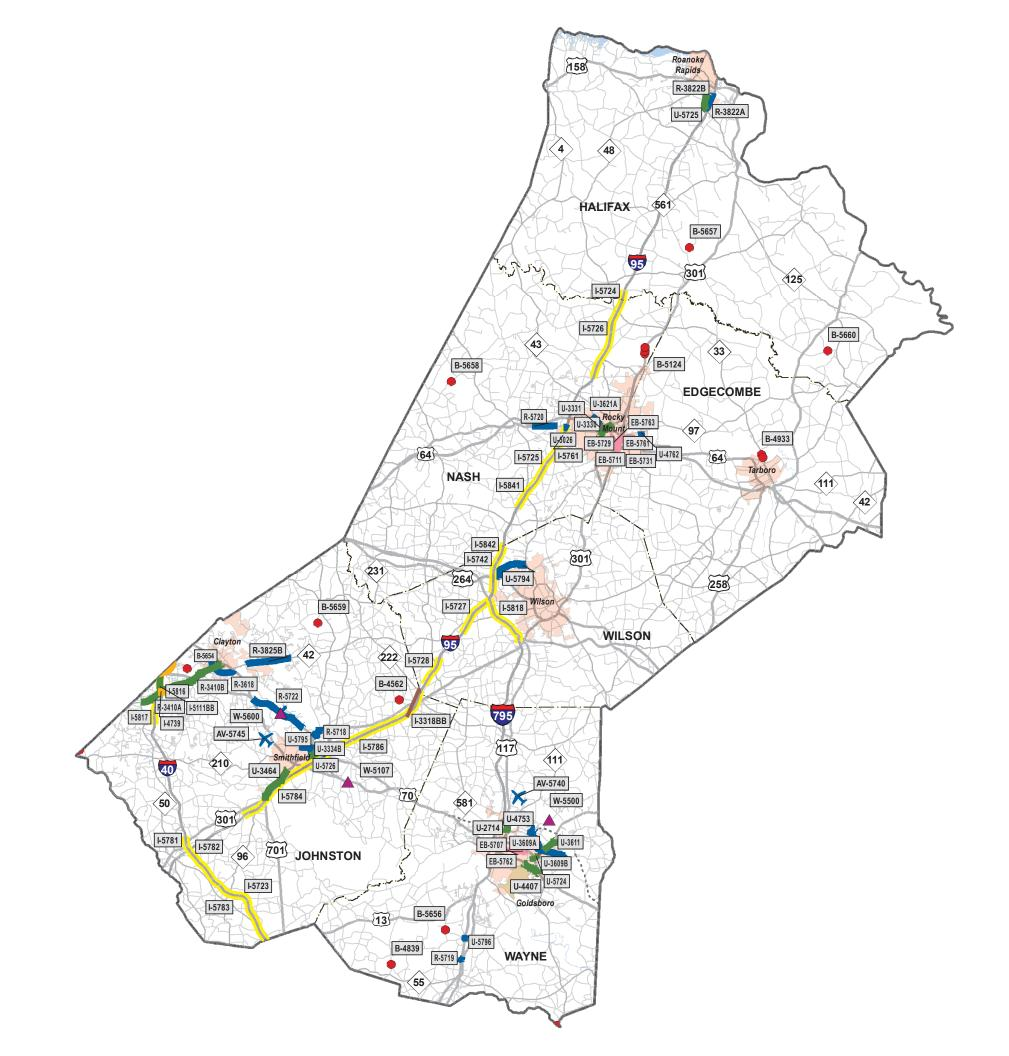


Edgecombe Halifax Johnston Nash Wayne Wilson

STATE TRANSPORTATION **IMPROVEMENT PROGRAM**

Division 4

4



DRAFT STIP FY 2015-2025 STI Projects

DIVISION 4

٠	BRIDGES FUNDED THROUGH STI
×,	STATEWIDE AVIATION
Χ,	REGIONAL AVIATION
Χ,	DIVISION AVIATION
Ţ	DIVISION FERRY
良	REGIONAL RAIL
R	DIVISION RAIL
	REGIONAL TRANSIT
H	DIVISION TRANSIT
	SAFETY
	TRANSITION *
	TRANSITION *
_	INTERSTATE MAINTENANCE
	STATEWIDE HIGHWAY
	REGIONAL HIGHWAY
	DIVISON HIGHWAY
	DIVISION BIKE/PEDESTRIAN
	INTERSTATE ROUTE
	US ROUTE
	NC ROUTE
	SECONDARY ROAD
	UNDER CONSTRUCTION
L!	
	WATER FEATURES


* Note: Reflects 108 of the Major Transition Projects

Note: FY 2015 projects represent major projects not let as of November 2014

HIGHWAY PROGRAM

TYPE OF WORK / ESTIMATED COST IN THOUSANDS / PROJECT BREAKS

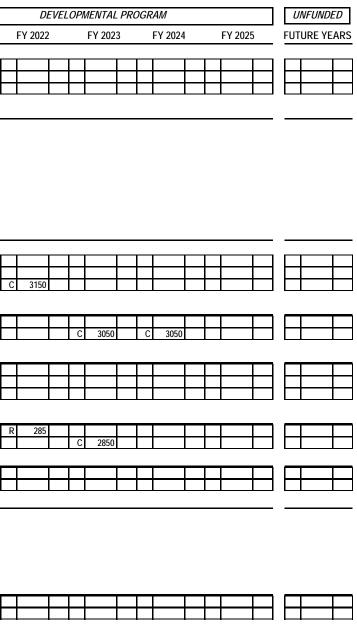
				TOTAL	PRIOR					ITPE	OF WORK	ESTIMATE		10054	AND5/I	PROJECT	BREAKS						
COUNTY ROUTE/CITY	ID	LOCATION / DESCRIPTION		PROJECT COST	YEARS COST	SON		STATE	RANSPORT	ATION IMPR	OVEMENT I	PROGRAM			DEVELC	OPMENTAL F	PROGRAI	И			UNFL	INDED	
	NUMBER		(MILES)	(THOU)	(THOU)		Y 2015	FY 2016	FY 2017	FY 2018	FY 2019	FY 2020	FY 2021	FY 2	022	FY 2023	FY 2	024	FY	2025	FUTU		S
WAKE NC 00 <u>ROUTE/CITY</u> I - Interstate US or NC Routes SR - Secondary Road Various - multiple routes NEW ROUTE or City <u>IDENTIFICATI</u> Assigned to ea conception and project until con	ch project at remains with	I-40 TO NC 96 EAST OF HOMETOWN. WIDEN TO A FOUR-LANE FACILITY WITH A BYPASS OF HOMETOWN ON NEW LOCATION. Description. Project termini and a general work description. FUNDING SOURCE (2) See Highway Funding Key for an explanation of funding ca used for each project phase. FUNDING CATEGORY (1) Identifies the "STI" Funding Category for the project and any project breaks.	7.3	63,450	250	NHP R NHP M NHP U NHP NHP NHP NHP SW A SW B SW C	NC 3 T	0 NC 3 0 SR 1003 03 TO NC 96 0 0 0 0 0 0 0 0	C 9000 A	AKS ar	Phases Prelimir Mitigatio For oth	on, Utilities or (TY) (3) tion: g, Right of Wa Construction. or activities see	y, t	way, utilit by fundin nclude o of a proje with prop	TED COST fty, mitigation g category in ne or more fu act segment in osed work ty reduled year.	Preliminary and constru- current do unding type ndicates (0 pe or activ	ruction o ollars. (es. Mul Cash-Fl /ity begi	eering, cost e Cost n Iti-yea Iow Fu inning	I, right of estimates may ar funding unding) I in the	R 1 C 2		
(1) FUNDING	CATEGORY	(2) FUNDING KEY FOR HIG	GHWAY F	UNDING S	OURCE	S							(3) WOR	K TYPE	(ACTIVI	TY)							
DIV - Division EX - Exempt HF - State Do REG - Regiona SW - Statewid TRN -Transitio	ullars (Non-STI) al le	APD - Appalachian Developmen BOND (R) - Revenue Bond CMAQ - Congestion Mitigation DP - Discretionary or Demonstr ER - Emergency Relief Funds FED - Federal Rail Funds FLPI - Federal Lands Program HFB - Highway Fund Bridge Re HP - Federal-Aid High Priority HRRR - High Risk Rural Roads HSIP - Highway Safety Improve L - Local NHP - National Highway Perform	ation (Indian Res eplacement ement Prog	Program ram	N O R S S S S S S T T	HPIM - Nati - Others R - Rail-Hig (M) - State RTS - Safe TP - Surfac TPDA - Sur TPEB - Sur TPON - Sur TPOFF -Su - State Higl	ional High hway Safe Match Routes to e Transpoi face Trans face Trans rface Trans rface Trans nhway Trusi	school rtation Progra sportation Pro sportation Pro sportation Pro sportation Pro	nce Program gram - Direct gram, Enhand gram Bridge gram (Off Sy	(Interstate Ma Attributable ements (Bike On System B)		A - Acquis C - Const CG - Const G - Gradin I - Implem L - Landso M - Mitiga O - Opera P - Paving PE - Prelin R - Right	ruction atruction ility Stud ng and S entation caping tion tions l minary E of Way	dý Structure: Engineeri	s							



HIGHWAY PROGRAM

DIVISION 4													ТҮР	PE OF WO	ORK / ES	TIMATE	D COS	ST IN TH	IOUSAN	IDS / PRC	JECT B	REAKS
		10			TOTAL PROJ	YEARS				NSPORTA		י ר					OPMENTA					
COUNTY	ROUTE/CITY	ID NUMBER	LOCATION / DESCRIPTION	LENGTH	COST (THOU)	(THOU) FUNDS	FY 2015	FY	2016	FY 201	17	FY 2018	3 F	Y 2019	F	Y 2020		FY	2021	FY 2	022	FY 20
	I PROJECTS					_				_			_									
EDGECOMBE	SR 1250 (SPRINGFIELD ROAD)	U-4762	US 64 ALTERNATE TO SR 1243 (LEGGETT ROAD). WIDEN TO MULTI-LANES.	1.25	6504	Т Т Т							R U	1023 123				C 5	358			
		DIV																				
	BILITY STUDIES																					
EDGECOMBE FRANKLIN MARTIN NASH WAKE	US 64	FS-1504A	SR 1003 (ROLESVILLE ROAD) IN WAKE COUNTY TO US 17 IN WILLIAMSTON. UPGRADE TO INTERSTATE STANDARDS.	86.5																		
						SCHEDULE	D FOR FEASIBILIT	Y <u>STUDY</u>														
<u>FEDER</u> EDGECOMBE	AL BRIDGE PROJECTS US 258	B-4931	REPLACE BRIDGE NO. 22 OVER TOWN CREEK.		3472	HFB HFB												R M	315 7			
		HF				HFB														C 3	150	
EDGECOMBE	NC 33	B-4933 REG	REPLACE BRIDGE NO. 80 OVER TAR RIVER. REPLACE BRIDGE NO. 49 OVER TAR RIVER OVERFLOW.		7160	200 T T		\square] [R	860			C 305
EDGECOMBE	NC 42	B-4932	REPLACE BRIDGE NO. 28 OVER TAR RIVER.		6526	225 HFB HFB		R M	1000 1	0 500	0][
		HF				HFB				C 530	0											
EDGECOMBE	NC 97	B-5671 HF	REPLACE BRIDGE NO. 87 OVER SWIFT CREEK.		3135	HFB HFB] [R	285	C 285
EDGECOMBE	NC 111/NC 122	B-5655	REPLACE BRIDGE NO. 11 OVER TOWN CREEK.		3135	HFB HFB		F							R	285	71	C 2	850		+	
		HF																				
EDGECOMBE	SR 1006 (BULLUCK SCHOOL ROAD)	B-5316	REPLACE BRIDGE NO. 59 OVER TRIBUTARY OF COKEY SWAMP.		720	720																
		DIV																				
						UNDER CO	NSTRUCTION - PAI	RT OF BD-	5104 PRO JE	ст												
EDGECOMBE HALIFAX JOHNSTON NASH WAYNE WILSON	VARIOUS	BD-5104	DIVISION 4 PURCHASE ORDER CONTRACT BRIDGE REPLACEMENT PROJECTS AT SELECTED LOCATIONS.		17209	15209 STPOFF	R 200 C 1800	H] [
		DIV																				
						PART UNDE		I - BRIDGI	E PURCHASE	ORDER	CONTR	ACT (BPOC)										
MITIGA EDGECOMBE HALIFAX JOHNSTON NASH WAYNE WILSON	TION PROJECTS VARIOUS	EE-4904	ECOSYSTEM ENHANCEMENT PROGRAM FOR DIVISION 4 PROJECT MITIGATION.	2	12135	12135																
WESON						IN PROGRE	22															
						IN PROGRE											- •					

DIV - Division Category EX - Exempt Category HF - State Dollars (Non STI) REG - Regional Category SW - Statewide Category TRN - Transition Project



HIGHWAY PROGRAM

					TOTAL	PRIOR							TYPE OF WO	RK / ESTIMATED	COST IN THO)USANDS / P
		חו			PROJ	YEARS				STA	TE TRANSPO	ORTATION	PROGRAM			
COUNTY	ROUTE/CITY	id Number	LOCATION / DESCRIPTION	LENGTH		COST (THOU)	FUNDS	FY 2015	FY 2016	FY 201	7 FY	/ 2018	FY 2019	FY 2020	FY 2	2021 F
	RD ELIMINATION PROJECTS															-
EDGECOMBE HALIFAX JOHNSTON NASH	VARIOUS	W-5204	DIVISION 4 RUMBLE STRIPS, GUARDRAIL, SAFETY AND LIGHTING IMPROVEMENTS AT SELECTED LOCATIONS.		2477	2477										
WAYNE WILSON																
							DIVISION PI	JRCHASE ORDER	CONTRACT (DPC	C) - IN PROGR	ESS					
<u>CONG</u> EDGECOMBE NASH	ESTION MITIGATION PROJEC VARIOUS	<u>TS</u> C-5616	PROJECTS TO IMPROVE CONGESTION AND AIR QUALITY IN THE ROCKY MOUNT MPO.		898	I	CMAQ		C 449	C 44	9					
		EX														
EDGECOMBE JOHNSTON NASH	VARIOUS	C-5619	PROJECTS TO IMPROVE CONGESTION AND AIR QUALITY IN THE UPPER COASTAL PLAIN RPO.		744		CMAQ		C 372	C 37	2					
		EX														
EDGECOMBE NASH	ROCKY MOUNT	C-5112	EXPANSION AND UPGRADE OF TRAFFIC SIGNAL SYSTEM IN ROCKY MOUNT.		6382	6382										
		EX														
EDGECOMBE NASH	ROCKY MOUNT	C-4970	INTERSECTION IMPROVEMENTS AT VARIOUS LOCATIONS.		286	286	UNDER COI	NSTRUCTION								
		EX					EX B EX C EX D	ATLANTIC AVENU GEORGE STREET BENVENUE ROAI	F AND EAST GRAF JE AND THOMAS AND TARBORO AND TIFFANY BO AND BUCK LEON	STREET - UND STREET - UND DULEVARD - C	er Constru Er Constru Complete	CTION CTION	CONSTRUCTION	I		
EDGECOMBE	TARBORO	C-5113 EX	MAIN STREET SIGNAL SYNCHRONIZATION.		240	240										
							UNDER CO	NSTRUCTION								
ENHAI Alamance	NCEMENT (CALL PROJECTS) VARIOUS	E-5501	FREEDOM ROADS. INSTALL INTERACTIVE		224]	STPE	C 96			<u> </u>					
BEAUFORT BRUNSWICK BUNCOMBE CAMDEN			WAYSIDE SIGNAGE FOR DESIGNATED SITES.			[0	C 128								
CHOWAN CRAVEN DARE DURHAM																
EDGECOMBE GUILFORD HALIFAX LENOIR																
Pasquotank Washington																
WAYNE		TRN														
	STATE PROJECTS															
HALIFAX	I-95	I-5724 SW	NASH COUNTY LINE TO SR 1226 (BELLAMY LAKE ROAD). PAVEMENT REHABILITATION.	2	1100	l	NHPIM		C 1100							

TYPE OF WORK / ESTIMATED COST IN THOUSANDS / PROJECT BREAKS

FY 2022 FY 2023 FY 2024 FY 2025 FUTURE YEARS I I I I I I I I I I I I I I I I I I<	DEV	ELOPMENTAL PRO	GRAM		UNFUNDED
	FY 2022	FY 2023	FY 2024	FY 2025	FUTURE YEARS
			<u> </u>		
	· · · ·				

HIGHWAY PROGRAM

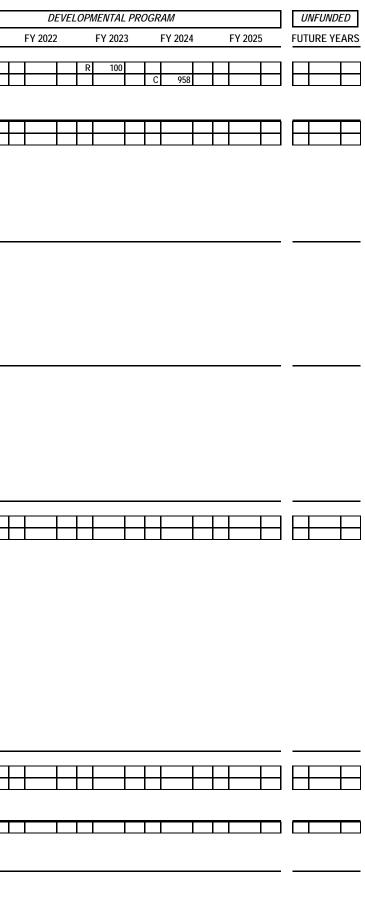
					TOTAL PRIOR	TYPE OF WORK / ESTIMATED COST IN THOUSANDS / PROJECT BREAKS	
		ID			PROJ YEARS COST COST	STATE TRANSPORTATION PROGRAM DEVELOPMENTAL PROGRAM	UNFUNDED
COUNTY	ROUTE/CITY	NUMBER	R LOCATION / DESCRIPTION	LENGTH	(THOU) (THOU) FUNDS FY 2015	FY 2016 FY 2017 FY 2018 FY 2019 FY 2020 FY 2021 FY 2022 FY 2023 FY 2024 FY 2025 F	FUTURE YEARS
<u>rura</u> Halifax	L PROJECTS NEW ROUTE	R-3822	NC 125 TO SOUTH OF US 158. CONSTRUCT TWO-LANE FACILITY ON NEW LOCATION	1.5	7126 T T T T T	Image: Second	
		DIV				SED BRIDGE OVER CHOCKOYOTTE CREEK TO NC 125, CONSTRUCT TWO-LANE FACILITY ON NEW LOCATION. E OVER CHOCKOYOTTE CREEK TO SERVICE ROAD/ PREMIER BOULEVARD, CONSTRUCT TWO-LANE FACILITY ON NEW LOCATION.	
<u>urbai</u> Halifax	N PROJECTS NC 125	U-5725	I-95 TO OLD FARM ROAD. WIDEN TO MULTI- LANES.	1.65	20526 T T	R 7945 Image: Constraint of the constrain	
		REG			Т		
FEASI CUMBERLAND HALIFAX HARNETT JOHNSTON NASH NORTHAMPTON ROBESON WILSON	BILITY STUDIES I-95	I-5133	CORRIDOR PLANNING AND FINANCE STUDY. SOUTH CAROLINA STATE LINE TO THE VIRGINIA STATE LINE.		10034 10034		
					PROGRAMMED FOR PLANN	G AND ENVIRONMENTAL STUDY ONLY	
<u>Fedef</u> Halifax	RAL BRIDGE PROJECTS NC 561	B-5662 HF	REPLACE BRIDGE NO. 93 OVER CONOCONNARA SWAMP.		1100 HFB HFB	R 100 C 1000	
HALIFAX	NC 561	B-4761 HF	REPLACE BRIDGE NO. 29 OVER LITTLE FISHING CREEK.		1910 240 HFB R 160 HFB U 10 HFB I	Image: Constraint of the constr	
HALIFAX	SR 1001 (JUSTICE BRANCH ROAD)	B-5657	REPLACE BRIDGE NO. 15 OVER BEAVERDAN SWAMP.	Λ	617 STPOFF STPOFF	R 29 1 </td <td></td>	
		DIV			DIVISION PURCHASE ORDE	ONTDACT	
HALIFAX	SR 1002 (RINGWOOD ROAD)	B-4537 HF	REPLACE BRIDGE NO. 127 OVER JACKET SWAMP.		1110 9 HFB HFB HFB	R 100 Image: Constraint of the second secon	
HALIFAX	SR 1003 (MOONLIGHT ROAD)	B-4935 HF	REPLACE BRIDGE NO. 120 OVER BRANCH OF DEEP CREEK.		575 HFB HFB	R 50 C 525 C	
HALIFAX	SR 1100 (BELLS BRIDGE ROAD)	B-5660 DIV	REPLACE BRIDGE NO. 65 OVER DEEP CREEK.		1436 STPOFF STPOFF		
HALIFAX	SR 1309 (SPRUILLS BRIDGE ROAD)	B-5665 HF	REPLACE BRIDGE NO. 138 OVER LITTLE FISHING CREEK.		259 HFB HFB		
					DIVISION PURCHASE ORDE	CONTRACT	

TYPE OF WORK / ESTIMATED COST IN THOUSANDS / PROJECT BREAKS

HIGHWAY PROGRAM

					TOTAL	PRIOR	2									TYPE	of Wof	rk / Es	TIMAT	ED CO	ST IN	THOUSA	٩N
		ID			PROJ COST	YEARS	S					STATE	TRANS	PORTA	TION I	PROG	RAM						
COUNTY	ROUTE/CITY	NUMBER	R LOCATION / DESCRIPTION	LENGTH) FUNDS	FY 2015		FY 2016		FY 2017		FY 201	8	FY	2019	F١	2020		F	FY 2021	
FEDER IALIFAX	AL BRIDGE PROJECTS SR 1310 (AIRLIE ROAD)	B-5672 HF	REPLACE BRIDGE NO. 134 OVER BEAR SWAMP.		1058		HFB HFB																
								URCHASE ORDE		RACT										_			
EDGECOMBE IALIFAX OHNSTON IASH VAYNE	VARIOUS	BD-5104	DIVISION 4 PURCHASE ORDER CONTRACT BRIDGE REPLACEMENT PROJECTS AT SELECTED LOCATIONS.		17209	15209	STPOFF STPOFF	R 200 C 1800															
VILSON		DIV																					
							PART UND	ER CONSTRUCT	ION - BRI	IDGE PURC	CHASE O	RDER CC	NTRAC1	(BPOC)									
<u>MITIGA</u> EDGECOMBE HALIFAX JOHNSTON NASH WAYNE WILSON	ITION PROJECTS VARIOUS	EE-4904	ECOSYSTEM ENHANCEMENT PROGRAM FOR DIVISION 4 PROJECT MITIGATION.	2	12135	12135																	
							IN PROGRE	SS															
HAZAR EDGECOMBE HALIFAX JOHNSTON NASH	D ELIMINATION PROJECTS VARIOUS	W-5204	DIVISION 4 RUMBLE STRIPS, GUARDRAIL, SAFETY AND LIGHTING IMPROVEMENTS AT SELECTED LOCATIONS.		2477	2477																	
WAYNE WILSON								URCHASE ORDE)c) - IN F	PROGRES	s										
ENHAN	ICEMENT (CALL PROJECTS)						DIVISION)) - IN I	ROORES											
ALAMANCE BEAUFORT BRUNSWICK BUNCOMBE CAMDEN CHOWAN CRAVEN DARE DURHAM EDGECOMBE GUILFORD HALIFAX LENOIR PASQUOTANK WASHINGTON WAYNE	VARIOUS	E-5501	FREEDOM ROADS. INSTALL INTERACTIVE WAYSIDE SIGNAGE FOR DESIGNATED SITES		224		STPE O	C 96 C 128	3 🗄														-
INTERS	STATE PROJECTS																						
JOHNSTON	I-40	I-4739 SW	ACCESS IMPROVEMENTS IN THE VICINITY OF EXISTING I-40/NC 42 INTERCHANGE.	2	9361	2691	NHP NHP Planning/	DESIGN IN PRO	GRESS -	COORDINA		H I-5111	R	920				С	2875		С	2875	<u> </u>
JOHNSTON	1-40	I-5817 SW	1.8 MILES EAST OF SR 1010 (CLEVELAND ROAD) TO 1 MILE EAST OF SR 1525 (CORNWALLIS ROAD). PAVEMENT REHABILITATION.	1	760		NHPIM					[С	760						
DIV - Division HF - State Dol SW - Statewid	llars (Non STI) REG - Reg	gional Cat	tegory								4-10									_			

TYPE OF WORK / ESTIMATED COST IN THOUSANDS / PROJECT BREAKS



HIGHWAY PROGRAM

DIVISION 4															TYPF	OF WO)RK / F	STIMA	TED CO)ST IN	THOU	SAND	S / PRO	JECT B	REAKS
						YEARS					STATE	TRAN	ISPORT	ΤΑΤΙΟΛ											OPMENTA
COUNTY	ROUTE/CITY	ID NUMBER	LOCATION / DESCRIPTION	LENGTH	COST (THOU)	(THOU) FUNDS	FY 2015		FY 2016		FY 2017		FY 20)18	FY	2019	F	FY 202	0		FY 2021	1	FY 20)22	FY 202
INTER: JOHNSTON	<u>STATE PROJECTS</u> I-40	I-5816 SW	WAKE COUNTY LINE TO 0.5 MILE EAST OF NC 42. PAVEMENT REHABILITATION.	2	2042	NHPIM]					1		С	2042									
JOHNSTON	I-40	I-5783 SW	SR 1211 (MORGAN ROAD) TO SAMPSON COUNTY LINE. PAVEMENT REHABILITATION.	10.6	25	NHPIM							C 2	25											
JOHNSTON	I-40	I-5782 SW	0.3 MILE EAST OF I-95 TO SR 1211 (MORGAN ROAD). PAVEMENT REHABILITATION.	1	850	NHPIM							C 8	50											
JOHNSTON	I-40	I-5781 SW	1.1 MILES EAST OF NC 242 TO 0.3 MILES EAST OF I-95. PAVEMENT REHABILITATION.	1.6	2900	NHPIM							C 290	00											
Johnston Sampson	1-40	I-5723 SW	0.6 MILES EAST OF SR 1211 (MORGAN ROAD) IN JOHNSTON COUNTY TO 2 MILES EAST OF JOHNSTON COUNTY LINE IN SAMPSON COUNTY. PAVEMENT REHABILITATION.	12.6	2260	NHPIM		C	2260																
JOHNSTON WAKE	I-40	I-5111	I-440 / US 64 (EXIT 301) TO NC 42 (EXIT 312). ADDITIONAL LANES AND ITS DEPLOYMENT ON ALTERNATE ROUTES FOR TRAFFIC MANAGEMENT.	11	157009	SW BA	I-440 / US 64 (EXI US 70 BUSINESS WAKE COUNTY L	S (EXIT 3	7500 7500 0 US 70 1 06) TO JC	BA R BB R BUSINES	7500 849 7500 S (EXIT 30	BA BA BB D6)	C 1325 C 1075 C 733		C 1	13250 A 10750 B 7333 B		13250 10750 7333	BA	\square	13250				
JOHNSTON	I-95	I-5786 SW	0.4 MILE NORTH OF US 70 BYPASS TO 0.2 MILE NORTH OF NC 222. PAVEMENT REHABILITATION.	11.4	160	PLANNING NHPIM	/ DESIGN IN PROC	GRESS -	COORD	NATE WI	TH R-2828	8 AND F		60											
JOHNSTON	I-95	I-5784 SW	SR 1162 (BLACK CREEK ROAD) TO 0.4 MILE NORTH OF US 70 BYPASS. PAVEMENT REHABILITATION.	9.7	9000	NHPIM							C 900	00											
JOHNSTON	I-95	I-5303 SW	JOHNSTON COUNTY LINE (MILE POST 77) TO EAST OF 1-40 (MILE POST 84). PAVEMENT REHABILITATION.	6.1	4650	NHPIM	C 4650																		
JOHNSTON	I-95	ŀ-3318	US 70 (EXIT 97) TO US 301 (EXIT 107). PAVEMENT AND BRIDGE REHABILITATION.	10.7	30858	BA TRN BB	US 70 (EXIT 97) T NORTH OF SR 10 REPLACE BRIDG /DESIGN IN PROG	001 (MILI GE NO. 1	EPOST 10	1001 (MII 00) TO US	301 (EXI	T 107)			R LITTLE	ERIVER	- RIGHT	ſ OF W/	AY IN PRO	OGRES	 ss				
<u>rurai</u> Johnston	L PROJECTS NC 42	R-3825	US 70 TO SR 1003 (BUFFALOE ROAD).	6	30196	9896 T		R	3100	В			0 470	00 0	П					Щ					
			WIDEN TO MULTI-LANES.			DIV B	US 70 AT CLAYTO EAST OF SR 1902)2 (GLEN	LAUREL	ROAD) T			ROAD) -		ete										
JOHNSTON	NC 42	R-3410	NC 50 TO US 70 BUSINESS. WIDEN TO MULTI- LANES.	8	90958	T T T T T T T	/DESIGN IN PROG		A" COM											R U R U	9134 1096 55562 667	A B			C 15236
		REG					US 70 BYPASS TO NC 50 TO US 70 E					_TI-LAN	ES	I							I				C 9597
JOHNSTON	SR 1003 (BUFFALO ROAD)	R-5718 DIV	US 70 TO SR 1934 (OLD BEULAH ROAD). WIDEN TO THREE LANES.	1.3	7239	NHP NHP NHP									R U	560 67				C	6612				
DIV - Division HF - State Do SW - Statewic	ollars (Non STI) REG	Exempt Categ - Regional Cat Transition Pro	egory							4-11															COST AN SIGNIFI

		D	FVFI	OPI	IENTAL	PR	CAR	АМ					UNFUNDED
		FY 2022		011	FY 202			FY 2024	l		FY 20	25	FUTURE YEARS
-			-					202					
	1	1									-		
	<u> </u>												
	1												
A													
BA													
	<u> </u>											1 1	
	1	1											·
	1												·
	1												·
	1												C 5000 BA
													C 5000 BA
										_			
												_	
A A							_						
				С	15236	A	С	15236	A	С	1523	87 A	
B B	L								\vdash	\square			
	l			С	9597	В	С	9597	В	С	959	96 B	
	1	I											
	<u> </u>												

HIGHWAY PROGRAM

DIVISION 4

DIVISION 4					TOTAL PRIOR					TYPE OF	WORK / ESTIM	ATED C	OST IN THO	USANDS	/ PROJEC	T BREAK	S			
		ID			PROJ YEARS COST COST			STATE TR	ANSPORTATIC	ON PROGRAM	1				DE	VELOPME	ENTAL PRO	OGRAM		UNFUNDEL
COUNTY	ROUTE/CITY	NUMBER	LOCATION / DESCRIPTION	LENGTH	(THOU) (THOU)	FUNDS FY 2015	FY 2016	FY 2017	FY 2018	FY 2019	9 FY 20	20	FY 2	021	FY 2022	F	Y 2023	FY 2024	FY 2025	FUTURE YEA
<u>Rura</u> Johnston	AL PROJECTS SR 1913 (WILSON'S MILLS ROAD)	R-5722 DIV	SR 1501 (SWIFT CREEK ROAD) TO EAST OF SR 1908 (FIRE DEPARTMENT ROAD). INTERSECTION IMPROVEMENTS AT WILSON'S MILLS ELEMENTARY SCHOOL.	0.3	1079	T T			R 192 U 23		C 86	64								
Johnston Wake	NEW ROUTE (FUTURE NC 540)	R-2829* SW	EASTERN WAKE FREEWAY / TRIANGLE EXPRESSWAY SOUTHEAST EXTENSION (RALEIGH OUTER LOOP), I-40 TO US 64 / US 264 BYPASS. FREEWAY ON NEW LOCATION	10.8		BOND R T BOND R T BOND R BOND R BOND R BOND R T BOND R T T BOND R T T BOND R BOND R T BOND R													R 18800 R 18800 U 1550 U 1550 	M 16273 C 150865 C 264434
						PLANNING / DESIGN IN PROGR	ESS - NORTH CARO	LINA TURNPIKE	AUTHORITY PRO	DJECT - COORD	DINATE WITH I-51	11								
Johnston Wake	NEW ROUTE (FUTURE NC 540)	R-2828*	SOUTHERN WAKE FREEWAY / TRIANGLE EXPRESSWAY SOUTHEAST EXTENSION (RALEIGH OUTER LOOP), US 401 TO I-40. CONSTRUCT FREEWAY ON NEW LOCATION.	8.7		BOND R T T BOND R BOND R T								F F U M C C	R 15300 R 22800 J 2000 M 30363 C 67917 C 86367			C 67916 C 86366		
		SW																		_
JOHNSTON	NEW ROUTE	R-3618 DIV	SR 1553 (SHOTWELL ROAD) SOUTHWEST OF US 70 TO NC 42 EAST OF CLAYTON. CONSTRUCT TWO LANE ROAD ON MULTI- LANE RIGHT OF WAY.	5	30548	PLANNING / DESIGN IN PROGR	ESS - NORTH CARO	DLINA TURNPIKE	AUTHORITY DES	SIGN-BUILD PR	OJECT - COORDI		TH I-5111					R 6665 U 1600	R 6665	C 15618
LIDEA	N PROJECTS																			
Johnston	US 301 NC 96	U-3464 REG	NC 96 TO SR 1007 (BRODGEN ROAD). WIDEN TO MULTI-LANES.	3.7		NHP NHP NHP NHP										RU	8480 1018		C 7486	C 14972
JOHNSTON	US 301 NC 39 NC 96	U-5726	SR 1623 (BOOKER DAIRY ROAD) TO SR 2302 (RICKS ROAD). CONSTRUCT ACCESS MANAGEMENT IMPROVEMENTS.	1.6		NHP NHP NHP NHP										R U	2704 324		C 5145	C 5144
		REG																		
JOHNSTON	SR 1923 (BOOKER DAIRY ROAD EXTENSION)	U-3334 DIV	US 70 BUSINESS WEST OF SMITHFIELD TO US 301 (BRIGHT LEAF BOULEVARD) IN SMITHFIELD. CONSTRUCT TWO LANE ROAD PART ON NEW LOCATION.	3.7	32441 22051	A US 70 BUSINESS TO	•	,												
Johnston	SR 2302 (RICKS ROAD)	U-5795 DIV	US 70 TO US 301. WIDEN TO THREE LANES.	0.8	3984	DIV B SR 1003 (BUFFALO T T T T T T			JLEVARD)	R 605 U 73			C 33	06						
FRANKLIN GRANVILLE HARNETT JOHNSTON WAKE	VARIOUS	U-4850	CAPITAL AREA METROPOLITAN PLANNING ORGANIZATION (CAMPO) PLANNING (PL) SUPPLEMENT.		13569 7569	STPDA PE 1200 L PE 300		PE 1200 PE 300	PE 1200 PE 300			\square								
		DIV																		
						FORMERLY U-9999B - IN PROG	RESS													

DIV - Division Category EX - Exempt Category HF - State Dollars (Non STI) REG - Regional Category SW - Statewide Category TRN - Transition Project

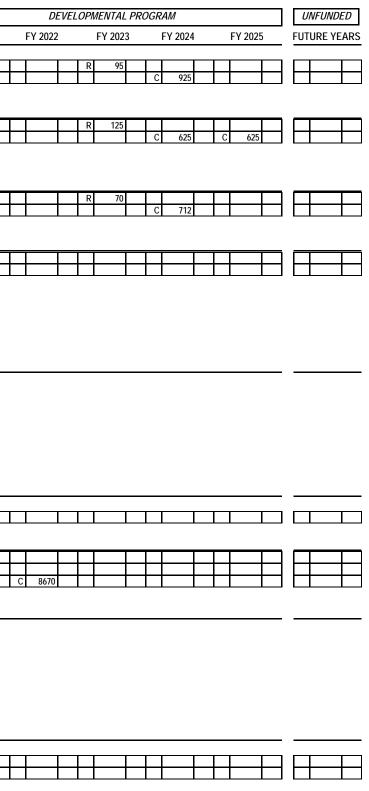
HIGHWAY PROGRAM

					TOTAL	PRIOR					TYPE OF WO	ORK / ESTIMATED	COST IN THOUS	ANDS / PROJECT	BREAKS			
		ID				YEARS			STATE TR	ANSPORTATIC	N PROGRAM		1	DEVE	ELOPMENTAL PR	OGRAM		UNFUNDEL
COUNTY	ROUTE/CITY	NUMBEI	R LOCATION / DESCRIPTION	LENGTH	(THOU)	(THOU) FUNDS	FY 2015	FY 2016	FY 2017	FY 2018	FY 2019	FY 2020	FY 2021	FY 2022	FY 2023	FY 2024	FY 2025	FUTURE YEA
	PROJECTS	11 4725			74/04	STPDA			- T - T		C 7956	C 11113	C 11113	C 11113	C 11113	C 11113	C 11113	
FRANKLIN GRANVILLE	VARIOUS	U-4735	CAPITAL AREA METROPOLITAN PLANNING ORGANIZATION (CAMPO) STPDA FUNDS -	3	74634	STPDA					C 7930	6 1113	C IIII3	0 11113	0 1113	6 1113	6 1113	
HARNETT			RESERVED FOR FUTURE PROGRAMMING.															
Johnston Wake																		
		DIV																
FRANKLIN	VARIOUS	U-5118	OPERATIONAL IMPROVEMENTS FOR		20820	13485 STPDA	R 500	R 100										
GRANVILLE		0 0110	SAFETY AND CONGESTION MITIGATION.		20020	L	R 100	R 25										
HARNETT JOHNSTON							C 4500 C 1125	C 788 C 197										
WAKE																		
		DIV																
55 4 010						PLANNING,	DESIGN, RIGHT C	OF WAY AND CONS	TRUCTION BY OTHE	RS - IN PROGRE	SS.							
CUMBERLAND	ILITY STUDIES I-95	I-5133	CORRIDOR PLANNING AND FINANCE		10034	10034												
HALIFAX			STUDY. SOUTH CAROLINA STATE LINE TO THE VIRGINIA STATE LINE.)														
Harnett Johnston																		
NASH																		
NORTHAMPTON ROBESON																		
WILSON																		
						PROGRAM	MED FOR PLANNIN	NG AND ENVIRONN	IENTAL STUDY ONL	Y			<u> </u>					
Johnston	AL BRIDGE PROJECTS I-95	B-4937	REPLACE BRIDGE NO. 118 AND BRIDGE NO.).	10200	HFB					R 900							
		HF	119 OVER CSX RAILROAD.			HFB							C 9300					
JOHNSTON	SR 1124	B-5663	REPLACE BRIDGE NO. 46 OVER MILL CREE	K.	1210	HFB							R 110					
	(REEDY POND					HFB								C 1100				
	CHURCH ROAD)	HF																
JOHNSTON	SR 1185	B-4770	REPLACE BRIDGE NO. 32 OVER HANNAH CREEK.		2545	100 HFB HFB			R 220	C 2225			▏┝ ┥╸┥		++-+			
	(JOYNER BRIDGE ROAD)								III	0 2220	RRRRR		J <u>L I – I</u>			I I I		
		HF																
JOHNSTON	SR 1201	B-4771	REPLACE BRIDGE NO. 11 OVER MILL CREE	v	2741	100 HFB			R 240			 					 	
JOHN310N	(RICHARDSON BRIDGE	D-4//1	REFERCE DRIDGE NO. IT OVER MILE CREE	.N.	2741	HFB			M 1									
	ROAD)					HFB				C 2400								
		HF																
JOHNSTON	SR 1550	B-5654	REPLACE BRIDGE NO. 141 OVER WHITE O	٩K	634	STPOFF						R 30						
	(WINSTON ROAD)	5.1.4	CREEK.			STPOFF							C 302	C 302				
IOUNICTON	00.4555	DIV			4000			· · · · · · ·	 				D 100	- I I I	 		<u> </u>	·
JOHNSTON	SR 1555 (BARBOUR MILL	B-5664	REPLACE BRIDGE NO. 145 OVER SWIFT CREEK.		1980	HFB HFB							R 180	C 1800				
	ROAD)																	
		HF																
JOHNSTON	SR 1738	B-5659	REPLACE BRIDGE NO. 432 OVER CATTAIL		326	STPOFF						R 16						
	(EATMON ROAD)	DIV	CREEK.			STPOFF							C 155	C 155				
						DIVISION P	URCHASE ORDER	CONTRACT										
DIV - Division (Category EX - Ex	xempt Cate	gory					4	1-13								E PRELIMINARY	
HF - State Doll SW - Statewide	ars (Non SII) REG - F Category TRN - Tr	Regional Ca	egory bject												SIGNIFICAN		VAILABLE	

TYPE OF WORK / ESTIMATED COST IN THOUSANDS / PROJECT BREAKS

HIGHWAY PROGRAM

DIVISION 4					l prior J years					674		MCDO				RK / ES	TIMA	TED CO	ST IN	THOUS	ANDS / P			
COUNTY	ROUTE/CITY	ID NUMBER	LOCATION / DESCRIPTION LENGT	COST	COST (THOU) FU	NDS	FY 2015	FY 2	2016	57A FY 20			2018	N PROG	2019	F١	Y 2020)		Y 2021	F	Y 2022	VELOPM	FY 202
<u>Fedei</u> Johnston	RAL BRIDGE PROJECTS SR 2123 (OLD DAM ROAD)	B-5661	REPLACE BRIDGE NO. 243 OVER LITTLE RIVER.	1020																			R	95
		HF			DIVIS	SION PUF	RCHASE ORDER	CONTRACT	г															
JOHNSTON	SR 2143 (BEULAHTOWN ROAD)	B-4562	REPLACE BRIDGE NO. 216 OVER LITTLE BUFFALO CREEK.	1384		OFF																	R	125
		DIV																						
JOHNSTON	SR 2159 (BOTTLENECK ROAD)	B-5667 HF	REPLACE BRIDGE NO. 231 OVER LITTLE BUFFALO CREEK.	782	HFB HFB																		R	70
		III			DIVIS	SION PUF	RCHASE ORDER	CONTRACT	Г															
EDGECOMBE HALIFAX JOHNSTON NASH WAYNE WILSON	VARIOUS	BD-5104	DIVISION 4 PURCHASE ORDER CONTRACT BRIDGE REPLACEMENT PROJECTS AT SELECTED LOCATIONS.	17209		OFF I OFF (
WILSON		DIV																						
					PAR	T UNDER		N - BRIDGE	PURCHASE	ORDER	CONTR	ACT (BP	OC)											
MITIG EDGECOMBE HALIFAX JOHNSTON NASH WAYNE WILSON	ATION PROJECTS VARIOUS	EE-4904	ECOSYSTEM ENHANCEMENT PROGRAM FOR DIVISION 4 PROJECT MITIGATION.	12135	5 12135																			
WILSON																								
HAZA	RD ELIMINATION PROJECTS				IN PI	ROGRES	S																	
JOHNSTON	US 70	W-5107 SW	SR 2305 (FIRETOWER ROAD) TO EAST OF SR 2310 (DAVIS MILL ROAD/STEVENS CHAPEL ROAD). SAFETY IMPROVEMENTS.	18649	1750 HSIF) (C 5633	C 5	633	C 563	33													
JOHNSTON	US 70	W-5600 DIV	US 70 BUSINESS TO NEUSE RIVER BRIDGE. CONVERT TO FREEWAY WITH INTERCHANGES AT SR 1501 (SWIFT CREEK ROAD) AND SR 1919 (WILSON'S MILLS ROAD).	30914	HSIF HSIF	>							1380 526			C	8669		C	8669	C	8670		
EDGECOMBE HALIFAX JOHNSTON NASH WAYNE WILSON	VARIOUS	W-5204	DIVISION 4 RUMBLE STRIPS, GUARDRAIL, SAFETY AND LIGHTING IMPROVEMENTS AT SELECTED LOCATIONS.	2477	2477																			
								CONTRACT																
	ESTION MITIGATION PROJEC					-	RCHASE ORDER					,1												
CHATHAM DURHAM FRANKLIN GRANVILLE JOHNSTON ORANGE	VARIOUS	C-5565	TRIANGLE J COUNCIL OF GOVERNMENTS TRANSPORTATION DEMAND MANAGEMENT PROGRAM - PHASE II.	4422		NQ	1 482 A 1 430 A		572 A 496 A		20 A 79 A		640 A 603 A								++			
WAKE		EX			EX		EVELOP FLEXIB																	
DIV - Divisior HF - State Do SW - Statewio	ollars (Non STI) REG - Re	empt Categ egional Cate nsition Pro	egory						4-14														CO: Si	ST AN IGNIFI



HIGHWAY PROGRAM

					TOTAL											TYPE O		./ E211	WATED		THUU	JAINI
		ID				YEARS COST						STA	ATE TRA	ANSPOR	TATION	PROGRA	М					
COUNTY	ROUTE/CITY	NUMBER	R LOCATION / DESCRIPTION	LENGTH		(THOU) F	UNDS	FY 2015		FY 2	2016	FY 20)17	FY 20	018	FY 20	19	FY 2	2020		FY 202 ⁻	I
FRANKLIN GRANVILLE JOHNSTON	ESTION MITIGATION PROJEC VARIOUS	<u>TS</u> C-5604	PROJECTS TO IMPROVE CONGESTION AND AIR QUALITY IN THE CAPITAL AREA MPO.		11695	CM	MAQ			C 5	857	C 58	38			<u> </u>						
WAKE		EX																				
Edgecombe Johnston Nash	VARIOUS	C-5619	PROJECTS TO IMPROVE CONGESTION AND AIR QUALITY IN THE UPPER COASTAL PLAIN RPO.		744	CN	MAQ			С	372	C 3	72									
		EX																				
INTERS	STATE PROJECTS																					—
NASH	I-95	I-5725 SW	1 MILE NORTH OF NC 58 TO SR 1700 (OAK LEVEL ROAD). PAVEMENT REHABILITATION.	4.6	4940	NH	1PIM			C 4	940											
NASH	I-95	I-5726 SW	SR 1524 (RED OAK-BATTLEBORO ROAD) TO HALIFAX COUNTY LINE. PAVEMENT REHABILITATION.	7.9	3915	NH	IPIM			C 3	915											_
NASH	I-95	I-5761 SW	1.1 MILES NORTH OF SR 1603 (OLD CARRIAGE ROAD) TO 1.7 MILES NORTH OF SR 1700 (OAK LEVEL ROAD). PAVEMENT REHABILITATION.	1.7	1900	NH	IPIM	<u> </u>				C 19	00) 🗖		
NASH	I-95	I-5841 SW	SR 1745 (BEND OF THE RIVER ROAD) TO 1 MILE NORTH OF NC 58. PAVEMENT REHABILITATION.	2.6	2500	NH	1PIM											C 2	2500			
RURAL	L PROJECTS																					
NASH	SR 1770 (EASTERN AVENUE)	R-5720	SR 1003 (RED OAK ROAD) TO SR 1603 (OLD CARRIAGE ROAD). WIDEN TO MULTI-LANES.	2.5	30708	T T T													5126 735	R U	6126 735	
		DIV								11		8 8								. <u></u>		
NASH	ROCKY MOUNT NORTHERN CONNECTOR	R-2823 TRN	SR 1604 (HUNTER HILL ROAD) TO US 301 IN ROCKY MOUNT. WIDEN TO MULTI-LANES, PART ON NEW LOCATION.	4.5	68894	54810 ST ST					505 016	RG 5 CG 30		RG 5 CG 30		RG 5 CG 30		\pm				
						co		GARVEE B			32 1 MILI			2008-2010	,							
URBAN	N PROJECTS							GARVEL D					ACKIT	2000-2017	, 					·		—
NASH	I-95	U-5026 DIV	SR 1770 (SUNSET AVENUE). CONVERT GRADE SEPARATION TO AN INTERCHANGE.		43000	200 NH NH										R 90	00	R 9	0000	C	8267	_
						PL	.anning/d	ESIGN IN P	ROGRI	ESS												
NASH	US 301 BYPASS	U-3330	NC 43/NC 48 (BENVENUE ROAD) TO SR 1836 (MAY DRIVE) IN ROCKY MOUNT. ADD AN ADDITIONAL LANE IN EACH DIRECTION.	2.3	34614	1941 NH NH NH	ΗP	R 3563 U 3625		R 3	562	M	23					\mp				
		REG				NH							23	C 73	00	C 73	00	C 7	/300			
						PL	ANNING/D	ESIGN IN P	ROGRI	FSS												
NASH	SR 1604 (HUNTER HILL ROAD)	U-3621	SR 1613 (NORTH WINSTEAD AVENUE) TO NC 43/NC 48 (BENVENUE ROAD) IN ROCKY MOUNT. WIDEN TO MULTI-LANES.	2.4	28324	20524 T T					800 A			C 20	00 A	C 20	00 A	C 2	2000 A			
						DIV		SR 1613 (NO SR 1616 (CO					•		,		STRUCTIO	ЛС				
							ANNING/D	ESIGN IN P	ROGRI	ESS												
NASH	SR 1616 (COUNTRY CLUB ROAD)	U-3331 TRN	US 64 BUSINESS TO SR 1541 (JEFFREYS ROAD) IN ROCKY MOUNT. WIDEN TO MULTI- LANES.	1.1	17851	17851																
						1111		STRUCTION														
						UN	IDER CON	STRUCTION	N													-

DS /	PRO.	JECT	BREAKS
------	------	------	--------

	D	EVELO	PME	NTAL	PRO	GR,	4 <i>M</i>				UNFUNDED
	FY 2022		F	Y 2023	3		FY 2024		FY 20	25	FUTURE YEARS
1	1										·
	1		Т							П	
	1		_								· · · · · · · · · · · · · · · · · · ·
I	<u> </u>		-								
С	5662		С	5662		С	5662				
			-					 		\square	
	•							 			
	1		Т								
С	8267		С	8266							
			Ŧ							Ħ	
			╪							Ħ	
	•										
E		\square									

HIGHWAY PROGRAM

					ΤΟΤΑΙ	PRIOR						TYPE OF W	/ORK / ESTIM	ATED COS	IN THOUSA	NDS / PROJECT	BREAKS			
		ID			PROJ	YEARS			STA	TE TRANSF	PORTATION	I PROGRAM				DEVE	ELOPMENTAL PI	ROGRAM		UNFUNDED
COUNTY	ROUTE/CITY	NUMBER	R LOCATION / DESCRIPTION	LENGTH	(THOU)	(THOU) FUND:	S FY 2015	FY 201	6 FY 20	17 F	Y 2018	FY 2019	FY 20	20	FY 2021	FY 2022	FY 2023	FY 2024	FY 2025	FUTURE YEA
	LITY STUDIES	1 5100			10024	10034		_												
CUMBERLAND HALIFAX	I-95	I-5133	CORRIDOR PLANNING AND FINANCE STUDY. SOUTH CAROLINA STATE LINE TO		10034	10034														
HARNETT			THE VIRGINIA STATE LINE.																	
Johnston Nash																				
NORTHAMPTON																				
ROBESON																				
WILSON																				
						PPOCP	AMMED FOR PLANN		NIMENTAL STU											
EDGECOMBE	US 64	FS-1504A	SR 1003 (ROLESVILLE ROAD) IN WAKE	86.5		FROOM			JINIMENTAL STOL	TONET										
FRANKLIN			COUNTY TO US 17 IN WILLIAMSTON. UPGRADE TO INTERSTATE STANDARDS.																	
Martin Nash																				
WAKE																				
FEDER	AL BRIDGE PROJECTS					SCHEDU	ILED FOR FEASIBIL	ITY STUDY												
NASH	US 64 ALTERNATE	B-5670	REPLACE BRIDGE NO. 29 OVER TAR RIVER.		5118	HFB HFB											R 465			
						HFB											IVI 3	C 4650		
		HF																		
NASH	US 301	B-5124	REPLACE BRIDGE NO. 151 OVER SWIFT	_	6804	704 STPON	C 6100													
		REG	CREEK, BRIDGE NO. 141 AND BRIDGE NO. 85 OVER SWIFT CREEK OVERFLOW.	5																
						RIGHT C	F WAY IN PROGRE	<u>s</u> s												. <u></u>
NASH	SR 1105	B-5668	REPLACE BRIDGE NO. 103 OVER TRIBUTARY OF TURKEY CREEK.	Y	1430	HFB HFB] [+ + +				┯┑╒	R 130	C 1300				
	(OLD MIDDLESEX ROAD)	HF	of Tokkel oneek.													0 1300				
NASH	SR 1302	B-5669	REPLACE BRIDGE NO. 143 OVER STONEY		1626	HFB		ידי ר							R 150					
	(VICK ROAD)		CREEK.			HFB HFB] [+ $+$ $+$				┯╕╒	M 1	C 1475				┨┝╂──╊
		HF				111 D						1 1 1				0 1475]
NASH	SR 1310	B-5658	REPLACE BRIDGE NO. 126 OVER BIG		660	STPOFF											R 31			
	(TAYLOR'S GIN ROAD)		PEACHTREE CREEK.			STPOFF												C 315	C 314	
		DIV																		
EDGECOMBE	VARIOUS	BD-5104	DIVISION 4 PURCHASE ORDER CONTRACT		17209	DIVISION 15209 STPOFF	R 200	R CONTRACT												
HALIFAX	VIIII000	55 0101	BRIDGE REPLACEMENT PROJECTS AT SELECTED LOCATIONS.		17207	STPOFF														
JOHNSTON			SELECTED LOCATIONS.																	
NASH WAYNE																				
WILSON																				
		DIV																		
MITICA						PART U	NDER CONSTRUCT	ON - BRIDGE PU	RCHASE ORDER	CONTRACT	(BPOC)									
EDGECOMBE	TION PROJECTS VARIOUS	EE-4904	ECOSYSTEM ENHANCEMENT PROGRAM FO	R	12135	12135														
HALIFAX			DIVISION 4 PROJECT MITIGATION.																	
Johnston Nash																				
WAYNE																				
WILSON																				
						IN PROG	RESS													

DIV - Division Category EX - Exempt Category HF - State Dollars (Non STI) REG - Regional Category SW - Statewide Category TRN - Transition Project

TYPE OF WORK / ESTIMATED COST IN THOUSANDS / PROJECT BREAKS



HIGHWAY PROGRAM

					TOTAL	PRIOR								T	YPE OF WO	RK / EST	IMATED (COSTIN	I THOUS	AND
		ID			PROJ COST	YEARS					STA	ATE TRAN	ISPORTA	TION PI	ROGRAM			1 [
COUNTY	ROUTE/CITY	NUMBER	LOCATION / DESCRIPTION	LENGTH		(THOU) F	FUNDS	FY 2015	F	Y 2016	FY 20	017	FY 201	8	FY 2019	FY	2020		FY 2021	
HAZA	RD ELIMINATION PROJECTS																			
NASH	US 301	W-5108 TRN	NORTH OF SR 1845 (PORTER ROAD) TO BURROWS STREET. SAFETY IMPROVEMENTS.	6.6	1175	1175														
						UI	NDER CON	ISTRUCTION												
edgecombe Halifax Johnston Nash Wayne	VARIOUS	W-5204	DIVISION 4 RUMBLE STRIPS, GUARDRAIL, SAFETY AND LIGHTING IMPROVEMENTS AT SELECTED LOCATIONS.		2477	2477												·		
WILSON																				
						DI	IVISION PL	IRCHASE ORDEF		ACT (DPOC) - IN PROG	RESS								
	ESTION MITIGATION PROJEC				000		MAQ		С	449	C 4	49		<u> </u>						—
EDGECOMBE NASH	VARIOUS	C-5616 EX	PROJECTS TO IMPROVE CONGESTION AND AIR QUALITY IN THE ROCKY MOUNT MPO.		898				U	449		49								
EDGECOMBE	VARIOUS	C-5619	PROJECTS TO IMPROVE CONGESTION AND		744		MAQ		С	372	C 3	72								—
JOHNSTON NASH	VARIOUS	C-3019	AIR QUALITY IN THE UPPER COASTAL PLAIN RPO.		744					572			-1		<u> </u>	-	- 1 - 1		ł	
		EX																		
NASH	NASHVILLE	C-5545 EX	WASHINGTON STREET, NC 58 (FIRST STREET) TO CHURCH STREET AND ALSTON STREET, CIRCLE DRIVE NORTH TO CIRCLE DRIVE SOUTH. CONSTRUCT SIDEWALKS.		172	172														
NASH	ROCKY MOUNT	C-5549	NASHVILLE ROAD, RALEIGH ROAD, WINSTEAD AVENUE AND RALEIGH STREET. CONSTRUCT SIDEWALKS.		533	C	MAQ I	ISTRUCTION PE 43 PE 11 C 383												Ŧ
		EX				L		C 96												1
NASH	ROCKY MOUNT	C-5548 EX	BENVENUE STREET, TARBORO STREET, FALLS ROAD, FRANKLIN STREET, LEGETT ROAD, AND CHURCH STREET. CONSTRUCT		469	47 C L	MAQ	C 338 C 84												\pm
			SIDEWALKS.																	
NASH	ROCKY MOUNT	C-5547 EX	NASHVILLE ROAD AND GRACE STREET. Construct sidewalks.		287	287														
						UI	NDER CON	ISTRUCTION												
NASH	ROCKY MOUNT	C-5546	BENVENUE ROAD (NC43/48) AT JEFFERYS ROAD. INTERSECTION IMPROVEMENTS.		146	16 C		C 104 C 26												\pm
		EX																		
EDGECOMBE NASH	ROCKY MOUNT	C-5112 EX	EXPANSION AND UPGRADE OF TRAFFIC SIGNAL SYSTEM IN ROCKY MOUNT.		6382	6382														
		EX																		
EDGECOMBE NASH	ROCKY MOUNT	C-4970	INTERSECTION IMPROVEMENTS AT VARIOUS LOCATIONS.		286	286		ISTRUCTION												
		EX				E) E)	X B X C X D	RALEIGH STREE ATLANTIC AVEN GEORGE STREE BENVENUE ROA SUNSET AVENUI	ue and t t and ta d and tii	Thomas S Rboro S Ffany Bo	reet - UN Reet - UN Jlevard -	DER CONS DER CONS COMPLET	STRUCTIO STRUCTIO E	N	DNSTRUCTION	I				

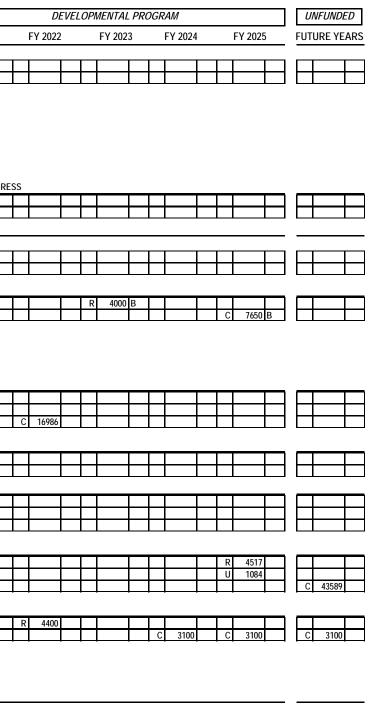
TYPE OF WORK / ESTIMATED COST IN THOUSANDS / PROJECT BREAKS

DEVE	LOPMENTAL PRO	OGRAM		UNFUNDED
FY 2022	FY 2023	FY 2024	FY 2025	FUTURE YEARS
			 .	

HIGHWAY PROGRAM


						PRIOR YEARS				CTAT					WORK /	ESTIN	ATED (:0ST	IN THO	JUSAN	IDS / PR			
COUNTY	ROUTE/CITY	id Number	LOCATION / DESCRIPTION	LENGTH	COST	COST (THOU) FUNDS	FY 2015	EV 1	2016	FY 2017		SPORTA		FY 201		FY 2	020	I L	FY 2	021	EV	2022	VELOPN	FY 2
	RURAL PROJECTS	NOMBER	LOCATION / DESCRIPTION	LENGIN	. ,		112013		2010	112017		112010	,	11201	,	112	020	·		021		2022		1120
lenoir Wayne	US 70 (GOLDSBORO BYPASS)	R-2554*	WEST OF NC 581 IN WAYNE COUNTY TO EAST OF SR 1323 (PROMISE LAND ROAD) IN LENOIR COUNTY. FOUR LANE DIVIDED FREEWAY ON NEW LOCATION.	20.5	364068	332763 NHP NHP	C 1125 D	CG	7545 BA (:G 7545	BA C	G 7545	BA CO	G 754	δBA			ΙĿ						
						BA TRN BB TRN C TRN D	WEST OF NC 581 T EAST OF SR 1300 EAST OF SR 1556 WEST OF SR 1714 IMPLEMENTATION NSTRUCTION - SEC	Salem C Wayne M (Creek R Of Intel	HURCH ROA IEMORIAL D OAD) TO EA LIGENT TRA	AD) TO EAS IRIVE) TO W AST OF SR ANSPORTA	ot of Sr Vest of 1323 (Pr Tion Sy	2 1556 (WA 5 SR 1714 (2 OMISE LA 2 STEMS (IT	Yne Mei Creek F Nd Roa (S)	Morial I Road) - .d) - Und	DRIVE) - UNDER C ER CONS	ONSTR STRUCI	UCTION TON							
WAYNE	US 117	R-5719	SR 1135 (COUNTRY CLUB ROAD). CONSTRUCT INTERCHANGE WITH US 117.		11640	NHP NHP			GARVEE D		ING \$00.			R 138		2019, P) [C 102			\pm		
	URBAN PROJECTS	DIV																· —						
WAYNE	US 13 (BERKELEY BOULEVARD	U-5724 REG	REALIGNMENT OF SR 1709 (CENTRAL HEIGHTS ROAD) AT BERKELEY BOULEVARD		1395	NHP NHP								R 27)			ΙE	C 11	25		\pm		
WAYNE	US 13 (BERKELEY BOULEVARD)	U-3609	SR 1560 (ROYAL AVENUE) TO NORTH OF SR 1705 (HOOD SWAMP ROAD) IN GOLDSBORO. WIDEN TO MULTI-LANES.	3	15687	4037 STP STP												I E	\pm	\pm		\pm	R	4000
							SR 1560 (ROYAL A SR 1003 (NEW HOI		•		,			UCTION										
						PLANNING/	DESIGN IN PROGR	ss				_					-							
WAYNE	US 70 BUSINESS (EAST ASH STREET)		SR 1579 (BERKELEY BOULEVARD) EAST TO US 70 BYPASS. WIDEN TO MULTI-LANES.	1.8	20091	T T T										-	772 333				C 1	16986		
		REG								-				_		-	-	. –	_					
WAYNE	US 117	U-5796 DIV	SR 1120 (O'BERRY ROAD). CONSTRUCT INTERCHANGE.		8676	NHP NHP				R 1380			(C 729	5			ΙĿ						
WAYNE	US 117	U-2714 REG	US 70 BYPASS TO SR 1306 (FEDELON TRAIL). WIDEN ROADWAY AND MAKE SAFETY IMPROVEMENTS.	. 1.12	20947	NHP NHP NHP						R 890 U 107				C 99	975		C 99	75		\exists		
WAYNE	SR 1003 (NEW HOPE ROAD)	U-3611	SR 1556 (WAYNE MEMORIAL DRIVE) TO SR 1713 (MILLER'S CHAPEL ROAD). WIDEN TO MULTI-LANES.	5.1	49190	T T T													\square	\pm		\exists		
		DIV										_					-							
WAYNE	SR 1556 (WAYNE MEMORIAL DRIVE)	U-4753	SR 1003 (NEW HOPE ROAD) TO PROPOSED US 70 BYPASS IN GOLDSBORO. WIDEN TO MULTI-LANES.	0.9	13700	T T												IE			R	4400		
		DIV					/Design in progr																	
WAYNE	FEASIBILITY STUDIES US 13	FS-1504B	SR 1705 (HOOD SWAMP ROAD) TO SR 1572 (SAULSTON ROAD). WIDEN TO MULTI- LANES.	1.8		PLANNING	DESIGN IN PROGR																	
						SCHEDULE	D FOR FEASIBILIT	STUDY																
WAYNE	US 70	FS-1204A	PROPOSED US 70 GOLDSBORO BYPASS TO THE JOHNSTON COUNTY LINE. UPGRADE EXISTING FACILITY TO A FREEWAY.																					
WAYNE	SR 1709 (CENTRAL HEIGHT ROAD)	FS-1004A	INTERSECTION WITH SR 1560 (ROYAL AVENUE) AND US 13 (BERKELEY BOULEVARD). REALIGN INTERSECTION.			FEASIBILIT	Y STUDY IN PROGI	ESS																
						FEASIBILIT	Y STUDY IN PROG	ESS										_						
DIV - Di HF - St	vision Category EX - Exe ate Dollars (Non STI) REG - Re	mpt Categ	ory						4-18	}													CO S	DST AN SIGNIFI

HF - State Dollars (Non STI) REG - Regional Category SW - Statewide Category TRN - Transition Project



HIGHWAY PROGRAM

		ID			TOTAL PROJ COST	YEARS				STATE	TRANSPOR	TATION	PROGRAI	И		ר ר			DEVEL	LOPMENTA
COUNTY	ROUTE/CITY	NUMBER	LOCATION / DESCRIPTION	LENGTH	(THOU)	(THOU) FUNDS	FY 2015	FY 2	2016	FY 2017	FY 2	018	FY 201	9	FY 2020		FY 2021	FY	2022	FY 20
FEDEI WAYNE	RAL BRIDGE PROJECTS US 70 BUSINESS	B-4838 HF	REPLACE BRIDGE NO. 20 OVER CSX RAILROAD.		6090	150 HFB HFB							R 54	0			C 5400			
WAYNE	SR 1006 (CORBETT HILL ROAD)	B-4839	REPLACE BRIDGE NO. 96 OVER THOROUGHFARE SWAMP.		1255	100 STPOFF STPOFF					R	105		C	350	3 6	C 350	C	350	
WAYNE	SR 1009 (JORDAN STORE ROAD)	DIV B-4941	REPLACE BRIDGE NO. 93 OVER TOWN CREEK.		551	HFB HFB HFB							R 5 M	D 1 C	500					
		HF																		
WAYNE	SR 1117 (Thunder Swamp Road)	B-4840	REPLACE BRIDGE NO. 264 OVER THUNDER SWAMP.		850	HFB HFB					R	75	C 77	5		3 E				
		HF																		
WAYNE	SR 1127 (Herring Road)	B-5656 DIV	REPLACE BRIDGE NO. 133 OVER YELLOW SWAMP.		436	STPOFF STPOFF										3 6	21			C 415
WAYNE	SR 1353 (HOOKS ROAD)	B-4842	REPLACE BRIDGE NO. 45 OVER GREAT SWAMP.		1431	DIVISION P HFB HFB HFB	PURCHASE ORDER	CONTRAC			R M	130	C 130	D			Ħ			Ħ
	00.4500	HF			0057			·					5 40							
WAYNE	SR 1502 (ARTHUR DAVIS ROAD) SR 1958 (BENNETTS BRIDGE ROAD)	B-4844 DIV	REPLACE BRIDGE NO. 117 OVER NORTHEAST CAPE FEAR RIVER.		2357	360 STPOFF STPOFF STPOFF							R 18 M 1				C 600	C	600	C 600
WAYNE	SR 1575 (BARTLETT ROAD)	B-4940 HF	REPLACE BRIDGE NO. 25 OVER EXUM MILL Branch.		1625	HFB HFB					R	150	C 147	5		<u> </u>		\pm		
WAYNE	SR 1702 (MARK EDWARDS ROAD)	B-4942 HF	REPLACE BRIDGE NO. 121 OVER WEST BEAR CREEK.		850	HFB HFB					R	75	C 77	5		3 E	H			
EDGECOMBE HALIFAX JOHNSTON NASH WAYNE	VARIOUS	BD-5104	DIVISION 4 PURCHASE ORDER CONTRACT BRIDGE REPLACEMENT PROJECTS AT SELECTED LOCATIONS.		17209	15209 STPOFF STPOFF	R 200 C 1800									3 E	H			
WILSON		DIV																		
MITIO						PART UND	ER CONSTRUCTIO	N - BRIDGE	PURCHASE	ORDER CO	NTRACT (BPO	OC)								
MITIG. EDGECOMBE HALIFAX JOHNSTON NASH WAYNE WILSON	ATION PROJECTS VARIOUS	EE-4904	ECOSYSTEM ENHANCEMENT PROGRAM FOR DIVISION 4 PROJECT MITIGATION.		12135	12135														
						IN PROGRI	ESS													



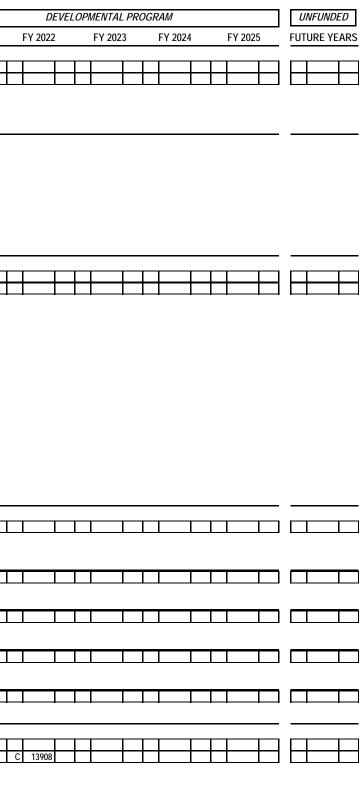
_

HIGHWAY PROGRAM

					TOTAL	PRIOR									TYF	PE OF	WORK	/ ESTIM/	ATED C	OST IN	I THOL	JSAN	D
		ID			PROJ COST	YEARS		Γ			STAT	TE TRA	ANSPOI	RTATIO	N PRO	GRAM	1						
COUNTY	ROUTE/CITY	NUMBER	R LOCATION / DESCRIPTION	LENGTH		THOU) FUNDS	FY 2015		FY 2016	ò	FY 201	7	FY	2018	F	Y 201	9	FY 202	20	_	FY 202	21	
HAZA WAYNE	RD ELIMINATION PROJECTS SR 1556 (WAYNE MEMORIAL DRIVE)	W-5500 TRN	SR 1622 (WOODSIDE DRIVE) TO SR 1752 (SAULSTON-PATETOWN ROAD). SAFETY IMPROVEMENTS INCLUDING WIDENING, SHOULDERS, SUPERELEVATION REVISIONS, OVERLAYING PAVEMENT MARKINGS AND SIGNING.		3183	250 HSIP HSIP	R 1428	3 E	C 1505											H		<u> </u>	Ŧ
EDGECOMBE HALIFAX JOHNSTON NASH WAYNE WILSON	VARIOUS	W-5204	DIVISION 4 RUMBLE STRIPS, GUARDRAIL, SAFETY AND LIGHTING IMPROVEMENTS AT SELECTED LOCATIONS.		2477	2477																	
ENHA						DIVISION F	PURCHASE ORD	ER CON	NTRACT (DF	POC) - IN	PROGRE	ESS											_
ALAMANCE BEAUFORT BRUNSWICK BUNCOMBE CAMDEN CHOWAN CRAVEN DARE DURHAM EDGECOMBE GUILFORD HALIFAX LENOIR PASQUOTANK WASHINGTON WAYNE	<u>NCEMENT (CALL PROJECTS)</u> VARIOUS	E-5501	FREEDOM ROADS. INSTALL INTERACTIVE WAYSIDE SIGNAGE FOR DESIGNATED SITES.		224	STPE O	C 96 C 128	3 E														—	Ŧ
<u>INTER</u> WILSON	STATE PROJECTS I-95	I-5727 SW	0.2 MILES NORTH OF SR 1116 (GOVERNOR HUNT ROAD) TO 2 MILES NORTH OF SR 1154 (ST. ROSE CHURCH ROAD). PAVEMENT REHABILITATION.	5	4525	NHPIM			C 4525		1												I
WILSON	I-95	I-5728 SW	0.2 MILES NORTH OF US 301 TO 2.2 MILES NORTH OF US 301. PAVEMENT REHABILITATION.	2	560	NHPIM			C 560														Ι
WILSON	I-95	I-5742 SW	0.5 MILES NORTH OF I-795 TO 0.7 MILES NORTH OF SR 1309 (BLOOMERY ROAD). PAVEMENT REHABILITATION.	3.9	2900	NHPIM				(2900)											Ι
WILSON	I-95	I-5842 SW	0.7 MILE NORTH OF SR 1309 (BLOOMERY ROAD) TO NASH COUNTY LINE. PAVEMENT REHABILITATION.	0.9	750	NHPIM												C 75	D				Ι
WILSON	I-795	I-5818 SW	0.2 MILE NORTH OF US 301 TO I-95. PAVEMENT REHABILITATION.	5.4	4326	NHPIM						<u>[</u>			С	4326							Γ
<u>urba</u> Wilson	<u>N PROJECTS</u> SR 1309 (BLOOMERY ROAD) SR 1382 (PACKHOUSE ROAD)	U-5794 DIV	NC 58 TO US 264 ALTERNATE. WIDEN AND UPGRADE FACILITY.	3.7	14008	T T		3 E										R 10	D	H		E	F

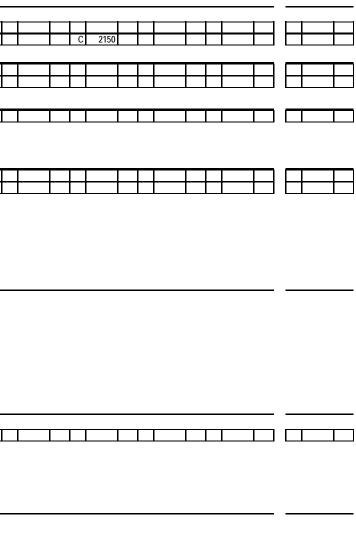
DIV - Division Category EX - Exempt Category HF - State Dollars (Non STI) REG - Regional Category SW - Statewide Category TRN - Transition Project





HIGHWAY PROGRAM

DIVISION 4					TOTAL							TYPE	OF WORK	(/ ESTIMATED	COST IN THO	USANDS	/ PROJECT E	REAKS			
		ID				YEARS				STATE T	ANSPORTA	TION PROGI	RAM] [DEVE	OPMENTAL PI	OGRAM		UNFUNDE
COUNTY	ROUTE/CITY	NUMBER	R LOCATION / DESCRIPTION	LENGTH	(THOU)	(THOU) FUN	DS FY 20	15	FY 2016	FY 2017	FY 201	8 FY	2019	FY 2020	FY 20	021	FY 2022	FY 2023	FY 2024	FY 2025	FUTURE YE
	BILITY STUDIES	1 5400			40004	40004															
CUMBERLAND HALIFAX HARNETT JOHNSTON NASH NORTHAMPTON ROBESON	1-95	I-5133	CORRIDOR PLANNING AND FINANCE STUDY. SOUTH CAROLINA STATE LINE TO THE VIRGINIA STATE LINE.		10034	10034															
WILSON																					
						PROG	RAMMED FOR	PLANNING	AND ENVIRONME	NTAL STUDY ON	_Y										
FEDER	AL BRIDGE PROJECTS																				_
WILSON	US 117	B-5666	REPLACE BRIDGE NO. 47 OVER SEABOARD COAST LINE RAILROAD.	1	2360	HFB HFB									R 21	0		C 2150			
		HF															, , , , , , , , , , , , , , , , , , , 	 	 		-
WILSON	SR 1002 (TOWN CREEK ROAD)	B-5313 HF	REPLACE BRIDGE NO. 109 OVER TOWN CREEK.		1085	100 HFB HFB			R 135	C 850											
WILSON	SR 1531	B-4681	REPLACE BRIDGE NO. 119 OVER LITTLE		863	188 HFB	C 67	15							<u>ה ריי</u> ר						
WIESON	(EAGLE'S CROSS ROAD)	D-4001	CONTENTNEA CREEK.		005		0 0/	5					1								
		HF																			
						RIGHT	OF WAY IN PR	OGRESS							_						
EDGECOMBE HALIFAX JOHNSTON	VARIOUS	BD-5104	DIVISION 4 PURCHASE ORDER CONTRACT BRIDGE REPLACEMENT PROJECTS AT SELECTED LOCATIONS.		17209	15209 STPOF STPOF															
NASH WAYNE																					
WILSON		DIV																			
						PART	UNDER CONST		- BRIDGE PURCHA	SE ORDER CON	RACT (BPOC)									
	TION PROJECTS			_																	
EDGECOMBE HALIFAX JOHNSTON	VARIOUS	EE-4904	ECOSYSTEM ENHANCEMENT PROGRAM FO DIVISION 4 PROJECT MITIGATION.	IR	12135	12135															
NASH																					
WAYNE WILSON																					
						IN PRO	OGRESS								_						_
	D ELIMINATION PROJECTS																		<u> </u>		
WILSON	NC 58	W-5331 TRN	SOUTH OF SR 1626 (FAIRFIELD DAIRY ROAT NORTHWARD ONE MILE. CONSTRUCT LEFT TURN LANE AT SR 1626, OVERLAY WITH FRICTION COURSE, RE-STRIPE WITH THERMOPLASTIC MARKINGS AND INSTALL CENTERLINE PAVEMENT MARKINGS.	ſ	440	120 HSIP	C 32	20													
						RIGHT	OF WAY IN PR	OGRESS													
EDGECOMBE HALIFAX JOHNSTON	VARIOUS	W-5204	DIVISION 4 RUMBLE STRIPS, GUARDRAIL, SAFETY AND LIGHTING IMPROVEMENTS AT SELECTED LOCATIONS.		2477																
NASH WAYNE																					
WILSON																					
						DIVISI	<u>ON PURC</u> HASE	ORDER C	ONTRACT (DPOC)	- IN PROGRESS											
							-										-	-			



NON HIGHWAY PROGRAM

TYPE OF WORK / ESTIMATED COST IN THOUSANDS / PROJECT BREAKS

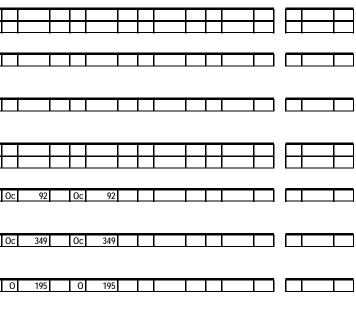
		TOTAL	PRIOR				ITPE	OF WORK	/ESTIMATEL	DCOSTINT	HOUSAND	S/PROJECT	BREAKS			
COUNTY ROUTE / CITY / ID	LOCATION / DESCRIPTION	PROJECT COST		NDS	STA	TE TRANSPOI	TATION IMPR	OVEMENT	PROGRAM		DEV	ELOPMENTA	L PROGRAI	М		UNFUNDED
TRANSIT PARTNER NUMBER		(THOU)	(THOU)		FY 20 ⁴	16 FY 2017	FY 2018	FY 2019	FY 2020	FY 2021	FY 2022	FY 20	23 FY 2	2024	FY 2025	FUTURE YEARS
I - Interstate	PASSENGER AMENITIES - BUS STOP SHELTERS, BENCHES, SHOP EQUIPMEN SPARE PARTS, ENGINES, SERVICE VEHICLES, ETC. DCATION / DESCRIPTION Project termini and a general ork description. FUNDING SOURCE (2)	IT		FUZCP 4000 A FUZCP 700 A Image: Comparison of the second	STOP SHE	LTER AND BE	CHES LOCATI		CP 3000 B		CP 5000	B		5000 B C	CP 5000 E	CP 5000 B CP 10000 C CP 20000 C
IDENTIFICATION NUMBER Assigned to each project at conception and remains with project until completion.	See Highway Funding Key for an explanation of funding categories used for each project phase. FUNDING CATEGORY (1) Identifies the "STI" Funding Category for the project and any project breaks.			DIV B BUS	STOP SHE PEQUIPME	LTER AND BE ENT, SPARE P/ PROJECT BF One or two let designation fo break.	er	5, SERVICE <u>WORK</u> Phases Prelimin Mitigatio For oth	SSON AVENUE VEHICLES, ET of implementat hary engineering on, Utilities or C er work types o ype (Activity) b	C. <u>IY) (3)</u> ion: g, Right of Wa onstruction. or activities see	way, y, by fu inclu e of a with	MATED COST utility, mitigation nding category de one or more project segmer proposed work scheduled ye rs.)	on and const y in current d e funding typ nt indicates (< type or activ	struction cost dollars. Co bes. Multi- (Cash-Flov ivity beginn	ost estimates ost may year funding w Funding) ning in the	
(1) FUNDING CATEGORY			(2) FUNE	DING SOURCES	KEY				<u> </u>	(3) WOR	K TYPE (AC	ΓΙVΙΤΥ)				
DIV - Division HF - State Dollars (Non-STI) REG - Regional SW - Statewide	C - City CMAQ - Congestion Mitigation DP - Discretionary or Demonstration FBUS - Capital Program - Bus Earmark (FED - Federal Rail Funds FEPD - Elderly and Persons with Disablit FF - Federal Ferry FLAP - Federal Lands Access Program FMOD - Fixed Guideway Modifications FMPL - Metropolitan Planning (5303) FNF - New Freedom Program FNS - New Starts - Capital (5309) FNU - Non Urbanized Area Formula Prog FSPR - State Planning and Research FUZ - Urbanized Area Formula Program HP - Federal-Aid High Priority JARC - Job Assistance and Reverse Com	y (5310) gram (5311) (5307)		RTAP - R S - State S (M) - St SMAP - C SRTS - S STAT - Si STHSR - STPDA - STPDA - STPE - Si STPEB - T - State I T2001 - S TAP - Tra	Highway Sa ural Transit ate Match operating As afe Routes ate Stimulus Hi Surface Tran Surface Tran Surface Tran flighway Tri tate Rail Fu nsportation	Assistance Pro ssistance and S to School gh Speed Rail ansportation Pro sportation Pro usportation Pro ust Funds	ate Maintenanco gram - Direct Att am, Enhanceme gram, Enhancen ogram	ributable ents		PE - Prelin	nistrative uction al entation tions Funded Capi ninary Engine ing / Design	tal eering				

NON HIGHWAY PROGRAM

DIVISION 4					TOTAL F						TYPI	e of wo	RK / ESTI	MATED C	OST IN TH	HOUSA	NDS / PRO	JECT BR	EAKS				
		ID			PROJ Y COST	/EARS		S	TATE TRA	NSPORTA	TION PROC	GRAM						DEVELO	PMENTAL	PROGR	AM		UNFUNDED
COUNTY	ROUTE/CITY	NUMBER	R LOCATION / DESCRIPTION	LENGTH		THOU) FUNDS FY 2015	FY 201	6 FY	2017	FY 201	8 FY	<i>(</i> 2019	FY	2020	FY	2021	FY 2	022	FY 2023	3	FY 2024	FY 2025	FUTURE YEARS
BICYCI EDGECOMBE	LE AND PEDESTRIAN PROJE NC 97 (ATLANTIC AVE)		US 64 TO NC 97 (RALEIGH ROAD), CONSTRUCT STREETSCAPE IMPROVEMENTS.	1.6	4250	TAP													PE 160 PE 40	R	50	C 3200 C 800	
EDGECOMBE	COWLICK TRAIL	EB-5731 DIV	SR 1243 (LEGGETT ROAD) TO HOLLY STREET PARK, CONSTRUCT NEW GREENWAY.	1	550	TAP													PE 40 PE 10	R	50	C 360 C 90	
PUBLIC	C TRANSPORTATION PROJE	CTS																					
EDGECOMBE NASH	CITY OF ROCKY MOUNT		CAPITAL - MOBILITY MANAGEMENT		40	FEPD CP 28 L CP 6 S CP 6																	
EDGECOMBE NASH	CITY OF ROCKY MOUNT	TQ-6806 HF	OPERATING		100	FEPD 0 50 L 0 50																	
BEAUFORT BERTIE CHOWAN EDGECOMBE FRANKLIN MARTIN NASH PASQUOTANK PERQUIMANS PITT WAKE WILSON	GREYHOUND LINES	TI-6104 HF	INTERCITY BUS FROM RALEIGH TO NORFOLK, VA VIA ELIZABETH CITY ALONG US 64, US 301, US 264, AND US 17 WITH STOPS AT RALEIGH, ROCKY MOUNT, WILSON, GREENVILLE, WASHINGTON, WILLIAMSTON, EDENTON, AND ELIZABETH CITY		28273	6108 FNU O 3669	0 2312	2 0	2312	0 2312		2312	0 2	312	0_2	2312	0 2:	312	0 2312				
EDGECOMBE NASH	TAR RIVER TRANSIT	TA-5150 HF	REPLACEMENT (5) 30 FOOT LOW FLOOR BUSES		2580	FUZ CP 2060 S CP 520																	
EDGECOMBE NASH	TAR RIVER TRANSIT	TA-6502 HF	CAPITAL		729	72 FNU CP 657																	
EDGECOMBE NASH	TAR RIVER TRANSIT	TA-5151 HF	EXPANSION (2) 25 FOOT LIGHT TRANSIT VEHICLES		150	FBUS CP 150																	
EDGECOMBE NASH	TAR RIVER TRANSIT	TA-5152 HF	EXPANSION (1) 25 FOOT LIGHT TRANSIT VEHICLE		100	FBUS CP 80 L CP 20																	
EDGECOMBE NASH	TAR RIVER TRANSIT	TG-4785/ HF	OPERATING ASSISTANCE - ADA PARATRANSIT SERVICE		1200	276 FUZ Oc 184	Oc 92	2 Oc	93	Oc 93	Oc	93	Oc	93	Oc	92	Oc	92 (Dc 92				
EDGECOMBE NASH	TAR RIVER TRANSIT	TG-4785E HF	3 PREVENTIVE MAINTENANCE		4593	1047 FUZ Oc 754	Oc 349	9 Oc	349	Oc 349	Oc	349	Oc	349	Oc	349	Oc 3	349 (Dc 349				
EDGECOMBE NASH	TAR RIVER TRANSIT		ADMINISTRATION		2824	792 FNU O 472	0 195	5 O	195	0 195	0	195	0	195	0	195	0	195	0 195				

DIV - Division Category	EX - Exempt Category
-------------------------	----------------------

- HF State Dollars (Non STI) REG Regional Category SW Statewide Category TRN Transition Project




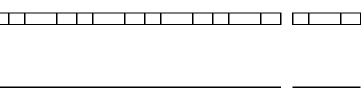
NON HIGHWAY PROGRAM


					τοτλι	PRIOR											TYP	e of WC	ORK / ES	TIMATED	COST	IN THO	USAND
		סו			PROJ	YEARS				Г			S	TATE T	RANSPO	ORTATIC	N PRO	GRAM			ר ר		
COUNTY	ROUTE/CITY	ID NUMBER	LOCATION / DESCRIPTION	LENGTH	COST (THOU)	(THOU) FUI	NDS	FY 20	15		FY 201	16	FY	2017	F١	2018	F	Y 2019	F	Y 2020		FY 20	21
PUBLIC T EDGECOMBE NASH	RANSPORTATION PROJE TAR RIVER TRANSIT	E CTS TO-6108	OPERATING ASSISTANCE		2677	756 FNU		0 39	2	0) 19	6	0	193	0	190	0	190	0	190		0 19	3
		HF												-							~ ~		
EDGECOMBE NASH	TAR RIVER TRANSIT	TO-5127 HF	OPERATING ASSISTANCE		11048	3198 FUZ SMAI		0 103 0 54		0) 51) 27		0	515 270	0	515 270	0	515 270	0	515 270		0 51 0 27	
EDGECOMBE	TAR RIVER TRANSIT	TS-5117	SAFETY & SECURITY - MIN. 1% SET ASIDE		109	29 FUZ	I	CP 1	6	CP		8	СР	8	СР	8	СР	8	СР	8		P	8
NASH		HF	SALETT & SECONT FAMILY. THE SET ASIDE		107	27 102				0.		<u> </u>					101					<u> </u>	<u></u>
PASSENC EDGECOMBE HALIFAX NASH WAKE	ER RAIL PROJECTS CSXT RR	P-5005	CONGESTION MITIGATION CROSSOVERS.		30521	30521																	
							B C	CAROLIN CAROLIN CAROLIN BOYLAN	IAN COF IAN COF	rridoi Rridoi	R - CSXI R - CSXI	T MP A 1 T MP A 8	15.9 (A 6.4 (SC	RMSTRC OUTH WE	NG CRO	SSING))						
						in pr	ROGRE	SS															
PUBLIC T BERTIE HALIFAX HERTFORD NORTHAMPTON	RANSPORTATION PROJE CHOANOKE PUBLIC TRANSPORTATION AUTHORITY		CAPITAL		1194	519 FNU	(CP 67	/5		<u> </u>			<u> </u>									ΤΙ
		HF																					
BERTIE HALIFAX HERTFORD NORTHAMPTON	CHOANOKE PUBLIC TRANSPORTATION AUTHORITY	TK-6119	ADMINISTRATION		6504	1576 FNU FNU		0 98	34	0) 493	3	0	493	0	493	0	493	0	493	3 E	0 49	3
		HF																					
PASSENC EDGECOMBE HALIFAX NASH WAKE	ER RAIL PROJECTS CSXT RR	P-5005	CONGESTION MITIGATION CROSSOVERS.		30521	30521																	
						TRN	B C	CAROLIN CAROLIN CAROLIN BOYLAN	IAN COF IAN COF	rridoi Rridoi	R - CSXI R - CSXI	T MP A 1 T MP A 8	15.9 (A 6.4 (SC	RMSTRO OUTH WE	NG CRO	SSING))						
						in pr	ROGRE	SS															
<u>aviation</u> Johnston	JOHNSTON COUNTY AIRPORT (JNX)	AV-5745	LAND ACQUISITION & CLEARING PROJECT.		335	T O				E							C C	302 33			<u> </u>		
		DIV																					
BICYCLE FRANKLIN GRANVILLE HARNETT JOHNSTON WAKE	AND PEDESTRIAN PROJ	<u>ECTS</u> EL-5100	PEDESTRIAN, BICYCLE, AND TRANSIT PROJECTS IN THE CAPITAL AREA METROPOLITAN PLANNING ORGANIZATION (CAMPO).		13670	13670																	
		DIV																					
						ΡΙ ΔΛ	INING	/ DESIGN	RIGHT	OF W4	4Y / CON	VSTRUC	TION R'	ү отнғ	rs - In Pr	ROGRESS	i.						
						/ 0																	

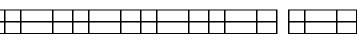
DIV - Division CategoryEX- Exempt CategoryHF - State Dollars (Non STI)REG - Regional CategorySW - Statewide CategoryTRN - Transition Project

NDS / PROJECT BREAKS









NON HIGHWAY PROGRAM

TYPE OF WORK / ESTIMATED COST IN THOUSANDS / PROJECT BREAKS

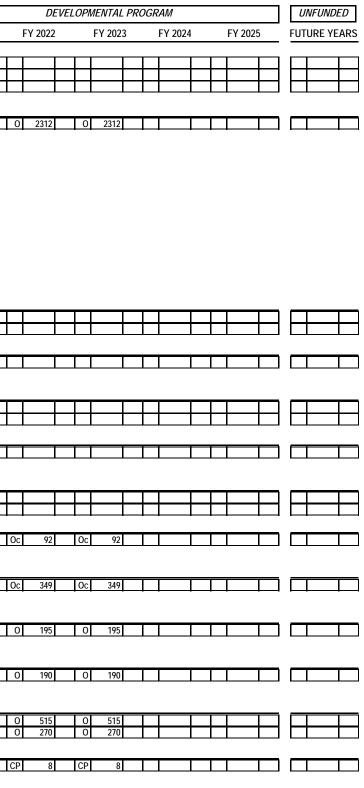
						PRIOR						ORK / ESTIMATED	COST IN THOUSAN
		ID				COST				ATE TRANSPORT			
COUNTY	ROUTE/CITY	NUMBER	LOCATION / DESCRIPTION	LENGTH	(THOU)	(THOU) FUNDS	FY 2015	FY 2	016 FY 2	2017 FY 20 ²	18 FY 2019	FY 2020	FY 2021
<u>BICYC</u> FRANKLIN GRANVILLE HARNETT JOHNSTON NAKE	<u>LE AND PEDESTRIAN PROJEC</u> VARIOUS	<u>TS</u> U-5530 DIV	CAPITAL AREA MPO: BICYCLE, PEDESTRIAN, TRANSIT, AND TRANSPORTATION ALTERNATIVES PROGRAM (TAP) - ELIGIBLE PROJECTS.		33250	2548 STPDA TAP L STPDA TAP L STPDA TAP L L TAP	PE 418 PE 88 PE 126 R 836 R 179 R 254 C 2924 C 626 C 887	PE PE R R C C C C	88 PE 126 PE 336 R 179 R 254 R 924 C 2 526 C 387	418 PE 41 88 PE 8 126 PE 12 836 R 83 179 R 17 254 R 25 924 C 292 626 C 62 887 C 88 535 C 53	8 6 6 7 9 7 4 7	C 535	C 535
PUBLI	C TRANSPORTATION PROJECT	rs				PLANNING	G / DESIGN / RIGH	T OF WAY / CO	ONSTRUCTION BY	LOCAL GOVERNME	NT AGENCIES; TAP F	UNDING INCLUDES L	INPROGRAMMED BAL
Johnston	JOHNSTON COUNTY INDUSTRIES		OPERATING		96	FEPD	O 96						
JOHNSTON	JOHNSTON COUNTY INDUSTRIES	TQ-6791	OPERATING		180	FEPD L	O 90 O 90						
IOHNSTON	JOHNSTON COUNTY COUNCI	HF TA-6534	CAPITAL		211	JARC	CP 169						·
JOHNSTON	ON AGING, INC.	HF	CAPITAL		211		CP 169 CP 21 CP 21						
					000						, , , , , ,		,
JOHNSTON	JOHNSTON COUNTY COUNCII ON AGING, INC.	TA-6152 HF	CAPITAL		820	184 FNU	CP 636						
JOHNSTON	JOHNSTON COUNTY COUNCII ON AGING, INC.	TK-6138 HF	ADMINISTRATION		4116	1176 FNU FNU	O 588	0 2	294 0	294 O 29	4 O 294	0 294	0 294
JOHNSTON	JOHNSTON COUNTY COUNCII ON AGING, INC.	TM-6128	OPERATING ASSISTANCE		398	JARC	0 398						
		HF											
<u>BICYC</u> NASH	ELE AND PEDESTRIAN PROJEC US 64 BUSINESS (SUNSET AVENUE)	EB-5711	SR 1836 (MAY DRIVE) TO US 301 BUSINESS, NORTH BOUND (CHURCH STREET). INSTALL PEDESTRIAN SIGNALS.	1.7	150	TAP L TAP L					PE 20 PE 5	C 100 C 25	
		DIV											
NASH	US 301 BUSINESS (CHURCH STREET)	EB-5761 DIV	US 64 TO NC 97 (RALEIGH BOULEVARD) OVERPASS. CONSTRUCT STREETSCAPE IMPROVEMENTS.		2250	TAP L L TAP L							PE 160 PE 40 Image: Second
NASH	ROCKY MOUNT	EB-5763	US 301 BUSINESS, SOUTH BOUND (FRANKLIN STREET) TO FALLS ROAD. CONVERT ABANDONED RAILROAD TO MULTI-USE PATH.		3175	TAP L L TAP							
		DIV				L							
DURU		re											
EDGECOMBE	CITY OF ROCKY MOUNT	TQ-6806	OPERATING		100	FEPD L	O 50 O 50						
EDGECOMBE NASH DIV - Division	Category EX - Exem Dilars (Non STI) REG - Regi	TQ-6806 HF npt Categ	jory egory		100	FEPD L			4-27				

	D	EVEL	MENTAL	PRC)GR	AM						U	NFUN	DED	
	FY 2022	2		FY 2023	3		FY 2024			FY 20	25		FUT	URE \	/EARS
-	1								- 1		_	_			
															_
			_		_										
	505		_	505		0	505		0		25				
С	535		С	535		С	535		С	5.	35				
LANC	E - PROC	GRAM	MINC	G SUBJE	ст то	MP	o appro	DVAL							
-	1										-				
-															
				_											
	1	1			1						-				_
0	294		0	294							1				_
												_			
_											_	_			_
Т											Τ	٦			
1.											╈				
R	50		С	1600		_			\vdash		+		\vdash		
1			С	400											
PE															
PE	20					R	75		НĪ		+		F		+
						N	13		С	240					
]				С	60	00				
												_			
1	I							<u> </u>							

NON HIGHWAY PROGRAM

DIVISION 4																			
				TOTAL							TYP	e of Wof	RK / EST	IMATED C	OST IN T	FHOUSA	NDS / PROJ	ECT BRE	AKS
		ID		PROJ COST					STATE TH	RANSPORT	ATION PROC	GRAM					l	DEVELOP	MENTA
COUNTY	ROUTE/CITY	NUMBER LOCATION / DESCRI	IPTION LENGTH		(THOU) FUND	S FY 2015	FY2	2016 F	Y 2017	FY 201	8 F`	Y 2019	FY	2020	F	Y 2021	FY 202	2	FY 202
	C TRANSPORTATION PROJE			40			— ——	- r - r - r					<u> </u>				 		
EDGECOMBE NASH	CITY OF ROCKY MOUNT	TQ-8002 CAPITAL - MOBILITY MANAGEM	1EN I	40	FEPD L	CP 28 CP 6 CP 6													
		HF			3	CP 0													
BEAUFORT	GREYHOUND LINES	TI-6104 INTERCITY BUS FROM RALEIGH NORFOLK, VA VIA ELIZABETH C		28273	6108 FNU	0 3669	0 2	312 0	2312	0 231	2 0	2312	0	2312	0	2312	0 231	2 0	2312
Bertie Chowan		US 64, US 301, US 264, AND US 1	17 WITH																
EDGECOMBE		STOPS AT RALEIGH, ROCKY MO WILSON, GREENVILLE, WASHIN																	
FRANKLIN		WILLIAMSTON, EDENTON, AND																	
MARTIN		CITY																	
nash Pasquotank																			
PERQUIMANS																			
PITT																			
WAKE																			
WILSON		HF																	
																		<u> </u>	
EDGECOMBE NASH	TAR RIVER TRANSIT	TA-5150 REPLACEMENT (5) 30 FOOT LOV BUSES	W FLOOR	2580	FUZ	CP 2060 CP 520					+ + +						+	++	
NASH		HF			<u> </u>		<u> </u>												
EDGECOMBE NASH	TAR RIVER TRANSIT	TA-5151 EXPANSION (2) 25 FOOT LIGHT VEHICLES	TRANSIT	150	FBUS	CP 150													
NASH		HF																	
EDGECOMBE	TAR RIVER TRANSIT	TA-5152 EXPANSION (1) 25 FOOT LIGHT	TRANSIT	100	FBUS	CP 80 CP 20	F						\mathbf{H}		F				
NASH		VEHICLE			L	CP 20				1 1									
EDGECOMBE	TAR RIVER TRANSIT	TA-6502 CAPITAL		729	72 FNU	CP 657													
NASH		HF																	
NASH	TAR RIVER TRANSIT	TA-5153 EXPANSION BUS		400	FUZ	CP 320									\square				
		HF			<u> L</u>	CP 80				<u> </u>			<u> </u>					<u>I I</u>	<u> </u>
EDGECOMBE	TAR RIVER TRANSIT	TG-4785A OPERATING ASSISTANCE - ADA PARATRANSIT SERVICE	Ą	1200	276 FUZ	Oc 184	Oc	92 Oc	93	Oc 9	3 Oc	93	Ос	93	Oc	92	Oc 9	2 00	92
NASH		HF																	
EDGECOMBE	TAR RIVER TRANSIT	TG-4785B PREVENTIVE MAINTENANCE		4593	1047 FUZ	Oc 754	Oc	349 Oc	349	Oc 34	9 Oc	349	Oc	349	Oc	349	Oc 34	9 00	349
NASH		HF																	
EDGECOMBE NASH	TAR RIVER TRANSIT	TK-5180 ADMINISTRATION		2824	792 FNU	0 472	0	195 0	195	0 19	5 0	195	0	195	0	195	0 19	5 0	195
IVAJI		HF																	
	TAR RIVER TRANSIT	TO-6108 OPERATING ASSISTANCE		2677	756 FNU	0 392	0	196 0	193	0 19	0 0	190	0	190	0	190	0 19) 0	190
NASH		HF																	
EDGECOMBE	TAR RIVER TRANSIT	TO-5127 OPERATING ASSISTANCE		11048	3198 FUZ SMAP	O 1030 O 540		515 O 270 O	515 270	0 51		515 270		515 270	0	515 270	0 51		
NASH		HF			JWAP	0 340	<u> </u>	210 0	210			210		210		210	5 2/		210
EDGECOMBE	TAR RIVER TRANSIT	TS-5117 SAFETY & SECURITY - MIN. 1%	SET ASIDE	109	29 FUZ	CP 16	СР	8 CP	8	CP	B CP	8	СР	8	СР	8	CP	B CP	8
NASH		HF																	

SW - Statewide Category **TRN - Transition Project**



NON HIGHWAY PROGRAM

TYPE OF WORK / ESTIMATED COST IN THOUSANDS / PROJECT BREAKS

					TOTAL PRIOR					TYPE OF WC	ORK / ESTIMATED C	OST IN THOUSA	NDS / PROJECT	BREAKS			
		ID			PROJ YEARS COST COST			STATE TH	RANSPORTATIO	N PROGRAM			DEVE	LOPMENTAL PR	ROGRAM		UNFUNDED
COUNTY	ROUTE/CITY	NUMBER	LOCATION / DESCRIPTION	LENGTH	(THOU) (THOU) FUNDS	FY 2015	FY 2016	FY 2017	FY 2018	FY 2019	FY 2020	FY 2021	FY 2022	FY 2023	FY 2024	FY 2025	FUTURE YEAR
	GER RAIL PROJECTS																_
EDGECOMBE HALIFAX NASH WAKE	CSXT RR	P-5005	CONGESTION MITIGATION CROSSOVERS.		30521 30521												
					TRN B TRN C	CAROLINIAN COF	RRIDOR - CSXT MP / RRIDOR - CSXT MP / RRIDOR - CSXT MP / OVER IN RALEIGH -	A 115.9 (ARMSTRC A 86.4 (SOUTH WE	NG CROSSING) LDON CROSSING)								
					IN PROGRI	SS											
AVIATIO WAYNE	N PROJECTS WAYNE EXECUTIVE JETPORT (GWW)	AV-5740 DIV	LAND ACQUISITION.	0	336 T O			R 302 R 34									
	E AND PEDESTRIAN PROJEC						·		.					1			
WAYNE	SR 1560 (ROYALL AVENUE)	EB-5762 DIV	US 117 BUSINESS (WILLIAM STREET) TO SR 1565 (SPENCE AVENUE). CONSTRUCT SIDEWALK ON NORTH SIDE.		476 TAP L TAP L									PE 46 PE 11	C 335 C 84		
		DIV															
WAYNE	GOLDSBORO	TRN	SR 1003 (NEW HOPE ROAD) MULTI-USE TRAIL. CONSTRUCT MULTI-USE TRAIL.		600 STPEB	C 600											
WAYNE	STONEY CREEK GREENWAY	EB-5707 DIV	US 70 BYPASS TO SR 1560 (ROYALL AVENUE). CONSTRUCT 10 FOOT WIDE ASPHALT GREENWAY.	0.38	125 SRTS SRTS		PE 15	C 110									
PUBLIC WAYNE	TRANSPORTATION PROJEC GOLDSBORO-WAYNE TRANSPORTATION AUTHORITY		OPERATING ASSISTANCE			0 180 0 180											
																	_
WAYNE	GOLDSBORO-WAYNE TRANSPORTATION AUTHORITY	TO-6107 HF	OPERATING ASSISTANCE		604 184 FNU	O 84	0 42	0 42	0 42	0 42	0 42	0 42	0 42	0 42			
WAYNE	GOLDSBORO-WAYNE TRANSPORTATION AUTHORITY	TO-4719	OPERATING ASSISTANCE		9474 2834 FUZ SMAP	0 848 0 480	0 424 0 240	0 424 0 240	0 424 0 240	0 424 0 240	0 424 0 240	0 424 0 240	0 424 0 240	0 424 0 240			
		HF															
WAYNE	GOLDSBORO-WAYNE TRANSPORTATION AUTHORITY		PLANNING ASSISTANCE		372 62 FMPL	CP 62	CP 31	CP 31	CP 31	CP 31	CP 31	CP 31	CP 31	CP 31			
		HF															
WAYNE	GOLDSBORO-WAYNE TRANSPORTATION	TS-5129	SAFETY & SECURITY - MIN. 1% SET ASIDE			FY 2011 allocations CP 10	CP 5	CP 5	CP 5	CP 5	CP 5	CP 5	CP 5	CP 5			
	AUTHORITY	HF															
WAYNE	GOLDSBORO-WAYNE TRANS	TD-5268 HF	2013 GOLDSBORO MAIN STREET REVITALIZATION & TRANSPORTATION INVESTMENT PROJECT		13325 L TIGER	CP 3325 CP 10000											
DIV - Division C HF - State Doll	Category EX - Exen ars (Non STI) REG - Reg Category TRN - Trans	ional Cate	egory				4	-29							IT CHANGE AS		AND SUBJECT T

					1	 			
		PE PE	46 11	C C	<u>335</u> 84				
								H	
0	42	0	42						
0	424 240	0	424 240				\blacksquare	H	
СР	31	СР	31						
CP	5	CP	5						

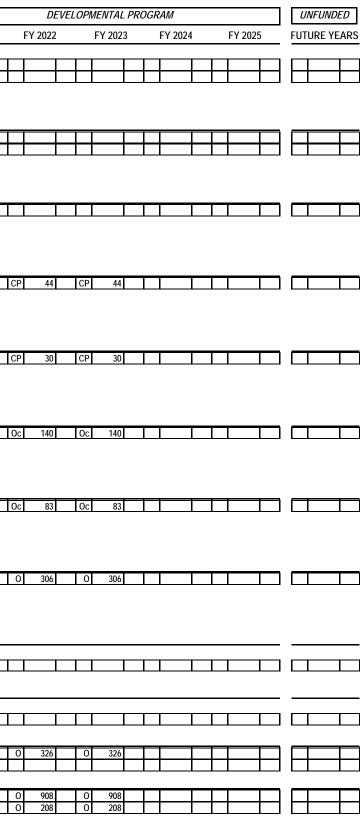
NON HIGHWAY PROGRAM

					TOTAL	PRIOR								TYP	e of Wo	ORK / ES	STIMATED	COS	t in th	IOUSAN	۱D:
		Б			PROJ	YEARS				9	STATE T	RANSPO	ORTATIC	N PROC	GRAM			ר ר			
COUNTY	ROUTE/CITY	id Number	LOCATION / DESCRIPTION	LENGTH	COST (THOU)	(THOU) FUNDS	FY 2015		FY 2016	FY	<i>(</i> 2017	FY	′ 2018	F١	Y 2019	F	Y 2020		FY	2021	
<u>PUB</u> Wayne	LIC TRANSPORTATION PROJEC GOLDSBORO-WAYNE TRANSPORTATION AUTHORITY		25' BUS REPLACEMENT		125	FUZ L	CP 100 CP 25											3 6			Ŧ
WAYNE	GOLDSBORO-WAYNE TRANSPORTATION	TA-5149	30' BUS REPLACEMENT		348	FUZ L	CP 278 CP 70											3 E		\pm	Ŧ
	AUTHORITY	HF																			
WAYNE	GOLDSBORO-WAYNE TRANSPORTATION AUTHORITY	TA-6505 HF	CAPITAL		833	258 FNU	CP 575														Τ
WAYNE	GOLDSBORO-WAYNE TRANSPORTATION AUTHORITY	TG-6146 HF	ROUTINE CAPITAL - BUS STOP SHELTERS, BENCHES, SHOP EQUIPMENT, SPARE PARTS, ENGINES, FAREBOX, SERVICE VEHICLES, ETC		545	105 FNU	CP 88	СР	44	СР	44	CP	44	CP	44	СР	44		CP	44	
WAYNE	GOLDSBORO-WAYNE TRANSPORTATION AUTHORITY	TG-4752A HF	ROUTINE CAPITAL - BUS STOP SHELTERS, BENCHES, SHOP EQUIPMENT, SPARE PARTS, ENGINES, FAREBOX, SERVICE VEHICLES, ETC		655	355 FUZ	CP 60	СР	30	CP	30	СР	30	СР	30	СР	30		CP	30	Τ
WAYNE	GOLDSBORO-WAYNE TRANS TRANSPORTATION AUTHORITY	TG-4752B HF	PREVENTIVE MAINTENANCE		2085	685 FUZ	Oc 280	Oc	140	Oc	140	Oc	140	Oc	140	Oc	140		Dc	140	T
WAYNE	GOLDSBORO-WAYNE TRANSPORTATION AUTHORITY		OPERATING ASSISTANCE - ADA PARATRANSIT SERVICE		1344	514 FUZ	Oc 166	Oc	83	Oc	83	Oc	83	Oc	83	Oc	83		Dc	83	T
WAYNE	GOLDSBORO-WAYNE TRANSPORTATION AUTHORITY		ADMINISTRATION		4324	1212 FNU	0 664	0	306	0	306	0	306	0	306	0	306		0	306	Т
		HF																			
<u>Bicy</u> Wilson	YCLE AND PEDESTRIAN PROJEC WILSON	<u>TS</u> EB-5507 TRN	SR 1184 (TARBORO STREET), FAIRVIEW AVENUE TO VINSON-BYNUM SCHOOL. ADD SIDEWALK.		255	30 STPEB		С	225												I
	LIC TRANSPORTATION PROJEC																			<u> </u>	
WILSON	CITY OF WILSON	TA-6260 HF	CAPITAL		119	83 FNU	CP 36											JC			
WILSON	CITY OF WILSON	TK-5178 HF	Administration		4567	1315 FNU FNU	0 644	0	326	0	326	0	326	0	326	0	326	3 E	0	326	Ŧ
WILSON	CITY OF WILSON	TO-4779	OPERATING ASSISTANCE		15711	4559 FNU SMAP	O 1808 O 416	0 0	908 208	0	908 208	0	908 208	0	908 208	0	908 208			908 208	Ŧ

DIV - Division Category EX - Exempt Category HF - State Dollars (Non STI) REG - Regional Category

SW - Statewide Category **TRN - Transition Project**

TYPE OF WORK / ESTIMATED COST IN THOUSANDS / PROJECT BREAKS



NON HIGHWAY PROGRAM

DIVISION 4

					PRIOR										RK / EST	IMATED (N THOUSA	NDS	
		ID			PROJ COST	YEARS COST					STA	ATE TRAN	ISPORTATI	ON PROGR	PAM					
COUNTY	ROUTE/CITY	NUMBER	R LOCATION / DESCRIPTION	LENGTH		(THOU) FUN	DS F	Y 2015	F	Y 2016	FY 20	017	FY 2018	FY 2	2019	FY	2020		FY 2021	
PUBLIC	TRANSPORTATION PROJE	CTS																		
BEAUFORT BERTIE CHOWAN EDGECOMBE FRANKLIN MARTIN NASH PASQUOTANK PERQUIMANS PITT WAKE WILSON	GREYHOUND LINES	TI-6104	INTERCITY BUS FROM RALEIGH TO NORFOLK, VA VIA ELIZABETH CITY ALONG US 64, US 301, US 264, AND US 17 WITH STOPS AT RALEIGH, ROCKY MOUNT, WILSON, GREENVILLE, WASHINGTON, WILLIAMSTON, EDENTON, AND ELIZABETH CITY		28273	6108 FNU	0	3669		2312	0 23	312	0 2312	0 2	2312	0	2312		2312	
		HF																		
WILSON	WILSON COUNTY	TA-6226	CAPITAL		238	38 FNU	CP	200												
		HF																		
WILSON	WILSON COUNTY	TK-6173	ADMINISTRATION		1269	397 FNU FNU	0	184	0	86	0	86	0 86	0	86	0	86	0	86	Ŧ
		HF				<u>FNU</u>			4 L		1 1		<u> </u>						I	

TYPE OF WORK / ESTIMATED COST IN THOUSANDS / PROJECT BREAKS

