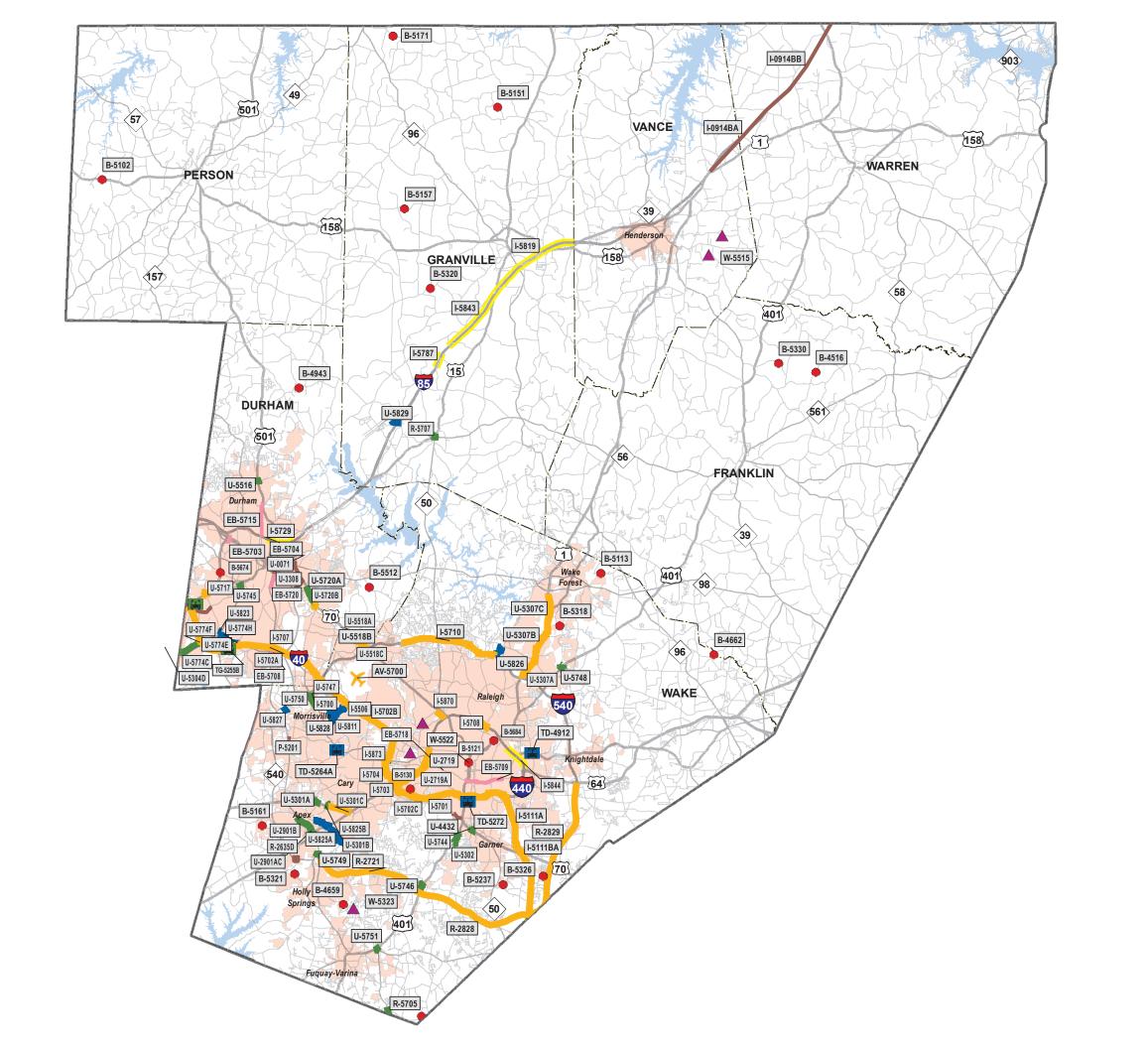


Division 5

Durham Franklin Granville Person Vance Wake Warren



DRAFT STIP FY 2015-2025 **STI Projects**

DIVISION 5



> STATEWIDE AVIATION

REGIONAL AVIATION

> DIVISION AVIATION

DIVISION FERRY

REGIONAL RAIL

DIVISION RAIL

REGIONAL TRANSIT

DIVISION TRANSIT

SAFETY

TRANSITION *

TRANSITION *

INTERSTATE MAINTENANCE

STATEWIDE HIGHWAY

REGIONAL HIGHWAY

DIVISON HIGHWAY

DIVISION BIKE/PEDESTRIAN

INTERSTATE ROUTE

---- US ROUTE

- NC ROUTE

SECONDARY ROAD

MUNICIPAL BOUNDARIES

MILITARY BASE

NCDOT DIVISION BOUNDARY

COUNTY BOUNDARY WATER FEATURES

* Note: Reflects 108 of the Major Transition Projects

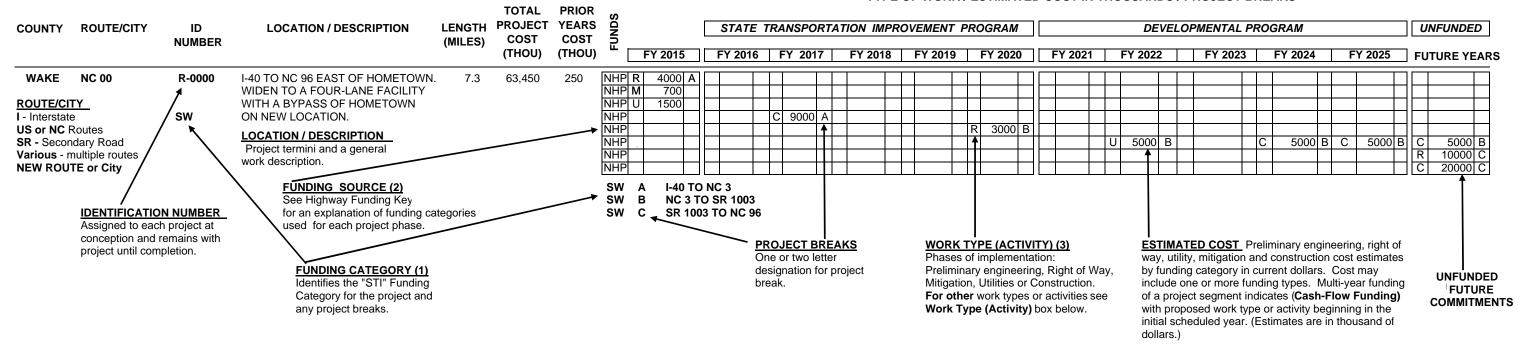
Note: FY 2015 projects represent major projects not let as of November 2014





DIVISION 00 HIGHWAY PROGRAM

TYPE OF WORK / ESTIMATED COST IN THOUSANDS / PROJECT BREAKS



(1) FUNDING CATEGORY

DIV - Division

EX - Exempt

HF - State Dollars (Non-STI)

REG - Regional

SW - Statewide

TRN -Transition Project FED - Federal Rail Funds FLPI - Federal Lands Program (Indian Reservation Roads)

HFB - Highway Fund Bridge Replacement Program

DP - Discretionary or Demonstration

HP - Federal-Aid High Priority

CMAQ - Congestion Mitigation

ER - Emergency Relief Funds

HRRR - High Risk Rural Roads

HSIP - Highway Safety Improvement Program

L - Local

NHP - National Highway Performance Program

(2) FUNDING KEY FOR HIGHWAY FUNDING SOURCES

APD - Appalachian Development **NHPB** - National Highway Performance Program (Bridge) BOND (R) - Revenue Bond

NHPIM - National Highway Performance Program (Interstate Maintenance)

O - Others

RR - Rail-Highway Safety

S (M) - State Match

SRTS - Safe Routes to School

STP - Surface Transportation Program

STPDA - Surface Transportation Program - Direct Attributable STPEB - Surface Transportation Program, Enhancements (Bike)

STPON - Surface Transportation Program Bridge (On System Bridge)

STPOFF -Surface Transportation Program (Off System Bridge)

T - State Highway Trust Funds

TAP - Transportation Alternatives Program

(3) WORK TYPE (ACTIVITY)

A - Acquisition

C - Construction

CG - Construction (GARVEE)

F - Feasibility Study

G - Grading and Structures

I - Implementation

L - Landscaping

M - Mitigation

O - Operations **P** - Paving

PE - Preliminary Engineering

R - Right of Way

RG - Right of Way (GARVEE)

S - Structure **U** - Utilities

					TOTAL						TYPE OF	WORK / ESTIMA	IED COST	IN THOUSE	INDS / PROJECT	BREAKS			
		ID			PROJ COST	COST			STATE 1	RANSPORTATIO	N PROGRAN	1	<u> </u>		DEVE	LOPMENTAL PR	ROGRAM		UNFUNDED
COUNTY	ROUTE/CITY	NUMBER	R LOCATION / DESCRIPTION	LENGTH	(THOU)	(THOU) FUNDS	FY 2015	FY 2016	FY 2017	FY 2018	FY 201	9 FY 2020	<u> </u>	FY 2021	FY 2022	FY 2023	FY 2024	FY 2025	FUTURE YEAR
INTE DURHAM	RSTATE PROJECTS I-40	I-5707 SW	NC 55 (ALSTON AVENUE) TO NC 147 (DURHAM FREEWAY / TRIANGLE EXPRESSWAY) IN DURHAM. CONSTRUCT WESTBOUND AUXILIARY LANE.	1.2	15969	500 NHP NHP NHP						R 268 U 32		C 15169					
						PLANNING	DESIGN IN PROG	RESS - COORDINA	ATE WITH I-5702A								1 - 1 1 -		
DURHAM WAKE	1-40	I-5702	US 15 / US 501 IN DURHAM COUNTY TO I-440 US 64 IN WAKE COUNTY. CONSTRUCT MANAGED LANES.	/ 31	1776158	SW B	•	REEWAY / TRIAN	IGLE EXPRESSWA	Y) IN DURHAM CO		•	E) IN WAKE	COUNTY (COORDINATE WITH	I-5506 AND I-5700	R 18995 A U 920 A R 26480 B U 980 B R 795 C U 600 C	R 794 C	C 457550 A C 29400 A C 671650 B C 7230 B C 439409 C C 73380 C
						SW C	SR 1728 (WADE A	/ENUE) TO I-440 /	US 64 COORDIN	ATE WITH I-5701, I	-5703, AND I-5	704							
DURHAM ORANGE	1-40	I-3306	I-85 IN ORANGE COUNTY TO NC 147 (DURHAM FREEWAY / TRIANGLE EXPRESSWAY) IN DURHAM COUNTY. WIDEN TO SIX LANES AND INSTALL ITS.	20.7 N	175164		I-85 TO DURHAM (PRESSWAY) IN	DURHAM - COMPL	ETE			R 40 A R 60 A M 33 A	C 22000 A	C 22000 A	C 44000 A
DURHAM	I-85	I-5729	0.5 MILES WEST OF US 501 TO 0.1 MILES	3	5074	NHPIM		C 5074											
		SW	EAST OF SR 1827 (MIDLAND TERRACE ROAD) IN DURHAM. PAVEMENT REHABILITATION.																
DURHAM WAKE	1-540	I-5307	I-40 IN DURHAM COUNTY TO NC 50 IN WAKE COUNTY. PAVEMENT REHABILITATION AND SHOULDER SEALS.	9.4	10442	А	SR 1789 (PLEASAI		,		N COURSE.								
URBA	AN PROJECTS					UNDER COI	NSTRUCTION - LET	WITH 1-5310 - CO	ST INCLUDES I-53	10									
DURHAM	US 15 / US 501	U-5717 SW	SR 1116 (GARRETT ROAD) IN DURHAM. CONVERT AT-GRADE INTERSECTION TO INTERCHANGE.		23870	NHP NHP										R 4620	C 19250		
DURHAM WAKE	US 70 (MIAMI BOULEVARD)	U-5720	LYNN ROAD IN DURHAM TO WEST OF ALEXANDER DRIVE IN RALEIGH. UPGRADE TO CONTROLLED-ACCESS FACILITY AND CONVERT AT-GRADE INTERSECTION WITH SR 1811 / SR 1959 TO INTERCHANGE.	1.6	134124	SW B	LYNN ROAD TO SI SR 1959 (SOUTH N SR 1959 (SOUTH N SR 1906 (LEESVIL	IIAMI BOULEVARI IIAMI BOULEVARI	D) / SR 1811 (SHER D) / SR 1811 (SHER	RON ROAD) INTER RON ROAD) TO SE	RSECTION. CO R 1906 (LEESVI		INTERSECT	ION TO INTE	R 27067 A U 3248 A R 2190 B RCHANGE.		C 26235 A C 22914 B	C 26235 A	C 26235 A
DURHAM	US 501 (ROXBORO ROAD)	U-5516 REG	SR 1448 (LATTA ROAD) / SR 1639 (INFINITY ROAD) INTERSECTION IN DURHAM. INTERSECTION IMPROVEMENTS.	0.5	4210	110 L NHP				R 2000	C 2100								
						PLANNING	DESIGN IN PROG	RESS - RIGHT OF	WAY ACQUISITION	I FUNDED BY CITY	OF DURHAM								

DIVISION 3					TOTAL	PRIOR							TYPE OF	F WORK	/ ESTIMA	TED COS	IN THO	USANDS	S / PROJ	ECT BR	EAKS					
		ID			PROJ COST	YEARS				STATE T	RANSPORT	ATION P	PROGRA	М						DEVELO	PMENTAL I	PROG	RAM			UNFUNDED
COUNTY	ROUTE/CITY	NUMBER	R LOCATION / DESCRIPTION	LENGTH		(THOU) FUNDS	FY 2015	FY 2	016	FY 2017	FY 20	18	FY 20	19	FY 2020)	FY 20	21	FY 20	22	FY 2023		FY 2024	FY 20	25	FUTURE YEAR
	N PROJECTS NC 54	U-5774	US 15 / US 501 IN CHAPEL HILL TO NC 55 IN DURHAM. UPGRADE ROADWAY CORRIDOR	9.2	228591	NHP	US 15 / US 501. L US 15 / US 501 IN INTERCHANGE. SR1110 (BARBEI FALCONBBRIDG SR 1110 (FARRIN I-40 / NC 54 INTE I-40 TO NC 751. L NC 751 TO SR 11 SR 1118 (FAYET SR 1106 (BARBE	PGRADE INTORANGE CONTROL CONTR	ERCHANGOUNTY TO DAD) TO I-NVERT A'). CONVERPROVEMINADWAY COVILLE RODD) TO SR	GE 2 SR 1110 (BARE 40. UPGRADE INTER ERT AT-GRADE ENTS CORRIDOR. DAD). UPGRADE 1106 (BARBEE	BEE CHAPEL COADWAY CO SECTION TO NTERSECTION ROADWAY ROAD). UPG	ROAD) IN DRRIDOR. DINTERCH DN TO GR	N DURHAM HANGE. RADE SEP	W COUNTY	Y, UPGRAD						R 4620 E R 5500 C R 450 E R 160 F U 2500 F	3 3 3 4 6 6 6 6 6 6 6 6 6 6 6 6 6 6 6 6	C 13466 B C 4300 C C 1875 E C 1000 F	C 1346		R 6400 A C 17300 A C 17300 A R 3600 D C 9800 D R 1800 G U 800 G C 29400 G R 2500 I U 10700 I C 33600 I R 3200 J U 12600 J C 30600 J
DURHAM	NC 55 (ALSTON AVENUE)	U-3308 TRN	NC 147 (DURHAM FREEWAY) TO US 70 BUSINESS / NC 98 (HOLLOWAY STREET) IN DURHAM. WIDEN TO FOUR-LANE DIVIDED FACILITY FROM NC 147 TO MAIN STREET AND REPLACE NORFOLK SOUTHERN RAILROAD BRIDGES. MODERNIZE FROM MAIN STREET TO US 70 BUSINESS-NC 98 (HOLLOWAY STREET) INCLUDING ADDITION OF ON-STREET PARKING, BICYCLE LANES, TURN LANES, MEDIAN AND ACCESS MANAGEMENT.	1	38770		HROUGH F ON EX C 15450 C 229 C 57		S	GRADE ROADV	AY CORRID	UR.														
DURHAM	NC 751 (HOPE VALLEY ROAD)	U-5745 REG	SR 1183 (UNIVERSITY DRIVE) INTERSECTION IN DURHAM. CONSTRUCT ROUNDABOUT.	V	1005	T T	VAY IN PROGRES	s H		R 150	C 85	55														
DURHAM ORANGE	SR 2220 (OLD CHAPEL HILL ROAD) SR 1838 (OLD DURHAM ROAD)	EB-4707	US 15-501 IN ORANGE COUNTY TO SR 1116 (GARRETT ROAD) IN DURHAM COUNTY. BICYCLE, PEDESTRIAN, AND TRANSIT IMPROVEMENTS; AND CONSTRUCTION OF ROUNDABOUT.	2.7	13010	2110 L L STPDA L S	TE WITH EB-5514 R 2650 A C 3920 B C 980 B C 250 B US 15-501 IN OR. SR 1113 (POPE F		TY TO SR	•	•															

					TOTAL PRIOR					TYPE OF WO	RK/ESTIMATED	COST IN THOUSA	NDS / PROJECT	BREAKS			
		ID			PROJ YEARS COST COST			STATE T	RANSPORTATIO	N PROGRAM			DEVE	LOPMENTAL PR	ROGRAM		UNFUNDED
COUNTY	ROUTE/CITY	NUMBER	R LOCATION / DESCRIPTION	LENGTH	(THOU) (THOU) FU	NDS FY 2015	FY 2016	FY 2017	FY 2018	FY 2019	FY 2020	FY 2021	FY 2022	FY 2023	FY 2024	FY 2025	FUTURE YEARS
URBA DURHAM WAKE	N PROJECTS NEW ROUTE / NC 147 (TRIANGLE EXPRESSWAY / TRIANGLE PARKWAY)	U-4763	MCCRIMMON PARKWAY TO I-40 IN RESEARCH TRIANGLE PARK AND MORRISVILLE. MULTI-LANE FACILITY ON NEW LOCATION.	4.7	177163 177163												
							ARKWAY TO NC 540 - KWAY / TRIANGLE EX				SS / OPEN TO TRAF	FIC - NORTH CAROL	ina turnpike au	THORITY PROJECT	Г		
DURHAM	NEW ROUTE	U-0071* TRN	EAST END CONNECTOR, NC 147 (DURHAM FREEWAY) TO NORTH OF NC 98 IN DURHAM FOUR-LANE DIVIDED FREEWAY WITH AUXILIARY LANES, PART ON NEW LOCATIO		206465 65468 T STP L	C 35175 DA C 238 C 59	C 35175	C 35175	C 35175								
						HT OF WAY IN PROGRE	ss										
CHATHAM DURHAM ORANGE	VARIOUS	U-4727 DIV	DURHAM-CHAPEL HILL-CARRBORO METROPOLITAN PLANNING ORGANIZATION (DCHCMPO) PLANNING ALLOCATION AND UNIFIED WORK PROGRAM.		14716 12377 STP L	PE 1871 PE 468											
					IN PI	ROGRESS											
DURHAM ORANGE	VARIOUS	U-5543 REG	VARIABLE MESSAGE SIGNS FOR TRAFFIC MANAGEMENT ON MAJOR CORRIDORS IN CHAPEL HILL.		94 94												
CHATHAM	VARIOUS	U-5023	DURHAM-CHAPEL HILL-CARRBORO			NNING / DESIGN / RIGH	T OF WAY / CONSTRU	ICTION BY TOWN	OF CHAPEL HILL -	IN PROGRESS		C 4288	C 4365	C 4365	C 4365	C 4365	-
DURHAM ORANGE	VARIOUS	DIV	METROPOLITAN PLANNING ORGANIZATION (DCHCMPO) STPDA FUNDS - RESERVED FOF FUTURE PROGRAMMING.		21/40	DA						C 4200	0	C 4303	0 4303	C	
DURHAM	AMERICAN TOBACCO TRAIL	EL-2921E	NC 54 IN DURHAM TO CHATHAM COUNTY LINE. CONSTRUCT A MULTI-PURPOSE TRAI	L.	7497 7497												_
						TS A-D COMPLETE; PA	RT E UNDER CONSTR	UCTION BY CITY	OF DURHAM			,					-
DURHAM	WOODCROFT PARKWAY EXTENSION	U-5823 DIV	SR 1116 (GARRETT ROAD) TO NC 751 (HOPE VALLEY ROAD) IN DURHAM. CONSTRUCT ROADWAY ON NEW ALIGNMENT.	0.2	2219 <u>T</u> T T						R 376	C 1798					
					STLE	FUNDING ELIGIBILITY D	ETERMINATION PEN	DING				_					
DURHAM ORANGE WAKE	IBILITY STUDIES 1-40	FS-1205A	NC 86 IN ORANGE COUNTY TO SR 1728 (WADE AVENUE) IN WAKE COUNTY. CONSTRUCT MANAGED LANES.	23													
					FEA:	SIBILITY STUDY IN PRO	OGRESS										
DURHAM WAKE	I-540 NC 540	FS-1305A	NC 54 TO US 64-264. CONSTRUCT MANAGED LANES.	27		0.00.00.00.00.00.00.00.00.00.00.00.00.0	<u> </u>										
DURHAM	NC 147 (DURHAM FREEWAY)	FS-1205C	I-40 TO EAST END CONNECTOR. WIDEN TO SIX LANES AND REHABILITATE PAVEMENT.	4.8	FEA	SIBILITY STUDY IN PRO	OGRESS										
					FFA:	SIBILITY STUDY IN PRO	OGRESS										
FEDE DURHAM	RAL BRIDGE PROJECTS US 15 / US 501	B-5674	REPLACE BRIDGE NO. 80 OVER SR 1308 (CORNWALLIS ROAD) IN DURHAM.		2319 NHP	PB PB								R 110	C 2200		- ——— -
	NORTHBOUND	REG	(CORINWALLIS KUAD) IN DURHAM.		<u>ІМНР</u>	TD						. ——			C 2209	1 1 1	

					TOTAL	PRIOR					TYPE OF	WORK / ESTIMA	TED COS	Γ IN THOUSA	NDS / PROJECT	BREAKS			
		ID			PROJ	YEARS			STATE T	RANSPORTATI	ON PROGRAN	1			DEVE	LOPMENTAL PR	POGRAM		UNFUNDED
COUNTY	ROUTE/CITY	ID Number	R LOCATION / DESCRIPTION	LENGTH	COST (THOU)	(THOU) FUNDS FY 2015	FY	/ 2016	FY 2017	FY 2018	FY 201	9 FY 2020	<u> </u>	FY 2021	FY 2022	FY 2023	FY 2024	FY 2025	FUTURE YEARS
<u>FEDE</u> DURHAM	ERAL BRIDGE PROJECTS SR 1616 (BAHAMA ROAD)	B-4943	REPLACE BRIDGE NO. 20 OVER DIAL CREEK (LAKE MICHIE).		1277	485 STPOFF STPOFF	R	40 52	0 700										
		DIV				STPOFF			C 700			1 1 1			1 1 1			1 1 1	
DUDUAM	CD 1003	D FF12	DEDI ACE DDIDCE NO 00 OVED LICK ODEEK		1252	PLANNING / DESIGN IN PR	OGRESS		1 1		R 100				 		 	1 1 1	
DURHAM	SR 1902 (KEMP ROAD)	B-5512 DIV	REPLACE BRIDGE NO. 89 OVER LICK CREEK.		1252	STPOFF STPOFF					M 2	C 1050							
		DIV				DI ANNINO / DEGION IN DD	200500												
DURHAM FRANKLIN GRANVILLE PERSON VANCE WAKE	VARIOUS	BD-5105	DIVISION 5 PURCHASE ORDER CONTRACT BRIDGE REPLACEMENT PROJECTS AT SELECTED LOCATIONS.		17934	PLANNING / DESIGN IN PR 15934 STPOFF R 200 STPOFF C 1800	JGRESS												
WAREN																			
		DIV																	
						IN PROGRESS - BRIDGE P	JRCH <u>ASE OI</u>	RDER CONTR	RACT (BPOC)										
DURHAM FRANKLIN GRANVILLE PERSON	<u>GATION PROJECTS</u> VARIOUS	EE-4905	ECOSYSTEM ENHANCEMENT PROGRAM FOR DIVISION 5 PROJECT MITIGATION.		15563	15563													
VANCE WAKE WARREN																			
						IN PROGRESS													
HAZA	ARD ELIMINATION PROJECTS	<u></u>				INT ROOKESS	_												
DURHAM FRANKLIN GRANVILLE PERSON VANCE WAKE WARREN	VARIOUS	W-5205	DIVISION 5 RUMBLE STRIPS, GUARDRAIL, SAFETY AND LIGHTING IMPROVEMENTS AT SELECTED LOCATIONS.		3625	3625													
						DIVISION PURCHASE ORD	ER CONTRA	.CT (DPOC) - II	N PROGRESS										
CON: DURHAM	GESTION MITIGATION PROJE NC 751	ECTS C-5182	CONSTRUCT SIDEWALKS AND BIKE LANES		1386	CMAQ R 107	1		1 1			1 1		1 1	 		 	 	
	(HOPE VALLEY ROAD)	EX	BETWEEN MLK, JR. PARKWAY AND US 15- 501 BUSINESS IN DURHAM.		1000	L R 27 CMAQ L	_	1002 250											
						PLANNING / DESIGN / RIGH	IT OF WAY /	CONSTRUCT	TION BY CITY (F DURHAM									
DURHAM	SR 1317 (MORREENE ROAD)	C-4928 EX	NEAL ROAD TO SR 1320 (ERWIN ROAD) IN DURHAM. CONSTRUCT BIKE LANES AND SIDEWALKS.		555	CMAQ L	C	111											
						PLANNING / DESIGN / RIGH	IT OF WAY /	CONSTRUCT	TION BY CITY (F DURHAM									

					TOTAL PRI PROJ YEA			_	AT / == ==	ANODOS		URK / ESTIMAT	IED COST	IN THOUSAI	NDS / PROJECT		2007:::		,,,,,,,,,,,,,,,,,,,,,,,,,,,,,,,,,,,,,,
		ID			COST CC	OST				PANSPORTATION	PROGRAM		<u> </u>			LOPMENTAL PR	RUGRAM		UNFUNDED
COUNTY	ROUTE/CITY	NUMBER	LOCATION / DESCRIPTION	LENGTH	(THOU) (TH	OU) FUNDS	FY 2015	FY 2016	FY 2017	FY 2018	FY 2019	FY 2020	<u> </u>	FY 2021	FY 2022	FY 2023	FY 2024	FY 2025	FUTURE YEARS
	ESTION MITIGATION PROJECT		TD141101 5 1 001111011 05 00115011151170			01440	1 400 4	1 57014	I II (oola	1 11 (4014									
CHATHAM DURHAM FRANKLIN GRANVILLE JOHNSTON ORANGE	VARIOUS	C-5565	TRIANGLE J COUNCIL OF GOVERNMENTS TRANSPORTATION DEMAND MANAGEMENT PROGRAM - PHASE II.		4422	CMAQ L	I 482 A I 430 A	1 572 A 1 496 A	I 620 A I 579 A	1 640 A 1 603 A									
WAKE		EX																	
		LX						LE WORK SCHEDUI LE WORK SCHEDUI											
CHATHAM	VARIOUS	C-5605	PROJECTS TO IMPROVE CONGESTION AND		5030	CMAQ		C 2515	C 2515										
DURHAM ORANGE		EV	AIR QUALITY IN THE DURHAM / CHAPEL HILI / CARRBORO MPO.	-															
		EX																	
DURHAM	VARIOUS	C-5183	CONSTRUCT SIDEWALKS IN DURHAM.		2226	L	C 1003 B C 251 B C 778 A												
		EX				EX A	•	I BOULEVARD), SR CHER ROAD TO SE	•	•	ERSITY ROAD								
						PLANNING /	/ DESIGN / RIGHT (OF WAY / CONSTRU	CTION BY CITY O	F DURHAM									
DURHAM	VARIOUS	C-5178 EX	CAMPUS WALK AVENUE, MORREENE ROAD TO LASALLE STREET AND LASALLE STREET, KANGAROO DRIVE TO ERWIN ROAD IN DURHAM. CONSTRUCT		336	CMAQ	C 269 C 67												
			SIDEWALKS.			PLANNING /	/ DESIGN / RIGHT (OF WAY / CONSTRU	CTION BY CITY O	F DURHAM - IN PRO)GRESS								
DURHAM ORANGE WAKE	TRIANGLE J COUNCIL OF	C-4924	TRIANGLE J COUNCIL OF GOVERNMENTS (COG). DEVELOP A FLEXIBLE WORK SCHEDULE FOR EMPLOYEES AND		3697 36														
WAKE	GOVERNMENTS	EX	ORGANIZATIONS IN TRIANGLE OZONE NON- ATTAINMENT AREA FOR THREE YEARS.					LE WORK SCHEDUI LE WORK SCHEDUI			•	•		RESS					
						IN PROGRE	SS BY TRIANGLE .	COUNCIL OF GOV	ERNMENTS										
ENHAN	ICEMENT (CALL PROJECTS)																		-
ALAMANCE BEAUFORT BRUNSWICK BUNCOMBE CAMDEN CHOWAN CRAVEN DARE DURHAM EDGECOMBE GUILFORD HALIFAX LENOIR PASQUOTANK WASHINGTON	VARIOUS	E-5501	FREEDOM ROADS. INSTALL INTERACTIVE WAYSIDE SIGNAGE FOR DESIGNATED SITES	:	224	0 <u>E</u>	C 96 C 128												
WAYNE		TRN																	
DURHAM	BENNETT MEMORIAL ROAD	E-5502 TRN	BENNETT PLACE HISTORIC SITE IN DURHAM. RENOVATION OF VISITOR CENTER TO INCLUDE NEW EXHIBITS AND CLIMATE CONTROL SYSTEM, AND		91		C 18 C 73												
			RENOVATION OF GIFT SHOP.			PI ANNING	/ DESIGN / CONSTI	RUCTION BY DEPAR	RTMENT OF CUILTI	JRAL RESOURCES									
						i Liminio /	22010117 00113		EIII OI OOLII	RESOURCES									

					TOTAL							JRK / ESTIMATED (COST IN THOUSE					
		ID			PROJ COST				STATE TR	PANSPORTATIO	N PROGRAM			DEVE	LOPMENTAL PR	OGRAM		UNFUNDED
COUNTY	ROUTE/CITY	NUMBER	R LOCATION / DESCRIPTION	LENGTH		(THOU) FUNDS	FY 2015	FY 2016	FY 2017	FY 2018	FY 2019	FY 2020	FY 2021	FY 2022	FY 2023	FY 2024	FY 2025	FUTURE YEARS
	L PROJECTS	5		40.5	400045	anna (ISTD	DO 4707 D	DOI 4707 D	1707 B	lpol 4707lp	IDOL 4707ID		1					
Franklin Wake	US 401	R-2814	NORTH OF SR 2044 (LIGON MILL ROAD) TO NC 39 IN LOUISBURG. WIDEN TO FOUR-LANE MEDIAN DIVIDED FACILITY, SOME NEV LOCATION.		183815	88926 STP STP STP STP STP	RG 1727 B CG 2361 B	RG 1727 B CG 2361 B	RG 1727 B CG 2361 B	RG 1727 B CG 2361 B	RG 1727 B CG 2361 B	RG 1727 B CG 2361 B	CG 2361 B	CG 2361 B				R 9388 C U 973 C M 93 C
						STP STP STP STP												C 24600 C R 2915 D U 1270 D C 26400 D
						TRN B C D	ROLESVILLE BYP NC 96 TO SR 1103 SR 1103 (FLAT RO	(FLAT ROCK CHUR	2225 (LOUISBUR) CH ROAD / CLIFTO / CLIFTON POND	/ ROAD) TO NC 96 ON POND ROAD) ROAD) TO SR 1700	ON NEW LOCAT	ON - UNDER CONST AD) SOUTH OF LOUIS						
	N DDG IEGES					PLANNING	6 / DESIGN IN PROG	RESS - SECTION B,	GARVEE BOND F	UNDING \$15.8 MIL	LION FOR RIGHT	OF WAY - PAYBACK	FY 2009 - FY 2020	AND GARVEE BOND	FUNDING \$21.5 M	ILLION FOR CONS	STRUCTION - PAYBA	CK FY 2011 - FY 2022
FRANKLIN GRANVILLE HARNETT JOHNSTON WAKE	<u>n projects</u> Various	U-4735 DIV	CAPITAL AREA METROPOLITAN PLANNING ORGANIZATION (CAMPO) STPDA FUNDS - RESERVED FOR FUTURE PROGRAMMING.		74634	STPDA					C 7956	C 11113	C 11113	C 11113	C 11113	C 11113	C 11113	
		DIV											<u> </u>					
FRANKLIN GRANVILLE HARNETT JOHNSTON WAKE	VARIOUS	U-4850	CAPITAL AREA METROPOLITAN PLANNING ORGANIZATION (CAMPO) PLANNING (PL) SUPPLEMENT.		13569	7569 STPDA L	PE 1200 PE 300	PE 1200 PE 300	PE 1200 PE 300	PE 1200 PE 300								
WAKE		DIV																
FRANKLIN GRANVILLE HARNETT JOHNSTON	VARIOUS	U-5118	OPERATIONAL IMPROVEMENTS FOR SAFETY AND CONGESTION MITIGATION.		20820	13485 STPDA L STPDA O	Y U-9999B - IN PRO R 500 R 100 C 4500 C 1125	R 100 R 25 C 788 C 197										
WAKE		DIV																
						DI ANNING	DECICNI DICUTO	F WAY AND CONST	DUCTION DV OTU		c							
FEASI	BILITY STUDIES					LAMMINO	J, DESIGN, MOTT C	WAT AND CONSTI	NOCTION DI OTT	LIG-INT ROOKL	JJ.		· ·					
EDGECOMBE FRANKLIN MARTIN NASH WAKE	US 64	FS-1504A	SR 1003 (ROLESVILLE ROAD) IN WAKE COUNTY TO US 17 IN WILLIAMSTON. UPGRADE TO INTERSTATE STANDARDS.	86.5														
						SCHEDULI	ED FOR FEASIBILIT	Y STUDY										
<u>Feder</u> Franklin	RAL BRIDGE PROJECTS SR 1116 (CEDAR CREEK ROAD)	B-5325	REPLACE BRIDGE NO. 12 OVER CEDAR CREEK.		2205													
		DIV																
						UNDER CO	ONSTRUCTION											
FRANKLIN	SR 1147 (HOLDEN ROAD)	B-4748	REPLACE BRIDGE NO. 2 OVER HORSE CREEK.		1326	1326												
	(HULDEN KUAD)	DIV																
						UNDER CO	ONSTRUCTION											

					TOTAL	PRIOR						TYPE OF V	VORK / ES	TIMATED (COST IN	THOUSAN	IDS / PROJE	CT BREAKS				
		ID			PROJ COST	YEARS			STATE	TRANSPORT	TATION I	PROGRAM					DE	VELOPMEN	ITAL PRO	OGRAM		UNFUNDED
COUNTY	ROUTE/CITY	NUMBER	R LOCATION / DESCRIPTION	LENGTH	(THOU)	(THOU) FUNDS FY 2015		FY 2016	FY 2017	FY 20)18	FY 2019	F	Y 2020		Y 2021	FY 2022	FY	2023	FY 2024	FY 2025	FUTURE YEARS
<u>FEDEI</u> FRANKLIN	RAL BRIDGE PROJECTS SR 1200 (WES SANDLING ROAD)	B-4749	REPLACE BRIDGE NO. 27 OVER MIDDLE CREEK.		1253	1253																
	,	DIV																				
						UNDER CONSTRUCTION				- i					. —			1 _1				
FRANKLIN	SR 1413 (SUTTON ROAD)	B-5330	REPLACE BRIDGE NO. 107 OVER DEVIL CRADLE CREEK.		1488	STPOFF STPOFF	<u> </u>											M	3	C 1350		
		DIV																				
FRANKLIN	SR 1433 (PERSON ROAD)	B-4516	REPLACE BRIDGE NO. 52 OVER SANDY CREEK.		2355	152 STPOFF STPOFF STPOFF	∃ F			R 2	3	C 2000										
		DIV																	-			
						PLANNING / DESIGN IN PR	OGRES	SS														_
FRANKLIN	SR 1600 (EAST RIVER ROAD)	B-5210 DIV	REPLACE BRIDGE NO. 76 OVER SYCAMORE CREEK.		600	600																
						UNDER CONSTRUCTION -	BRIDGE	E PURCHASE O	RDER CONTRA	CT (BPOC)												
FRANKLIN	SR 1719 (BRANNON ROAD)	B-4750	REPLACE BRIDGE NO. 90 OVER NORRIS CREEK.		1331	7 HFB HFB HFB	∃					R 120 M 4	С	1200								
		HF						•											•			<u>, , , , , , , , , , , , , , , , , , , </u>
DURHAM FRANKLIN GRANVILLE	VARIOUS	BD-5105	DIVISION 5 PURCHASE ORDER CONTRACT BRIDGE REPLACEMENT PROJECTS AT SELECTED LOCATIONS.		17934	15934 STPOFF R 200 STPOFF C 1800	3 E															
PERSON VANCE WAKE																						
WARREN		DIV																				
		DIV																				
MITIG	ATION PROJECTS					IN PROGRESS - BRIDGE P	URCHA:	SE ORDER COM	ITRACT (BPOC)													
DURHAM FRANKLIN	VARIOUS	EE-4905	ECOSYSTEM ENHANCEMENT PROGRAM FOR DIVISION 5 PROJECT MITIGATION.	?	15563	15563																
GRANVILLE PERSON																						
VANCE																						
WAKE WARREN																						
<u></u>	RD ELIMINATION PROJECTS	<u> </u>				IN PROGRESS																
FRANKLIN VANCE	US 1		SR 1135 (WALL ROAD) IN FRANKLIN COUNTY TO US 1 BUSINESS IN VANCE COUNTY. INSTALL MEDIAN BARRIER.	20.2	965	965																
						UNDER CONSTRUCTION									_							
FRANKLIN	SR 1211 (WEST RIVER ROAD)	W-5509	FRANKLINTON TOWN LIMITS TO LOUISBURG TOWN LIMITS. CONSTRUCT PAVED SHOULDERS.	i 8.4	2455																	
						UNDER CONSTRUCTION																
						UNDER CONSTRUCTION																-

					TOTAL	PRIOR						TYPE OF	WORK / ESTIM	ATED COST	IN THOUS	INDS / PROJEC	T BREAKS			
		ID				YEARS				STATE	TRANSPORTAT	ION PROGRAM	1			DE	VELOPMENTAL	PROGRAM		UNFUNDED
COUNTY	ROUTE/CITY	NUMBER	R LOCATION / DESCRIPTION	LENGTH		(THOU) FU	NDS FY	2015	FY 2016	FY 2017	FY 2018	FY 201	9 FY 202	20	FY 2021	FY 2022	FY 2023	FY 2024	FY 2025	FUTURE YEARS
	D ELIMINATION PROJECTS																			
DURHAM FRANKLIN GRANVILLE PERSON VANCE WAKE WARREN	VARIOUS	W-5205	DIVISION 5 RUMBLE STRIPS, GUARDRAIL, SAFETY AND LIGHTING IMPROVEMENTS AT SELECTED LOCATIONS.		3625	3625														
						DIVI	SION PURCHA	ASE ORDER (CONTRACT (DPOC)	- IN PROGRES	S									
	ESTION MITIGATION PROJEC																			
FRANKLIN	SR 1229 (SOUTH MAIN STREET)	C-5527	EXISTING SIDEWALK TO NC 56 WEST IN LOUISBURG. CONSTRUCT SIDEWALK.		625	34 CMA		473 118												
		EX																		
						PIG	HT OF WAY IN	DDUCDESS	BY TOWN OF LOU	SRIIDG										
FRANKLIN	VARIOUS	C-5604	PROJECTS TO IMPROVE CONGESTION AND		11695	CMA		INCONEC	C 5857	C 5838										
GRANVILLE JOHNSTON WAKE		EX	AIR QUALITY IN THE CAPITAL AREA MPO.																	
ED ANIZI IN	VADIOUS		TOWN OF LOUISDUDG CONSTRUCT		055	CM	vo Incl	56		 		1 1							- 	
FRANKLIN	VARIOUS	C-5568 EX	TOWN OF LOUISBURG. CONSTRUCT SIDEWALKS AT VARIOUS LOCATIONS.		255	CMA L CMA	PE	14	C 148 C 37											
		LA.				DI A	NININO / DEGLO	ON / DIQUIT O	NE WAY / CONCERN	OTION BY TOI	N OF LOUISBURG									
CHATHAM DURHAM FRANKLIN GRANVILLE	VARIOUS	C-5565	TRIANGLE J COUNCIL OF GOVERNMENTS TRANSPORTATION DEMAND MANAGEMENT PROGRAM - PHASE II.		4422	CM/ L	I DA	482 A 430 A	I 572 A I 496 A		A I 640 A	1								
JOHNSTON ORANGE WAKE																				
		EX				EX			LE WORK SCHEDUI											
							B DEVEL	LOP FLEXIBI	LE WORK SCHEDUI	ES IN DCHC A	REA.									
FRANKLIN GRANVILLE PERSON	VARIOUS	C-5610	PROJECTS TO IMPROVE CONGESTION AND AIR QUALITY IN THE KERR-TAR RPO.		1090	CMA	AQ O		C 545	C 545										
		EX																		
INTER	STATE PROJECTS								-											
GRANVILLE	I-85	I-5843 SW	1 MILE NORTH OF SR 1135 (SMITH RD.) TO 0.2 MILE NORTH OF US 15. PAVEMENT REHABILITATION.	4	3245	NHF	PIM						C 324	5						
GRANVILLE	I-85	I-5819 SW	0.2 MILE NORTH OF US 15 TO VANCE COUNTY LINE. PAVEMENT REHABILITATION.	6.5	5210	NHF	PIM					C 5210								
GRANVILLE	I-85	I-5787 SW	2 MILES NORTH OF SR 1127 (BROGDEN ROAD) TO 0.3 MILE NORTH OF SR 1132 (SANDERS ROAD). PAVEMENT REHABILITATION.	1	837	NHF	PIM				C 837									
	PROJECTS													-						_
GRANVILLE	NC 56	R-5707 REG	US 15 AND NC 50 IN CREEDMOOR. REALIGN INTERSECTIONS.		2325	T					R 450	C 187	5	H E						

						PRIOR					TYPE OF	WORK / ESTIMATED	COST	IN THOUSAN	IDS / PROJECT I	3REAKS			
		ID				YEARS COST			STATE T	RANSPORTATIO	N PROGRAM	1			DEVE	LOPMENTAL PR	OGRAM		UNFUNDED
COUNTY	ROUTE/CITY	NUMBER	R LOCATION / DESCRIPTION	LENGTH		(THOU) FUNDS	FY 2015	FY 2016	FY 2017	FY 2018	FY 2019	9 FY 2020		FY 2021	FY 2022	FY 2023	FY 2024	FY 2025	FUTURE YEARS
URBA FRANKLIN GRANVILLE HARNETT JOHNSTON WAKE	N PROJECTS VARIOUS	U-5118	OPERATIONAL IMPROVEMENTS FOR SAFETY AND CONGESTION MITIGATION.		20820	L STPDA	R 500 R 100 C 4500 C 1125	R 100 R 25 C 788 C 197											
FRANKLIN GRANVILLE	VARIOUS	DIV U-4850	CAPITAL AREA METROPOLITAN PLANNING ORGANIZATION (CAMPO) PLANNING (PL)		13569	7569 STPDA		F WAY AND CONST PE 1200 PE 300	RUCTION BY OTH	HERS - IN PROGRE PE 1200 PE 300	SS.		a F						
HARNETT JOHNSTON WAKE		DIV	SUPPLEMENT.																
FRANKLIN	VARIOUS	U-4735	CAPITAL AREA METROPOLITAN PLANNING ORGANIZATION (CAMPO) STPDA FUNDS -		74634	FORMERLY STPDA	U-9999B - IN PRO	GRESS			C 7956	C 11113		11113	C 11113	C 11113	C 11113	C 11113	
GRANVILLE HARNETT JOHNSTON WAKE		DIV	RESERVED FOR FUTURE PROGRAMMING.																
GRANVILLE	26TH STREET	U-5829	NORTHWEST OF SR 1107 (WILKINS ROAD) TO SR 1104 (EAST LYON STATION ROAD) IN	0.8	7519	T T								R 551 J 66					
		DIV	BUTNER. UPGRADE AND EXTEND ROADWAY, INCLUDING GRADE SEPARATIC OVER I-85.	N		Т									C 6902				
	DAL DRIDGE BROUESTS					STI FUNDIN	G ELIGIBILITY DE	TERMINATION PEND	DING										<u> </u>
GRANVILLE	RAL BRIDGE PROJECTS SR 1139 (ENON ROAD)	B-5320	REPLACE BRIDGE NO. 96 OVER TAR RIVER		3378	100 STPOFF STPOFF		R 300 M 3	C 2975										
		DIV																	
GRANVILLE	SR 1150 (GOOCHS MILL ROAD)	B-4522	REPLACE BRIDGE NO. 102 OVER TAR RIVE	₹.	2105	PLANNING A	/ DESIGN IN PROC	RESS											
		DIV																	
GRANVILLE	SR 1300 (CORNWALL ROAD)	B-5166 HF	REPLACE BRIDGE NO. 138 OVER GRASSY CREEK.		1834	UNDER COI 100 HFB HFB HFB	NSTRUCTION	R 150 M 9	C 1575										
						PLANNING A	DESIGN IN PROC	RESS											
GRANVILLE	SR 1304 (SUNSET ROAD)	B-5157	REPLACE BRIDGE NO. 178 OVER FOX CREE	K.	1252	100 STPOFF STPOFF STPOFF		C 1050											
		DIV																	
GRANVILLE	SR 1400 (GRASSY CREEK - VIRGILINA ROAD)	B-5682 HF	REPLACE BRIDGE NO. 129 OVER BEECH CREEK.		801	PLANNING HFB HFB HFB	DESIGN IN PROC	RESS							R 75	C 720			
													_						

					TOTAL						TYPE OF	WORK / ESTIMATE	D CO21 I	N THOUSANI	DS / PROJECT E	SKEAKS			
		ID			PROJ COST	YEARS COST			STATE	TRANSPORTATI	ON PROGRAM	1			DEVE	LOPMENTAL PR	POGRAM		UNFUNDED
COUNTY	ROUTE/CITY	NUMBER	R LOCATION / DESCRIPTION	LENGTH	(THOU)	(THOU) FUNDS	FY 2015	FY 2016	FY 2017	FY 2018	FY 201	9 FY 2020		FY 2021	FY 2022	FY 2023	FY 2024	FY 2025	FUTURE YEARS
<u>FEDER.</u> GRANVILLE	AL BRIDGE PROJECTS SR 1400 (WOLF PIT ROAD)	B-5171 DIV	REPLACE BRIDGE NO. 125 OVER CROOKED FORK CREEK.		984	100 STPOFF HFB	R 80 M 4	C 800											
						PI ANNING /	DESIGN IN PROG	RESS											
GRANVILLE	SR 1432 (HERMAN WILKERSON ROAD)	B-5151	REPLACE BRIDGE NO. 215 OVER LITTLE GRASSY CREEK.		1030	280 STPOFF													
		DIV																	
							AY IN PROGRESS		I - I I										
GRANVILLE	SR 1442 (DAVE WINSTON ROAD)	B-5323 HF	REPLACE BRIDGE NO. 143 OVER JOHNSTON CREEK.		1838	100 HFB HFB			R 238	C 1500									
GRANVILLE	SR 1724 (NORTHSIDE ROAD)	B-5677 HF	REPLACE BRIDGE NO. 42 OVER LEDGE CREEK.		855	HFB HFB	DESIGN IN PROG	RESS				R 80	С	775					
DURHAM FRANKLIN GRANVILLE PERSON VANCE WAKE	VARIOUS	BD-5105	DIVISION 5 PURCHASE ORDER CONTRACT BRIDGE REPLACEMENT PROJECTS AT SELECTED LOCATIONS.		17934	15934 STPOFF STPOFF	R 200 C 1800						3 E						
WARREN																			
		DIV																	
						IN PROGRES	SS - BRIDGE PURC	HASE ORDER CO	NTRACT (BPOC)										
<u>mitiga</u> Durham	TION PROJECTS VARIOUS	EE 400E	ECOSYSTEM ENHANCEMENT PROGRAM FOR	,	15563	15542													
FRANKLIN GRANVILLE PERSON VANCE WAKE WARREN	VAINOUS	LE-4703	DIVISION 5 PROJECT MITIGATION.		13303	13303													
						IN PROGRES	cc												
HAZAR	ELIMINATION PROJECTS					IIV PROGRES		-											
GRANVILLE	NC 56	SF-49050	ROBERTSON CREEK. GUARDRAIL INSTALLATION.		316	316													
DURHAM FRANKLIN GRANVILLE PERSON VANCE WAKE WARREN	VARIOUS	W-5205	DIVISION 5 RUMBLE STRIPS, GUARDRAIL, SAFETY AND LIGHTING IMPROVEMENTS AT SELECTED LOCATIONS.		3625		irchase order (CONTRACT - UND	ER CONSTRUCTI	ON.			_						
						DIVISION PU	RCHASE ORDER	CONTRACT (DPOC	C) - IN PROGRESS	i									

					TOTAL					TYPE OF WO	ORK / ESTIMATED	COST IN T	HOUSANI	OS / PROJECT I	BREAKS			
		ID			PROJ COST			STATE 1	RANSPORTATIO	N PROGRAM				DEVE	LOPMENTAL PR	POGRAM		UNFUNDED
COUNTY	ROUTE/CITY	NUMBE	R LOCATION / DESCRIPTION	LENGTH		(THOU) FUNDS FY 2015	FY 2016	FY 2017	FY 2018	FY 2019	FY 2020	F	Y 2021	FY 2022	FY 2023	FY 2024	FY 2025	FUTURE YEARS
<u>CONG</u> GRANVILLE	EESTION MITIGATION PROJI NC 56		GREENWAY IN CREEDMOOR. CONSTRUCT BIKE-PEDESTRIAN TRAIL SYSTEM.		2092	273 CMAQ R 48 L R 12 CMAQ	C 1407 C 352											
		EX				EX A GREENWAY IN CR EX B GREENWAY IN CR	EEDMOOR - EAST	TERN SECTION	LOE CREENMOOD	IN DDOCDESS		J LL_					1 1 1	
GRANVILLE	NEW MULTI-USE TRAIL	C-5144 EX	CROSS-TOWN PEDESTRIAN-BICYCLE SIDEWALK AND TRAIL IN CREEDMOOR. CONSTRUCT A MULTI-USE TRAIL.		683	PLANNING / DESIGN / RIGHT C	- WAY / CONSTR	ROCTION BY TOWN	OF CREEDWOOK	IN PROGRESS								
GRANVILLE	NEW GREENWAY	C-5114 EX	CONSTRUCT SPUR OF "HIKE AND BIKE" PROJECT IN CREEDMOOR.		479	UNDER CONSTRUCTION BY TO 479												
FRANKLIN GRANVILLE JOHNSTON WAKE	VARIOUS	C-5604	PROJECTS TO IMPROVE CONGESTION AND AIR QUALITY IN THE CAPITAL AREA MPO.		11695	PLANNING, DESIGN, RIGHT OF	C 5857	STRUCTION BY TO	WN OF CREEDMO	OR - UNDER CON:	STRUCTION							
GRANVILLE	VARIOUS	C-5570 EX	TOWN OF STOVALL. CONSTRUCT SIDEWALKS AT STOVALL TOWN CENTER.		100	15 CMAQ C 68 L C 17												
GRANVILLE	VARIOUS	C-5569 EX	CITY OF OXFORD. CONSTRUCT SIDEWALK AND CROSSWALK ENHANCEMENTS AT VARIOUS LOCATIONS.		300	PLANNING / DESIGN / RIGHT OF COMMON C	WAY / CONSTR	RUCTION BY TOWN	I OF STOVALL - IN	PROGRESS								
CHATHAM DURHAM FRANKLIN GRANVILLE JOHNSTON ORANGE	VARIOUS	C-5565	TRIANGLE J COUNCIL OF GOVERNMENTS TRANSPORTATION DEMAND MANAGEMENT PROGRAM - PHASE II.		4422	PLANNING / DESIGN / RIGHT COMAQ I 482 A L I 430 A	F WAY / CONSTR I 572 A I 496 A	I 620 A	I 640 A	OGRESS								
WAKE		EX				EX A DEVELOP FLEXIBI B DEVELOP FLEXIBI												
FRANKLIN GRANVILLE PERSON	VARIOUS	C-5610 EX	PROJECTS TO IMPROVE CONGESTION AND AIR QUALITY IN THE KERR-TAR RPO.		1090	CMAQ	C 545	C 545										
GRANVILLE	EAST LYON STATION GREENWAY	C-5567	TOWN OF BUTNER GREENWAY EXTENSION. CONSTRUCT MULTI-USE PATH.		250	CMAQ PE 28 L PE 7 CMAQ R 28 L R 7 CMAQ L	C 144 C 36											
		EX				DI ANNINO (DECICAL / DIGUT O	E WAY I CONST	DUCTION BY TOWN	I OE DIITNED									
						PLANNING / DESIGN / RIGHT O	- WAY / CONSTR	KOCHON BY TOWN	OF BUINEK									

					TOTAL PROJ	PRIOR						WORK / ESTIMATED	COSTIN	HOUSANI					
		ID			COST	COST				TRANSPORTATIO						LOPMENTAL PR			UNFUNDED
COUNTY	ROUTE/CITY	NUMBER	R LOCATION / DESCRIPTION	LENGTH	(THOU)	(THOU) FUNDS	FY 2015	FY 2016	FY 2017	FY 2018	FY 2019	9 FY 2020	F	Y 2021	FY 2022	FY 2023	FY 2024	FY 2025	FUTURE YEARS
PERSON	L PROJECTS US 501	R-2241	NC 49 IN ROXBORO TO THE VIRGINIA STATE LINE. WIDEN TO FOUR LANES WITH MEDIAN PART ON NEW LOCATION.		87033	В	NC 49 IN ROXBOR SR 1521 (HALIFA) SR 1329 (OLD NC	ROAD) TO SR 1	329 (OLD US 501)	INDER CONSTRUCT	TION								R 5820 B M 638 B C 19300 B R 3400 C M 1104 C C 21600 C
FEDE PERSON	RAL BRIDGE PROJECTS US 158	B-5102 SW	REPLACE BRIDGE NO. 11 OVER SOUTH HYCO CREEK.		4081	NHP	R 13 U 67 M 1	C 3300											
PERSON	CD 1142	D 4705	REPLACE BRIDGE NO. 24 OVER NORTH FLA	-	1001		/ DESIGN IN PROG	RESS - RIGHT O	F WAY AND CONS	RUCTION TO BE F	UNDED WITH S	TATE HIGHWAY FUND	(NON-STIP)	DOLLARS					
PERSUN	SR 1142 (PAYNES TAVERN ROAD)	B-4785 DIV	RIVER.	.1	1231	1231													
		2																	
PERSON	SR 1300 (CONCORD CHURCH ROAD)	B-5327	REPLACE BRIDGE NO. 49 OVER SOUTH HYCO CREEK.		3400	UNDER CO 100 HFB HFB	NSTRUCTION	R 300	C 3000										
		HF																	
PERSON	SR 1343 (JOHN BREWER ROAD)	B-5322 HF	REPLACE BRIDGE NO. 51 OVER RICHLAND CREEK.		1585	PLANNING 100 HFB HFB	/ DESIGN IN PROG	RESS	R 135	C 1350									
						PLANNING	/ DESIGN IN PROG	RESS											
PERSON	SR 1343 (JOHN BREWER ROAD)	B-5145	REPLACE BRIDGE NO. 50 OVER SOUTH HYCO CREEK.		3400	100 HFB HFB						R 300	C	3000					
		HF																	
							/ DESIGN IN PROG	RESS .											
PERSON	SR 1536 (DENNY'S STORE ROAD)	B-5220	REPLACE BRIDGE NO. 93 OVER AN UNNAMED CREEK.		733	733													
		DIV																	
DUDUA:			DIMOIN FRANCISCO		a		NSTRUCTION - BR	DGE PURCHASI	ORDER CONTRA	CT (BPOC)			, , , ,	<u> </u>			 		1
DURHAM FRANKLIN GRANVILLE PERSON VANCE WAKE	VARIOUS	BD-5105	DIVISION 5 PURCHASE ORDER CONTRACT BRIDGE REPLACEMENT PROJECTS AT SELECTED LOCATIONS.		17934	15934 STPOFF STPOFF							<u> </u>						
WARREN		DIV																	
						IN PROGRE	ESS - BRIDGE PUR	CHASE ORDER (CONTRACT (BPOC)										
								-	,/				_						· —

					TOTAL	PRIOR					TYPE OF WO	RK / ESTIMATED	COST IN THOUSA	NDS / PROJECT	BREAKS			
		ID				YEARS			STATE TR	ANSPORTATIO	N PROGRAM			DEVE	LOPMENTAL PR	POGRAM		UNFUNDED
COUNTY	ROUTE/CITY	NUMBER	R LOCATION / DESCRIPTION	LENGTH		(THOU) FUNDS	FY 2015	FY 2016	FY 2017	FY 2018	FY 2019	FY 2020	FY 2021	FY 2022	FY 2023	FY 2024	FY 2025	FUTURE YEARS
MITIC	GATION PROJECTS						,											
DURHAM	VARIOUS	EE-4905	ECOSYSTEM ENHANCEMENT PROGRAM FOR DIVISION 5 PROJECT MITIGATION.		15563	15563												
FRANKLIN GRANVILLE			DIVISION S FROJECT WITHGATION.															
PERSON																		
VANCE																		
WAKE																		
WARREN																		
						IN PROGI	RESS											
HAZA	ARD ELIMINATION PROJECT	<u>гs</u>																
DURHAM	VARIOUS	W-5205	DIVISION 5 RUMBLE STRIPS, GUARDRAIL, SAFETY AND LIGHTING IMPROVEMENTS AT		3625	3625												
FRANKLIN GRANVILLE			SELECTED LOCATIONS.															
PERSON																		
VANCE																		
WAKE																		
WARREN																		
CON	GESTION MITIGATION PROJ	IECTS				DIVISION	PURCHASE ORDER	R CONTRACT (DPOC)	- IN PROGRESS									_
FRANKLIN	VARIOUS	C-5610	PROJECTS TO IMPROVE CONGESTION AND		1090	CMAQ		C 545	C 545									
GRANVILLE			AIR QUALITY IN THE KERR-TAR RPO.															
PERSON		EV																
		EX																
PERSON	RIDGE ROAD	C-4943	SR 1333 (CHUB LAKE STREET) IN ROXBORO.		211	211	_	•										_
		EX	CONSTRUCT TURN LANE.															
						UNDER C	CONSTRUCTION BY	TOWN OF ROXBORC										
	RSTATE PROJECTS								Tara I									
VANCE WARREN	I-85	I-4904	SOUTH OF NC 39 (MILE POST 213.5) TO NORTH OF US 1 (MILE POST 233.5).	20	19469	15933 NHP	CG 884	CG 884	CG 884	CG 884								
WARKEN		TRN	PAVEMENT REHABILITATION.															
						PD0 1507		UEE DOND EUNDING	40.7.4411.1.1031041	/D A O// E// 0007 - F								
VANCE	I-85	I-2810	GRANVILLE COUNTY LINE (MILE POST 208.5)	5	51507	35662 NHP		VEE BOND FUNDING	\$8.7 MILLION; PAY		CG 3187) 				 	-
VANCE	1-03	TRN	TO US 158 BYPASS (MILE POST 213.5) IN	3	31377	33002 NIII	3107	CG 3107	3107	00 3107	00 3107			1 1 1	1 1			
		TIM	VANCE COUNTY. PAVEMENT AND BRIDGE REHABILITATION.															
						PROJECT	T COMPLETE - GAR\	VEE BOND FUNDING	\$26.7 MILLION: CO	NSTRUCTION - P	AYBACK FY 2008	- FY 2019						
VANCE	I-85	I-0914	US 158 (MILE POST 213.5) IN VANCE COUNTY	19	161304	7861 NHP	CG 5125 BA	CG 5125 BA	CG 5125 BA	CG 5125 BA		CG 5125 BA	CG 5125 BA	CG 5125 BA	CG 5125 BA	CG 5125 BA	CG 5125 BA	CG 5125 BA
WARREN			TO VIRGINIA STATE LINE. PAVEMENT REHABILITATION AND SIGN UPGRADES.			S(M) NHP	C 4167 BA C 3258 BA	C 4167 BA C 3258 BA					$H \longrightarrow H$					\Box
			REINBERMIONAND SIGN OF CHARLES.			NHP	CG 2562 BB	CG 2562 BB				CG 2562 BB	CG 2562 BB	CG 2562 BB	CG 2562 BB	CG 2562 BB	CG 2562 BB	CG 2562 BB
						S(M)	C 2083 BB	C 2083 BB										
		TRN				NHP	C 5792 BB	C 5792 BB		C 5792 BB			<u> </u>					
		1133						NS AND SIGNPOSTS 88 IN VANCE COUNTY		2 1237 (MANSON Γ	REWRY ROAD) I	I WARREN COLINTY	- RIGHT OF WAY IN	PROGRESS				
								237 (MANSON DREW		•								
						TRN BC	ITS DEPLOYMEN	T FOR PARTS BA AN	D BB - UNDER CO	NSTRUCTION								
						GARVEE	BOND FUNDING \$50	OM FOR SEGMENT B	A; PAYBACK FY 20	015-2026; GARVEI	BOND FUNDING	\$25 M FOR SEGMEN	IT BB; PAYBACK FY	2015-2026				_
URBA VANCE	AN PROJECTS SR 1165	U-4916	HADDISON STDEET TO MODELL DARK DRIVE		854	175 HP	C 679						1	 	 	 	 	, , , , , , , , , , , , , , , , , , ,
VAINCE	(BECKFORD DRIVE)	U-4916	HARRISON STREET TO NORTH PARK DRIVE IN HENDERSON. WIDEN TO THREE LANES		854	1/3 [ПР	0/9		<u> </u>	<u> </u>	1 1 1			<u>ı i l</u>	1 1 1	1 1 1	1 1 1	
	(DED.III DINITE)	TRN	WITH CURB AND GUTTER, STORM DRAINAGE, AND SIDEWALKS.															
			D. G. HATOL, AND GIDEWALKS.															
						PLANNIN	IG / DESIGN / RIGHT	OF WAY / CONSTRU	CTION BY CITY OF	HENDERSON - R	IGHT OF WAY IN I	PROGRESS						_

				TOTAL	PRIOR				TYPE OF WO	RK / ESTIMATED CO	OST IN THOUSA	NDS / PROJECT	BREAKS			
		ID		PROJ COST	YEARS		STATE TI	RANSPORTATIO	N PROGRAM			DEVE	LOPMENTAL PR	ROGRAM		UNFUNDED
COUNTY	ROUTE/CITY	NUMBER	R LOCATION / DESCRIPTION LENGTH		(THOU) FUNDS FY 2015	FY 2016	FY 2017	FY 2018	FY 2019	FY 2020	FY 2021	FY 2022	FY 2023	FY 2024	FY 2025	FUTURE YEARS
FEAS VANCE	SIBILITY STUDIES SR 1162 (DABNEY DRIVE)	FS-1505C	: US 158 BUSINESS TO COBLE BOULEVARD IN 1.2 HENDERSON. UPGRADE EXISTING FACILITY.													
					SCHEDULED FOR FEASIBILIT	Y STUDY										
	RAL BRIDGE PROJECTS	D F/0F	DEDLACE DDIDGE NO. 00 OVED VEDD LAVE	2420	HFB		111					R 220				-
VANCE	SR 1308 (NUTBUSH ROAD)	B-5685 HF	REPLACE BRIDGE NO. 89 OVER KERR LAKE.	2420	HFB							R 220	C 2200			
VANCE	SR 1326 (KELLY ROAD)	B-5679 HF	REPLACE BRIDGE NO. 70 OVER FLAT CREEK.	1437	HFB HFB						R 130 M 7	C 1300				
VANCE	SR 1374 (ANDERSON CREEK ROAD)	B-4945 HF	REPLACE BRIDGE NO. 36 OVER KERR LAKE.	1453	100 HFB HFB HFB	R 120 M 8	C 1225									
VANCE	SR 1523 (SOUTHERLAND MILL ROAD)	B-4827	REPLACE BRIDGE NO. 53 OVER SANDY CREEK.	1409	PLANNING / DESIGN IN PROG 1409	RESS										
		DIV														
					UNDER CONSTRUCTION					 						,
VANCE	SR 1526 (WELDONS MILL ROAD)	B-4828 HF	REPLACE BRIDGE NO. 56 OVER SANDY CREEK.	1426	113 HFB HFB HFB		R 110 M 3	C 1200								
					PLANNING / DESIGN IN PROG	RESS										
DURHAM FRANKLIN GRANVILLE PERSON VANCE WAKE	VARIOUS	BD-5105	DIVISION 5 PURCHASE ORDER CONTRACT BRIDGE REPLACEMENT PROJECTS AT SELECTED LOCATIONS.	17934	15934 STPOFF R 200 STPOFF C 1800											
WARREN		DIV														
					IN PROGRESS - BRIDGE PURC	CHASE ODDED CO	MITDACT (PDOC)									
	SATION PROJECTS					CHASE ORDER CO	MIRACI (BPOC)									-
DURHAM FRANKLIN GRANVILLE PERSON VANCE WAKE WARREN	VARIOUS	EE-4905	ECOSYSTEM ENHANCEMENT PROGRAM FOR DIVISION 5 PROJECT MITIGATION.	15563	15563											
					IN DDOCDESS											
HAZA	ARD ELIMINATION PROJECTS				IN PROGRESS											-
FRANKLIN VANCE	US 1		SR 1135 (WALL ROAD) IN FRANKLIN COUNTY 20.2 TO US 1 BUSINESS IN VANCE COUNTY. INSTALL MEDIAN BARRIER.	965	965											
					UNDER CONSTRUCTION											
·																 _

DIVIDIOIT 0					TOTAL	PRI∩R				TYPE C	OF WORK /	ESTIMATED C	OST IN TH	OUSANDS	/ PROJECT	BREAKS				
		ın			PROJ	YEARS		STATE T	RANSPORTAT	ION PROGRA	AM				DEV	ELOPMENTAL P	ROGRAM			UNFUNDED
COUNTY	ROUTE/CITY	ID Number	R LOCATION / DESCRIPTION	LENGTH	COST (THOU) ((THOU) FUNDS FY 2015	FY 2016	FY 2017	FY 2018	FY 20	019	FY 2020	FY 2	2021	FY 2022	FY 2023	FY 2024	F	Y 2025	FUTURE YEAR
VANCE HAZAI	RD ELIMINATION PROJECTS SR 1518 (STEWART FARM ROAD)	W-5515 DIV	HENDERSON CITY LIMIT TO SR 1515 (SOUTH COKESBURY ROAD). CONSTRUCT PAVED SHOULDERS.	5.4	1525	40 HSIP R 135 HSIP	C 1350			+										
DURHAM FRANKLIN GRANVILLE PERSON	VARIOUS	W-5205	DIVISION 5 RUMBLE STRIPS, GUARDRAIL, SAFETY AND LIGHTING IMPROVEMENTS AT SELECTED LOCATIONS.		3625	PLANNING / DESIGN IN PROG 3625	RESS													
VANCE WAKE WARREN																				
						DIVISION PURCHASE ORDER	CONTRACT (DPOC	C) - IN PROGRESS												
JOHNSTON WAKE	STATE PROJECTS 1-40	I-5111	I-440 / US 64 (EXIT 301) TO NC 42 (EXIT 312). ADDITIONAL LANES AND ITS DEPLOYMENT ON ALTERNATE ROUTES FOR TRAFFIC MANAGEMENT.	11	157009	2594 NHP	(EXIT 306) TO JOHN	M 849 BA B R 7500 BE SINESS (EXIT 306)	C 10750 E	BA C 107		13250 A 10750 BA 7333 BB	C 132							
WAKE	1-40	I-4744 TRN	SR 1728 (WADE AVENUE) TO I-440 / US 1 / US 64. WIDEN TO SIX LANES.	6 4	73998	PLANNING / DESIGN IN PROG 46188 NHP CG 4635	CG 4635	CG 4635	ND R-2829 CG 4635	CG 46	635 CG	4635								
WAKE	I-40; SR 1728 (WADE AVENUE)	I-5112 TRN	EAST OF I-540 TO WADE AVENUE (EXIT 289) INCLUDING RAMPS, AND SR 1728 (WADE AVENUE) FROM I-40 TO SR 3009 (EDWARDS MILL ROAD). MILL AND RESURFACE ROADWAY, SHOULDERS AND RAMPS.		9310	PROJECT COMPLETE - GARV 5488 NHP	EE BOND FUNDING CG 592 CG 45	G \$42.2 MILLION; F CG 592 CG 45	AYBACK FY 200 CG 592 CG 45		592 CG 45 CG	592 45								
						PROJECT COMPLETE - GARV	EE BOND FUNDING	G \$5.8 MILLION; CO	ONSTRUCTION -	PAYBACK FY	2009-2020									
WAKE	I-40 / US 64	I-5338 TRN	WEST OF SR 1319 (JONES-FRANKLIN ROAD) TO EAST OF I-440 / US 64 (EXIT 301). PAVEMENT REHABILITATION, INCLUDING WIDENING FOR MAINTENANCE OF TRAFFIC (NO ADDITIONAL TRAVEL LANES), AND ITS DEPLOYMENT ON ALTERNATE ROUTES FOR TRAFFIC MANAGEMENT.		105158	NHP	(JONES-FRANKLII	N ROAD) TO EAST								•				
						UNDER CONSTRUCTION - DE	SIGN-BUILD PROJE		311											
WAKE	1-40	I-5506 SW	SR 1002 (AVIATION PARKWAY) INTERCHANGE. CONSTRUCT LOOP RAMP IN NORTHWEST QUADRANT.	N	3910	310 NHP NHP		R 500	C 3100											
WAKE	1-40	I-5700 SW	SR 3015 (AIRPORT BOULEVARD). INTERCHANGE IMPROVEMENTS.		7170	PLANNING / DESIGN IN PROG 500 NHP NHP	RESS - COORDINA	ATE WITH I-5702B		R 9	920 C	2875	C 28	375						
WAKE	I-40 / US 64	I-5701	I-440 / US 1 / US 64 TO SR 1370 (LAKE WHEELER ROAD) IN RALEIGH. ADD LANES.	4.4	25500	PLANNING / DESIGN IN PROG	RESS - COORDINA	ATE WITH I-5702B							C 8500	C 8500	C 8500			
		SW	,			COORDINATE WITH I-5702C, I	-5703, AND I-5704													

					TOTAL	PRIOR					TYPE OF WO	ORK / ESTIMATED CO	OST IN THOUSAI	NDS / PROJECT E	BREAKS			
		ID			PROJ COST	YEARS			STATE TI	RANSPORTATIO	N PROGRAM			DEVE	LOPMENTAL PR	ROGRAM		UNFUNDEL
COUNTY	ROUTE/CITY	NUMBE	R LOCATION / DESCRIPTION	LENGTH		(THOU) FUNDS	FY 2015	FY 2016	FY 2017	FY 2018	FY 2019	FY 2020	FY 2021	FY 2022	FY 2023	FY 2024	FY 2025	FUTURE YEA
	RSTATE PROJECTS	1.5700	LIC 15 / LIC 501 IN DUDUAM COUNTY TO LAGO	./ 21	177/150	т				 				<u> </u>		D 1000E A	D 1000F A	
URHAM VAKE	I-40	I-5702	US 15 / US 501 IN DURHAM COUNTY TO I-440 US 64 IN WAKE COUNTY. CONSTRUCT	/ 31	1776158	T										R 18995 A U 920 A	R 18995 A U 920 A	<u> </u>
			MANAGED LANES.			T BOND R												C 457550 A
						T										R 26480 B	R 26480 B	C 27400
						T						+				U 980 B	U 980 B	C 671650 I
						BOND R												C 7230 E
						T						++-+				R 795 C U 600 C	R 794 C U 600 C	1
						T BOND R												C 439409 C 73380 C
						<u> </u>	US 15 / US 501 TO	NC 147 COORDI	NATE WITH 1-5707	ΔND 11-5324Δ	1 1 1							[C] /3380[C
											JNTY TO SR 1728	(WADE AVENUE) IN W	AKE COUNTY C	OORDINATE WITH I	-5506 AND I-5700			
						SW C	SR 1728 (WADE A	VENUE) TO I-440 / I	JS 64 COORDIN	ATE WITH I-5701, I-	5703, AND I-5704							
VAKE	1-40	I-5704	WEST OF SR 1728 (WADE AVENUE) TO EAST	4.2	37734	NHP									C 12578	C 12578	C 12578	
		SW	OF I-440 / US 1 / US 64. ADD LANES AND REHABILITATE PAVEMENT.															
						COORDINA	E WITH I-5701, I-5											
VAKE	I-40	I-4709	SR 1728 (WADE AVENUE) TO EAST OF I-440 / US 64 (MILE POST 302). PAVEMENT REPAIR		14804	10812 NHP	G 998	CG 998	CG 998	CG 998								
		TRN	AND RESURFACING.															
							OMPLETE - GAR	/EE BOND FUNDIN	G \$8.8 MILLION; PA	YBACK FY 2007 -								1
VAKE	I-40	I-5873	NC 54 IN RALEIGH. INTERCHANGE IMPROVEMENTS.		7304	NHP NHP					R 920	C 6384						+
		REG																
VAKE	I-40	I-5703	I-440 / US 1 / US 64 INTERCHANGE IN RALEIGH. RECONSTRUCT INTERCHANGE.		274800	NHP NHP									R 28334 U 300	R 28333	R 28333 U 300	
			RALEIGH. RECONSTRUCT INTERCHANGE.			NHP									0 300	0 300	0 300	C 188900
		SW																
						COORDINA	E WITH I-5701, I-5	70 <u>2C, I-5704 AND L</u>	J-2719									
VAKE	I-440 / US 1	I-5870	WEST OF RIDGE ROAD TO EAST OF US 70 (GLENWOOD AVENUE) IN RALEIGH.		59052	T									R 1938		C 19038	C 38076
		SW	CONSTRUCT NEW INTERCHANGE AT RIDGE ROAD TO CONNECT WITH CRABTREE						1 1	1 1 1	1 1 1			1 1 1		1 1 1	0 17000	0 00070
			VALLEY AVENUE, REALIGN I-440 / US 1															
			INTERCHANGE WITH US 70 (GLENWOOD AVENUE), AND REALIGN AND WIDEN															
			CRABTREE VALLEY AVENUE BETWEEN SR 3009 (EDWARDS MILL ROAD) AND RIDGE															
			ROAD.															
VAKE	I-440 / US 1	I-5708	SR 2000 (WAKE FOREST ROAD) IN RALEIGH. INTERCHANGE IMPROVEMENTS.	•	7170	500 NHP NHP					R 920	C 2875	C 2875					
		SW	INTERCHANGE INFROVENIENTS.			NHP						C 20/5	C 20/3					
						PLANNING /	DESIGN IN PROC											
VAKE	1-440	I-5844	0.6 MILE EAST OF SR 2921 (NORTH RALEIGH BOULEVARD) TO I-495 / US 64 / US 264 IN	1 2	1962	NHPIM						C 1962						
		SW	RALEIGH. PAVEMENT REHABILITATION.															
VAKE	I-440 / US 1	I-5333	I-40 TO SR 1728 (WADE AVENUE). PAVEMENT	T 3.8	2165	1315 NHPIM	C 850 B											
		TRN	REPAIR, PATCHING, CRACK SEALING, AND SLAB REPLACEMENT.				•	•				RCHASE ORDER CONTR		NSTRUCTION				
						TRN B	-40 TO SR 1728 (\	Nade avenue). P	HASE 2 REHABILIT	ATION ACTIVITIES	S DIVISION PUR	RCHASE ORDER CONTR	RACT					
VAKE	I-440 /	I-5311	I-40 (EXIT 301) TO NORTH OF US 64-US 264 (KNIGHTDALE BYPASS). PAVEMENT	3.1	40483	20492 NHP	C 9996	C 9995										
	US 64	TRN	REHABILITATION AND ITS DEPLOYMENT ON															
		1111	ALTERNATE ROUTES FOR TRAFFIC MANAGEMENT.															
						UNDER COM	STRUCTION - DE	SIGN-BUILD PROJE	ECT; LET WITH I-53	38								
VAKE	I-540	I-5310	NC 50 TO EAST OF US 1. PAVEMENT	7.4									-					<u></u>
			REHABILITATION.			LIMBED COM	STDIICTION IF	T WITH I-5307 - COS	T DEEL ECTED IN	L5307								
						UNDER CON	STRUCTION - LE	1 VVIIII 1-3307 - COS	OT VELLECTED III	-3301								-

COUNTY	DOLLTE (CITY	ID			DDO I	\/E + D O													
	DOUTE/CITY				COST	YEARS			STATE T	RANSPORTATIO	N PROGRAM				DEV	ELOPMENTAL P	PROGRAM		UNFUNDED
	ROUTE/CITY	NUMBER	R LOCATION / DESCRIPTION	LENGTH		(THOU) FUNDS	FY 2015	FY 2016	FY 2017	FY 2018	FY 2019	FY 2020) _	FY 2021	FY 2022	FY 2023	FY 2024	FY 2025	FUTURE YEAR
INTER WAKE	I-540	I-5710 SW	SR 1829 (LEESVILLE ROAD) TO SR 2000 (FALLS OF NEUSE ROAD) IN RALEIGH. INSTALL RAMP METERS AT VARIOUS INTERCHANGES.	7	1100	500 NHP		C 600											
						PLANNING	/ DESIGN IN PROG	RESS											
DURHAM WAKE	I-540	I-5307	I-40 IN DURHAM COUNTY TO NC 50 IN WAKE COUNTY. PAVEMENT REHABILITATION AND SHOULDER SEALS.		10442	А	•	NT GROVE CHURC	•		I COURSE.								
DIID/	L PROJECTS					UNDER CO	NSTRUCTION - LE	T WITH I-5310 - COS	ST INCLUDES 1-53	0									_
FRANKLIN WAKE	US 401	R-2814	NORTH OF SR 2044 (LIGON MILL ROAD) TO NC 39 IN LOUISBURG. WIDEN TO FOUR-LANE MEDIAN DIVIDED FACILITY, SOME NEW LOCATION.		183815	STP	ROLESVILLE BYF NC 96 TO SR 1103 SR 1103 (FLAT RO	RG 1727 B CG 2361 B IILL ROAD) TO NOI ASS, NORTH OF SI I (FLAT ROCK CHU CK CHURCH ROAI RK ROAD) SOUTH (R 2225 (LOUISBUF RCH ROAD / CLIF D / CLIFTON PONE	Y ROAD) TO NC 96 ON POND ROAD) ROAD) TO SR 170	ON NEW LOCATI	AD) SOUTH OF L	B C		CG 2361 B				R 9388 C U 973 C M 93 C C 24600 C R 2915 D U 1270 D C 26400 D
HARNETT WAKE	NC 55	R-5705 REG	ANGIER NORTHERN TOWN LIMIT TO SOUTH OF SR 2791 (KENNEBEC CHURCH ROAD). WIDEN TO MULTI-LANES.	0.9	9706	PLANNING T T T	/ DESIGN IN PROG	RESS - SECTION I	B, GARVEE BOND	FUNDING \$15.8 MII	LLION FOR RIGHT R 2685 U 322	OF WAY - PAYE		09 - FY 2020 A	AND GARVEE BON	ID FUNDING \$21.5	MILLION FOR CON	ISTRUCTION - PAYBA	ACK FY 2011 - FY 202
WAKE	NC 540	R-2635*	TRIANGLE EXPRESSWAY (WESTERN WAKE FREEWAY / RALEIGH OUTER LOOP), NC 55 (SOUTH) TO NC 55 (NORTH). FREEWAY ON NEW LOCATION.	12.4	741359	T	R 4600 D C 15000 D INTERCHANGE W DESIGN-BUILD PR	ITH SR 1153 (OLD I	HOLLY SPRINGS-/	PEX ROAD). CON	STRUCT INTERCH	IANGE AND COM	NVERT SHO	DULDER TO AL	JXILIARY LANE	PLANNING / DESI	GN IN PROGRESS		
WAKE	NEW ROUTE (FUTURE NC 540)	R-2721*	SOUTHERN WAKE FREEWAY / TRIANGLE EXPRESSWAY SOUTHEAST EXTENSION (RALEIGH OUTER LOOP), NC 55 (SOUTH) TO US 401 SOUTH. FREEWAY ON NEW LOCATION.	7.8	385756	IN PROGRI 15094 BOND R T BOND R T BOND R T BOND R BOND R T T	ESS - OPEN TO TRA	AFFIC	R 24600 R 20600 U 6550 U 5000 M 16576 C 54712 C 44400	C 54712 C 44400	C 54712 C 44400								
JOHNSTON WAKE	NEW ROUTE (FUTURE NC 540)	R-2828*	SOUTHERN WAKE FREEWAY / TRIANGLE EXPRESSWAY SOUTHEAST EXTENSION (RALEIGH OUTER LOOP), US 401 TO 1-40. CONSTRUCT FREEWAY ON NEW LOCATION.	8.7	550265	PLANNING 16952 BOND R T T BOND R BOND R T T T BOND R	/ DESIGN IN PROG	RESS - NORTH CA	ROLINA TURNPIK	E AUTHORITY DES	IGN-BUILD PROJE	ECT			R 15300 R 22800 U 2000 M 30363 C 67917 C 86367	C 67917 C 86367	C 67916 C 86366		

					TOTAL						VORK / ESTIMATED		N INOUSF					
		ID			COST	YEARS COST		STATE 1	RANSPORTATIO	N PROGRAM		╛┕		DEV	'ELOPMENTAL PI	ROGRAM		UNFUNDED
COUNTY	ROUTE/CITY	NUMBE	R LOCATION / DESCRIPTION	LENGTH		(THOU) FUNDS FY 2015	FY 2016	FY 2017	FY 2018	FY 2019	FY 2020		FY 2021	FY 2022	FY 2023	FY 2024	FY 2025	FUTURE YEARS
RURA JOHNSTON WAKE	AL PROJECTS NEW ROUTE (FUTURE NC 540)	R-2829*	EASTERN WAKE FREEWAY / TRIANGLE EXPRESSWAY SOUTHEAST EXTENSION (RALEIGH OUTER LOOP), I-40 TO US 64 / US 264 BYPASS. FREEWAY ON NEW LOCATION		478907	6635 BOND R											R 18800 R 18800 U 1550 U 1550	M 16273 C 150865 C 264434
		SW				<u> </u>		-				-						• ———
LIDBA	IN PROJECTS					PLANNING / DESIGN IN PROG	RESS - NORTH CA	ROLINA TURNPIK	E AUTHORITY PRO	JECT - COORDI	NATE WITH I-5111							_
WAKE	I-40 / US 70; US 70 BUSINESS; SR 2547 (WHITE OAK ROAD); SR 5220 (JONES SAUSAGE ROAD)	U-5520	GARNER - CONSTRUCT IMPROVEMENTS ON I-40 / US 70 EASTBOUND RAMP TO US 70 BUSINESS WESTBOUND; ADD THROUGH AND TURN LANES ON US 70 BUSINESS WESTBOUND BETWEEN SR 2547 / SR 5220 INTERSECTION AND I-40 / US 70 INTERCHANGE; CONSTRUCT THROUGH LANE ON SR 2547 SOUTHBOUND; CONSTRUCT THROUGH AND TURN LANES ON SR 5220.	l 1.1	5200	5200												
						UNDER CONSTRUCTION BY T	OWN OF GARNER											
WAKE	I-440 / US 1	U-2719 SW	SOUTH OF SR 1313 (WALNUT STREET) TO NORTH OF SR 1728 (WADE AVENUE) IN RALEIGH. WIDEN FROM FOUR TO SIX LANES, IMPROVE STORAGE AT LAKE BOONE TRAIL INTERCHANGE AND INSTALL RAMP METERS.	4.6	110669	1014 NHP NHP NHP NHP NHP SW A SOUTH OF SR 131	3 (WALNUT STREE	ET) TO NORTH OF	R 22208 U 102 M 244 C 21550 C 226 A SR 1728 (WADE A)	C 21550 C 225 /ENUE) IN RALE		С						
						DESIGN-BUILD PROJECT - CO	ORDINATE WITH I	-5703										
WAKE	US 1 (CAPITAL BOULEVARD)	U-5514 SW	SR 2041 (SPRING FOREST ROAD) TO SR 355 (OLD WAKE FOREST ROAD) IN RALEIGH. IMPROVEMENTS TO INCLUDE: SIDEWALKS, LIGHTING, LANDSCAPING, AND TRANSIT AMENITIES.		1076	560 STPDA C 413 L C 103												
						PLANNING / DESIGN IN PROG	RESS BY CITY OF	RALEIGH				_						
WAKE	US 1	U-5307	I-540 TO SOUTH OF NC 98 IN RALEIGH AND WAKE FOREST. UPGRADE ROADWAY TO CONTROLLED ACCESS FACILITY.	6.6	206693	1000 NHP NHP NHP NHP NHP NHP NHP NHP NHP SW A I-540 TO NORTH OF SR 200	6 (DURANT ROAD)	IN RALEIGH TO I	NORTH OF SR 2045	•	•	R	3500 B 8300 C	R 10300 A 193 A R 8300 C	C 20534 A	C 20533 A C 19033 B C 15367 C	C 19033 B	
						SW C NORTH OF SR 204	•	IILLS KUAD) 10 S	OUTH OF NC 98 IN	WAKE FUREST								
WAKE	US 64 BUSINESS (WENDELL BOULEVARD)	U-5323 REG	SR 1003 (ROLESVILLE ROAD-EAGLE ROCK ROAD) IN WENDELL. CONNECTIVITY AND ACCESS IMPROVEMENTS AND SAFETY ENHANCEMENTS.		180	PLANNING / DESIGN IN PROG 180	RESS					_						
						PROGRAMMED FOR PLANNIN	G AND ENVIRONM	ENTAL STUDY O	NLY BY TOWN OF V	VENDELL - IN PI	ROGRESS							
											<u> </u>						<u> </u>	

					TOTAL							KK / ESTIMATED	LOST IN THOUSAN	ID3 / PROJECT E	OKEANS			
		ID			PROJ ' COST				STATE TH	RANSPORTATIO	N PROGRAM			DEVEL	LOPMENTAL PR	OGRAM		UNFUNDED
COUNTY	ROUTE/CITY	NUMBER	R LOCATION / DESCRIPTION	LENGTH		THOU) FUNDS	FY 2015	FY 2016	FY 2017	FY 2018	FY 2019	FY 2020	FY 2021	FY 2022	FY 2023	FY 2024	FY 2025	FUTURE YEARS
	AN PROJECTS					laura I												
WAKE	US 64	U-5301	WEST OF SR 1308 (LAURA DUNCAN ROAD) TO US 1 IN APEX AND CARY. CORRIDOR UPGRADE AND IMPROVEMENTS.	3	90862	1000 NHP NHP NHP							R 4400 A U 500 A M 162 A					
						NHP NHP NHP							R 4800 B U 200 B	C 11100 A	C 11100 A	C 11100 A		
						NHP NHP							R 800 C	C 11300 B	C 11300 B	C 11300 B		
						REG A		UNCAN ROAD). CON IE DRIVE). CONVER					l <u>I I I I I I</u>	C 11800 C	1 1 1	1 1 1		
						SW C	SR 1306 (LAURA D	UNCAN ROAD) TO L	JS 1 INTERCHAN	GE. UPGRADE ROA	ADWAY TO SUPER		IPGRADE TO EXPRES	SSWAY.				
						PLANNING	/ DESIGN IN PROG	RESS										
DURHAM WAKE	US 70 (MIAMI BOULEVARD)	U-5720	LYNN ROAD IN DURHAM TO WEST OF ALEXANDER DRIVE IN RALEIGH. UPGRADE TO CONTROLLED-ACCESS FACILITY AND	1.6	134124	T T								R 27067 A U 3248 A		C 26235 A	C 26235 A	C 26235 A
			CONVERT AT-GRADE INTERSECTION WITH SR 1811 / SR 1959 TO INTERCHANGE.			T T								R 2190 B		C 22914 B	3 23233 71	2323071
						SW B	SR 1959 (SOUTH N	R 1959 (SOUTH MIAN IIAMI BOULEVARD) / IIAMI BOULEVARD) /	/ SR 1811 (SHERF	RON ROAD) INTER	SECTION. CONVE		RSECTION TO INTERC	CHANGE.				
						D	•	E ROAD) IN DURHA	•	,	•	E COUNTY.	\					
WAKE	US 70 / NC 50	U-5744 REG	SR 2026 (HAMMOND ROAD) / SR 2812 (TIMBER DRIVE) IN GARNER. CONVERT AT GRADE INTERSECTION TO INTERCHANGE.	-	17238	NHP NHP						R 2190		C 15048				
WAKE	US 70 (GLENWOOD AVENUE)	U-5518	WEST OF SR 3067 (T.W. ALEXANDER DRIVE TO I-540 IN RALEIGH. UPGRADE ROADWAY TO IMPROVE CAPACITY, SAFETY AND		58425	1000 NHP NHP L					R 4400 B R 5600 B		C 3300 A	C 3300 A	C 3300 A	C 3300 A		
			TRAFFIC OPERATIONS INCLUDING INTERCHANGES AT VARIOUS LOCATIONS.			NHP NHP					R 100 C	M 425 C	C 5100 B	C 5100 B	C 5100 B	C 5100 B		
						NHP	WEST OF SR 3067	(T.W. ALEXANDER I	ORIVE) TO I-540. (CORRIDOR UPGRA	ADE.	WI 425 C	C 3325 C	C 3325 C	C 3325 C	C 3325 C		
						REG B	SR 3067 (T. W. ALI	XANDER DRIVE). CO	ONVERT AT-GRA	DE INTERSECTION	I TO INTERCHANO	E COST PARTICIF	PATION BY CITY OF D GE.	DURHAM				
							DESIGN IN PROG	RESS - COORDINATI	E WITH U-5720		T = 11							
WAKE	US 401	U-5302 REG	SOUTH OF SR 2782 (LEGEND ROAD) TO PURSER DRIVE IN GARNER. CONVERT TO SUPERSTREET.	1.6	2950	NHP NHP					R 850	C 2100						
WAKE	US 401	U-5751 REG	NC 55 IN FUQUAY-VARINA. CONVERT INTERSECTION TO TRUMPET INTERCHANG TO INCLUDE CONVERSION OF NC 55 / NC 4:		7130	NHP NHP						R 1380	C 5750					
			INTERSECTION TO INTERCHANGE.			COORDINA	TE WITH R-2609											
WAKE	US 401	U-5748 REG	SR 2044 (LIGON MILL ROAD) / SR 2224 (MITCHELL MILL ROAD) INTERSECTION IN RALEIGH. CONSTRUCT INTERCHANGE.	0.5	13704	T						R 2190	C 11514					
WAKE	US 401	U-5746	FUTURE NC 540 TO SR 1010 (TEN-TEN ROAD). ADD LANES.	1	19985	NHP NHP						R 10953 U 1314						
		REG				NHP				1 1 1	1 1 1	C 7718		<u> </u>	<u> </u>	<u> </u>		
WAKE	NC F4	11 5747	CD 1/2E (MCCDIMMON DADI/MANA IN	2	10/00	COORDINA	TE WITH R-2721 - [ESIGN-BUILD PROJ	ECT		 	 	D 2/00	 		 	 	
WAKE	NC 54	U-5747 REG	SR 1635 (MCCRIMMON PARKWAY) IN MORRISVILLE. CONVERT AT-GRADE INTERSECTION TO GRADE SEPARATION, INCLUDING GRADE SEPARATION OF NORTICAROLINA RAILROAD.	2 H	18600	T							R 3600		C 5000	C 5000	C 5000	

					TOTAL										ORK / ESTI	WATED	031 111 1111	OUSAND.	371 KOJEO	T DILLARS					
		ID			COST	YEARS COST				STAT	TE TRA	NSPORTA	TION PR	POGRAM			<u> </u>		DE	VELOPMEN	TAL PRO	OGRAM		l	UNFUNDED
COUNTY	ROUTE/CITY	NUMBE	R LOCATION / DESCRIPTION	LENGTH		(THOU) FUNI	S FY 2015	_	FY 2016	FY 201	17	FY 201	8	FY 2019	FY 2	2020	FY 2	2021	FY 2022	FY	2023	FY 2024	FY 2025	FU ⁻	TURE YEARS
<u>URBA</u> WAKE	N PROJECTS NC 54	U-5750 REG	NC 540 TO PERIMETER PARK DRIVE IN MORRISVILLE. ADD LANES.	1.3	11801	T T												964		C	0601				
WAKE	NC 55 BYPASS	U-5749 REG	NC 55 (EAST WILLIAMS STREET) IN HOLLY SPRINGS. INTERSECTION IMPROVEMENTS.		233	T T]	R 45	C 18	8														
WAKE	NC 55 (WILLIAMS STREET)	U-2901	US 1 TO BRYAN DRIVE IN APEX. WIDEN TO A MULTI-LANE CURB AND GUTTER FACILITY.	A 2.8	8106	REG	AC US 1 TO APEX B APEX PEAKW.	AY TO	BRYAN DRIVE.						RUU	757 AC 91 AC 13 B 2 B	C 32								
WAKE	SR 1002 (AVIATION PARKWAY)	U-5811 DIV	NC 54 TO I-40 IN MORRISVILLE. WIDEN TO MULTILANES WITH INTERCHANGE MODIFICATIONS AT I-40.	2.4	28287	PROJE T T T	CTS U-2901AA AND) AB C	COMPLETE							307			C 8474	C 8	3474	C 8474			
WAKE	SR 1009 (LAKE WHEELER ROAD)	U-5504	SR 1009 / SR 1370 (TRYON ROAD) TO SR 474 (CENTENNIAL PARKWAY) IN RALEIGH. CONSTRUCT TURN LANES, SIDEWALK, MULTI-USE PATH, AND PEDESTRIAN SAFET' ENHANCEMENTS.		870	870		_																	
WAKE	SR 1010 (TEN-TEN ROAD)	U-5825	APEX PEAKWAY IN APEX TO KILDAIRE FARI ROAD IN CARY. WIDEN TO MULTILANES.	vi 3.3	31159	T T T T T T T T T T T		AY TO	O RELIANCE AVEI							937 B 352 B			C 11970 E	3		R 2389 A U 287 A	C 6612	A C	C 6612 A
WAKE	SR 1101 (PINEY GROVE-WILBON ROAD); SR 1114 (RALPH STEVENS ROAD)	U-5318	SR 1101 (PINEY GROVE-WILBON ROAD) AND SR 1114 (RALPH STEVENS ROAD) IN HOLLY SPRINGS. REALIGNMENT OF INTERSECTION, SOME NEW LOCATION.		1784	1784		_																	
WAKE	SR 1115 (AVENT FERRY ROAD)	U-5529 DIV	WEST OF SR 1101 (PINEY GROVE - WILBON ROAD) TO VILLAGE WALK DRIVE IN HOLLY SPRINGS. OPERATIONAL IMPROVEMENTS.	0.3	244	RIGHT 144 STPDA L	OF WAY IN PROGR R 80 R 20	RESS E	BY TOWN OF HOL	LLY SPRINGS															
WAKE	SR 1370 (TRYON ROAD)	U-4432 TRN	WEST OF BRIDGE NO. 259 OVER NORFOLK SOUTHERN RAILWAY TO US 70 / US 401 / NC 50 (WILMINGTON STREET) IN RALEIGH. ROADWAY IMPROVEMENTS, INCLUDING REPLACEMENT OF BRIDGE NO. 259 OVER NORFOLK SOUTHERN RAILWAY.		14703	PLANN 12970 L	ING / DESIGN / RIG	_	C 866	UCTION BY TO	OWN OF	HOLLY SP	PRINGS - IN	N PROGRE	SS										
						FUNDII	IG PARTICIPATION	BY C	ITY OF RALEIGH	- UNDER CO	NSTRUC	CTION													

					TOTAL	PRIOR				TYPE OF WO	ORK / ESTIMATED C	COST IN	THOUSA	NDS / PROJECT	T BREAKS			
		ID			PROJ COST			STATE TI	RANSPORTATIO	N PROGRAM				DEV	ELOPMENTAL F	PROGRAM		UNFUNDED
COUNTY	ROUTE/CITY	NUMBER	R LOCATION / DESCRIPTION	LENGTH		(THOU) FUNDS FY 2015	FY 2016	FY 2017	FY 2018	FY 2019	FY 2020		FY 2021	FY 2022	FY 2023	FY 2024	FY 2025	FUTURE YEARS
URBA WAKE	N PROJECTS SR 1521 (LAKE PINE DRIVE)	U-5537 DIV	WIDEN TO 3 LANES - NORTH OF MACGREGOR PINES ROAD TO NORTH OF VERSAILLES DRIVE. INCL. 10 FT MULTIUSE PATH EAST SIDE; 5 FT SIDEWALK WEST SIDE.	0.25	1090	175 STPDA R 56 L R 24 STPDA C 668 L C 167												
WAKE	SR 1605 / SR 1615 (GREEN LEVEL WEST ROAD)	U-5500 DIV	SR 1600 (GREEN LEVEL CHURCH ROAD) TO NC 55 IN CARY. WIDEN FROM TWO TO FOUR LANES.		12323	PLANNING / DESIGN / RIGHT (800	C 4400 B EVEL CHURCH RO	DAD) TO NC 540 IN O 4-LANE DIVIDED	CARY. WIDEN TO	4-LANE DIVIDED						OGRESS		R 1558 A C 5565 A
WAKE	SR 1624 (CARPENTER FIRE STATION ROAD)	U-5502 DIV	NC 55 TO SR 3014 (MORRISVILLE- CARPENTER ROAD) IN CARY. REALIGN ROADWAY AND CONSTRUCT GRADE SEPARATION AT CSX RAILROAD.	0.4	900	PLANNING / DESIGN / RIGHT C	F <u>WAY</u> / CONSTRI	UCTION BY TOWN	OF CARY									
WAKE	SR 1632 (LOUIS STEPHENS DRIVE)	U-5827	POPLAR PIKE LANE IN MORRISVILLE TO SR 2123 (LITTLE DRIVE) IN RESEARCH TRIANGLE PARK. CONSTRUCT ROADWAY ON NEW LOCATION.	0.5	2756	PLANNING / DESIGN IN PROGI T T T	RESS BY TOWN OF	F CARY			R 160 U 19	c	2577					
WAKE	SR 1650 (REEDY CREEK ROAD)	U-5501 DIV	NC 54 (NE MAYNARD ROAD) TO SR 1652 (HARRISON AVENUE) IN CARY. WIDEN TO MULTI-LANES, TO INCLUDE PEDESTRIAN AND SAFETY ENHANCEMENTS.	1.2	6700	200 L L			R 500	C 6000								
WAKE	SR 1930 (STADIUM DRIVE) SR 1933 (WEST NORTH AVENUE)	U-5515 DIV	SR 1930 (STADIUM DRIVE), US 1 TO SR 1954 (NORTH WINGATE STREET) IN WAKE FOREST. COMPLETE STREETS IMPROVEMENTS TO INCLUDE: WIDEN TO THREE-LANE CURB AND GUTTER SECTION, CONSTRUCT SIDEWALK, MULTIUSE PATH, BICYCLE LANES, AND PEDESTRIAN / TRANSIT AMENITIES. SR 1933 (WEST NORTI AVENUE), SR 1954 (NORTH WINGATE STREET) TO US 1A (NORTH MAIN STREET) II WAKE FOREST. RESURFACING AND SIDEWALK IMPROVEMENTS.	4	3534	PLANNING / DESIGN IN PROGI	R 300 C 3000											
WAKE	SR 2000 (FALLS OF NEUSE ROAD)	U-5826 DIV	I-540 TO SR 2006 (DURANT ROAD). ADD LANES.	0.9	10798	PLANNING / DESIGN IN PROGI	RESS BY TOWN OF	F WAKE FOREST			R 2782 U 334	С	7682					
WAKE	SR 2000 (FALLS OF NEUSE ROAD)	U-4901	RAVEN RIDGE ROAD TO NORTH OF NEUSE RIVER IN RALEIGH. WIDEN TO MULTILANES, PART ON NEW LOCATION INCLUDING NEW STRUCTURE OVER THE NEUSE RIVER.		14888	A RAVEN RIDGE ROAB FONVILLE ROAD T	O NORTH OF NEU	ISE RIVER - COMP		ALEIGH - OPEN T	O TRAFFIC							
WAKE	SR 3014 (MORRISVILLE- CARPENTER ROAD)	U-5503	WEST OF SR 1613 (DAVIS DRIVE) TO EAST OF OLD SAVANNAH DRIVE IN MORRISVILLE CONSTRUCT TURN LANE, REALIGN INTERSECTION AND PROVIDE PEDESTRIAN AND SAFETY ENHANCEMENTS.		1072	PLANNING, DESIGN AND CON 1072	PIKUCHON BY CI	IY UF RALEIGH										
						PLANNING, DESIGN, AND RIGI	IT OF WAY BY TO	WN OF MORRISVIL	LE - DIVISION PU	RCHASE ORDER	CONTRACT - UNDER C	CONSTRU	JCTION					

					TOTAL PRIOR					TIPE OF WO	KK/E3TIWATED	COST IN THOUSAN	ID3 / FROJECT	BREARS			_
		ID			PROJ YEARS COST COST			STATE TH	RANSPORTATIO	N PROGRAM			DEVE	LOPMENTAL PR	ROGRAM		UNFUNDED
COUNTY	ROUTE/CITY	NUMBER	LOCATION / DESCRIPTION	LENGTH	(THOU) (THOU) FUNDS	FY 2015	FY 2016	FY 2017	FY 2018	FY 2019	FY 2020	FY 2021	FY 2022	FY 2023	FY 2024	FY 2025	FUTURE YEARS
·	N PROJECTS	11.4770	MOODING ON DADWINAY TO LAG IN	4.7	4774/0 4774/0												
DURHAM WAKE	NEW ROUTE / NC 147 (TRIANGLE EXPRESSWAY /	U-4763	MCCRIMMON PARKWAY TO I-40 IN RESEARCH TRIANGLE PARK AND MORRISVILLE. MULTI-LANE FACILITY ON NEW LOCATION.	4.7	177163 177163												
	TRIANGLE PARKWAY)																
					A B		KWAY TO NC 540 -				CC / ODEN TO TDAE	FIC MODELL CADOLII	NA TUDNIDIKE AUG		-		
						TRIANGLE PARKY	VAY / TRIANGLE EX	PRESSWAY, NC 3	40 TO 1-40 - 3.5 WIL	.E3 - IN PRUGRES	SS/OPEN TO TRAF	FIC - NORTH CAROLI	NA TURNPIKE AU	THURITY PROJECT			_
WAKE	VARIOUS	EL-4998	DEVELOPMENT OF PEDESTRIAN BIKE PATHS IN CARY.		2319 2319												
						, DESIGN, RIGHT O		RUCTION BY TOW	'N OF CARY- IN PR	OGRESS							-
FRANKLIN GRANVILLE	VARIOUS	U-5118	OPERATIONAL IMPROVEMENTS FOR SAFETY AND CONGESTION MITIGATION.		20820 13485 STPDA	R 500	R 100		+			 					┥┝┼╌┼
HARNETT					STPDA	C 4500	C 788										
JOHNSTON					0	C 1125	C 197					1					↓ <u> </u>
WAKE		DIV															
		DIV			PI ANNING	G, DESIGN, RIGHT O	F WAY AND CONST	RUCTION BY OTH	FRS - IN PROGRES	ss							
WAKE	VARIOUS	U-3802	CARY SIGNAL SYSTEM.		14351 14351	5, DESIGN, NIGHT 0	1171171112 0011011	NOONON DI OIII	LIKO IIVI KOOKE	50.							
					LINDED OG	NICTOLICTION BY T	014/N 05 04 DV NO	DOT DARTIOIDAT	ION								
FRANKLIN	VARIOUS	U-4735	CAPITAL AREA METROPOLITAN PLANNING		74634 STPDA	ONSTRUCTION BY T	OWN OF CARY - NC	DOT PARTICIPAT		C 7956	C 11113	C 11113	C 11113	C 11113	C 11113	C 11113	1 — —
GRANVILLE		0 1700	ORGANIZATION (CAMPO) STPDA FUNDS -								1 1 1						<u> </u>
HARNETT			RESERVED FOR FUTURE PROGRAMMING.														
JOHNSTON WAKE																	
Will		DIV															
					OTDD 4	last total	[25] 1000	DE 4000	Incl. soci			· —					1
FRANKLIN GRANVILLE	VARIOUS	U-4850	CAPITAL AREA METROPOLITAN PLANNING ORGANIZATION (CAMPO) PLANNING (PL)		13569 7569 STPDA L	PE 1200 PE 300	PE 1200 PE 300	PE 1200 PE 300	PE 1200 PE 300			1					
HARNETT			SUPPLEMENT.					•									
JOHNSTON																	
WAKE		DIV															
		DIV															
						Y U-9999B - IN PRO	GRESS				I al assal	. —					·
WAKE	MCCRIMMON PARKWAY	U-5828	SR 3015 (AIRPORT BOULEVARD) TO SR 1002 (AVIATION PARKWAY) IN MORRISVILLE.	2 1.4	14672 <u>T</u>						R 2502 U 300	1					
			WIDEN TO MULTILANES, PART ON NEW LOCATION.		T							C 11870					
		DIV	ECCATION.														
					STI FUNDII	NG ELIGIBILITY DET	TERMINATION PEND	DING									
WAKE	MORRISVILLE PARKWAY	U-5315	SR 1600 / SR 1625 (GREEN LEVEL CHURCH		41810 3058 L	R 2050 A											
	EXTENSION		ROAD) TO EAST OF NC 55 IN CARY. MULTI- LANE FACILITY ON NEW LOCATION,		L STPDA		C 3000 A C 3000 A					 					┨┠┼
			INCLUDING INTERCHANGE AT NC 540	_		R 4000 B	C 3000 A										
			(TRIANGLE EXPRESSWAY / WESTERN WAKI FREEWAY).	Ł	BOND R		C 8500 B										
					<u>L</u>		C 10302 B										C 7900 C
					DIV A	WEST OF HIGHCR	OFT DRIVE TO EAS	T OF MILLS PARK	DRIVE IN CARY. O	CONSTRUCT 2-LAN	NE FACILITY ON 4-L	ANE RIGHT OF WAY.		-			
						NC 540 (TRIANGLE SR 1600 / SR 1625			,			DSCAPED MEDIAN					
						6 / DESIGN IN PROG	•										
WAKE	NORTH JUDD PARKWAY	U-5317	NC 55 (NORTH BROAD STREET) TO NC 42	2.3	2150 1500 L	, DESIGN IN TROO											U 650
		DIV	(WEST ACADEMY STREET) IN FUQUAY- VARINA, WAKE COUNTY. MULTI-LANE FACILITY ON NEW LOCATION.														
					PROGRAM	MED FOR PLANNIN	G AND ENVIRONME	ENTAL STUDY ONI	Y BY TOWN OF F	uquay-varina - 1	N PROGRESS						
					I ROOKAW							_					- ——

					TOTAL	PRIOR						TYPE OF WO	RK / ESTIMATED C	COST IN THOUSAN	IDS / PROJECT	BREAKS			
		ID			PROJ	YEARS				STATE TI	RANSPORTATIO	N PROGRAM			DEVE	LOPMENTAL PR	POGRAM		UNFUNDED
COUNTY	ROUTE/CITY	ID Numbei	R LOCATION / DESCRIPTION	LENGTH		COST (THOU) FL	NDS	FY 2015	FY 2016	FY 2017	FY 2018	FY 2019	FY 2020	FY 2021	FY 2022	FY 2023	FY 2024	FY 2025	FUTURE YEAR
	AN PROJECTS																		
WAKE	WALKER STREET	U-5117	WEST CHATHAM STREET TO SR 3081 (WEST DURHAM ROAD) IN CARY. WIDEN AND	0.19	4484	4484													
			EXTEND ROADWAY, CONSTRUCT GRADE SEPARATION AT NC RAILROAD AND																
			CONSTRUCT ROUNDABOUT.																
						RIG	HT OF W	AY IN PROGRES	S BY TOWN OF CAP	RY									
WAKE	WEST STREET	U-5521 DIV	CABARRUS STREET TO MARTIN STREET IN RALEIGH. EXTEND WEST STREET ON NEW	0.2															
		DIV	LOCATION, WITH GRADE SEPARATION AT NORTH CAROLINA RAILROAD / NORFOLK																
			SOUTHERN "H" LINE.																
						PRO	GRAMN	MED FOR PLANNIN	NG AND ENVIRONM	IENTAL STUDY ON	LY BY CITY OF RA	ALEIGH - IN PROGE	RESS						
WAKE FEAS	I-40;	FS-1005 <i>F</i>	A I-40 FROM WEST OF SR 1728 (WADE	17															
<u>-</u>	1-440		AVENUE) NEAR CARY TO I-440 / US 64 INTERCHANGE (EXIT 301) IN RALEIGH AND I-																
			440 FROM I-495 / US 64 / US 264																
			INTERCHANGE TO I-40 (EXIT 16) IN RALEIGH. UPGRADE CORRIDOR, INCLUDING																
			ADDITIONAL GENERAL PURPOSE AND/OR MANAGED LANES, PAVEMENT																
			REHABILITATION, INTERCHANGE MODIFICATIONS, AND OPERATIONAL																
			IMPROVEMENTS.																
						FE <i>F</i>	SIBILITY	Y STUDY IN PROG	RESS										
DURHAM ORANGE	I-40	FS-1205 <i>F</i>	A NC 86 IN ORANGE COUNTY TO SR 1728 (WADE AVENUE) IN WAKE COUNTY.	23															
WAKE			CONSTRUCT MÁNAGED LANES.																
						FF.	SIBII ITY	Y STUDY IN PROG	RESS										
DURHAM	1-540	FS-1305 <i>F</i>	NC 54 TO US 64-264. CONSTRUCT MANAGED	27			0.0.0							· · ·					_
WAKE	NC 540		LANES.																
						FF/	SIRII ITV	Y STUDY IN PROG	RESS										
EDGECOMBE	US 64	FS-1504 <i>F</i>	A SR 1003 (ROLESVILLE ROAD) IN WAKE	86.5		ı Lr	JIDILITI	1 STODT INT ROO	KL33										_
FRANKLIN			COUNTY TO US 17 IN WILLIAMSTON. UPGRADE TO INTERSTATE STANDARDS.																
MARTIN NASH																			
WAKE																			
						SCI	EDULE	D FOR FEASIBILIT	Y STUDY										
WAKE	US 401	FS-1205E	3 SR 2044 (LIGON MILL ROAD) / SR 2224 (MITCHELL MILL ROAD) INTERSECTION IN	0.5															
			RALEIGH. CONSTRUCT INTERCHANGE.																
	NO 50 (0D55DM00D	50.40055				FE <i>F</i>	SIBILITY	Y STUDY IN PROG	RESS										
WAKE	NC 50 (CREEDMOOR ROAD)	FS-1205L	O I-540 TO NORTH OF NC 98. WIDEN TO MULTILANE DIVIDED ROADWAY.	5.1															
	,																		
						FE <i>F</i>	SIBILITY	Y STUDY IN PROG	RESS										
WAKE	NC 54	FS-1005E	3 NC 540 IN MORRISVILLE TO NORTHWEST MAYNARD ROAD IN CARY. WIDEN TO MULTI	6.3 T-															
			LANES.																
WAKE	CSX S LINE	EC 1EVE /	A ROGERS ROAD (633905Y) IN WAKE FOREST.			FE <i>F</i>	SIBILITY	Y STUDY IN PROG	RESS										
WANE	OJA J LIIVE	L9-1009	CONVERT AT-GRADE CROSSING TO GRADE	•															
			SEPARATION.			20.		D COD CC 40'D'' '*	V CTUDY										
WAKE	NORFOLK SOUTHERN	FS-1505F	3 SR 1652 (HARRISON AVENUE) (CROSSING			SCI	EDULEI	D FOR FEASIBILIT	ז אַטטון										
· ·	H LINE	. 5 10001	734755X) IN CARY. CONVERT AT-GRADE CROSSING TO GRADE SEPARATION.																
			GROSSING TO GRADE SEPARATION.																
						SCI	EDULE	D FOR FEASIBILIT	Y STUDY										
DIV - Divisio	n Category FX - F	xempt Cate	gory	· · · · · · · · · · · · · · · · · · ·						20						COST AND S	CHEDULES AR	F PRFI IMINAR	Y AND SUBJECT TO

DIV - Division Category EX - Exempt Category
HF - State Dollars (Non STI) REG - Regional Category
SW - Statewide Category TRN - Transition Project

TYPE OF WORK / ESTIMATED COST IN THOUSANDS / PROJECT BREAKS

					TOTAL					TYPE OF W	ORK / ESTIMATED	COST IN THOUSA	NDS / PROJECT	BREAKS			
		ID			PROJ COST			STATE T	RANSPORTATIO	N PROGRAM			DEVE	LOPMENTAL PR	OGRAM		UNFUNDED
COUNTY	ROUTE/CITY	NUMBEI	R LOCATION / DESCRIPTION	LENGTH		(THOU) FUNDS FY 2015	FY 2016	FY 2017	FY 2018	FY 2019	FY 2020	FY 2021	FY 2022	FY 2023	FY 2024	FY 2025	FUTURE YEARS
FEDE! WAKE	RAL BRIDGE PROJECTS US 70 WESTBOUND / NC 50 NORTHBOUND	B-5317	REPLACE BRIDGE NO. 213 OVER US 401 (CAPITAL BOULEVARD) IN RALEIGH AND REVISE INTERCHANGE.		31035	NHPB R 300 A NHPB U 1541 A NHPB L L L L REG A REPLACE BRID B REVISE INTERC	C 11900 A C 11900 A GE NO. 213 OVER US HANGE AT WADE AV	S 401 (CAPITAL BO	ULEVARD).								R 4500 B U 3094 B C 9700 B
						COORDINATE WITH B-5121	- PLANNING / DESIG	N IN PROGRESS									
WAKE	US 70 / US 401 / NC 50 (CAPITAL BOULEVARD)	B-5121	REPLACE BRIDGE NO. 227 OVER PEACE STREET IN RALEIGH AND REVISE INTERCHANGE.		37400	NHPB R 9900 A NHPB U 4300 A NHPB STPDA R 1122 B L R 6678 B	C 11900 A C 3500 B										
		REG				REG A REPLACE BRID REG B REVISE CAPTIA	GE NO. 227 OVER PE	ACE STREET IN R				J 1 1 1 1 1 1 1 1 1 1 1 1 1 1 1 1 1 1 1					
						COORDINATE WITH B-5317	- PLANNING / DESIG	N IN PROGRESS -	PARTICIPATION B	CITY OF RALE	IGH						
WAKE	US 401 (CAPITAL BOULEVARD)	B-5684 SW	REPLACE BRIDGE NO. 146 OVER CRABTREE CREEK IN RALEIGH.		9037	NHPB NHPB									R 430	C 4304	C 4303
WAKE	NC 50	B-4654 HF	REPLACE BRIDGE NO. 69 OVER US 70 IN GARNER.		8220	300 HFB HFB				R 720	C 7200						
						PLANNING / DESIGN IN PRO											
WAKE	NC 97	B-4830 HF	REPLACE BRIDGE NO. 20 OVER MOCCASIN CREEK.		2005	300 HFB HFB	R 155	C 1550				 					
WAKE	SR 1001 (PEARCES ROAD)	B-5140 HF	REPLACE BRIDGE NO. 195 OVER MOCASSIN CREEK.	l	1059	PLANNING / DESIGN IN PRO 100 HFB HFB HFB	R 70 U 89	C 800									
WAKE	SR 1006 (OLD STAGE ROAD)	B-4655 HF	REPLACE BRIDGE NO. 277 OVER BLACK CREEK.		1110	PLANNING / DESIGN IN PRO 108 HFB HFB HFB	R 90 M 12	C 900									
WAKE	SR 1152 (HOLLY SPRINGS - NEW HILL ROAD)	B-4831	REPLACE BRIDGE NO. 371 OVER WHITE OAK CREEK.	K	1098	PLANNING / DESIGN IN PRO 100 HFB HFB HFB	JUNESS	R 90 M 8	C 900								
		HF															
WAKE	SR 1153 (OLD HOLLY SPRINGS - APEX ROAD)	B-5321	REPLACE BRIDGE NO. 374 OVER LITTLE BRANCH.		777	PLANNING / DESIGN IN PRO STPOFF STPOFF STPOFF	R 60 M 17	C 600									
		DIV															
WAKE	SR 1162 (APEX BARBECUE ROAD)	B-5161 DIV	REPLACE BRIDGE NO. 362 OVER BEAVER CREEK IN APEX.		1000	PLANNING / DESIGN IN PRO 225 HFB HFB HFB	R 70 M 5	C 700									

PLANNING / DESIGN IN PROGRESS

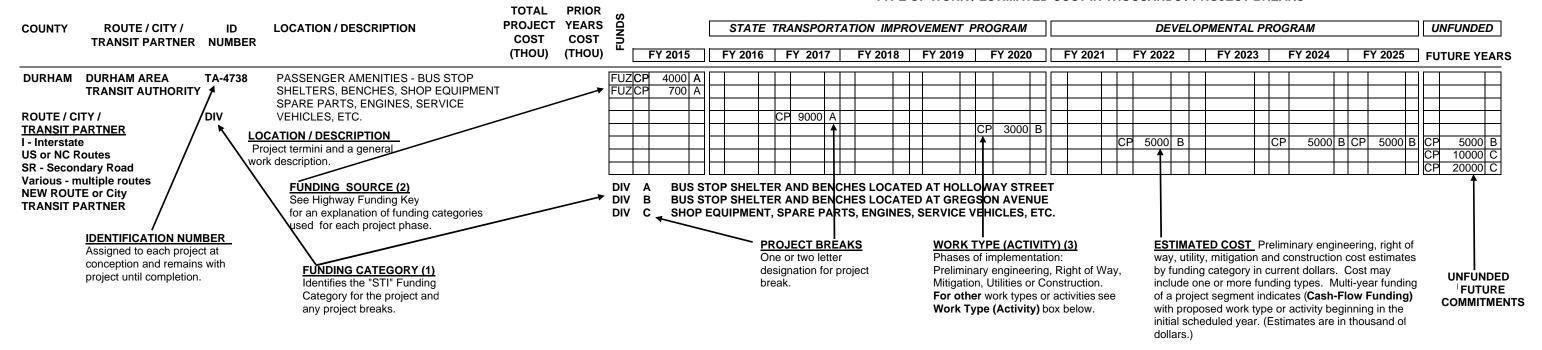
					TOTAL						TYPE OF WO	RK / ESTIMATED	COST IN THOUSA	NDS / PROJECT I	BREAKS			
		ID			PROJ COST	YEARS			STATE T	RANSPORTATIO	N PROGRAM			DEVE	LOPMENTAL PR	POGRAM		UNFUNDED
COUNTY	ROUTE/CITY	NUMBER	R LOCATION / DESCRIPTION	LENGTH		(THOU) FUNDS	FY 2015	FY 2016	FY 2017	FY 2018	FY 2019	FY 2020	FY 2021	FY 2022	FY 2023	FY 2024	FY 2025	FUTURE YEARS
WAKE	SR 1163	B-4991	REPLACE BRIDGE NO. 359 OVER BEAVER CREEK IN APEX.		5854	5854												
	(KELLY ROAD)	DIV	CREEK IIV AFEA.															
								ONTRACT (BPOC	C) - UNDER CONSTE	UCTION								
WAKE	SR 1321 (AVENT FERRY ROAD)	B-5130	REPLACE BRIDGE NO. 318 OVER LAKE JOHNSON IN RALEIGH.		850	175 STPON STPON	R 75	C 600										
	(AVENTTERRY ROAD)	DIV																<u> </u>
WAKE	SR 1371 (LAKE	B-5683	REPLACE BRIDGE NO. 302 OVER YATES		1375	PLANNING HFB	/ DESIGN IN PROGI	RESS			 		1 	R 125	 			1
WIKE	WHEELER ROAD)	HF	POND SPILLWAY.		1070	HFB									C 1250			
WAKE	SR 1393 (BASS LAKE	B-4659	REPLACE BRIDGE NO. 373 OVER BASSAL CREEK IN HOLLY SPRINGS.		3060	960 STPON	C 2100											
	ROAD)	DIV																
						RIGHT OF V	VAY IN PROGRESS											
WAKE	SR 1630 (GREEN LEVEL	B-5673	REPLACE BRIDGE NO. 61 OVER KIT CREEK IN CARY.		1440	HFB HFB						R 130	C 1310		\Box			
	CHURCH ROAD)	HF				, iii b							<u> </u>	1 1 1				J
WAKE	SR 1633 (GOOD HOPE	B-5680	REPLACE BRIDGE NO. 449 OVER CSX		1265	HFB			 		 	R 115	1 —					
	CHURCH ROAD)	HF	RAILROAD IN CARY.			HFB								C 1150				
WAKE	SR 1670 (BLUE RIDGE	B-5676	REPLACE BRIDGE NO. 494 OVER CRABTRE CREEK IN RALEIGH.	E	8140	HFB HFB									R 740	C 7400		
	ROAD)	HF	CREEN IN NALEIGH.			ПГВ						1 1 1				C 7400		J
WAKE	SR 1942	B-5113	REPLACE BRIDGE NO. 157 OVER SMITHS CREEK.		1007	307 STPOFF	C 700											
	(OAK GROVE CHURCH ROAD)		GREEK.															
		DIV																
						RIGHT OF V	VAY IN PROGRESS											
WAKE	SR 2044 (LIGON MILL ROAD)	B-5318	REPLACE BRIDGE NO. 126 OVER SMITHS CREEK IN WAKE FOREST.		2092	100 STPOFF STPOFF		R 180 M 12										
	(2.001121.01.2)	DIV				STPOFF			C 1800									
						DI ANNING	/ DESIGN IN PROGI	DECC										
WAKE	SR 2308	B-4662	REPLACE BRIDGE NO. 196 OVER MOCCASII	V	775	115 STPOFF	7 DESIGN IN TROOF	LESS	R 60	0 (00								
	(FOWLER ROAD)	DIV	CREEK.			STPOFF				C 600								<u> </u>
						PLANNING	/ DESIGN IN PROGI	RESS										
WAKE	SR 2555 (RAYNOR ROAD)	B-5326	REPLACE BRIDGE NO. 247 OVER WHITE OA CREEK IN GARNER.	K	687	100 STPOFF STPOFF			R 50 M 12				HH					
	(NATNON NOAD)	DIV				STPOFF				C 525								
		214				DI VVIVIIVIO	/ DESIGN IN PROGI	DECC										
WAKE	SR 2703	B-5237	REPLACE BRIDGE NO. 248 OVER MAHLER'S	;	927	200 STPOFF	R 65	1.53										
	(NEW BETHEL CHURCH ROAD)		CREEK IN GARNER.			STPOFF HFB	M 12	C 650										1 🗕
		DIV																
						PLANNING	/ DESIGN IN PROGI	RESS										

					PROJ	YEARS		STATE	TRANSPORTA	ATION PROGR	AM			L	PEVELOPMENTA	L PROGE	RAM			UNFUNDED
COUNTY	ROUTE/CITY	ID Number	R LOCATION / DESCRIPTION		COST (THOU) (COST THOU) FUNDS FY 2015	FY 2016	FY 2017	FY 201	8 FY 2	019	FY 2020	FY 202	1 FY 202	2 FY 20	23	FY 2024	FY	2025	FUTURE YEARS
	FEDERAL BRIDGE PROJECTS																			
WAKE	SR 2713 (VANDORA SPRINGS ROAD)	B-5681 HF	REPLACE BRIDGE NO. 258 OVER US 70 IN GARNER.		3850	HFB HFB							R 350	C 3500						
WAKE	SR 2761 (WIMBERLY ROAD)	B-4833	REPLACE BRIDGE NO. 376 OVER LITTLE BLACK CREEK.		977	100 STPOFF STPOFF STPOFF			R 8	2	785									
		DIV								<u> </u>									, ,	
						PLANNING / DESIGN IN PROGRI	ESS													
DURHAM FRANKLIN GRANVILL PERSON VANCE WAKE WARREN		BD-5105	DIVISION 5 PURCHASE ORDER CONTRACT BRIDGE REPLACEMENT PROJECTS AT SELECTED LOCATIONS.		17934	STPOFF R 200			 											
		DIV																		
						IN PROGRESS - BRIDGE PURCH	IASE ORDER CO	ONTRACT (BPOC)												
WAKE	PULLEN ROAD	B-5675	REPLACE BRIDGE NO. 533 OVER SR 1012 (WESTERN BOULEVARD) IN RALEIGH.		2209	HFB HFB							R 200	C 2009						
	MUNICIPAL PRIDOF PRO IFOTO	HF																		
WAKE	MUNICIPAL BRIDGE PROJECTS LAKE DAM ROAD	B-5556	REPLACE BRIDGE 910490 OVER WALNUT CREEK IN RALEIGH.		825	STPOFF L	R 60 R 15	C 600 C 150												
		DIV											<u> </u>							
						PLANNING / DESIGN / RIGHT OF	WAY / CONSTR	RUCTION BY CITY	OF RALEIGH -	MUNICIPAL BRII	OGE PROJEC	Г								
DURHAM FRANKLIN GRANVILL PERSON VANCE WAKE WARREN		EE-4905	ECOSYSTEM ENHANCEMENT PROGRAM FOR DIVISION 5 PROJECT MITIGATION.		15563	15563														
						IN PROGRESS														
WAKE	HAZARD ELIMINATION PROJECTS SR 1152 (HOLLY SPRINGS ROAD)	W-5323 DIV	SR 1385 (LILLY ATKINS ROAD) TO SR 1383 (CAMPBELL ROAD). WIDEN TO 3-LANE SECTION.	0.3	690	190 HSIP	C 500													
						RIGHT OF WAY IN PROGRESS														
WAKE	SR 1301 (SUNSET LAKE ROAD)	W-5137	SR 4701 (CYPRESS FORD ROAD) TO QUARRY ROCK DRIVE IN HOLLY SPRINGS. CUT VERTICAL CREST, IMPROVE SUPER-ELEVATION, INSTALL A LEFT TURN LANE AND IMPROVECROSS-SLOPE SOUTH OF CURVE.		730	730														
						UNDER CONSTRUCTION												1 1		
WAKE	SR 1656 (TRINITY ROAD)	W-5522 DIV	SR 1658 (YOUTH CENTER DRIVE) INTERSECTION IN RALEIGH. CONSTRUCT PEDESTRIAN TUNNEL UNDER SR 1656 (TRINITY ROAD).		3500	300 HSIP		C 3200		1 1 1				<u> </u>	1 1 1	1 1				
						PLANNING / DESIGN IN PROGRI	ESS													

					TOTAL							TYPE	OF WORK	(/ESTIMAT	ED CO:	ST IN THOU	SANDS / PR	OJEĆI BRE	EAKS			
		ID			PROJ COST		i			STATE T	RANSPORTAT	ION PROGR	PAM					DEVELO	PMENTAL PR	POGRAM		UNFUNDED
COUNTY	ROUTE/CITY	NUMBE	R LOCATION / DESCRIPTION	LENGTH	(THOU)		FUNDS FY	2015	FY 2016	FY 2017	FY 2018	FY 2	2019	FY 2020		FY 202	1 FY	2022	FY 2023	FY 2024	FY 2025	FUTURE YEARS
	RD ELIMINATION PROJECTS																					
DURHAM FRANKLIN GRANVILLE PERSON VANCE WAKE	VARIOUS	W-5205	DIVISION 5 RUMBLE STRIPS, GUARDRAIL, SAFETY AND LIGHTING IMPROVEMENTS AT SELECTED LOCATIONS.		3625	3625																
WARREN																						
							DIVICION DUDCUA	ACE ODDED	CONTRACT (DDGC)	IN DDOCDECC												
CONG	ESTION MITIGATION PROJECT	CTS					DIVISION PURCHA	ASE ORDER (CONTRACT (DPOC)	- IN PROGRESS												
WAKE	US 64 BUSINESS	C-5167	CONSTRUCT A DEDICATED RIGHT TURN		750	750																
	(KNIGHTDALE		LANE ALONG EASTBOUND KNIGHTDALE																			
	BOULEVARD)		BOULEVARD ONTO SOUTHBOUND SR 2233 (SMITHFIELD ROAD) IN KNIGHTDALE.																			
		EX																				
							UNDER CONSTRU	ICTION BY TO	OWN OF KNIGHTDA	N F												
WAKE	SR 1005	C-5172	CONSTRUCT A FIVE FOOT SIDEWALK FROM		450		CMAQ R	174 T	I I I I I I I I I I I I I I I I I I I													
	(SIX FORKS ROAD)		COLERIDGE DRIVE TO SR 2000 (WAKE FOREST ROAD) IN RALEIGH.			ļ	L R	43														
			TOREST ROAD) IN RALEIGH.			}	CMAQ C	186 47			+ + - +	++			\dashv		 	++	+ +	+ + - +		- - - -
		EX				L	<u> </u>	- 1			<u> </u>											
							DI ANNINO (DECI	CN / DICUT O	OF WAY / CONSTRU	CTION BY OUT !	E DALEIOU											
WAKE	SR 1615	C-5165	SR 3112 (CARY PARKWAY) IN CARY.		3720		CMAQ R	960	JF WAY / CONSTRU	CHON BY CHY C	FRALEIGH				_							
	(HIGH HOUSE ROAD)	0 0.00	INTERSECTION IMPROVEMENTS.		0.20		L R	240														
						-	CMAQ		C 1728 C 432										+ +			_
		EX				L	L		C 432		1 1 1											
							PLANNING / DESIG	GN / RIGHT O	OF WAY / CONSTRU	CTION BY TOWN	OF CARY - IN P	ROGRESS										
WAKE	VARIOUS	C-4923	CITYWIDE UPGRADE OF SIGNAL SYSTEM IN		21000		T E III III O / D E O II			011011211101111	0. 0	10011200										
		EX	RALEIGH.																			
1							IN PROGRESS BY	CITY OF RAI	LEIGH													
CHATHAM	VARIOUS	C-5565	TRIANGLE J COUNCIL OF GOVERNMENTS TRANSPORTATION DEMAND MANAGEMENT		4422	-	CMAQ I	482 A 430 A	I 572 A	I 620 A	I 640 /											
DURHAM FRANKLIN			PROGRAM - PHASE II.			L	L II	430 A	1 490 A	1 5/9 A	1 003	4	l I						1 1			
GRANVILLE																						
JOHNSTON																						
ORANGE																						
WAKE		EX					EV A DEVEL	LOD EL EVIDI	E WORK COLLEGE	EC IN CAMPO AT	λ Γ Λ											
									LE WORK SCHEDUI LE WORK SCHEDUI													
FRANKLIN	VARIOUS	C-5604	PROJECTS TO IMPROVE CONGESTION AND		11695	Г	CMAQ		C 5857	C 5838	<u> </u>	1 1		1 1	—			1 1	<u> </u>	 		
GRANVILLE	MINOUS	0-3004	AIR QUALITY IN THE CAPITAL AREA MPO.		11073	L	5.711 TQ		0 0007	0 3030			<u> </u>									
JOHNSTON																						
WAKE		EV																				
		EX																			<u> </u>	
WAKE	VARIOUS	C-5170	BICYCLE LANE STRIPING AND RESTRIPE VARIOUS LANES WITHIN CITY OF RALEIGH.		1118	ļ	CMAQ C	894 224	H		+	++	-		_	\vdash	$\vdash\vdash\vdash$	++	+	++-+		\dashv
		EX	THE STATES WITHIN OFF OF MALLIGH.			L	-	227		<u> </u>	<u> </u>						<u> </u>					
							PLANNING / DESIG	GN / RIGHT O	OF WAY / CONSTRU	CTION BY CITY C	F RALEIGH											
-								_														

Company Comp							PRIOR					TYPE OF WC	ORK / ESTIMATEL	D COST IN	THOUSAND	S / PROJECT B	SKEAKS			
Control Cont			ID							STATE TH	PANSPORTATIO	N PROGRAM				DEVEL	OPMENTAL PR	POGRAM		UNFUNDED
Section Sect				LOCATION / DESCRIPTION	LENGTH	(THOU)	(THOU) FUNDS	FY 2015	FY 2016	FY 2017	FY 2018	FY 2019	FY 2020		FY 2021	FY 2022	FY 2023	FY 2024	FY 2025	FUTURE YEARS
Control Coffs Coffs (Coffs Coffs C		BUCK JONES ROAD SR 1321 (AVENT FERRY ROAD) SR 2542 (ROCK QUARRY	C-5504	IN RALEIGH. CONSTRUCT PEDESTRIAN IMPROVEMENTS AT BUCK JONES ROAD, SR 1321 (AVENT FERRY ROAD), AND SR 2542		2055								3 🖽						
Commonweight Comm									OF WAY / CONSTRUC	CTION BY CITY O	F RALEIGH - IN PR	OGRESS								. ———
CONSTRUCT CONTROL CO	WAKE	CRABTREE CREEK GREENW!		EXISTING GREENWAY IN CARY WITH		4247								 						
CAPTIAL ARCA CONTROLANCY STEELA, CANY CAPTIAL CAPT CAPTIAL C	MAKE	CDARTREE CREEK CREENING	0.51/2	CONCEDUCE A COMMESSION DETWEEN	2.2	4005			OF WAY / CONSTRUC	CTION BY TOWN	OF CARY - IN PRO	GRESS	T T T		1 1	1	 	 	 	
## PARK AND ROPE C1 C1 C2 C3 C3 C3 C3 C4 C4 C4 C4	WAKE	CRABIREE CREEK GREENWA		CAPITAL AREA GREENWAY SYSTEM, CARY GREENWAY SYSTEM AND THE MORRISVILLE GREENWAY SYSTEM AND THE RESEARCH		4005	L I	PE 117 C 2492												
Control Cont							PLANNING /	DESIGN / RIGHT	OF WAY / CONSTRUC	CTION BY TOWN	OF CARY - IN PRO	GRESS		_						
SAIN HOREENMAY C-1644 CONSCIPENCE OF CONSCIPE	WAKE			CONSTRUCT A ONE ACRE 170 SPACE LOT NEAR NC STATE UNIVERSITY CENTENNIAL		346								 						
SAMFORD CREEK GREENWAY MAKE FOREST HALONG ACTIVITY CENTRES IN WAKE FOREST S BY TOWN OF WAKE							PLANNING /	/ DESIGN / RIGHT (OF WAY / CONSTRUC	CTION BY NORTH	CAROLINA STAT	UNIVERSITY								
RICHIT OF MAY IN PROGRESS BY TOWN OF WAKE FOREST COUNCIL OF CO	WAKE			CONNECT MAJOR ACTIVITY CENTERS IN		3334								$\exists \boxminus$						
DURNAM TRIANGLE C-924 TRIANGLE COUNCIL OF GOVERNMENTS 2677 2967							RIGHT OF W	VAY IN PROGRESS	S BY TOWN OF WAKE	F FOREST										
NTERSTATE PROJECTS 14904 SOUTH OF NC 39 (MILE POST 213.5) TO NORTH OF US 1 (MILE POST 213.5) IN VARCE US 185 (MILE POST 213.5) IN VARCE US 185 (MILE POST 213.5) IN VARCE US 186 (MILE POST 213.5) IN VARCE US 187 (MILE MILE MILE MILE POST 213.5) IN VARCE US 187 (MILE MILE MILE MILE MILE MILE MILE MILE	ORANGE	COUNCIL OF	C-4924	(COG). DEVELOP A FLEXIBLE WORK SCHEDULE FOR EMPLOYEES AND		3697			<u>, , , , , , , , , , , , , , , , , , , </u>	- 1 0 1 2 0 1										
NAME 185			EX	ATTAINMENT AREA FOR THREE YEARS.								•	•		SS					
NAME 185							IN PROGRE	SS BY TRIANGLE	J COUNCIL OF GOVE	ERNMENTS			, ,							
WARREN	INTER	STATE PROJECTS																		
VANCE 1.85		1-85		NORTH OF US 1 (MILE POST 233.5).	20	19469	15933 NHP (CG 884	CG 884	CG 884	CG 884									
VARREN TO VIRGINIA STATE LINE. PAVEMENT REHABILITATION AND SIGN UPGRADES. S(M) C 24167 BA C 241							PROJECT C	OMPLETE - GARV	EE BOND FUNDING	\$8.7 MILLION; PA	YBACK FY 2007 - F	Y 2018								
TRN A REFURBISH SIGNS AND SIGNPOSTS - COMPLETE TRN BA SOUTH OF US 158 IN VANCE COUNTY TO NORTH OF SR 1237 (MANSON DREWRY ROAD) IN WARREN COUNTY - RIGHT OF WAY IN PROGRESS TRN BB NORTH OF SR 1237 (MANSON DREWRY ROAD) TO VIRGINIA STATE LINE - RIGHT OF WAY IN PROGRESS TRN BC ITS DEPLOYMENT FOR PARTS BA AND BB - UNDER CONSTRUCTION	VANCE WARREN	I-85	I-0914	TO VIRGINIA STATE LINE. PAVEMENT	7 19	161304	S(M) NHP NHP (S(M)	C 4167 BA C 3258 BA CG 2562 BB C 2083 BB	C 4167 BA C 3258 BA CG 2562 BB C 2083 BB	C 4167 BA C 3258 BA CG 2562 BB C 2083 BB	C 4166 BA C 3258 BA CG 2562 BB C 2083 BB	CG 2562 BI		∄∄						
TRN BB NORTH OF SR 1237 (MANSON DREWRY ROAD) TO VIRGINIA STATE LINE - RIGHT OF WAY IN PROGRESS TRN BC ITS DEPLOYMENT FOR PARTS BA AND BB - UNDER CONSTRUCTION			TRN				A	REFURBISH SIGN	S AND SIGNPOSTS -	COMPLETE					- 1		-		•	
GARVEE BOND FUNDING \$50 M FOR SEGMENT BA; PAYBACK FY 2015-2026; GARVEE BOND FUNDING \$25 M FOR SEGMENT BB; PAYBACK FY 2015-2026							TRN BB	NORTH OF SR 123	37 (MANSON DREWR	Y ROAD) TO VIRO	SINIA STATE LINE	•		Y - RIGHT (OF WAY IN PF	ROGRESS				
							GARVEE BO	OND FUNDING \$50	M FOR SEGMENT BA	A; PAYBACK FY 2	015-2026; GARVE	E BOND FUNDING	\$25 M FOR SEGMI	ENT BB; PA	YBACK FY 20	15-2026				

					TOTAL	PRIOR						T'	YPE OF W	ORK / EST	TIMATED C	COST IN THO	USANI	DS / PROJE	CT BR	EAKS				
		ID			PROJ	YEARS				STATE T	RANSPORTAT	TION PR	ROGRAM					D	EVELO	PMENTAL PR	POGRAM			UNFUNDED
COUNTY	ROUTE/CITY	ID NUMBER	LOCATION / DESCRIPTION	LENGTH	COST (THOU)	(THOU) FUNDS	FY 2015	FY	2016	FY 2017	FY 2018		FY 2019	FY	2020	FY 20	021	FY 2022	2	FY 2023	FY 2024	4 I	FY 2025	FUTURE YEARS
FEDE	RAL BRIDGE PROJECTS																							
WARREN	SR 1314 (WAVERLY THOMPSON ROAD)	B-4666	REPLACE BRIDGE NO. 80 OVER HAWTREE CREEK.		1232	1232																		
	,	DIV																						
						LINDER CO	ONSTRUCTION																	
WARREN	SR 1620 (LICKSKILLET ROAD)	B-5687	REPLACE BRIDGE NO. 43 OVER SHOCCO CREEK.		1272	HFB HFB												R 115	,					
	ŕ	HF				HFB														C 1150	<u> </u>			
DURHAM FRANKLIN GRANVILLE	VARIOUS	BD-5105	DIVISION 5 PURCHASE ORDER CONTRACT BRIDGE REPLACEMENT PROJECTS AT SELECTED LOCATIONS.		17934	15934 STPOFF STPOFF	R 200 C 1800																	
PERSON																								
VANCE WAKE																								
WARREN																								
		DIV																						
						IN PROGR	ESS - BRIDGE PUF	CHASE OR	DER CONTE	RACT (BPOC)														
MITIG	ATION PROJECTS																							•
DURHAM	VARIOUS	EE-4905	ECOSYSTEM ENHANCEMENT PROGRAM FOR DIVISION 5 PROJECT MITIGATION.		15563	15563																		
FRANKLIN GRANVILLE			DIVISION OF RESEARCH																					
PERSON																								
VANCE																								
WAKE																								
WARREN																								
						IN PROGR	ECC																	
	RD ELIMINATION PROJECTS					INTROOK	L33																	-
DURHAM	VARIOUS		DIVISION 5 RUMBLE STRIPS, GUARDRAIL,		3625	3625																		
FRANKLIN GRANVILLE		0200	SAFETY AND LIGHTING IMPROVEMENTS AT SELECTED LOCATIONS.		3323	0020																		
PERSON VANCE																								
WAKE WARREN																								
						DIVISION	PURCHASE ORDER	CONTRAC	T (DDOC)	IN DDOCDESS														
						NOISIVIU	TUKUTASE UKDEI	CONTRAC	i (DPUC) -	IIV PROGRESS														



(1) FUNDING CATEGORY

DIV - Division

HF - State Dollars (Non-STI)

REG - Regional

SW - Statewide

(2) FUNDING SOURCES KEY

C - City L - Local CMAQ - Congestion Mitigation

DP - Discretionary or Demonstration FBUS - Capital Program - Bus Earmark (5309)

FED - Federal Rail Funds

FEPD - Elderly and Persons with Disablity (5310)

FF - Federal Ferry

FLAP - Federal Lands Access Program

FMOD - Fixed Guideway Modifications

FMPL - Metropolitan Planning (5303)

FNF - New Freedom Program

FNS - New Starts - Capital (5309)

FNU - Non Urbanized Area Formula Program (5311)

FSPR - State Planning and Research

FUZ - Urbanized Area Formula Program (5307)

HP - Federal-Aid High Priority

JARC - Job Assistance and Reverse Commute (3037)

O - Other

RR - Rail-Highway Safety

RTAP - Rural Transit Assistance Program

S - State

S (M) - State Match

SMAP - Operating Assistance and State Maintenance

SRTS - Safe Routes to School

STAT - State

STHSR - Stimulus High Speed Rail

STPDA - Surface Transportation Program - Direct Attributable

STPE - Surface Transportation Program, Enhancements

STPEB - Surface Transportation Program, Enhancements (Bike)

T - State Highway Trust Funds

T2001 - State Rail Funds

TAP - Transportation Alternatives Program

TIGER DISC - TIGER Discretionary Grants

(3) WORK TYPE (ACTIVITY)

A - Acquisition

AD - Administrative

C - Construction

CP - Capital

I - Impementation

O - Operations

Oc - OPS Funded Capital

PE - Preliminary Engineering

PL - Planning / Design R - Right-of-Way

TYPE OF WORK / ESTIMATED COST IN THOUSANDS / PROJECT BREAKS

					TOTAL PRI							TIPEOFW	URK / ESTIMATED	COST IN	THOUSANI	J3 / PROJECT	DREANS			
		ID			PROJ YEA COST CO					STATE TI	RANSPORTATI	ON PROGRAM				DEVI	ELOPMENTAL PI	ROGRAM		UNFUNDED
COUNTY	ROUTE/CITY	NUMBER	R LOCATION / DESCRIPTION	LENGTH	(THOU) (THO		FY 2015	FY 20°	16	FY 2017	FY 2018	FY 2019	FY 2020	_	FY 2021	FY 2022	FY 2023	FY 2024	FY 2025	FUTURE YEARS
	CLE AND PEDESTRIAN PROJ																			
DURHAM	US 501 BYPASS (NORTH DUKE STREET)	EB-5715 DIV	MURRAY AVENUE TO US 501 BUSINESS (NORTH ROXBORO ROAD) IN DURHAM. CONSTRUCT SIDEWALK ON EAST SIDE TO FILL IN EXISTING GAPS.	1.8	1324	SRTS SRTS						PE 170	C 1154	<u> </u>						
DURHAM	NC 54	EB-5708 DIV	NC 55 TO RESEARCH TRIANGLE PARK WESTERN LIMIT IN DURHAM. CONSTRUCT SECTIONS OF SIDEWALK ON SOUTH SIDE.	0.6	300	SRTS SRTS			PE	50	C 250									
DURHAM	NC 751 / SR 1183 / SR 2220 / NON-SYSTEM (UNIVERSITY DRIVE)	EB-5514 TRN	SR 1116 (GARRETT ROAD) TO SR 1158 (CORNWALLIS ROAD) IN DURHAM. ADD BICYCLE LANES AND PEDESTRIAN IMPROVEMENTS.	3.1	1025	STPEB	C 1025													
						PLANNING	/ DESIGN / RIGHT	OF WAY / COI	NSTRUCTIO	N BY CITY O	F DURHAM									
DURHAM	SR 1158 (CORNWALLIS ROAD)	U-4724 TRN	ROXBORO ROAD TO SR 1183 (UNIVERSITY DRIVE) IN DURHAM. BIKE AND PEDESTRIAN FEATURES.		5432	STPDA L STPDA L	PE 363 PE 91				C 3854 C 1124									
						PLANNING	/ DESIGN / RIGHT	OF WAY / CO	NSTRUCTIO	N BY CITY O	F DURHAM									
CHATHAM DURHAM ORANGE	VARIOUS	U-4726	DURHAM-CHAPEL HILL-CARRBORO (DCHC) MPO. BICYCLE, PEDESTRIAN, AND TRANSPORTATION ALTERNATIVES PROGRAM (TAP) – ELIGIBLE PROJECTS.		12233 60	L	PE 304 PE 76 C 2076 C 519	C 35 C 8 C 27	38	277	C 277	C 277	C 277	C	277	C 277	C 277	C 277	C 277	
		DIV																		
DURHAM	BRYANT BRIDGE TRAIL	EB-5720 DIV	NC 55 TO KELLY BRYANT BRIDGE IN DURHAM.	1.1	1235	PLANNING TAP L TAP L	/ DESIGN / RIGHT	OF WAY / COI	NSTRUCTIO	ON BY OTHER	S - IN PROGRES	S; TAP FUNDING I PE 139 PE 35	C 849	RAMMED E	BALANCE - PP	ROGRAMMING S	UBJECT TO MPO	APPROVAL		
DURHAM	LASALLE STREET	EB-5703	KANGAROO DRIVE TO SPRUNT AVENUE IN DURHAM. CONSTRUCT SIDEWALKS ON BOTH SIDES FROM KANGAROO DRIVE TO US 70 BUSINESS (HILLSBOROUGH ROAD) AND ON ONE SIDE FROM HILLSBOROUGH ROAD TO SPRUNT AVENUE.	0.7 S	611	TAP L TAP L		PE 6	59 17 C	420 105										
DURHAM	RAYNOR STREET	EB-5704	NORTH MIAMI BOULEVARD TO NORTH HARDEE STREET IN DURHAM. CONSTRUCT SIDEWALK ON ONE SIDE OF STREET.	0.4	300	TAP L TAP L		PE 4 PE 1	10 C	200										
PUBL	IC TRANSPORTATION PROJ	ECTS																		
DURHAM	VARIOUS		TRIANGLE TRANSIT. ROUGEMONT PARK- AND-RIDE. PROFESSIONAL SERVICES AND PROPERTY ACQUISITION.		249	STPDA L	A 24 A 24	A 9	92					$\exists \exists$						
DURHAM	VARIOUS	TG-5255	TRIANGLE TRANSIT - ESTABLISH NEIGHBORHOOD TRANSIT CENTERS IN DURHAM.		1320	FED T L FED T L REG B	NEIGHBORHOOI	1 6 6 1 52 1 6	28 B	UTH DURHA	M IN CONNECTIO	N WITH SOUTHPC	DINT PARK-AND-RIDE	FACILITY	, .					

REG E NEIGHBORHOOD TRANSIT CENTER IN SOUTHWEST DURHAM IN CONNECTION WITH PATTERSON PLACE T PARK-AND-RIDE FACILITY.

					TOTAL								./ ESTIMATEL		N THOUSAN	DS / PROJECT	DREAKS			
		ID			PROJ COST				STATE T	RANSPORTATI	ON PROGRA	4 <i>M</i>		╛┖		DEV	ELOPMENTAL PI	POGRAM		UNFUNDED
COUNTY	ROUTE/CITY	NUMBER	LOCATION / DESCRIPTION	LENGTH		(THOU) FUNDS FY 2015	F	Y 2016	FY 2017	FY 2018	FY 20	019	FY 2020		FY 2021	FY 2022	FY 2023	FY 2024	FY 2025	FUTURE YEARS
· · · · · · · · · · · · · · · · · · ·	IC TRANSPORTATION PROJE							1												
DURHAM ORANGE	TRIANGLE TRANSIT AUTHORITY	TA-5154	REPLACEMENT PARATRANSIT VEHICLES		269	L CP 54 STPDA CP 215	H													
		DIV																		
DURHAM	TRIANGLE TRANSIT AUTHORITY	TA-5135 HF	BUS REHABILITATION		277	FBUS CP 222 L CP 55								3 E						
DURHAM	DURHAM AREA TRANSIT AUTHORITY		BUS REFURBISHMENT - 6		98	FBUS	СР	98												
DURHAM	DURHAM AREA TRANSIT AUTHORITY		BATTERY REPLACEMENT - HYBRID BUSES 20	-	800	FBUS L	CP CP	640 160						3 E						
DURHAM	DURHAM AREA TRANSIT AUTHORITY		BUS REPOWER - 3		177	FBUS		CI	P 177											
DURHAM ORANGE WAKE	TRIANGLE TRANSIT AUTHORITY		VANPOOL VANS - REPLACEMENT (8)		224	FBUS CP 178 L CP 46	\Box							3 E						
DURHAM	DURHAM AREA TRANSIT AUTHORITY	TA-5147	BUS REFURBISHMENT - 3		51	FBUS L	\Box	CI	P 41 P 10					3 E						
DURHAM ORANGE	TRIANGLE TRANSIT AUTHORITY		EXPANSION BUS		19546	11710 FUZ CP 1352	СР	1621		CP 1621			CP 1621			CP 1621				
DURHAM	TRIANGLE TRANSIT AUTHORITY		SHOP EQUIPMENT		87	FBUS CP 70 L CP 17	\Box							3 E						
DURHAM	DURHAM AREA TRANSIT AUTHORITY	HF TG-4958 HF	PASSENGER AMENITIES - BUS STOP SHELTERS, BENCHES, SHOP EQUIPMENT, SPARE PARTS, ENGINES, SERVICE VEHICLES, ETC.		379	108 FUZ CP 217 L CP 54 STPDA														
DURHAM	DURHAM AREA TRANSIT AUTHORITY	TG-4738	ROUTINE CAPITAL - BUS STOP SHELTERS, BENCHES, SHOP EQUIPMENT, SPARE PARTS, ENGINES, SERVICE VEHICLES, ETC.		9065	2865 CMAQ CP 260 FBUS FUZ CP 1188	СР	594 CI	P 594	CP 594	CP 5	594	CP 594	СР	594	CP 594	CP 594			
DURHAM ORANGE WAKE	TRIANGLE TRANSIT AUTHORITY	TG-5251 HF	ROUTINE CAPITAL		277	FBUS CP 222 L CP 55								3 E						
DURHAM	DURHAM AREA TRANSIT AUTHORITY	TG-4738A HF	PREVENTIVE MAINTENANCE		51860	14566 FUZ Oc 7294	Oc	3750 O	c 3750	Oc 3750	Oc 37	750	Oc 3750	Ос	3750	Oc 3750	Oc 3750			
DURHAM ORANGE	TRIANGLE TRANSIT AUTHORITY		ROUTINE CAPITAL - BUS STOP SHELTERS, BENCHES, SHOP EQUIPMENT, SPARE PARTS, ENGINES, FAREBOX, SERVICE VEHICLES, ETC INCLUDES ADA, PM AND SERVICE VEHICLES		24490	5373 FUZ CP 3548	CP CP	1849 CI	P 1909	CP 1966	CP 19	969	CP 1969	СР	1969	CP 1969	CP 1969			
DURHAM ORANGE WAKE	TRIANGLE TRANSIT AUTHORITY	TM-5311	SUNDAY ROUTES (400, 700, & 800)		470	see March 2012 handout 2012-5 JARC 0 235 L 0 235	2010 31	"						3 E						

			T	TOTAL PR	RIUB				IY	FE OF WO	KK / ESTIMATED	COSTII	N THOUSANL	S / PROJECT E	BREAKS			
	ID		I	PROJ YE	EARS		STAT	E TRANSPOR	RTATION PRO	OGRAM		1 [DEVE	LOPMENTAL PR	ROGRAM		UNFUNDED
ROUTE/CITY	NUMBER	LOCATION / DESCRIPTION L	ENGTH (T	THOU) (TH	HOU) FUNDS FY 2015	FY 201	6 FY 201	7 FY 2	2018	FY 2019	FY 2020	_	FY 2021	FY 2022	FY 2023	FY 2024	FY 2025	FUTURE YEARS
TRANSPORTATION PROJECT DURHAM AREA TRANSIT AUTHORITY		EXPANDED SERVICE TO BRIER CREEK		462	JARC 0 231 L 0 231							$\exists \exists$						
DURHAM AREA TRANSIT AUTHORITY		CAPITAL - TRAVEL TRAINING		125	JARC CP 100 L CP 25													
CHAPEL HILL TRANSIT		REPLACEMENT PARATRANSIT VEHICLES.		685	STPDA A 260 L A 67	A 28	7											
CITY OF DURHAM		CITY OF DURHAM PLANNING AND PROGRAM ADMINISTRATION OF 5316 JARC PROJECTS		90	JARC AD 90													
CITY OF DURHAM	TN-5134 HF	CITY OF DURHAM PLANNING AND PROGRAM ADMINISTRATION of 5317 NEW FREEDOM PROJECTS		14	FNF AD 14													
CITY OF DURHAM	TQ-7002 HF	ADMINISTRATION OF SECTION 5310 PROGRAM		28	FEPD AD 28													
DURHAM AREA TRANSIT AUTHORITY		REPLACEMENT BUS.		4923	STPDA A 3218 L A 805													
DURHAM AREA TRANSIT AUTHORITY	TN-5102	OPERATING ASSISTANCE - NEW FREEDOM - URBAN		1764	504 FNF O 252	0 12	6 0 126	0	126 0	126	0 126	0	126	0 126	0 126			
DURHAM AREA TRANSIT AUTHORITY	TN-5132	CAPITAL- MEMBERSHIP IN GOTRIANGLE REGIONAL CALL CENTER		131	FNF CP 105 L CP 26													
DURHAM AREA TRANSIT AUTHORITY	TO-5130	OPERATING ASSISTANCE		39184 1 1	1124 SMAP O 5612	O 280	6 O 2806	0 2	2806 O	2806	O 2806	0	2806	O 2806	O 2806			
DURHAM AREA TRANSIT AUTHORITY		PARATRANSIT OPERATING (CAPITAL)		499	FUZ CP 499													
DURHAM AREA TRANSIT AUTHORITY	TO-5202	5307 OPERATING ASSISTANCE		524	FUZ 0 262 L 0 262													
DURHAM AREA TRANSIT AUTHORITY	TO-5130B	OPERATING ASSISTANCE - NEW ROUTE		2374 1	1189 CMAQ O 1185													
DURHAM AREA TRANSIT AUTHORITY	TP-5109	PLANNING ASSISTANCE - 5307		6262 1	1598 FUZ CP 824	CP 48	O CP 480	CP	480 CP	480	CP 480	СР	480	CP 480	CP 480			
DURHAM AREA TRANSIT AUTHORITY	TP-5108	PLANNING ASSISTANCE - 5303		1960	560 FMPL CP 280	CP 14	D CP 140	CP	140 CP	140	CP 140	СР	140	CP 140	CP 140			
DURHAM AREA TRANSIT AUTHORITY	TQ-3000	RESERVATION, SCHEDULING SY AND MOBILITY SERVICES		136	FEPD CP 109 L CP 27							\exists						
DURHAM AREA TRANSIT AUTHORITY	TS-5108	SAFETY & SECURITY - MIN. 1% SET ASIDE		587	145 FUZ CP 86	CP 4.	3 CP 43	B CP	43 CP	43	CP 43	СР	47	CP 47	CP 47			
DURHAM CENTER FOR SENIOR LIFE	TN-5133	CAPITAL-CONTINUATION OF TRAVEL TRAINING		30	FNF CP 24 L CP 6													
DURHAM COUNTY ACCESS		CAPITAL		200	50 FNU CP 150													
	TRANSPORTATION PROJECT DURHAM AREA TRANSIT AUTHORITY DURHAM AREA TRANSIT AUTHORITY CHAPEL HILL TRANSIT CITY OF DURHAM CITY OF DURHAM CITY OF DURHAM DURHAM AREA TRANSIT AUTHORITY DURHAM CENTER FOR SENIOR LIFE	TRANSPORTATION PROJECTS DURHAM AREA TRANSIT AUTHORITY HF DURHAM AREA TRANSIT AUTHORITY HF CHAPEL HILL TRANSIT TA-5019A DIV CITY OF DURHAM TM-5307 HF CITY OF DURHAM TN-5134 HF CITY OF DURHAM TO-7002 HF DURHAM AREA TRANSIT AUTHORITY DIV DURHAM AREA TRANSIT AUTHORITY HF DURHAM CENTER FOR SENIOR LIFE HF DURHAM COUNTY ACCESS TA-6246	ROUTE/CITY NUMBER LOCATION / DESCRIPTION L TRANSPORTATION PROJECTS DURHAM AREA TRANSIT AUTHORITY HF CHAPEL HILL TRANSIT TA-5019A REPLACEMENT PARATRANSIT VEHICLES. DIV CITY OF DURHAM TM-5307 CITY OF DURHAM PLANNING AND PROGRAM ADMINISTRATION OF 5315 JARC PROJECTS CITY OF DURHAM TM-5307 CITY OF DURHAM PLANNING AND PROGRAM ADMINISTRATION OF 5315 JARC PROJECTS CITY OF DURHAM TM-5313 CITY OF DURHAM PLANNING AND PROGRAM ADMINISTRATION OF 5317 NEW FREEDOM PROGRAM ADMINISTRATION OF 5317 NEW FREEDOM PROGRAM ADMINISTRATION OF 5317 NEW FREEDOM PROGRAM ADMINISTRATION OF 5310 PROGRAM ADMINISTRATION OF 5317 NEW FREEDOM PROGRAM ADMINISTRATION OF 5310 PROGRAM ADMINISTRATION OF 5310 PROGRAM ADMINISTRATION OF 5310 NEW FREEDOM PROGRAM ADMINISTRATION OF 5310 PROGRAM ADMINISTRATION OF 5310 NEW FREEDOM PROGRAM ADMINISTRATION OF 5310 PROGRAM ADMINISTRATION OF 5310 NEW FREEDOM PROGRAM ADMINISTRATION OF TRAINGLE REGIONAL CALL CENTER DURHAM AREA TRANSIT TO-5130 OPERATING ASSISTANCE - NEW FREEDOM AUTHORITY HF DURHAM AREA TRANSIT TO-5202 S307 OPERATING ASSISTANCE - NEW ROUTE AUTHORITY HF DURHAM AREA TRANSIT TO-5130B OPERATING ASSISTANCE - NEW ROUTE AUTHORITY HF DURHAM AREA TRANSIT TO-5130B OPERATING ASSISTANCE - S307 AUTHORITY HF DURHAM AREA TRANSIT TO-5130B OPERATING ASSISTANCE - S307 AUTHORITY HF DURHAM AREA TRANSIT TO-5130B OPERATING ASSISTANCE - S307 AUTHORITY HF DURHAM AREA TRANSIT TO-5130B OPERATING ASSISTANCE - S307 AUTHORITY HF DURHAM AREA TRANSIT TO-5130B OPERATING ASSISTANCE - S307 AUTHORITY HF DURHAM AREA TRANSIT TO-5130B OPERATING ASSISTANCE - S307 AUTHORITY HF DURHAM AREA TRANSIT TO-5130B	ROUTE/CITY TRANSPORTATION PROJECTS DURHAM AREA TRANSIT AUTHORITY HF DURHAM AREA TRANSIT TM-5301 AUTHORITY HF CHAPEL HILL TRANSIT TM-5307 AUTHORITY HF CHAPEL HILL TRANSIT TM-5307 AUTHORITY HF CHAPEL HILL TRANSIT TM-5307 AUTHORITY HF CITY OF DURHAM TM-5307 HF PROJECTS CITY OF DURHAM TM-5307 HF DURHAM AREA TRANSIT AUTHORITY DIV DURHAM AREA TRANSIT AUTHORITY HF DURHAM AREA TRANSIT TM-5130 AUTHORITY HF DURHAM AREA TRANSIT AUTHORITY HF DURHAM AREA TRANSIT AUTHORITY HF DURHAM AREA TRANSIT TM-5130 PARATRANSIT OPERATING (CAPITAL) AUTHORITY HF DURHAM AREA TRANSIT AUTHORITY HR DURHAM AREA TRANSIT AUTHORITY HR DURHAM AREA TRANSIT AUTHORITY HR DURHAM AREA TRANSIT	ROUTE/CITY NUMBER LOCATION / DESCRIPTION LENGTH (THOU) (TI TRANSPORTATION PROJECTS DURHAM AREA TRANSIT TM-5310 EXPANDED SERVICE TO BRIER CREEK 462	ROUTECHTY	ROUTECHTY MUMBER LOCATION (DESCRIPTION LENGTH (THOU) (THOU) FUNDS FY 2015 FY 2015 TRANSPORTATION PROJECTS DUBBHAM AREA TRANSIT TASJOD EXPANDED SERVICE TO BRIBER ORBER AUTHORITY HE CHAPEL HILL TRANSIT TASJON CAPITAL TRAVEL TRANSING SINCE TO BRIBER ORBER AUTHORITY HE CHAPEL HILL TRANSIT TASJON CAPITAL TRAVEL TRANSING SINCE TO BRIBER ORBER CITY OF DUBHAM TASJON TASJON CAPITAL TRAVEL TRANSING SINCE TO BURNAM PLANING AND PROGRAM SINCE TO BURNAM AREA TRANSIT TO SOO SINCE TO BURNAM PLANING AND PROGRAM SINCE TO BURNAM AREA TRANSIT TO SOO SINCE TO BURNAM PLANING AND PROGRAM SINCE TO BURNAM AREA TRANSIT TO SOO SINCE PROGRAM SINCE TO BURNAM AREA TRANSIT TO SOO SINCE PROGRAM SINCE TO BURNAM AREA TRANSIT TO SOO SINCE PROGRAM SINCE TO SOO SINCE PROGRAM SINCE TRANSIT TO SOO SINCE PROGRAM SINCE TO SOO SINCE PROGRAM SINCE TRANSIT TO SOO SINCE PROGRAM SINCE TO SOO SINCE PROGRAM SINCE TO SOO SINCE PROGRAM SINCE TRANSIT TO SOO SINCE PROGRAM SINCE TO SOO SINCE PROGRAM SINCE TRANSIT TO SOO SINCE PROGRAM SINCE TO SOO SINCE PROGRAM SINCE TRANSIT TO SOO SINCE PROGRAM SINCE TO SOO SINCE PROGRAM SINCE TO SOO SINCE SI	ROUTECHTY NUMBER LOCATION / DESCRIPTION LENGTH (THOUT) FUNDS FV 2015 FV 2016 FV 2016 FV 2016 TRANSPORTATION PROJECTS	ROUTPLICITY NO DEBTA	ROUTEDITY NUMBER LOCATION / DESCRIPTION LENGTH (THOU) (FINDS FY 2015 FY 2017 FY 2018 TRANSPORTATION ROUTEDING AND A PRINCIPLE SERVICE DESCRIPTION LENGTH (THOU) (FINDS FY 2017 FY 2018 FY 2018 FY 2017 FY 2018 FY 2018 FY 2017 FY 2018	ROUTING PROJECTS TOTAL PROPERTY TO	MODIFICATION MODI	ROBINSTROTT Marked CACADON/OSCORPION LENCTH TOTAL CACADON/OSCORPION LENCTH TOTAL CACADON/OSCORPION LENCTH TOTAL CACADON/OSCORPION LENCTH TOTAL LANGEST LAN	Post Post	Marie Mari	Mail Mail	March Marc	March Marc

March Marc	DIVISION 5					TOTAL	PRI∩R				TYPE OF WO	ORK / ESTIMATED	COST IN	THOUSAN	IDS / PROJECT	BREAKS			
March Marc			ID			PROJ	YEARS		STATE TH	RANSPORTATIO	ON PROGRAM		1 [DEV	ELOPMENTAL PI	ROGRAM		UNFUNDED
March Column Co			NUMBER	LOCATION / DESCRIPTION	LENGTH			FY 2016	FY 2017	FY 2018	FY 2019	FY 2020		FY 2021	FY 2022	FY 2023	FY 2024	FY 2025	FUTURE YEARS
Common			TK-6126	ADMINISTRATION		1058		0 63 0	0 63	0 63	0 63	0 63	0	63	0 63	0 63			
DEPEND COUNTY ACCESS TO JUST DEPEND COUNTY ACCESS TO JUST DEPENDENCE OF THE PROPERTY AND ACCESS TO JUST DEPENDENCE OF THE PROPERTY ACCESS TO JUST DEPENDENCE	DURHAM	DURHAM COUNTY ACCESS	TQ-6158			463	L CP 46												
Fig.	DURHAM	DURHAM COUNTY ACCESS	TQ-3001			125							\exists						
RECORNING TRANSIT TA 48/18 REPLACEMENT BUS			TE-5205	(ALSTON AVENUE) IN DURHAM.	17.1	977986	T L FBUS T L FBUS T L FBUS T L			R 3306 A R 3306 A R 14759 B R 7379 B	R 3306 A R 3306 A R 14758 B R 7379 B	C 12405 A C 12405 A R 14758 B R 7379 B	С	12405 A	C 12405 A	C 12404 A		C 55375 B	C 221503 B C 110750 B C 110750 B
MANUFACE TRANSIT TANSIT			REG																
TRANSCE TRANST TANAGE TRAN				REPLACEMENT BUS		6491	3605 FUZ CP 962			CP 962			СР	962					
DURHAM DEMOKE RAINST DEMOKE TRANST DEMOKE TRANST DEMOKE TRANST DEMOKE TRANST TO PATZAL PLANNING ASSISTANCE 15256 FUZ PL 1322 P	DURHAM		TD-5267	MAINTENANCE FACILITY RENOVATION		94													
DURHAM TRIANGLE TRANSIT PH 4732A PL ANNING ASSISTANCE R42 125 PL 1332 PL 1332 PL 1332 PL 1338 PL 738	ORANGE					1502000	2000 FED					CP 500000	СР	500000	CP 500000				
DURHAM TRIANGLE TRANSIT			HF				added unfunded \$1.5R to mate	h 2010 ostimatos											
DURHAM TRIANGLE TRANSIT ORANGE AUTHORITY HF				PLANNING ASSISTANCE		8429			L 717	PL 738	PL 738	PL 738	PL	738	PL 738	PL 738			
PASSENGER RAIL PROJECTS ALAMANCE VARIOUS CABARRUS DAVIDSON DURHAM GOULFORD MECKLENBURG ORANGE ROWAN WAKE TRN TRN TRN TRN TRN TRN TRN TR				SAFETY & SECURITY - MIN. 1% SET ASIDE		353			P 19	CP 19	CP 19	CP 19	СР	2	CP 2	CP 2			
CABARRUS CLOSE OR ENHANCE PROTECTION AT RAILROAD CROSSINGS BETWEEN RALEIGH AND CHARLOTTE. STHSR R 712 STHSR C 3000 DURHAM GUILFORD MECKLENBURG ORANGE ROWAN WAKE TRN	PASSE	NGER RAIL PROJECTS	ПГ																
WAKE TRN	CABARRUS DAVIDSON DURHAM GUILFORD MECKLENBURG	VARIOUS	P-4405	CLOSE OR ENHANCE PROTECTION AT RAILROAD CROSSINGS BETWEEN RALEIGH		21625	STHSR R 712 STHSR C 3000	C 3000 (C 941										
IN DDOCDESS			TRN																
IN PRODUCESS							IN PROGRESS												

						YEARS			STATE TI	RANSPORTATIO		ORK / ESTIMATED	COST IN THOUS		T BREAKS VELOPMENTAL PR	OGRAM		UNFUNDED
COUNTY	ROUTE/CITY	ID NUMBER	LOCATION / DESCRIPTION	LENGTH		COST (THOU) FUNDS	FY 2015	FY 2016	FY 2017	FY 2018	FY 2019	FY 2020	FY 2021	FY 2022	FY 2023	FY 2024	FY 2025	FUTURE YEARS
	IGER RAIL PROJECTS	HOMBER	Eddyffioli / BEddyff ffor	ELITOTTI	(11100)	(11100) 101100	112010	112010	11 2017	112010	112017	112020	11202	112022	112020	11 2021	112020	- I OTORE TEXTILO
DURHAM WAKE	VARIOUS PIEDMONT CORRIDOR	U-4716	VARIOUS ROUTES AND NORFOLK SOUTHERN RAILROAD-NORTH CAROLINA RAILROAD IN DURHAM AND MORRISVILLE, SOUTH OF I-40 TO NORTH OF MCCRIMMON PARKWAY. CONSTRUCT A GRADE SEPARATION AT SR 1978 (HOPSON ROAD), EXTEND CHURCH STREET TO HOPSON ROAD, CLOSE CHURCH STREET CROSSING 734 748M OF THE NORFOLK SOUTHERN- NORTH CAROLINA RAILROAD, CONSTRUCT SECOND TRACK, AND WIDEN HOPSON ROAE FROM EAST OF SR 1999 (DAVIS DRIVE) TO NC 54.	D	30037	25751 O O O A B C D	UNDER CONSTRU	IERN RAILROAD / N ICTION DN. CONSTRUCT PA	C RAILROAD TO S	SR 1978 (HOPSON JNDER CONSTRU	I ROAD) REALIGN ICTION	AND CLOSE CROSS			CONSTRUCTION JTHERN-NORTH CARG	DLINA RAILROAD		R 1126 D C 3160 D
ALAMANCE CABARRUS DAVIDSON DURHAM GUILFORD MECKLENBURG ORANGE RANDOLPH ROWAN WAKE	PIEDMONT CORRIDOR	P-2918	TRAIN 74 / 75 OPERATIONS BETWEEN CHARLOTTE AND RALEIGH, EQUIPMENT AND CAPITAL YARD MAINTENANCE FACILITY.		120583	113083 CMAQ	O 3750	O 3750										
		EX				A B C D E F G H I	EQUIPMENT REHA PASSENGER TRAI CRISP CHARLOTT PURCHASE 4 USE CAPITAL YARD PI EQUIP 9 STATION:	D LOCOMOTIVES - ABILITATION - 3 LO ABILITATION - 3 PA IN SECURITY SYST TE MAINTENANCE F ID PASSENGER CA HASE 1 IMPROVEMI S AND PLATFORMS	COMPLETE COMOTIVES - IN I SSENGER CARS - EM, CCTV DATA N ACILITY - TRACK RS AND REHABILI ENTS - EXTEND TE S WITH ADA/FRA F	PROGRESS COMPLETE IETWORK AND GI EXTENSION AND TATE 7 PASSENC RACKS 1 AND 2, N PIDS - IN PROGRI	SHOP BUILDING GER CARS - IN PR MAJOR WORK TRA ESS	IN PROGRESS OGRESS CK 3 - IN PROGRES		TO BE USED FOR	ODEDATIONS			
BICYCLE	E AND PEDESTRIAN PROJEC	:TS				ADDITION	IAL PROJECT FUNDI	ING INCLUDES ANT	ICIPATED \$6.6 WIII	LIUN / YR LEGIS	LATIVE APPROPR	IATION FROM STAT	E HIGHWAY FUND,	TO BE USED FOR	UPERATIONS			
FRANKLIN GRANVILLE HARNETT JOHNSTON WAKE	VARIOUS	EL-5100	PEDESTRIAN, BICYCLE, AND TRANSIT PROJECTS IN THE CAPITAL AREA METROPOLITAN PLANNING ORGANIZATION (CAMPO).		13670	13670												
WARL		DIV																
FRANKLIN GRANVILLE HARNETT JOHNSTON WAKE	VARIOUS	U-5530	CAPITAL AREA MPO: BICYCLE, PEDESTRIAN, TRANSIT, AND TRANSPORTATION ALTERNATIVES PROGRAM (TAP) - ELIGIBLE PROJECTS.		33250	PLANNIN 2548 STPDA TAP L STPDA TAP L STPDA TAP L STPDA TAP	G / DESIGN / RIGHT (PE 418 PE 88 PE 126 R 836 R 179 R 254 C 2924 C 626	PE 418 PE 88 PE 126 R 836 R 179 R 254 C 2924 C 626	PE	PE 418 PE 88 PE 126 R 836 R 179 R 254 C 2924 C 626	S							
		DIV				L TAP	C 887	C 887 C 535	C 887 C 535	C 887 C 535	C 535	C 535	C 535	C 535	C 535	C 535	C 535	
PLIRITO	TRANSPORTATION PROJEC	TS				PLANNIN	G / DESIGN / RIGHT (UF WAY / CONSTRU	ICTION BY FOCAL	. GUVERNMENT A	AGENCIES; TAP F	JNDING INCLUDES	UNPROGRAMMED	BALANCE - PROG	RAMMING SUBJECT T	U MPU APPROVA	ıL	_
FRANKLIN GRANVILLE VANCE	KERR TAR REGIONAL COUNCIL	TA-6523	CAPITAL		600	FEPD L S	CP 480 CP 60 CP 60											
WARREN		HF																

					TOTAL							JKK / ESTIMATED		INDS / PROJECT	DKEAKS			
		ID			PROJ COST	YEARS COST			STATE	TRANSPORTATI	ON PROGRAM			DEV	ELOPMENTAL PI	ROGRAM		UNFUNDED
COUNTY	ROUTE/CITY	NUMBEI	R LOCATION / DESCRIPTION	LENGTH			FY 2015	FY 2016	FY 2017	FY 2018	FY 2019	FY 2020	FY 2021	FY 2022	FY 2023	FY 2024	FY 2025	FUTURE YEARS
<u>PUBLIO</u> BEAUFORT	C TRANSPORTATION PROJ GREYHOUND LINES	ECTS TI-6104	INTERCITY BUS FROM RALEIGH TO		28273	6108 FNU C	O 3669	0 2312	0 2312	0 2312	0 2312	0 2312	0 2312	0 2312	0 2312	 		1 —
BERTIE	OKETHOOND LINES	11-0104	NORFOLK, VA VIA ELIZABETH CITY ALONG		20273	0100 1110 0	0 3007	0 2312	0 2512	0 2312	0 2312	0 2312	0 2312	0 2312	0 2312			J []
CHOWAN			US 64, US 301, US 264, AND US 17 WITH STOPS AT RALEIGH, ROCKY MOUNT,															
EDGECOMBE FRANKLIN			WILSON, GREENVILLE, WASHINGTON, WILLIAMSTON, EDENTON, AND ELIZABETH															
MARTIN			CITY															
NASH																		
PASQUOTANK PERQUIMANS																		
PITT																		
WAKE WILSON																		
WILSON		HF																
FRANKLIN	KERR AREA	TO-6103	OPERATING ASSISTANCE		1714	478 FNU C	0 264	0 132	0 120	0 120	0 120	0 120	0 120	0 120	0 120			
GRANVILLE VANCE	TRANSPORTATION																	
WARREN																		
		HF																. ,
FRANKLIN	KERR TAR REGIONAL	TQ-6160	MOBILITY MANAGEMENT		200	FEPD CF												
GRANVILLE VANCE	COUNCIL					S CF												
WARREN																		
		HF																
FRANKLIN	KERR AREA	TA-6129	CAPITAL		9287	921 FNU CF	P 8366											
GRANVILLE VANCE	TRANSPORTATION																	
WARREN																		
		HF																
FRANKLIN	KERR AREA	TK-6139	ADMINISTRATION		7144	2026 FNU C	0 1022	0 512	0 512	0 512	0 512	0 512	0 512	0 512	0 512			
GRANVILLE	TRANSPORTATION					FNU] [
VANCE WARREN																		
		HF																
FRANKLIN	KERR AREA	TM-6129	OPERATING ASSISTANCE		400	JARC C	O 200											
GRANVILLE	TRANSPORTATION					L C	0 200											
VANCE WARREN																		
· · -		HF																
BICYC	LE AND PEDESTRIAN PROJ	JECTS											_					
GRANVILLE	US 15	EB-5513	HILLSBOROUGH STREET TO NC 56 IN CREEDMOOR. CONSTRUCT SIDEWALK /	0.7	700	140 STPEB C	C 560											
		TRN	PATH.															
							DESIGN / RIGHT	OF WAY / CONST	RUCTION BY TOW	N OF CREEDMOOF	R - IN PROGRESS		_					
FRANKLIN GRANVILLE	VARIOUS	EL-5100	PEDESTRIAN, BICYCLE, AND TRANSIT PROJECTS IN THE CAPITAL AREA		13670	13670												
HARNETT			METROPOLITAN PLANNING ORGANIZATION (CAMPO).	I														
JOHNSTON			(CAIVIPU).															
WAKE		DIV																
		DIV																
						PLANNING / D	DESIGN / RIGHT	OF WAY / CONST	RUCTION BY OTHE	RS - IN PROGRES	S							
·																		

COUNTY ROUTE/CITY NUMBER LOCATION / DESCRIPTION BICYCLE AND PEDESTRIAN PROJECTS FRANKLIN VARIOUS U-5530 CAPITAL AREA MPO: BICYCLE, PEDESTRIAN, TRANSIT, AND TRANSPORTATION ALTERNATIVES PROGRAM (TAP) - ELIGIBLE PROJECTS DIV PUBLIC TRANSPORTATION PROJECTS FRANKLIN KERR TAR REGIONAL TA-6523 CAPITAL GRANVILLE COUNCIL VANCE WARREN HF GRANVILLE GRANVILLE COUNTY SENIOR TQ-6159 OPERATING ASSISTANCE - PURCHASE SERVICES	33250 2548 STPDA PE 418 TAP PE 88 L PE 126 STPDA R 836 TAP R 179 L R 254 STPDA C 2924 TAP C 626 L C 887 TAP I TAP I PE 88 TAP C 626 L C 887 TAP C 626 L C 887 TAP I PE 87 TAP	STATE TRANSPORTATION PROGRAM DEVELOPMENTAL PROGRAM FY 2016 FY 2017 FY 2018 FY 2019 FY 2020 FY 2021 FY 2022 FY 2023 FY 2024 FY 2025 FI
COUNTY ROUTE/CITY NUMBER LOCATION / DESCRIPTION BICYCLE AND PEDESTRIAN PROJECTS FRANKLIN VARIOUS U-5530 CAPITAL AREA MPO: BICYCLE, PEDESTRIAN, TRANSIT, AND TRANSPORTATION ALTERNATIVES PROGRAM (TAP) - ELIGIBLE PROJECTS FRANKLIN KERR TAR REGIONAL TA-6523 CAPITAL GRANVILLE COUNCIL VANCE WARREN GRANVILLE GRANVILLE COUNTY SENIOR TQ-6159 OPERATING ASSISTANCE - PURCHASE	TS. STPDA PE 418 TAP PE 88 L PE 126 STPDA R 836 TAP R 179 L R 254 STPDA C 2924 TAP C 626 L C 887 TAP TAP C 626 L C 887 TAP C 626 C C C 626 C C C C C C C C C	PE 418 PE 418 PE 418
FRANKLIN VARIOUS U-5530 CAPITAL AREA MPO: BICYCLE, PEDESTRIAN, TRANSIT, AND TRANSPORTATION ALTERNATIVES PROGRAM (TAP) - ELIGIBLE PROJECTS PUBLIC TRANSPORTATION PROJECTS FRANKLIN KERR TAR REGIONAL TA-6523 CAPITAL GRANVILLE COUNCIL VANCE WARREN HF GRANVILLE GRANVILLE COUNTY SENIOR TQ-6159 OPERATING ASSISTANCE - PURCHASE	TAP PE 88 L PE 126 STPDA R 836 TAP R 179 L R 254 STPDA C 2924 TAP C 626 L C 887 TAP I TAP C 626 L C 887 TAP C 626 L C 887 TAP C 626 C C 626 C C C C	PE 88 PE 88 PE 88 PE 88 PE 88 PE 126
FRANKLIN KERR TAR REGIONAL TA-6523 CAPITAL GRANVILLE COUNCIL VANCE WARREN HF GRANVILLE GRANVILLE COUNTY SENIOR TQ-6159 OPERATING ASSISTANCE - PURCHASE	600 FEPD CP 480 L CP 60 S CP 60	
FRANKLIN KERR TAR REGIONAL TA-6523 CAPITAL GRANVILLE COUNCIL VANCE WARREN HF GRANVILLE GRANVILLE COUNTY SENIOR TQ-6159 OPERATING ASSISTANCE - PURCHASE	L CP 60 S CP 60	
	E OF 288 FEPD CP 230	
HF	L CP 29 S CP 29	
FRANKLIN KERR AREA TO-6103 OPERATING ASSISTANCE GRANVILLE TRANSPORTATION VANCE WARREN	1714 478 FNU 0 264	O 132 O 120
FRANKLIN KERR TAR REGIONAL TQ-6160 MOBILITY MANAGEMENT GRANVILLE COUNCIL VANCE WARREN HF	200 FEPD CP 160 L CP 20 S CP 20	
FRANKLIN KERR AREA TA-6129 CAPITAL GRANVILLE TRANSPORTATION VANCE WARREN HF	9287 921 FNU CP 8366	
FRANKLIN KERR AREA TK-6139 ADMINISTRATION GRANVILLE TRANSPORTATION VANCE WARREN	7144 2026 FNU 0 1022 FNU	0 512 0 512 0 512 0 512 0 512 0 512 0 512 0 512
FRANKLIN KERR AREA TM-6129 OPERATING ASSISTANCE GRANVILLE TRANSPORTATION VANCE WARREN HF	400 JARC 0 200 L 0 200	
PUBLIC TRANSPORTATION PROJECTS		
PERSON PERSON COUNTY TA-6133 CAPITAL HF	377 154 FNU CP 223	
PERSON PERSON COUNTY TK-6153 ADMINISTRATION HF	2218 508 FNU O 382 FNU FNU	O 166 O 166<

DIVISION 5					TOTAL	DDI∩D				TYPE	OF WORK /	ESTIMATED	COST IN	I THOUSAN	DS / PROJE	CT BREA	ıKS			
		ID			PROJ	YEARS		STATE	TRANSPORTA	TION PROGI	RAM		1 [D	EVELOPI	MENTAL PR	OGRAM		UNFUNDED
COUNTY	ROUTE/CITY	ID Number	LOCATION / DESCRIPTION	LENGTH	COST (THOU) ((THOU) FUNDS FY 2015	FY 2016	FY 2017	FY 201	8 FY	2019	FY 2020	- <u>-</u>	FY 2021	FY 2022	2	FY 2023	FY 2024	FY 2025	FUTURE YEAR
PUBLI: FRANKLIN GRANVILLE VANCE	C TRANSPORTATION PROJE KERR TAR REGIONAL COUNCIL	ECTS TA-6523	CAPITAL		600	FEPD CP 480 L CP 60 S CP 60]							
WARREN		HF							•					·						
FRANKLIN GRANVILLE VANCE WARREN	KERR AREA TRANSPORTATION	TO-6103	OPERATING ASSISTANCE		1714	478 FNU O 264	O 132	0 120	0 120	0	120 (0 120	0	120	0 120	0	120			
FRANKLIN GRANVILLE VANCE WARREN	KERR TAR REGIONAL COUNCIL		MOBILITY MANAGEMENT		200	FEPD CP 160 L CP 20 S CP 20														
FRANKLIN GRANVILLE VANCE WARREN	KERR AREA TRANSPORTATION	TA-6129	CAPITAL		9287	921 FNU CP 8366														
FRANKLIN GRANVILLE VANCE WARREN	KERR AREA TRANSPORTATION	TK-6139	ADMINISTRATION		7144	2026 FNU O 1022 FNU	O 512	0 512	0 512	2 0	512	0 512	0	512	O 512	0	512			
FRANKLIN GRANVILLE VANCE WARREN	KERR AREA TRANSPORTATION	TM-6129	OPERATING ASSISTANCE		400	JARC 0 200 L 0 200							3 🗆							
AVIATI	ON PROJECTS	пг					-													
WAKE	RALEIGH DURHAM INTERNATIONAL AIRPORT (RDU)	AV-5700 SW	RECONSTRUCT RUNWAY 5L-23R.		100000	0 T		C 99500 C 500					$\exists \; \boxminus$							
						_														
BICYC WAKE	LE AND PEDESTRIAN PROJE SR 1012 (WESTERN BOULEVARD)	EB-5718	CONSTRUCT BICYCLE / PEDESTRIAN TUNNEL IMMEDIATELY WEST OF SR 1321 (AVENT FERRY ROAD) IN RALEIGH.		5000	TAP TAP					200	C 3200 C 800								
		DIV							1 1	1 1 1		000		I		1 1	<u> </u>	1 1 1	1 1 1	
WAKE	SR 4363 (MARTIN LUTHER KING, JR. BOULEVARD)		SOUTH SAUNDERS STREET TO SR 1007 (POOLE ROAD) IN RALEIGH. CONSTRUCT DEDICATED BICYCLE LANES.	2.8	1000	SRTS SRTS	PE 100	C 900												
	DOULLVAND	DIV																		
WAKE	VARIOUS	TDN	INSTALLATION OF LOCAL WAYFINDING BICYCLE SIGNS AND BICYCLE RACK - COMFORT STATIONS IN RALEIGH.		125	STPEB C 125														

				TO	TAL PRIOR				TYPE OF WO	RK / ESTIMATED CO	OST IN THOUSAN	IDS / PROJECT	BREAKS			
		ID		PI	POJ YEARS OST COST		STATE TI	RANSPORTATIOI	N PROGRAM			DEVE	ELOPMENTAL PA	ROGRAM		UNFUNDED
COUNTY	ROUTE/CITY	NUMBEI	R LOCATION / DESCRIPTION LEN		OU) (THOU) FUNDS FY 2015	FY 2016	FY 2017	FY 2018	FY 2019	FY 2020	FY 2021	FY 2022	FY 2023	FY 2024	FY 2025	FUTURE YEAR:
	CLE AND PEDESTRIAN PRO		DEDECTRIAN DICYCLE AND TRANSIT	11	/70 12/70											
FRANKLIN GRANVILLE	VARIOUS	EL-3100	PEDESTRIAN, BICYCLE, AND TRANSIT PROJECTS IN THE CAPITAL AREA	13	670 13670											
HARNETT			METROPOLITAN PLANNING ORGANIZATION (CAMPO).													
JOHNSTON WAKE																
With		DIV														
FRANKLIN	VARIOUS	U-5530	CAPITAL AREA MPO: BICYCLE,	22	PLANNING / DESIGN / RIGHT 250 2548 STPDA PE 418	OF WAY / CONSTRU	JCTION BY OTHER PE 418	RS - IN PROGRESS. PE 418	 	 -	$\overline{}$	 		 		
GRANVILLE	VARIOUS	0-3330	PEDESTRIAN, TRANSIT, AND	33	TAP PE 88	PE 88	PE 88	PE 88								
HARNETT			TRANSPORTATION ALTERNATIVES PROGRAM (TAP) - ELIGIBLE PROJECTS.		L PE 126 STPDA R 836	PE 126 R 836	PE 126 R 836	PE 126 R 836							++-+	
JOHNSTON WAKE					TAP R 179	R 179	R 179	R 179								
					L R 254 STPDA C 2924	R 254 C 2924	R 254 C 2924	R 254 C 2924							++++	
					TAP C 626 L C 887	C 626 C 887	C 626 C 887	C 626								
					L C 887	C 887 C 535	C 535	C 887 C 535	C 535	C 535	C 535	C 535	C 535	C 535	C 535	
		DIV														
					PLANNING / DESIGN / RIGHT	OF WAY / CONSTRI	ICTION BY LOCAL	COVERNMENT AC	SENCIES: TAP FIII	NDING INCLUDES LINE	PROGRAMMED RA	I ANCE - PROGRA	MMING SUBJECT	ΓΟ ΜΡΟ ΔΡΡΡΟν	ΔΙ	
WAKE	MINGO CREEK	EB-5002	EAST OF NEUSE RIVER BRIDGE TO SR 2233 3.7	1 2	266 2266	OI WAT / CONSTRU	DOTION DT LOCAL	- OOVERNIMENT AC	JENCIES, TAI TO	IDING INCLUDES ON	KOOKAININED DA	LANCE - I ROOKA	IVIIVIINO SODSECT	TO WILO ALT KOVA	<u> </u>	
	GREENWAY		(SMITHFIELD ROAD) IN KNIGHTDALE. CONSTRUCT MULTI-USE PATH.													
					A PHASE I - EAST (_				
					B PHASE II - WEST	OF SR 2516 (HODGI	E RUAD) 10 SR 22	33 (SMITHFIELD RC	JAD) - UNDER CO	NSTRUCTION BY TOW	/N OF KNIGHTDAL	Ė.				_
WAKE	MOUNTAINS-TO-SEA TRAIL	EB-5545	UPPER NEUSE RIVER GREENWAY - 0.7 HORSESHOE BEND SECTION, WRAL	1	830 830											
	INAIL	TRN	SOCCER COMPLEX ON SR 2006 (PERRY CREEK ROAD) TO EXISTING SECTION WEST													
			OF US 401 IN RALEIGH. CONSTRUCT GREENWAY.													
			GREENWAY.		UNDER CONSTRUCTION BY	CITY OF RAI FIGH										
PUBL	IC TRANSPORTATION PRO	JECTS			UNDER CONCINCOTION DI	OIT OF TOTELOT										_
WAKE	US 64 BUSINESS	TD-4912	NEW HOPE ROAD IN RALEIGH. CONSTRUCT TRANSFER FACILITY.		FED T	C 704 C 88										
			TRUITS EXTROLETT.		L	C 88										
		DIV														
DURHAM	TRIANGLE TRANSIT	TA-5148	VANPOOL VANS - REPLACEMENT (8)		224 FBUS CP 178											
ORANGE WAKE	AUTHORITY				L CP 46											J
WILL		HF														
WAKE	TDIANOLE TDANOIT	TA 5400	- EVRANCION BUC		070 44404 FUZ CD 12F2	CP 1621	 	CP 1621		CD 1/21		[cn] 1/21	 	1 1 1		-
WAKE	TRIANGLE TRANSIT AUTHORITY	1A-5123A	A EXPANSION BUS	15	270 11434 FUZ CP 1352	CP 1621		CP 1021		CP 1621		CP 1621				
		HF														
WAKE	TRIANGLE TRANSIT	TD-4941	FACILITY - PARK & RIDE - CAMPO FUNDED		736 500 L CP 47											
	AUTHORITY	HF			STPDA CP 189											
DURHAM	TRIANGLE TRANSIT		ROUTINE CAPITAL		277 FBUS CP 222						$\overline{}$		1 	 		
ORANGE	AUTHORITY	10-3231	ROUTINE CAPITAL		L CP 55											
WAKE		ш														
		HF														
WAKE	TRIANGLE TRANSIT	TM-6109	OPERATING ASSISTANCE - JOB ACCESS /		404 404 JARC											
	AUTHORITY	ue	REVERSE COMMUTE - NON-URBAN SERVICE													
		HF														_

					TOTAL					NDS / PROJECT I	BREAKS						
		ID			PROJ COST	YEARS COST		STATE TH	RANSPORTATIO	N PROGRAM			DEVE	LOPMENTAL PR	POGRAM		UNFUNDED
COUNTY	ROUTE/CITY	NUMBER	LOCATION / DESCRIPTION	LENGTH	(THOU)	(THOU) FUNDS FY 2015	FY 2016	FY 2017	FY 2018	FY 2019	FY 2020	FY 2021	FY 2022	FY 2023	FY 2024	FY 2025	FUTURE YEARS
DURHAM ORANGE WAKE	IC TRANSPORTATION PROJECT TRIANGLE TRANSIT AUTHORITY		SUNDAY ROUTES (400, 700, & 800)		470	JARC 0 235 L 0 235											
WAKE	CAPITAL AREA TRANSIT	TA-4903 HF	REPLACEMENT BUS		5678	926 FBUS CP 2900 L CP 363 S CP 363	CP 900 CP 113 CP 113										
WAKE	CAPITAL AREA TRANSIT	TA-5140 HF	BUS REPLACEMENT		12640	FUZ CP 4750 L CP 645 S CP 645	CP 1750 CP 270 CP 270	CP 1750 CP 270 CP 270	CP 1750 CP 270								
WAKE	CAPITAL AREA TRANSIT	TA-4903A EX	REPLACEMENT BUS - WEST RALEIGH		6900	4600 CMAQ CP 1750 FUZ CP 90 L CP 231 S CP 229											
WAKE	CAPITAL AREA TRANSIT	TD-4943 HF	FACILITY - TRANSIT CENTER - MOORE SQUARE STATION EXPANSION.		6453	3040 FBUS CP 240 FUZ CP 2490 L CP 683 STPDA											
WAKE	CAPITAL AREA TRANSIT		FACILITY - PARK & RIDE - POOLE ROAD		6996	3504 FUZ CP 876			CP 1740		CP 876						
WAKE	CAPITAL AREA TRANSIT	TD-5274 HF	FACILITY - PARA-TRANSIT - RENOVATION CAT/WAKE COORDINATED		1300	L CP 260 STPDA CP 1040											
WAKE	CAPITAL AREA TRANSIT	TD-5269 HF	FACILITY - TRANSIT CENTER. UNION STATION BUS COMPONENT		7519	FUZ CP 1200 L CP 604 STPDA CP 1215	CP 1200 CP 300	CP 1200 CP 300	CP 1200 CP 300								
WAKE	CAPITAL AREA TRANSIT	TG-4792 HF	ROUTINE CAPITAL - BUS STOP SHELTERS, BENCHES, SHOP EQUIPMENT, SPARE PARTS, ENGINES, FAREBOX, SERVICE VEHICLES, ETC		60920	14670 FUZ CP 9000 S CP 1000 STPDA	CP 4500 CP 500	CP 4500 CP 500	CP 4500 CP 500	CP 4250	CP 4250	CP 4250	CP 4250	CP 4250			
WAKE	CAPITAL AREA TRANSIT	TG-4792B HF	ADA PARATRANSIT SERVICE		4375	1250 FUZ 0 1250	O 625	0 625	0 625								
WAKE	CAPITAL AREA TRANSIT	TO-5128 HF	OPERATING ASSISTANCE		38168	10308 SMAP 0 6000	O 3000	O 3000		0 2572	0 2572	O 2572	0 2572	0 2572			
WAKE	CAPITAL AREA TRANSIT	HF	PLANNING ASSISTANCE - 5303		4819	1044 FMPL CP 787		CP 468		CP 342				CP 342			
WAKE	CAPITAL AREA TRANSIT	HF	PLANNING ASSISTANCE - 5307		5806	2181 FUZ CP 925		CP 500	CP 500			CP 240		CP 240			
WAKE	CAPITAL AREA TRANSIT	HF	SAFETY & SECURITY - MIN. 1% SET ASIDE		873	148 FUZ CP 212	CP 106	CP 106	CP 106	CP 39	CP 39	CP 39	CP 39	CP 39	<u> </u>	1 1 1	
WAKE	CAPITAL AREA TRANSIT	TS-5131 HF	SAFETY & SECURITY - SURVEILLANCE CAMERAS		1106	866 FUZ CP 120 STPDA UTCH UTCH	CP 120										
WAKE	CARY TRANSIT / C-TRAN	TD-5264A	CONSTRUCT BUS MAINTENANCE FACILITY AT TOWERVIEW COURT IN CARY.		7000	FED T		C 5600 C 700 C 700									

					TOTAL	PRIOR		TYPE OF WORK / ESTIMATED O								D COST II						
		ID				YEARS				STATE	TRANSPOR	RTATION	PROGRAM	1				DEV	ELOPMENTAL PI	ROGRAM		UNFUNDED
COUNTY	ROUTE/CITY	NUMBER	LOCATION / DESCRIPTION	LENGTH		(THOU) FUNDS	FY 2015		FY 2016	FY 2017	FY:	2018	FY 2019	9	FY 2020		FY 2021	FY 2022	FY 2023	FY 2024	FY 2025	FUTURE YEARS
	C TRANSPORTATION PROJEC																					
WAKE	CARY TRANSIT/C-TRAN	TD-5264B DIV	FACILITY-OPERATIONS AND MAINTENANCE		1255		CP 251 CP 1004									 						
WAKE	CARY TRANSIT/C-TRAN	TG-4935A HF	ROUTINE CAPITAL - COST OF CONTRACTING	;	59350	13550 FUZ	Oc 9000	Ос	4600	Oc 4600	Oc 4	4600	Oc 4600	00	4600	Ос	4600	Oc 4600	Oc 4600			
WAKE	CARY TRANSIT/C-TRAN	TO-5129 HF	OPERATING ASSISTANCE		2534	724 SMAP	0 362	0	181	0 181	0	181	0 181	О	181	0	181	0 181	0 181			
WAKE	CARY TRANSIT/C-TRAN	TP-5112 HF	PLANNING ASSISTANCE		778	120 FUZ	PL 130	PL	66	PL 66	PL	66	PL 66	PL	. 66	PL	66	PL 66	PL 66			
						see amendr	ment #1 to 2012-201	I8 STIP	o													
WAKE	CARY TRANSIT/C-TRAN	TS-5105 HF	SAFETY & SECURITY - MIN. 1% SET ASIDE		234	114 FUZ STPDA	CP 24	CP	12	CP 12	СР	12	CP 12	CP	12	СР	12	CP 12	CP 12			
BEAUFORT BERTIE CHOWAN EDGECOMBE FRANKLIN MARTIN NASH PASQUOTANK PERQUIMANS PITT WAKE WILSON	GREYHOUND LINES	TI-6104	INTERCITY BUS FROM RALEIGH TO NORFOLK, VA VIA ELIZABETH CITY ALONG US 64, US 301, US 264, AND US 17 WITH STOPS AT RALEIGH, ROCKY MOUNT, WILSON, GREENVILLE, WASHINGTON, WILLIAMSTON, EDENTON, AND ELIZABETH CITY		28273	6108 FNU	0 3669	0	2312	0 2312	0 2	2312	0 2312	! C	2312	0	2312	0 2312	0 2312			
WAKE	SOUTH WILMINGTON STREET		PECAN ROAD IN RALEIGH. CONSTRUCT OF STREET TRANSFER FACILITY.	ē.	880	FED T L		C C	88													
		DIV																				
WAKE	THE ARC OF WAKE COUNTY	TA-6524 HF	CAPITAL		47	L	CP 37 CP 5 CP 5															
WAKE	THE ARC OF WAKE COUNTY	TQ-9005 HF	CAPITAL - PURCHASE OF SERVICE		56	L	CP 44 CP 6 CP 6															
WAKE	THE ARC OF WAKE COUNTY	TQ-6802 HF	OPERATING		10		O 5 O 5									3 🗏						
WAKE	THE ARC OF WAKE COUNTY		MOBILITY MANAGEMENT		19	L	CP 15 CP 2 CP 2															
WAKE	THE ARC OF WAKE COUNTY	TQ-6161 HF	OPERATING ASSISTANCE		14		0 7 0 7									3 🗏						
WAKE	WAKE COORDINATED TRANSPORTATION SERVICE	TA-6136 HF	CAPITAL		2284	992 FNU	CP 1292															
WAKE	WAKE COORDINATED TRANSPORTATION SERVICE		ADMINISTRATION		5535	1585 FNU FNU	0 790	0	395	O 395	0	395	0 395	0	395	0	395	O 395	0 395			

		ID			PROJ	YEARS	Γ	STATE TRANSPORTATION PROGRAM						DEVELOPMENTAL PROGRAM						UNFUNDED				
COUNTY	ROUTE/CITY	ID Number	LOCATION / DESCRIPTION	LENGTH	COST (THOU) ((THOU) FUNDS FY 2015	L	FY 2016	FY 2017	FY 2	018	FY 2019	FY 2	2020	FY 202	21 F	Y 2022	FY	2023	FY 20	024	FY 2025		UTURE YEARS
PUBLIC	TRANSPORTATION PROJEC	<u>гs</u>																						
WAKE	TRIANGLE TRANSIT AUTHORITY	TA-4818A HF	EXPANSION BUS		7410	4524 FBUS CP 962				СР	962				CP 962	2				<u>+</u>			$\exists E$	
DURHAM ORANGE WAKE	TRIANGLE TRANSIT AUTHORITY	TE-4903A	FIXED GUIDEWAY - LIGHT RAIL SERVICE- CARY/RALEIGH		1502000	2000 FED							CP 500	0000	CP 500000	СР	500000] [
		HF																						
						added unfunded \$1.5B to a																		
WAKE	TRIANGLE TRANSIT AUTHORITY	TO-5131 HF	OPERATING ASSISTANCE		27619	8099 SMAP O 3904		0 1952	O 1952	0 1	952 O	1952	0 1	952	O 1952	2 0	1952	0	1952					
WAKE	TRIANGLE TRANSIT AUTHORITY	TO-5131B EX	OPERATING ASSISTANCE - EXPRESS BUS HOLLY SPRINGS, APEX AND CARY		564	179 CMAQ 0 385														工				
WAKE	TRIANGLE TRANSIT AUTHORITY	TP-4732B	PLANNING ASSISTANCE		8429	1256 FUZ PL 1332		PL 696	PL 717	PL	738 PL	738	PL	738	PL 738	PL	738	PL	738					
		HF																						
WAKE	TRIANGLE TRANSIT AUTHORITY	TS-5118	SAFETY & SECURITY - MIN. 1% SET ASIDE		450	see March 2012 handout 2 260 FUZ CP 35 STPDA		8 STIP CP 22	CP 19	СР	19 CP	19	СР	19	CP 19	СР	19	СР	19				$\exists E$	
		HF																						
WAKE	TRIANGLE TRANSIT AUTHOR	TE-4903B HF	FIXED GUIDEWAY - COMMUTER RAIL SERVICE- DURHAM/RALEIGH		666	FED				СР	222 CP	222	СР	222									⊐ c	
WAKE	WAKE COORDINATED TRANSPORTATION SERVICE	TN-6117 HF	MOBILITY MANAGEMENT		76	added unfunded \$666M to FNF	match 2	2040 estimates												—				
WAKE	WAKE COORDINATED TRANSPORTATION SERVICE	TN-6116 HF	OPERATING ASSISTANCE		120	FNF 0 60 L 0 60	3 E													王			$\exists E$	
PASSEN	GER RAIL PROJECTS																							
ALAMANCE CABARRUS DAVIDSON DURHAM GUILFORD MECKLENBURG ORANGE ROWAN WAKE	VARIOUS	P-4405	PRIVATE CROSSING SAFETY INITIATIVE TO CLOSE OR ENHANCE PROTECTION AT RAILROAD CROSSINGS BETWEEN RALEIGH AND CHARLOTTE.		21625	11673 STHSR PE 64 STHSR R 712 STHSR C 3000 O C 881	7 F	R 474 C 3000 C 880	C 941															
WAINE		TRN																						
DURHAM WAKE	VARIOUS PIEDMONT CORRIDOR	U-4716	VARIOUS ROUTES AND NORFOLK SOUTHERN RAILROAD-NORTH CAROLINA RAILROAD IN DURHAM AND MORRISVILLE, SOUTH OF I-40 TO NORTH OF MCCRIMMON PARKWAY. CONSTRUCT A GRADE SEPARATION AT SR 1978 (HOPSON ROAD), EXTEND CHURCH STREET TO HOPSON ROAD, CLOSE CHURCH STREET CROSSING 734 748M OF THE NORFOLK SOUTHERN-NORTH CAROLINA RAILROAD, CONSTRUCT SECOND TRACK, AND WIDEN HOPSON ROAD FROM EAST OF SR 1999 (DAVIS DRIVE) TO NC 54.)	30037	B NORFOLK SO UNDER CONS C CLEGG TO NE	UTHERN Tructi Lson. (N RAILROAD-NOR N RAILROAD / NC ON CONSTRUCT PAS: (AD), EAST OF SR	RAILROAD TO	O SR 1978 (HO	DPSON ROAD)) REALIGN	AND CLOSE							_INA RAIL	_ROAD -		∃ 6	R 1126 D C 3160 D

					TOTAL PRIOR	!					TYPE OF WO	RK / ESTIMATED	COST IN THOUS	ANDS / PROJECT	BREAKS			
		ID		PROJ YEARS				STATE TR	ANSPORTATIO	N PROGRAM			DEV	ELOPMENTAL PI	ROGRAM		UNFUNDED	
COUNTY	ROUTE/CITY	NUMBEI	R LOCATION / DESCRIPTION	LENGTH	(THOU) (THOU)		FY 2015	FY 2016	FY 2017	FY 2018	FY 2019	FY 2020	FY 2021	FY 2022	FY 2023	FY 2024	FY 2025	FUTURE YEAR
PASSEI EDGECOMBE HALIFAX NASH WAKE	NGER RAIL PROJECTS CSXT RR	P-5005	CONGESTION MITIGATION CROSSOVERS.		30521 30521													
						TRN B C	CAROLINIAN COR CAROLINIAN COR BOYLAN CROSSO	RRIDOR - CSXT MP A RRIDOR - CSXT MP A RRIDOR - CSXT MP A OVER IN RALEIGH -	A 115.9 (ARMSTRO A 86.4 (SOUTH WEL	NG CROSSING) DON CROSSING)								
WAKE	NCRR	P-5500	RALEIGH UNION STATION PROJECT - PHASE I. CONSTRUCT RALEIGH TRAIN STATION AND ASSOCIATED RAIL TRACK AND SIDING IMPROVEMENTS TO INCREASE PASSENGER AND FREIGHT CAPACITY.		66383 21772	STHSR	PE 271 B PE 365 B PE 80 B PE 80 B PE 80 B PE 80	PE 90 B PE 122 B PE 26 B PE 27 B C 3284 B C 4430 B C 2103 B C 2269 B PE 95 C PE 128 C PE 56 C C 1492 C C 2013 C	PE 90 B PE 122 B PE 27 B PE 26 B C 821 B C 1108 B C 526 B C 567 B PE 95 C PE 127 C PE 55 C C 497 C C 671 C									
		TRN				A C TRN B S TRN C T DP FUNDS - F	STATION SITE WO TRACK IMPROVEI FEDERAL TIGER	C 876 C ACK AND SIGNAL IN DRK - RIGHT OF WA MENTS - RIGHT OF GRANT; O FUNDS - ES WITH TAX VALU	Y IN PROGRESS WAY IN PROGRES STATE LEGISLATI	s					IANGLE TRANSIT (CONTINGENT ON	TT BOARD OF TRU	STEES APPROVAL)
WAKE	PIEDMONT CORRIDOR	P-5201 TRN	MORRISVILLE PARKWAY GRADE SEPARATION AND TRACK REALIGNMENT.		5352 2852		C 2500											
ALAMANCE CABARRUS DAVIDSON DURHAM GUILFORD MECKLENBURG ORANGE RANDOLPH ROWAN WAKE	PIEDMONT CORRIDOR	P-2918	TRAIN 74 / 75 OPERATIONS BETWEEN CHARLOTTE AND RALEIGH, EQUIPMENT AND CAPITAL YARD MAINTENANCE FACILITY.		120583 113083	UNDER CONS		O 3750										
		EX				B PC ED EPF CG PH C	PURCHASE 2 USE EQUIPMENT REH/ EQUIPMENT REH/ PASSENGER TRA CRISP CHARLOTT PURCHASE 4 USE CAPITAL YARD PI	JILD - 2 F59PHI LOC ED LOCOMOTIVES - ABILITATION - 3 LOC ABILITATION - 3 PA: IN SECURITY SYSTI TE MAINTENANCE F ED PASSENGER CAI HASE 1 IMPROVEMI S AND PLATFORMS	COMPLETE COMOTIVES - IN P SSENGER CARS - EM, CCTV DATA NI ACILITY - TRACK I RS AND REHABILIT ENTS - EXTEND TR	ROGRESS COMPLETE TWORK AND GEI XTENSION AND S ATE 7 PASSENGE ACKS 1 AND 2, M	SHOP BUILDING - ER CARS - IN PRO AJOR WORK TRAG	IN PROGRESS IGRESS	S					
						ADDITIONAL	PROJECT FUND	ING INCLUDES ANT	ICIPATED \$6.6 MIL	LION / YR LEGISL	ATIVE APPROPRI	ATION FROM STATE	HIGHWAY FUND,	O BE USED FOR O	PERATIONS			_
PUBLIC FRANKLIN GRANVILLE VANCE WARREN	TRANSPORTATION PROJI KERR TAR REGIONAL COUNCIL		CAPITAL		600	FEPD CI	CP 60											
WARREIN		HF																

				PRIOR		TYPE OF WORK / ESTIMATED COST IN THOUSANDS / PROJECT BREAKS														
		ID			PROJ COST	YEARS COST			STA	TE TRANS	PORTATIO	N PROGRAI	М			DE	VELOPMENTAL PI	ROGRAM		UNFUNDED
COUNTY	ROUTE/CITY	NUMBER	LOCATION / DESCRIPTION	LENGTH	(THOU)	(THOU) FUNDS	FY 2015	FY 201	5 FY 20)17	FY 2018	FY 201	19 FY	2020	FY 2021	FY 2022	FY 2023	FY 2024	FY 2025	FUTURE YEARS
PUBLI	IC TRANSPORTATION PROJ	IECTS																		
FRANKLIN GRANVILLE VANCE WARREN	KERR AREA TRANSPORTATION	TO-6103	OPERATING ASSISTANCE		1714	478 FNU	0 264	0 132	0 1	20 O	120	0 12	0 0	120	O 120	0 120	0 120			
		HF																		
FRANKLIN GRANVILLE VANCE WARREN	KERR TAR REGIONAL COUNCIL	TQ-6160	MOBILITY MANAGEMENT		200	FEPD L S	CP 160 CP 20 CP 20													
		HF																		
FRANKLIN GRANVILLE VANCE WARREN	KERR AREA TRANSPORTATION	TA-6129	CAPITAL		9287	921 FNU	CP 8366													
		HF																		
FRANKLIN GRANVILLE VANCE WARREN	KERR AREA TRANSPORTATION	TK-6139	ADMINISTRATION		7144	2026 FNU FNU	0 1022	0 512	O 5	12 0	512	0 51	2 0	512	0 512	0 512	0 512			
		HF																		
FRANKLIN GRANVILLE VANCE WARREN	KERR AREA TRANSPORTATION	TM-6129	OPERATING ASSISTANCE		400	JARC L	O 200 O 200													
WAINILIN		HF																		