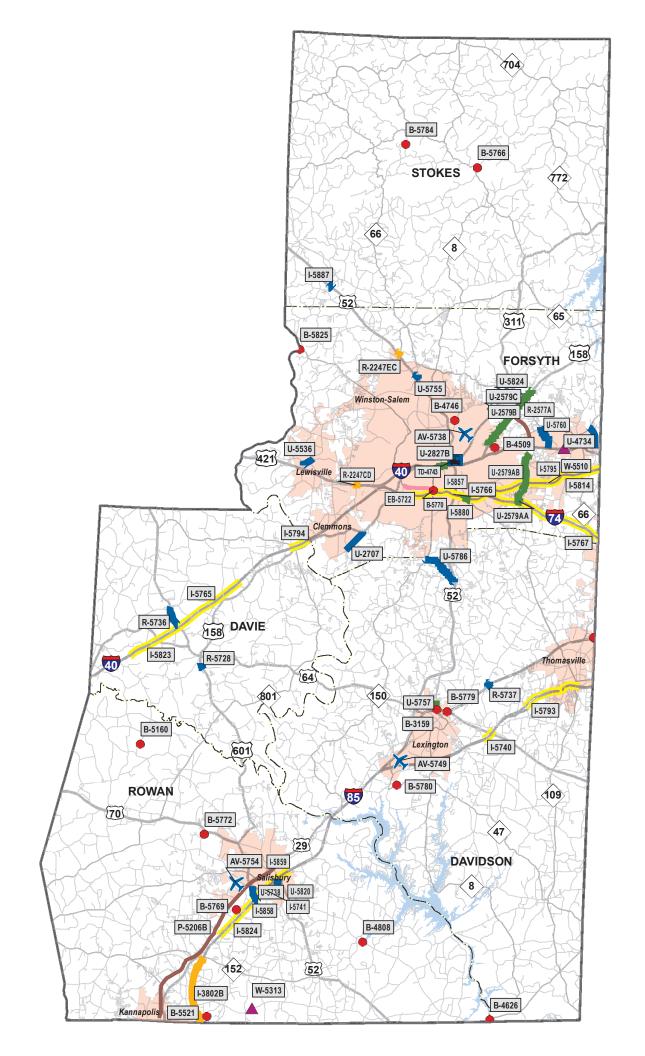


# Division 9

Davidson Davie Forsyth Rowan Stokes



# DRAFT STIP FY 2015-2025 STI Projects

## **DIVISION 9**



<sup>\*</sup> Note: Reflects 108 of the Major Transition Projects

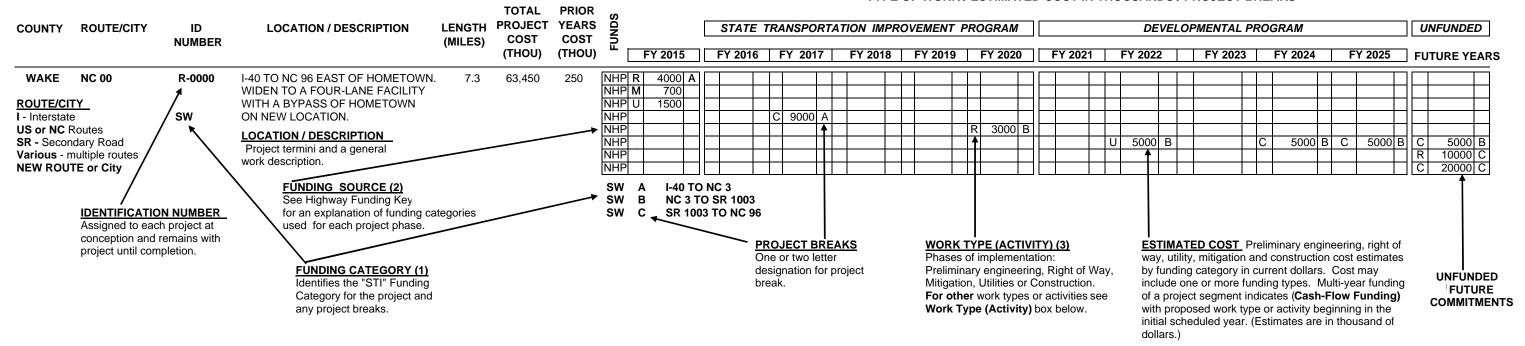
Note: FY 2015 projects represent major projects not let as of November 2014





**DIVISION 00 HIGHWAY PROGRAM** 

#### TYPE OF WORK / ESTIMATED COST IN THOUSANDS / PROJECT BREAKS



#### (1) FUNDING CATEGORY

**DIV** - Division

EX - Exempt

HF - State Dollars (Non-STI)

**REG** - Regional

SW - Statewide

TRN -Transition Project FED - Federal Rail Funds FLPI - Federal Lands Program (Indian Reservation Roads)

HFB - Highway Fund Bridge Replacement Program

**DP** - Discretionary or Demonstration

**HP** - Federal-Aid High Priority

**CMAQ** - Congestion Mitigation

ER - Emergency Relief Funds

HRRR - High Risk Rural Roads

HSIP - Highway Safety Improvement Program

L - Local

NHP - National Highway Performance Program

(2) FUNDING KEY FOR HIGHWAY FUNDING SOURCES

APD - Appalachian Development **NHPB** - National Highway Performance Program (Bridge) BOND (R) - Revenue Bond

NHPIM - National Highway Performance Program (Interstate Maintenance)

O - Others

RR - Rail-Highway Safety

S (M) - State Match

SRTS - Safe Routes to School

STP - Surface Transportation Program

**STPDA** - Surface Transportation Program - Direct Attributable STPEB - Surface Transportation Program, Enhancements (Bike)

**STPON -** Surface Transportation Program Bridge (On System Bridge)

**STPOFF** -Surface Transportation Program (Off System Bridge)

**T** - State Highway Trust Funds

**TAP** - Transportation Alternatives Program

#### (3) WORK TYPE (ACTIVITY)

A - Acquisition

C - Construction

CG - Construction (GARVEE)

F - Feasibility Study

**G** - Grading and Structures

I - Implementation

L - Landscaping

**M** - Mitigation

O - Operations **P** - Paving

PE - Preliminary Engineering

R - Right of Way

RG - Right of Way (GARVEE)

S - Structure **U** - Utilities

DIVISION 9					TOTAL PRIC	OR					TYPE O	F WORK / ES	STIMATED C	OST IN THOUS	ANDS / PF	ROJECT E	BREAKS				
		ID			PROJ YEA	ARS			STATE TI	RANSPORTAT	TION PROGRA	AM .				DEVEL	OPMENTAL	L PROGR	RAM		UNFUNDED
COUNTY	ROUTE/CITY	NUMBE	R LOCATION / DESCRIPTION	LENGTH	(THOU) (THO		015	FY 2016	FY 2017	FY 2018	FY 20	)19 F	Y 2020	FY 2021	FY	2022	FY 202	23	FY 2024	FY 2025	FUTURE YEA
<u>INTER</u> DAVIDSON	RSTATE PROJECTS I-85	I-5793 SW	SR 2025 (SQUIRE BOWERS ROAD) TO 0.3 MILE NORTH OF NC 109 IN THOMASVILLE. PAVEMENT REHABILITATION.	4.4	6386	NHPIM				C 6386											
DAVIDSON	I-85	I-5740 SW	1.7 MILES NORTH OF SR 2205 (OLD US 64) TO 0.3 MILES NORTH OF US 64. PAVEMENT REHABILITATION.	0.9	200	NHPIM		C 200													
DAVIDSON ROWAN	I-85	I-2304 TRN	NORTH OF SR 2120 (LONG FERRY ROAD) IN ROWAN COUNTY TO US 29-52-70/I-85 BUSINESS IN DAVIDSON COUNTY. ADDITIONAL LANES AND YADKIN RIVER BRIDGE RECONSTRUCTION. (PROJECT INCLUDES B-3833).	6.8	302638 20809	NHP	207 AC 466 AD OF SR 2120 OF NC 150 T CAROLINA IENTATION ( GARVEE BO	RG 466 AD I (LONG FERRY RO TO US 29-70-52/BU RAILROAD MP 32 OF INTELLIGENT OND FUNDING: \$1	CG 16199 AC RG 466 AD OAD) IN ROWAN C JSINESS 85 IN DA 7.4 - CURVE REAL TRANSPORTATIO 4.3 MILLION FOR	CG 16198 RG 466 OUNTY TO NOI VIDSON COUNT IGNMENT - IN IN SYSTEM (ITS	AC CG 146 AD RG 4 RTH OF NC 150 Y - COMPLETE PROGRESS ) - UNDER COI	STRUCTION	·		C D RIVER BRII			INS AC, PA	AYBACK FY 2	010-2021; TIGER A	WARD / INTERSTATE
RURA	AL PROJECTS																				
DAVIDSON	US 29 / US 70 / BUSINESS 85	R-5737 DIV	SR 1798 (OLD GREENSBORO ROAD). CONVERT AT-GRADE INTERSECTION TO INTERCHANGE.	2	18600	T L T						R R C	700 2900 15000								
						DESIGN-BUILD PRO	OJECT														
DAVIDSON	US 52 / NC 8 (FUTURE I-285)	R-4750	I-85 TO NORTH OF SR 1297 (GREEN NEEDLES ROAD). PAVEMENT REHABILITATION AND UPGRADING TO INTERSTATE STANDARDS.	2.5	9885 986	185															
						UNDER CONSTRUC	CTION														
	N PROJECTS																				
DAVIDSON	NC 8 (WINSTON ROAD)	U-5757 REG	9TH STREET TO SR 1408 (BIESECKER ROAD IN LEXINGTON. WIDEN TO MULTILANES.	) 0.5	1254	NHP					C   12	54									J <u>                                    </u>
DAVIDSON	SR 1508 (HICKORY TREE ROAD)	U-5786	US 52 / NC 8 / FUTURE I-285 TO NC 150. WIDEN TO MULTILANES.	2.9	16312	T T T								R 2248 U 270	C 1	13794					
		DIV																			
DAVIDSON DAVIE FORSYTH STOKES	VARIOUS	U-4742	INTERSECTION IMPROVEMENT PROJECTS IN THE WINSTON-SALEM URBAN AREA METROPOLITAN PLANNING ORGANIZATION (WSUAMPO) AREA.		8334 78		40 10 80 20 280														
		DIV				L C	70														
						DI ANNINO / DEGIO	N / DIOUT O	DE WAY / CONST	DUCTION BY OTHE	De INDROCE	ECC										
DAVIDSON DAVIE FORSYTH	VARIOUS	U-4951	WINSTON-SALEM URBAN AREA METROPOLITAN PLANNING ORGANIZATION PLANNING (PL) SUPPLEMENT.		4990 479	00 0 5	160 40	DE WAT / CUNSTR	DECION BY UTHE	.no - IN PMUGH		$\blacksquare$									
STOKES		DIV																			
						FORMERLY U-9999	D - IN PROG	GRESS													

DIVISION 9					ΤΟΤΔΙ	PRI∩R							TYPE OF	WORK	( / ESTIMA	TED CO	ST IN TH	OUSA	NDS / PR	OJECT I	BREAKS					
		ID			PROJ	YEARS				STATE T	RANSPOR	TATION	PROGRA	М						DEVE	LOPMENTA	AL PRO	GRAM			UNFUNDED
COUNTY	ROUTE/CITY		LOCATION / DESCRIPTION	LENGTH			FY 2015	FY	2016	FY 2017	FY 2	.018	FY 201	19	FY 202	0	FY	2021	FY 2	2022	FY 20	)23	FY 2024	FY	2025	FUTURE YEAR
URBAI DAVIDSON DAVIE FORSYTH STOKES	<u>n projects</u> Various	U-5022	WINSTON-SALEM URBAN AREA METROPOLITAN PLANNING ORGANIZATION (WSUAMPO) STPDA FUNDS - RESERVED FOR FUTURE PROGRAMMING.		30885	STPDA							C 141	9	C 491		C 4	911	C  4	911	C 491	11	C 4911	C   4	1911	
		DIV																								
DAVIDSON DAVIE FORSYTH STOKES	VARIOUS	U-5506	SMALL ROADWAY PROJECTS IN THE WINSTON-SALEM URBAN AREA METROPOLITAN PLANNING ORGANIZATION (MPO) AREA.	ı	7000	L	PE 140																			
		DIV							•	•		•			•			•		•						
						PLANNIN	G / DESIGN / RIG	HT OF WAY /	CONSTRUC	CTION BY OTH	ERS															
<u>FEDEF</u> Davidson	RAL BRIDGE PROJECTS US 29 NB / US 64 EB / US 70 EB / BUSINESS 85 NB	B-5779 REG	REPLACE BRIDGE NO. 118 OVER SR 3346 (NORTH MAIN STREET) IN LEXINGTON.		4264	NHPB NHPB								$oxed{\Box}$									R 203	C 4	1061	
						COORDIN	IATE WITH R-578	5																		
DAVIDSON	US 29 / US 70 / BUSINESS 85	B-5785 HF	REPLACE BRIDGE NO. 121 AND BRIDGE NO. 122 OVER LEONARD CREEK.		4400	HFB HFB	IATE WITH B-576																R 400	C 4	1000	
							IATE WITH B-5779	9															<b>5</b> 11			
DAVIDSON	BUSINESS 85	REG			6066	NHPB		<u> </u>															R 288	C 5	5778	
DAVIDSON	NC 8	B-3159 REG	REPLACE BRIDGE NO. 27 OVER US 29 / US 64 / US 70 / I-85 BUSINESS IN LEXINGTON.		22691	9791 NHPB			6450	C 6450				П												
DAVIDSON	NC 47	B-5780 REG	REPLACE BRIDGE NO. 17 OVER SWEARING CREEK.		1540	STPON HFB	R 140			C 1400							$\blacksquare$	<u> </u>						#	$\blacksquare$	
DAVIDSON	NC 49	B-5787 HF	REPLACE BRIDGE NO. 29 OVER NC 109.		2200	HFB HFB	DESIGN / CENTR	AL LET													R 20	00	C 2000	#		
DAVIDSON	NC 109	B-5777 HF	REPLACE BRIDGE NO. 58 OVER US 64.		2035	HFB HFB											R	185	C 1	850				#		
							IATE WITH R-222	OB AND R-222	20CA																	
MANISON   MANI																										
		5.17																								
						UNDER C	ONSTRUCTION																			

DIVISION 9					TOTAL	PRIOR				TYPE	OF WORK / E	STIMATED (	COST IN THOU	ISANDS / I	PROJECT I	BREAKS			
		ID			PROJ COST	YEARS		STATE 1	TRANSPORTA	ATION PROGE	RAM				DEVE	LOPMENTAL P	ROGRAM		UNFUNDED
COUNTY	ROUTE/CITY	NUMBER	R LOCATION / DESCRIPTION	LENGTH	(THOU) (	THOU) FUNDS FY 2015	FY 2016	FY 2017	FY 201	8 FY:	2019	FY 2020	FY 202	:1 F	Y 2022	FY 2023	FY 2024	FY 2025	FUTURE YEAR
<u>FEDEI</u> DAVIDSON	RAL BRIDGE PROJECTS SR 1485 (HAMPTON ROAD)	B-5165 HF	REPLACE BRIDGE NO. 42 OVER MUDDY CREEK.		2083	100 HFB HFB HFB	R 180 M 3	C 1800											
						PLANNING / DESIGN IN PRO	GRESS												
DAVIDSON	SR 1493 (FRYE BRIDGE ROAD)	B-4741 TRN	REPLACE BRIDGE NO. 38 OVER MUDDY CREEK.		3200	1100 STPOFF C 2100													
						RIGHT OF WAY IN PROGRES	S												
DAVIDSON	SR 1711 (GUMTREE ROAD)	B-5765 HF	REPLACE BRIDGE NO. 115 OVER WINSTON- SALEM SOUTHBOUND RAILWAY.		1870	HFB HFB				R	170		C 1700						
DAVIDSON	SR 1810 (CLODFELTER ROAD)	B-5776 HF	REPLACE BRIDGE NO. 100 OVER ABBOTTS CREEK.		1980	HFB HFB							R 180	С	1800				
						COORDINATE WITH B-5774													
DAVIDSON	SR 1810 (CLODFELTER ROAD)	B-5774 HF	REPLACE BRIDGE NO. 99 OVER BUSHY FORK CREEK.		1320	HFB HFB							R 120	С	1200				
						COORDINATE WITH B-5776													
DAVIDSON	SR 3346 (SOUTH MAIN STREET)	B-5773	REPLACE BRIDGE NO. 25 OVER WINSTON- SALEM SOUTHBOUND RAILWAY IN LEXINGTON.		3575	HFB HFB										R 325		C 3250	
		HF																	
DAVIDSON DAVIE FORSYTH ROWAN	VARIOUS	BD-5109	DIVISION 9 PURCHASE ORDER CONTRACT BRIDGE REPLACEMENT PROJECTS AT SELECTED LOCATIONS.		16947	14947 STPOFF R 200 STPOFF C 1800													
STOKES		DIV																	
MITIC	ATION PROJECTS					IN PROGRESS - BRIDGE PUR	CHASE ORDER CO	NTRACT (BPOC)	1										_
DAVIDSON DAVIE FORSYTH ROWAN STOKES	VARIOUS	EE-4909	ECOSYSTEM ENHANCEMENT PROGRAM FOR DIVISION 9 PROJECT MITIGATION.		16572	16572													
						IN PROGRESS													
<u>HAZAI</u> DAVIDSON	RD ELIMINATION PROJECTS NC 150	W-5115	SR 1533 (LEONARD BARRIER ROAD) AND SF 1515 (MOUNT OLIVET CHURCH ROAD). CONSTRUCT LEFT TURN LANE.	3	1551	1551													
						UNDER CONSTRUCTION													

					TOTAL PRIOR				TIFE OF W	ORK / ESTIMATED	0031 111 111003	ANDS / FINOULG	DILLARO			
		ID			PROJ YEARS COST COST		STATE TI	RANSPORTATIO	ON PROGRAM		1	DEV	/ELOPMENTAL P	ROGRAM		UNFUNDED
COUNTY	ROUTE/CITY	NUMBER	LOCATION / DESCRIPTION	LENGTH	(THOU) (THOU) FUNDS FY 2015	FY 2016	FY 2017	FY 2018	FY 2019	FY 2020	FY 2021	FY 2022	FY 2023	FY 2024	FY 2025	FUTURE YEAR
HAZARE DAVIDSON DAVIE FORSYTH ROWAN STOKES	DELIMINATION PROJECTS  VARIOUS	W-5209	DIVISION 9 RUMBLE STRIPS, GUARDRAIL, SAFETY AND LIGHTING IMPROVEMENTS AT SELECTED LOCATIONS.		3890 3890											
					DIVISION PURCHASE ORDE	R CONTRACT (DPO	C) - IN PROGRESS									
<u>CONGE</u> : DAVIDSON	STION MITIGATION PROJECT SR 3346 (SOUTH MAIN STREET)		EXTEND SIDEWALKS ON SOUTH MAIN STREET AND PROVIDE WIDE PAVED SHOULDERS ON ANNA LEWIS DRIVE AND EMERGENCY DRIVE TO PROVIDE BICYCLE ACCESS TO LEXINGTON MEMORIAL HOSPITAL IN LEXINGTON.		735	PE 107 PE 27 C 481 C 120										
					PLANNING / DESIGN / RIGH	OF WAY / CONSTR	RUCTION BY CITY	OF LEXINGTON								
DAVIDSON DAVIE FORSYTH	VARIOUS	C-5620	PROJECTS TO IMPROVE CONGESTION AND AIR QUALITY IN THE WINSTON-SALEM URBAN AREA MPO.		3568 CMAQ	C 1784	C 1784									
-UKSYTH		EX														
CASWELL DAVIDSON FORSYTH GUILFORD MONTGOMERY RANDOLPH ROCKINGHAM	VARIOUS	C-4936	PIEDMONT AUTHORITY FOR REGIONAL TRANSPORTATION (PART). IMPLEMENT A REGIONAL AIR QUALITY AWARENESS PROGRAM.		714 714											
		EX														
DAVIDSON	VARIOUS	C-5217	BIKE AND PEDESTRIAN IMPROVEMENTS IN VICINITY OF SCHOOL. BISECKER AND MIZE ROADS, PROVIDE WIDE PAVED SHOULDERS AND CONSTRUCT SIDE-WALKS ON CORNELIA STREET AND HILLSIDE DRIVE IN LEXINGTON.		IN PROGRESS BY PIEDMON  243	C 152 C 38	REGIONAL TRANS	SPORTATION								
					PLANNING / DESIGN / RIGH	OF WAY / CONSTR	RUCTION BY CITY	OF LEXINGTON								
DAVIDSON	VARIOUS	C-5232 EX	FEEDER ROUTE INFRASTRUCTURE AND MARKETING SUPPORT. BUS SHELTERS, SIGNAGE AND MARKETING SUPPORT FOR NEW FIXED TRANSIT SERVICE IN THOMASVILLE.		100 CMAQ I 80 L I 20											
DAVIDSON	VARIOUS	C-5609	PROJECTS TO IMPROVE CONGESTION AND		IMPLEMENTATION BY DAVI	C 1277	C 1277	<del></del>			1	11 1	1		11 1	1
FORSYTH GUILFORD	VAIIOOS		AIR QUALITY IN THE HIGH POINT MPO.		2004	0 1277	1 01 1277				<b>.</b>				1 1 1	<b>.</b>
		EX														
DAVIDSON	VARIOUS	C-5559 EX	TRANSIT OPERATIONS SUPPORT FOR CITY OF LEXINGTON CIRCULATOR ROUTE AND THOMASVILLE / LEXINGTON CONNECTOR ROUTE.		180 CMAQ I 144 L I 36											
					IMPLEMENTATION BY DAVI	OSON COUNTY										

					TOTAL PR							JRK / ESTIMATED	COST IN THO					
		ID			PROJ YE				STATE	TRANSPORTATIO	N PROGRAM			DE	VELOPMENTAL PI	ROGRAM		UNFUNDED
COUNTY	ROUTE/CITY	NUMBER	LOCATION / DESCRIPTION	LENGTH		IOU) FUNDS	FY 2015	FY 2016	FY 2017	FY 2018	FY 2019	FY 2020	FY 20	21 FY 2022	FY 2023	FY 2024	FY 2025	FUTURE YEARS
<u>CONG</u> DAVIDSON	ESTION MITIGATION PROJEC CITYWIDE		CITY OF LEXINGTON HEAVY DUTY HYBRID REFUSE TRUCK. REPLACE EXISTING TRUCK WITH HYBRID TRUCK.		355		A 284 A 71											
						ACQISITION	N BY CITY OF LEX	INGTON										
DAVIDSON	TOWNWIDE	C-5560 EX	TOWN OF DENTON. PURCHASE ELECTRIC VEHICLE AND CHARGING STATION.		38	38												
						IN PROGRE	SS BY TOWN OF	DENTON										
INTER	STATE PROJECTS																	
DAVIE	I-40	I-5794 SW	2 MILES EAST OF SR 1442 (REDLAND ROAD) TO 1.4 MILES EAST OF NC 801. PAVEMENT REHABILITATION.	1.5	1505	NHPIM				C 1505			J [	<u>                                     </u>		<u> </u>		
DAVIE	I-40	I-5765 SW	1.5 MILES EAST OF US 64 TO 1.2 MILES EAST OF SR 1410 (FARMINGTON ROAD). PAVEMENT REHABILITATION.	5	11283	NHPIM			C 5642	C 5641								
						COORDINA	TE WITH I-5823											
DAVIE	I-40	I-3600 TRN	SR 1436 (PINEBROOK DRIVE) TO WEST OF NC 801. PAVEMENT REHABILITATION.	5	26864 20	0600 NHP C	G 1566	CG 1566	CG 1566	CG 1566								
						PROJECT C	OMPLETE - GAR	VEE BOND FUNDII	NG \$13.8 MILLIO	N; PAYBACK FY 200	7 - FY 2018							
DAVIE	I-40	I-5823 SW	1 MILE EAST OF SR 1143 (DAVIE ACADEMY ROAD) TO 0.7 MILE EAST OF US 601. PAVEMENT REHABILITATION.	4.9	11381	NHPIM					C 11381							
						COORDINA	TE WITH I-5765											
	PROJECTS																	
DAVIE	US 601	R-5728 DIV	SOUTH SALISBURY STREET IN MOCKSVILLE. INTERSECTION IMPROVEMENTS.		2325	T			R 450	C 1875								
DAVIE	US 601	R-5736	SR 1345 (BLAISE CHURCH ROAD) TO SR 1408 (CANA ROAD). WIDEN TO MULTILANES.	1.5	8778	T T							R 2443	<del></del>				
		DIV							•				<u> </u>					
URBA	N PROJECTS																	
DAVIE	NEW ROUTE	U-5540	ACCESS ROAD OFF SR 1345 (INTERSTATE DRIVE). CONSTRUCT ROADWAY TO SERVE NEW MANUFACTURING IN MOCKSVILLE.		1850 1	850												
							NSTRUCTION		<del>                                      </del>	<del>                                      </del>	<del>                                      </del>		<del></del>	<del> </del>	<del></del>	<del> </del>	<del> </del>	
DAVIDSON DAVIE	VARIOUS	U-4742	INTERSECTION IMPROVEMENT PROJECTS IN THE WINSTON-SALEM URBAN AREA METROPOLITAN PLANNING		8334 7		PE 40 PE 10 R 80											
FORSYTH STOKES			ORGANIZATION (WSUAMPO) AREA.			L	R 20 C 280						1					
		DIV					C 70											
		DIV																
						PLANNING /	/ DESIGN / RIGHT	OF WAY / CONST	RUCTION BY OT	HERS - IN PROGRES	SS							
DAVIDSON DAVIE FORSYTH	VARIOUS	U-5022	WINSTON-SALEM URBAN AREA METROPOLITAN PLANNING ORGANIZATION (WSUAMPO) STPDA FUNDS - RESERVED FOR FUTURE PROGRAMMING.	ł	30885	STPDA					C 1419	C 4911	C 4911	C 4911	C 4911	C 4911	C 4911	
STOKES		DIV																
													-					

DIVISION 9					TOTAL	PRIOR					TYPE C	F WORK / E	STIMATED C	OST IN TH	IOUSAND	S / PROJECT	BREAKS			
		ID			PROJ COST	YEARS			STATE	TRANSPORTA	TION PROGR	AM				DEVE	LOPMENTAL I	PROGRAM		UNFUNDED
COUNTY	ROUTE/CITY	NUMBER	LOCATION / DESCRIPTION	LENGTH		(THOU) FUNDS	FY 2015	FY 2016	FY 2017	FY 2018	FY 2	019 I	FY 2020	FY	2021	FY 2022	FY 2023	FY 2024	FY 2025	FUTURE YEARS
URBA DAVIDSON DAVIE FORSYTH STOKES	<u>N PROJECTS</u> VARIOUS	U-5506	SMALL ROADWAY PROJECTS IN THE WINSTON-SALEM URBAN AREA METROPOLITAN PLANNING ORGANIZATION (MPO) AREA.		7000	L STPDA L STPDA	PE 560 PE 140 R 1120 R 280 C 3920 C 980													
		DIV																		
						PLANNING	A / DESIGN / RIGH	T OF WAY / CONS	TRUCTION BY OT	HERS										
DAVIDSON DAVIE FORSYTH STOKES	VARIOUS	U-4951	WINSTON-SALEM URBAN AREA METROPOLITAN PLANNING ORGANIZATION PLANNING (PL) SUPPLEMENT.		4990	4790 STPDA L	PE 160 PE 40													
		DIV																		
						FORMERL	Y U-9999D - IN PR	OGRESS												
<u>FEDEI</u> DAVIE	RAL BRIDGE PROJECTS NC 801	B-5768 HF	REPLACE BRIDGE NO. 38 OVER CEDAR CREEK.		950	HFB HFB											R 85	C 865		
DAVIE	NC 801	B-3637 TRN	REPLACE BRIDGE NO. 37 AND REVISE INTERCHANGE AT I-40.		32794	28194 NHP (	CG 1150	CG 1150	CG 1150	CG 1150										
		INN				PROJECT	COMPLETE - GAE	EVEE BOND FUND	ING \$11.5 MILLION	I· PAYRACK FY 2	007 - FY 2018									
DAVIDSON DAVIE FORSYTH ROWAN	VARIOUS	BD-5109	DIVISION 9 PURCHASE ORDER CONTRACT BRIDGE REPLACEMENT PROJECTS AT SELECTED LOCATIONS.		16947		R 200			,, raibaski i b	1 2010									
STOKES		DIV																		
						IN PROGR	ESS - BRIDGE PU	RCHASE ORDER (	CONTRACT (BPOC	<del>:</del> )										
	ATION PROJECTS																			
DAVIDSON DAVIE FORSYTH ROWAN STOKES	VARIOUS	EE-4909	ECOSYSTEM ENHANCEMENT PROGRAM FOR DIVISION 9 PROJECT MITIGATION.		16572	16572														
						IN PROGRI	ESS													
HAZAI DAVIDSON DAVIE FORSYTH ROWAN STOKES	RD ELIMINATION PROJECTS  VARIOUS	W-5209	DIVISION 9 RUMBLE STRIPS, GUARDRAIL, SAFETY AND LIGHTING IMPROVEMENTS AT SELECTED LOCATIONS.		3890	3890														
						DIVISION F	PURCHASE ORDE	R CONTRACT (DP	OC) - IN PROGRES	SS										
	ESTION MITIGATION PROJEC								•											
DAVIDSON DAVIE FORSYTH	VARIOUS	C-5620	PROJECTS TO IMPROVE CONGESTION AND AIR QUALITY IN THE WINSTON-SALEM URBAN AREA MPO.		3568	CMAQ		C 1784	C 1784											
		EX																		

					TOTAL							111 2 01	WOINT, LC	TIIWIA I ED (	JOO1 III 11II	OUGANDO	) / I IIOOL	OI DIILAN				
		ID				YEARS COST				STATE TI	RANSPORTAT	ON PROGRAI	И				DI	EVELOPME	NTAL PR	OGRAM		UNFUNDED
COUNTY	ROUTE/CITY	NUMBER	LOCATION / DESCRIPTION	LENGTH		(THOU) FUNDS	FY 2015	FY 2	2016	FY 2017	FY 2018	FY 201	9 F	Y 2020	FY 2	.021	FY 2022	F	Y 2023	FY 2024	FY 2025	FUTURE YEARS
<u>CONG</u> DAVIE	ESTION MITIGATION PROJECT VARIOUS	CTS C-5614 EX	PROJECTS TO IMPROVE CONGESTION AND AIR QUALITY IN THE NORTHWEST PIEDMONT RPO.		466	CMAQ		С	466	ΙΙ			Ш									
DAVIE	PIEDMONT AUTHORITY FOR REGIONAL TRANSPORTATION	C-5222	IMPLEMENT A REGIONAL AIR QUALITY AWARENESS PROGRAM.		250	250																
		EX				IN PROG	RESS BY PIEDMON	T AUTHORI	TV FOR REG	GIONAL TRANS	SPORTATION											
INTER	STATE PROJECTS					iii ii	TIEGO DI TIEDINON	- 401110111	TTT OIT ILL	CIONAL TIAN	J. OHIAHON											_
FORSYTH	I-40	I-5857 SW	0.3 MILE EAST OF SR 3153 (HANES MALL BOULEVARD) TO 1.8 MILES EAST OF SR 1003 (HIGH POINT ROAD) IN WINSTON- SALEM. PAVEMENT REHABILITATION.	9.6	10288	NHPIM							c	10288								
						COORDIN	NATE WITH I-5766															
FORSYTH	I-40 / US 311	I-5880 REG	NC 109 (THOMASVILLE ROAD) / CLEMMONSVILLE ROAD SPLIT-DIAMOND INTERCHANGE IN WINSTON-SALEM. CONVERT HALF DIAMOND INTERCHANGE AT NC 109 TO FULL DIAMOND, AND REMOVE CONNECTOR ROADS AND HALF DIAMOND INTERCHANGE AT CLEMMONSVILLE ROAD	0.8	3335	NHP NHP							R	460	C 28	75						
FORSYTH GUILFORD	I-40	I-5814 SW	0.4 MILE EAST OF SR 2632 (OLD SALEM ROAD) IN FORSYTH COUNTY TO 0.3 MILE WEST OF SR 1860 (MACY GROVE ROAD) IN GUILFORD COUNTY. PAVEMENT REHABILITATION.	2.4	3226	NHPIM						C 322	6						I			
FORSYTH	I-40	I-5795 SW	1.8 MILES EAST OF SR 1003 (HIGH POINT ROAD) TO 0.4 MILE EAST OF SR 2632 (OLD SALEM ROAD) IN WINSTON-SALEM AND KERNERSVILLE. PAVEMENT REHABILITATION.	3	2510	NHPIM				ΤΤ	C 2510											
FORSYTH	1-40	I-5766 SW	0.9 MILE EAST OF NC 150 TO NC 109 IN WINSTON-SALEM. PAVEMENT REHABILITATION.	1.8	15062	NHPIM				C 7531	C 7531											
						COORDIN	NATE WITH I-5857															
FORSYTH GUILFORD	I-74 / US 311	I-5511 TRN	I-40 IN FORSYTH COUNTY TO EAST OF SR 1980 (OLD PLANK ROAD) IN GUILFORD COUNTY. INSTALL SIGNAGE TO REFLECT INTERSTATE DESIGNATION.	12	180	180																
						UNDER C	CONSTRUCTION															
FORSYTH	I-74 / US 311	I-5767 SW	0.7 MILE EAST OF I-40 TO GUILFORD COUNTY LINE. PAVEMENT REHABILITATION.	8.5	4754	NHPIM				C 4754												
						COORDIN	NATE WITH I-5736															

DIVIDION 3					TOTAL PRIOR				TYPE OF WO	RK / ESTIMATED (	COST II	N THOUSAN	DS / PROJECT	BREAKS			
		ID			PROJ YEARS COST COST		STATE TE	RANSPORTATIO	N PROGRAM				DEVE	LOPMENTAL	PROGRAM		UNFUNDE
OUNTY	ROUTE/CITY	NUMBE	R LOCATION / DESCRIPTION	LENGTH	(THOU) (THOU) FUNDS FY 2015	FY 2016	FY 2017	FY 2018	FY 2019	FY 2020		FY 2021	FY 2022	FY 2023	FY 2024	FY 2025	FUTURE YE
<u>rurai</u> Drsyth Uilford	<u>L PROJECTS</u> US 158	R-2577*	MULTI-LANES NORTH OF US 421 / I-40 BUSINESS IN WINSTON-SALEM TO US 220 IN STOKESDALE. WIDEN TO MULTI-LANES.	18.8		ORTH OF US 421 / I-40 VS CREEK ROAD) IN F 034 (ANTHONY ROAD)	FORSYTH COUNT	•	•	GUILFORD COUNTY				R 3900 / U 1654 /			C 12050 R 6800 C 36100 R 4800 C 25400
					PLANNING / DESIGN IN PR	OGRESS											, <del></del>
FORSYTH	NEW ROUTE	R-2247*	WINSTON-SALEM NORTHERN BELTWAY, WESTERN SECTION, I-40 TO US 52. FOUR LANE EXPRESSWAY ON NEW LOCATION.	14.8	499158 62322 T T T T T T T T T T T T T T T T T T T	M NORTHERN BELTW M NORTHERN BELTW YSTEM (PEACE HAVE M NORTHERN BELTW	CG 512 CD C 556 CD C 986 CD C 986 CD C 986 CD C 1025 EC C 1111 EC C 56 EC IAY, WESTERN SE	C 555 CD C 986 CD C 986 CD C 986 CD C 1025 EC C 1111 EC C 55 EC ECTION, SOUTH OF ECTION, MUDDY CF INTERCHANGE A ECTION, NORTH OF ECTION, NORTH OF ECTION, NORTH OF ECTION, INTERCHA COTION, NORTH OF ECTION, INTERCHA COTION, NORTH OF ECTION, INTERCHA COTION, INTELLIGE	CG 1025 EC  I -40 TO SOUTH C INGE WITH US 42: I US 421 INTERCH REEK. REPLACE E ND APPROACHES I SR 1348 (MEADO SOUTH OF US 52 PROJECT ENT TRANSPORTA	CG 1025 EC  F US 421 INTERCHA AND INTERCHANGE ANGE TO SR 1348 (F RIDGE NO. 221 AND - DESIGN-BUILD PF WLARK DRIVE-ROB	E WITH S ROBINHO BRIDGI ROJECT INHOOD	1025 EC  SR 1140 (PEA DOD ROAD) E NO. 222 - C PROAD) TO N	CG 1025 EC CE HAVEN ROAD) OMPLETE - WORK	CG 1025 E	C CG 1025 E	D CG 512 CD	M 2423 R 16624 C 51200 R 6500 C 44800 R 7750 C 38700  C 37700 R 6200 C 32600 C 116800  C 11500
<u>URBAI</u> FORSYTH	N PROJECTS US 158 / US 421 / NC 150 / BUSINESS 40	U-2827	I-40 TO WEST OF US 158 IN WINSTON- SALEM. PAVEMENT REHABILITATION, REPLACE BRIDGE NOS. 178, 269, 278, 286, 288 291, 293, 305, 312 313, 336 AND VARIOUS SAFETY IMPROVEMENTS.	8	107448 35783 HP NHP NHP NHP A WEST OF OUD C WEST OF US 31	R 2000 B R 10225 B U 140 B C 19767 B INEYARD ROAD TO E IH STREET TO EAST	C 19767 B  AST OF US 158 (S OF CHURCH STR	C 19766 B STRATFORD ROAD EET - PLANNING /	) - COMPLETE DESIGN IN PROG								
FORSYTH	NC 66 (OLD HOLLOW ROAD)	U-5824 DIV	HARLEY DRIVE TO BELLAIRE CIRCLE / WHITEHALL VILLAGE LANE IN WALKERTOWN. WIDEN TO MULTILANES.	1.2	15998 T T T T T T T T T T T T T T T T T T	)					R U	6955 835		C 8208			

#### TYPE OF WORK / ESTIMATED COST IN THOUSANDS / PROJECT BREAKS

DIVISION 9					TOTAL	PRIOR					TYPE	OF WORK	( / ESTIMA	TED COS	ST IN THOUS	ANDS / PR	OJECT E	BREAKS				
		ID			PROJ COST	YEARS			STATE 1	RANSPORTA	TION PROG	RAM					DEVEL	OPMENTA	AL PROGRA	1M		UNFUNDED
COUNTY	ROUTE/CITY	NUMBE	R LOCATION / DESCRIPTION	LENGTH			Y 2015	FY 2016	FY 2017	FY 201	8 FY	2019	FY 2020	0	FY 2021	FY	2022	FY 20	)23 F	FY 2024	FY 2025	FUTURE YEARS
<u>URBA</u> FORSYTH	N PROJECTS SR 1672 (HANES MILL ROAD)	U-5755 DIV	MUSEUM DRIVE TO SR 4000 (UNIVERSITY PARKWAY) IN WINSTON-SALEM. WIDEN TO MULTILANES.	0.5	10732	T T									R 1948 U 234	C	8550		#			
FORSYTH	SR 1969 (PINEY GROVE ROAD)	U-5512	NELSON STREET TO NC 150 (NORTH MAIN STREET) AND NELSON STREET, SR 1969 TO FOOD LION SHOPPING CENTER IN KERNERSVILLE. WIDEN SR 1969, UPGRADE SR 1969-NC 150 INTERSECTION AND CONSTRUCT SIDEWALKS.	0.2	1528	1528																
FORSYTH	SR 2601 (MACY GROVE ROAD)	U-2800 TRN	INDUSTRIAL PARK DRIVE TO SR 1005 (OLD US 421) IN KERNERSVILLE. WIDEN TO FOUR LANES WITH WIDE OUTSIDE LANES, CURB AND GUTTER, PART ON NEW LOCATION; AND CONVERT GRADE SEPARATION AT I-40 BUSINESS TO AN INTERCHANGE.	1.9	64718		RUCTION BY 1	TOWN OF KERNER	SVILLE													
						DESIGN-BUILD	PROJECT - UN	NDER CONSTRUCT	ION													
FORSYTH	SR 2643 (UNION CROSS ROAD)	U-4909 TRN	SR 2691 (WALLBURG ROAD) TO SR 2632 (SEDGE GARDEN ROAD) IN WINSTON-SALEM AND KERNERSVILLE. WIDEN TO MULTI- LANES.	3.6	94793	94462 CMAQ C		ITS COMPONENT	S - PLANNING/	DESIGN IN PRO	GRESS											
						UNDER CONST	RUCTION															
FORSYTH	SR 2747 (CLEMMONSVILLE ROAD)	U-2923	SR 3011 (OLD SALISBURY ROAD) TO SOUTH MAIN STREET IN WINSTON-SALEM. WIDEN TO MULTI-LANES.	1.9	10634		Hoorion															_
						UNDER CONST	RUCTION BY (	CITY OF WINSTON-	SALEM													
FORSYTH	SR 3000 (IDOLS ROAD)	U-2707 DIV	SR 2999 (HAMPTON ROAD) TO US 158 IN CLEMMONS. TWO LANE SHOULDER SECTION ON NEW LOCATION.	2.3	15078	4778 T		C 10300														
FORSYTH	NEW ROUTE	U-2925 TRN	SALEM CREEK CONNECTOR, SR 4326 (RAMS DRIVE) TO SR 4325 (MARTIN LUTHER KING DRIVE) IN WINSTON-SALEM. MULTI-LANE FACILITY ON NEW LOCATION.	1	91595	COORDINATE 64595 STP C	27000 27000												ш			
			TAGETT ON NEW 200ATION.			DESIGN-BUILD	PROJECT - UN	NDER CONSTRUCT	ION													
FORSYTH	NEW ROUTE	U-4734 DIV	MACY GROVE ROAD EXTENSION, SR 1005 (EAST MOUNTAIN STREET) TO NC 150 (NORTH MAIN STREET) IN KERNERSVILLE. FOUR-LANE DIVIDED FACILITY ON NEW LOCATION.	1.5	17930	2376 T T T			R 4000 U 154	C 5700	C	5700										
FORSYTH	NEW ROUTE	U-5536	PROPOSED GREAT WAGON ROAD FROM SHALLOWFORD ROAD (SR 1001) TO LEWISVILLE-VIENNA ROAD (SR 1308) IN LEWISVILLE. MULTILANE FACILITY ON NEW LOCATION WITH BICYCLE AND PEDESTRIAN ACCOMMODATIONS.		15293	100 STP L STP L STP L STP L									R 6618 R 1654 U 794 U 199		4742 1186		Ħ			
		DIV				<u>- 1 1</u>	•					4		l		1						<u> </u>
								OF WAY / CONSTR	RUCTION BY TOV	N OF LEWISVII	LE - IN PROG	RESS		<del>, ,</del> ,			•		<del></del>			
FORSYTH	VARIOUS	U-4918 TRN	US 52 / US 421 / I-40 BUSINESS VICINITY AT WAKE FOREST INNOVATION QUARTER (FORMERLY PIEDMONT TRIAD RESEARCH PARK) IN WINSTON-SALEM. TRANSPORTATION IMPROVEMENTS.		28800	TRN B COI	ISTRUCT MUL	O THIRD STREET - TI-USE TRAIL FRO US TO RESEARCH	M THIRD STREET	TO RAMS DRIV	/E; CONSTRU	CT PEDEST	TRIAN AMEN	IITIES ANI	PROVIDE LA						ROM	<u> </u>
						\$2 MILLION IN	"OTHER" FUNI	DS PROGRAMMED	ON PART B REF	ECTS PARTIC	IPATION BY W	AKE FORE	ST INNOVAT	TION QUA	RTER							

DIV - Division Category
HF - State Dollars (Non STI)
SW - Statewide Category
TRN - Transition Project

					TOTAL							, ,,,,,,,,,,,,,,,,,,,,,,,,,,,,,,,,,,,,,	, LOTHINATED	, 0001	IIIOOOA	1100/11100201	DILLARO			
		ID				YEARS COST		Sī	TATE TRA	NSPORTAT	TION PROGR	AM		7		DEVE	LOPMENTAL PR	ROGRAM		UNFUNDED
COUNTY	ROUTE/CITY	ID Number	LOCATION / DESCRIPTION	LENGTH		(THOU) FUNDS FY 2015	FY 201	16 FY:	2017	FY 2018	FY 2	019	FY 2020		FY 2021	FY 2022	FY 2023	FY 2024	FY 2025	FUTURE YEARS
	N PROJECTS				( /	( 11)														
DAVIDSON DAVIE FORSYTH STOKES	VARIOUS	U-4951	WINSTON-SALEM URBAN AREA METROPOLITAN PLANNING ORGANIZATION PLANNING (PL) SUPPLEMENT.		4990	4790 STPDA PE 160 L PE 40								$\exists  \boxminus$						
		DIV																		
						FORMERLY U-9999D - IN PRO	GRESS							_						
DAVIDSON DAVIE FORSYTH STOKES	VARIOUS	U-5022	WINSTON-SALEM URBAN AREA METROPOLITAN PLANNING ORGANIZATION (WSUAMPO) STPDA FUNDS - RESERVED FOR FUTURE PROGRAMMING.		30885	STPDA					C   1	419	C 4911	C	4911	C 4911	C 4911	C 4911	C 4911	
0.00		DIV																		
DAVIDSON DAVIE FORSYTH STOKES	VARIOUS	U-5506	SMALL ROADWAY PROJECTS IN THE WINSTON-SALEM URBAN AREA METROPOLITAN PLANNING ORGANIZATION (MPO) AREA.		7000	STPDA PE 560 L PE 140 STPDA R 1120 L R 280 STPDA C 3920 L C 980														
		DIV					<u> </u>		<u> </u>	<u> </u>	<u> </u>		<u> </u>							
						PLANNING / DESIGN / RIGHT	OF WAY / CO	INSTRUCTION E	BY OTHERS	3										
DAVIDSON DAVIE FORSYTH STOKES	VARIOUS	U-4742	INTERSECTION IMPROVEMENT PROJECTS IN THE WINSTON-SALEM URBAN AREA METROPOLITAN PLANNING ORGANIZATION (WSUAMPO) AREA.		8334	7834 STPDA PE 40 L PE 10 STPDA R 80 L R 20 STPDA C 280 L C 70														
		DIV								•			•		-	•		•		
						PLANNING / DESIGN / RIGHT	OF WAY / CO	INSTRUCTION E	BY OTHERS	S - IN PROGR	ESS									

					TOTAL PRI	OR										TYPE (	OF WO	RK / E	STIMATED	COST IN	THOU	SANDS	/ PRO	JECT BR	REAKS						
		ID			PROJ YEA							STATE	TRAN	SPORTA	ATION	PROGR	RAM							DEVELO	PMENT	AL PRO	GRAN	1			UNFUNDED
COUNTY	ROUTE/CITY	NUMBER	R LOCATION / DESCRIPTION	LENGTH	(THOU) (THO		FY 20	15		FY 2016		FY 2017		FY 201	18	FY 2	2019		FY 2020		FY 202	1	FY 20	22	FY 2	2023	FY	2024	ı	Y 2025	FUTURE YEARS
URBAN	N PROJECTS																														
FORSYTH	FUTURE I-74	U-2579*	WINSTON-SALEM NORTHERN BELTWAY, EASTERN SECTION, US 52 TO 1-74 / US 311.	17.1	918244 1396	501 T	<del>                                     </del>	4-4	H		-	-	-	+		H-	_	R		┨			<del> </del>	++	-	++	-		+		
			MULTI-LANE FREEWAY ON NEW LOCATION.			T			H									۲	700 AA	┧┝╅		-	C 1525	0 AA	C 152	250 AA	С	15250 AA	С	15250 AA	
						T												_	27900 AB		27900										
						T	+		H		-					-	-	U	1400 AB	U M				++		+	-		+		
						T	t t													1   "	0021	7.5	C 3600	00 AB	C 360	000 AB	С 3	36000 AB	С	36000 AB	
						NHP				13138 B		13138				CG 13	3138 B	CG	13138 B	CG	13138	B CC	G 1313	88 B C	CG 131	138 B (	CG 1	13138 B	CG	13138 B	CG 13138 B
						S(M)	++-		C	10681 B	<u> </u>	10681	_	C 1068 <sup>-</sup>		$\vdash$	-	+		┨┝┼				+	-	+	-		++		
						T								VI 1966						1 🗖											
						T			Ш				(	C 26300	0 C	C 26	300 C			$\Box$											2 2222
						T	++-		$\vdash$			1	$\dashv$	1		$\vdash$	-	+		┨┝┼				+	-	+	-		++		R 26500 D U 400 D
						T														1 🗖											C 68900 D
						T			Ш											$\Box$											R 33550 E
						T T	+	+	H		+	+	+	+	+	$\vdash\vdash$	+	+		┨┝┼			+	++	+	++	+		++	-	U 360 E C 48000 E
						T			H		╅			t		$\Box$		廿		╛┝┽			L	<del>+ +</del>	1				<del>1  </del>		R 45250 F
						Ţ		Щ	$\Box$											<b>₽</b>				$\Box$		$\blacksquare$			П		U 440 F
						T PEG AA	WINSTON	LSALEM		HEDNI DEI 3	TWAY '	EVELEDM	SECTIO	N L747	116 211	TO 1-40				1 11											C 38000 F
							WINSTON										50 / BU	SINESS	6 40												
						TRN B													US 158 - UN	DER CONS	STRUCT	ION									
						REG C	WINSTON	N-SALEM	NORTH	HERN BELT	TWAY, I	EASTERN	SECTIO	ON, US 15	58 TO U	IS 311 - [	DESIGN	-BUILD	PROJECT												
						D	WINSTON									•															
						E F	WINSTON			HERN BEL1 HERN BEL1					•			ROAD)	TO NC 8												
						r G												21 / NC	150 / BUSIN	ESS 40 - L	JNDER (	CONSTR	UCTION								
						_					, .		0_0	,				,	,												
						GARVEE	BOND FUN	IDING \$12	8.2 M F	FOR SEGM	MENT B;	; PAYBAC	K FY 20	15-2026																	
FORSYTH	KERNERSVILLE	U-5760	US 421 / BUSINESS 40 TO NC 66 (WEST	1.8	27000	T			П											R	1918		T	ПТ							
	SOUTHERN LOOP		MOUNTAIN STREET) IN KERNERSVILLE.			Т			Ш											U	230										
	(PHASE I)		WIDEN BIG MILL FARM ROAD AND SR 2649 (HOPKINS ROAD) AND CONSTRUCT			Т			Ш											J LLL		(	C 2485	52							
		DIV	INTERCHANGE AT US 421 / NC 150 /																												
			BUSINESS 40.																												
						STI FUND	DING ELIGIE	BILITY DE	TERMI	INATION P	ENDING	G																			
FEASI	BILITY STUDIES								_																						
FORSYTH	NEW ROUTE	FS-1509A	FORUM PARKWAY CONNECTOR, FORUM																												
			PARKWAY TO NC 66 (UNIVERSITY																												
			PARKWAY) IN RURAL HALL. 2-LANE FACILITY ON NEW LOCATION.																												
						0000000	. FD FAD	- 4015" :-	·v o <del>-</del> ,	IDV																					
-						2CHEDU	LED FOR FE	EASIBILI	1 510	זענ																					
	RAL BRIDGE PROJECTS	D 4500	DELIABILITATE BRIDGE NO. 040 AND BRIDGE	_	0040 00	140																									
FORSYTH	US 52	B-4506	REHABILITATE BRIDGE NO. 319 AND BRIDGE NO. 335 OVER SR 1620 (TOBACCOVILLE	=	9348 93	148																									
		SW	ROAD) IN TOBACCOVILLE.																												
						UNDER C	CONSTRUCT	TION																							
FORSYTH	SR 1001	B-5148	REPLACE BRIDGE NO. 276 OVER NC 67 IN		4910 1	100 HFB	T T	$\overline{}$	$\Box$		1					R	435			7			1	<del>                                      </del>					1 1		
FUNSTIR	(COUNTRY CLUB	D-0146	WINSTON-SALEM.		4910 I	HFB	<del>                                     </del>	+	H		-		$\dashv$		+		100	С	4375	1		-	+	++	+	+	+		+		
	ROAD)					<u>-</u>	-				•			-	-								-		-					•	
	- ,	HF																													
						PLANNIN	IG / DESIGN	IN PROG	RESS																						
FORSYTH	SR 1003	B-5107	REPLACE BRIDGE NO. 34 OVER ABBOTTS		2237 22															_											
7 0110 1 111	(HIGH POINT ROAD)	D-0101	CREEK.		2231 22																										
	יייייייייייייייייייייייייייייייייייייי	DIV																													
							ONOTE	TION:																							
						UNDER C	CONSTRUCT	IIUN												_											

DIVISION 9					TOTAL	PRIOR					TYPE	OF WORK	/ ESTIMATED	COST IN	THOUSAN	IDS / PROJE	ECT BREAK	(S				
		ID				YEARS			STATE	TRANSPOR	TATION PROG	RAM		<b>1</b>		D	EVELOPME	NTAL PR	OGRAM			UNFUNDED
COUNTY	ROUTE/CITY	NUMBER	LOCATION / DESCRIPTION	LENGTH		(THOU) FUNDS FY 2	2015	FY 2016	FY 2017	FY 2	018 FY	2019	FY 2020	F	Y 2021	FY 202	2 F	Y 2023	FY 2024	FY	2025	FUTURE YEARS
<u>FEDEF</u> FORSYTH	RAL BRIDGE PROJECTS SR 1100 (LASATER ROAD)	B-5152 HF	REPLACE BRIDGE NO. 95 OVER BLANKET CREEK IN CLEMMONS.		760	100 HFB HFB		R 60	C 600					$\exists  oxdapsymbol{oxdapsymbol{oxed}}$								
						PLANNING / DESIG	GN IN PROG	RESS							1	1 1						
FORSYTH	SR 1611 (MAIN STREET)	B-5771 HF	REPLACE BRIDGE NO. 16 OVER MUDDY CREEK IN BETHANIA.		1870	HFB HFB							R 170	С	1700							
FORSYTH	SR 2264 (AKRON DRIVE)	B-4746 DIV	REPLACE BRIDGE NO. 229 OVER NORFOLK SOUTHERN RAILROAD IN WINSTON-SALEM.		7000	370 STPOFF R	300		C 6330													
		DIV				PLANNING / DESIG	GN IN PROG	RESS														
FORSYTH	SR 2377 (OLD GREENSBORO ROAD)	B-4509	REPLACE BRIDGE NO. 210 OVER SALEM CREEK IN WINSTON-SALEM.		866	11 STPOFF STPOFF								$\exists  \boxplus$			R	80	C 775			
	no <i>au</i> j	DIV																				
FORSYTH	SR 2667 (HASTINGS HILL	B-4511	REPLACE BRIDGE NO. 201 OVER KERNER'S MILL CREEK IN WINSTON-SALEM.		1584	384 STPOFF C 1	1200															
	ROAD)	TRN																				
FORSYTH	SR 2999 (HAMPTON ROAD)	B-5781	REPLACE BRIDGE NO. 109 OVER NORFOLK SOUTHERN RAILROAD.		1320	RIGHT OF WAY IN HFB HFB	PROGRESS							R	120		C	1200				
		HF																				
						COORDINATE WIT								<del>-</del>								
DAVIDSON DAVIE FORSYTH ROWAN	VARIOUS	BD-5109	DIVISION 9 PURCHASE ORDER CONTRACT BRIDGE REPLACEMENT PROJECTS AT SELECTED LOCATIONS.		16947		200 1800				+++			<u> </u>								
STOKES		DIV																				
FORSYTH	ROBINHOOD ROAD	B-5775	REPLACE BRIDGE NO. 275 OVER NC 67 IN		4950	IN PROGRESS - B	RIDGE PUR	CHASE ORDER C	ONTRACT (BPO	C)		1 1	1 1	R	450		<del></del>	1				
ronstin	NOBINIOUD NOAD	HF	WINSTON-SALEM.		4950	HFB									430	C 4500						
FORSYTH	SALISBURY RIDGE ROAD	B-5770 DIV	REPLACE BRIDGE NO. 243 OVER NC 150 IN WINSTON-SALEM.		4683	150 STPOFF STPOFF			R 216		317			$\exists  \equiv$								
		DIV				PLANNING / DESIG	GN IN PROG	RESS														
MUNIC	CIPAL BRIDGE PROJECTS																					
FORSYTH	GLADE STREET	B-2882	REPLACE BRIDGE NO. 387 OVER PETERS CREEK IN WINSTON-SALEM.		575	STPOFF L STPOFF L					R		C 10 C 105									
		DIV																				
						PLANNING / DESIG	GN / RIGHT (	DF WAY / CONST	RUCTION BY C	TY OF WINSTO	N-SALEM - MUN	IICIPAL BRID	GE									

ID COST COST						TOTAL				TY	PE OF WOF	RK / ESTIMATED (	COST IN THOUSA	NDS / PROJECT	BREAKS			
Country   Coun			חו						STATE TRANS	PORTATION PR	OGRAM			DEVE	LOPMENTAL PR	OGRAM		UNFUNDED
Tright   No. 0. 19   19   19   19   19   19   19   19				LOCATION / DESCRIPTION	LENGTH			FY 2016	FY 2017	FY 2018	FY 2019	FY 2020	FY 2021	FY 2022	FY 2023	FY 2024	FY 2025	FUTURE YEARS
PARTITION   1987   19		REYNOLDS PARK		CREEK AND BRIDGE NO. 87 OVER BRUSHY		4929												
PARMINI   PROJECTS							RIGHT OF WAY IN PROGRES	S BY CITY OF WINSTON-	I-SALEM - MUNICIP	AL BRIDGE								
MINISTRATE   PROJECTS   PROJECT	FORSYTH	WEST FIRST STREET				1024	L		14 C									
NATIONAL   PROPERTY   PROPERTY							PLANNING / DESIGN IN PRO	GRESS BY CITY OF WINS	STON-SALEM - MU	NICIPAL BRIDGE								
DAME   PORTINE   PORTINE																		
MAZARD F-UMMATON POLECTS   MATURAL TRIBLE AREA (DISSONAL LADE)   MAT	DAVIE FORSYTH ROWAN	VARIOUS	EE-4909			16572	16572											
MAZARD E-MINISTON PROJECTS   ST 400F   ST 40							IN PROGRESS											
FORSYTH   SR 1873   SR 490F   EAST OF RR 1875   MINISTRAL AT TWO CULK CRITS.   SR 2002   COUNTRIES COUNT	HAZAF	RD ELIMINATION PROJECTS																
FORSYTH   SR 2692   W-SDM   SR 2692   SAINMILL ROAD) AND SR 4205   PRED ROAD) IMPROVE INTERSECTIONS.   2090   20		SR 1173	SF-4909F	WEST OF SR 1175 (HAUSER ROAD). INSTALL	_	29	29											
COMMERCIAN   CONTROL   C							UNDER CONSTRUCTION											
PORSYTH	FORSYTH		W-5304	SR 2693 (SAWMILL ROAD) AND SR 4203 (REID ROAD). IMPROVE INTERSECTIONS.		2090	2090											
MAIN STREET];   40 / US 42 / I/N C 1970 NORTH OF SR 4/27   (SOUTH CHERNY STREET), AND SR 24/28   (SOUTH CHERNY STREET) SOUTH AND STREET SOUTH AND							UNDER CONSTRUCTION											
DAVIDSON VARIOUS DAVIE FORSYTH ROWAN STOKES  CONGESTION MITIGATION PROJECTS FORSYTH VARIOUS EX  UPGRADE CITY OF WINSTON-SALEM SIGNAL SYSTEM.  DIVISION 9 RUMBLE STRIPS, GUARDRAIL, 3890 3890  DIVISION 9 RUMBLE STRIPS, GUARDRAIL, 3890 3890  DIVISION 9 RUMBLE STRIPS, GUARDRAIL, 3890 3890  DIVISION PURCHASE ORDER CONTRACT (DPOC) - IN PROGRESS  DIVISION PURCHASE ORDER CONTRACT (DPOC) - IN PROGRESS  17651 17651	FORSYTH	MAIN STREET); SR 2648 (OLD		40 / US 421 / NC 150 TO NORTH OF SR 4278 (SOUTH CHERRY STREET), AND SR 2648 (OLD WINSTON ROAD), WEST OF SOUTH CHERRY STREET TO SOUTH MAIN STREET IN KERNERSVILLE. SAFETY IMPROVEMENTS, INCLUDING RAISED MEDIAN, TURN LANES, ADDITIONAL LANE, ROUNDABOUT, AND INTERSECTION	0.7	3279	HSIP U 361	C 2000										
DAVIE FORSYTH ROWAN STOKES  SEECTED LOCATIONS.  SEECTED LOCATIONS.  DIVISION PURCHASE ORDER CONTRACT (DPOC) - IN PROGRESS  DIVISION PURCHASE ORDER CONTRACT (DPOC) - IN PROGRESS  CONGESTION MITIGATION PROJECTS FORSYTH VARIOUS C-5224 UPGRADE CITY OF WINSTON-SALEM 17651 17651 EX SIGNAL SYSTEM.							PLANNING / DESIGN IN PRO	GRESS										
CONGESTION MITIGATION PROJECTS  FORSYTH VARIOUS  C-5224 UPGRADE CITY OF WINSTON-SALEM 17651 17651  EX SIGNAL SYSTEM.	DAVIE FORSYTH ROWAN	VARIOUS	W-5209	SAFETY AND LIGHTING IMPROVEMENTS AT		3890	3890											
FORSYTH VARIOUS C-5224 UPGRADE CITY OF WINSTON-SALEM 17651 17651  EX SIGNAL SYSTEM.							DIVISION PURCHASE ORDER	R CONTRACT (DPOC) - IN	N PROGRESS									
EX SIGNAL SYSTEM.																		
UNDER CONSTRUCTION	FORSYTH	VARIOUS				17651												
							UNDER CONSTRUCTION											

					TOTAL PRIOR					TYPE OF WOR	KK / ESTIMATED C	OSI IN THOUSAL	NDS / PROJECT	BHEAKS			
		ID			PROJ YEARS COST COST			STATE T	RANSPORTATIO	N PROGRAM			DEVE	LOPMENTAL PR	ROGRAM		UNFUNDED
COUNTY	ROUTE/CITY	NUMBER	LOCATION / DESCRIPTION	LENGTH	(THOU) (THOU) FUNDS	FY 2015	FY 2016	FY 2017	FY 2018	FY 2019	FY 2020	FY 2021	FY 2022	FY 2023	FY 2024	FY 2025	FUTURE YEARS
	STION MITIGATION PROJE	CTS				_	•				_	•					_
CASWELL DAVIDSON FORSYTH GUILFORD MONTGOMERY RANDOLPH ROCKINGHAM	VARIOUS	C-4936	PIEDMONT AUTHORITY FOR REGIONAL TRANSPORTATION (PART). IMPLEMENT A REGIONAL AIR QUALITY AWARENESS PROGRAM.		714 714												
		EX															
					IN PROG	RESS BY PIEDMONT			SPORTATION								
DAVIDSON FORSYTH GUILFORD	VARIOUS	C-5609	PROJECTS TO IMPROVE CONGESTION AND AIR QUALITY IN THE HIGH POINT MPO.		2554 CMAQ		C 1277	C 1277									
		EX															
FORSYTH	VARIOUS	C-5142 EX	INTERIM WINSTON-SALEM TRAFFIC SIGNAL SYSTEM UPGRADES IN TWO PHASES.		435 435 EX A												
					EX B	PHASE II - UNDEF	R CONSTRUCTION	BY CITY OF WINS	TON-SALEM								
FORSYTH	VARIOUS	C-4981 EX	INSTALL INTELLIGENT TRANSPORTATION SYSTEM (ITS) DEVICES AT SELECTED LOCATIONS IN WINSTON-SALEM.		326 326												
					PLANNII	NG / DESIGN / RIGHT	OF WAY / CONSTR	RUCTION BY CITY	OF WINSTON-SAL	EM - IN PROGRESS	3						
DAVIDSON DAVIE FORSYTH	VARIOUS	C-5620	PROJECTS TO IMPROVE CONGESTION AND AIR QUALITY IN THE WINSTON-SALEM URBAN AREA MPO.		3568 CMAQ		C 1784	C 1784									
10.01		EX															
	STATE PROJECTS							1==1 - 1==	11	1==11==				, , ,			
DAVIDSON ROWAN	1-85	I-2304 TRN	NORTH OF SR 2120 (LONG FERRY ROAD) IN ROWAN COUNTY TO US 29-52-70/I-85 BUSINESS IN DAVIDSON COUNTY. ADDITIONAL LANES AND YADKIN RIVER BRIDGE RECONSTRUCTION. (PROJECT INCLUDES B-3833).	6.8	NHP NHP TRN AC	RG 505 AC CG 16207 AC RG 466 AD NORTH OF SR 212 NORTH OF NC 150	RG 466 AD	CG 16199 AC RG 466 AD ROAD) IN ROWAN C	CG 16198 AC RG 466 AD COUNTY TO NORTH	CG 14672 AC RG 457 AD OF NC 150 IN DAV	CG 4110 AC RG 492 AD	RG 533 AC CG 4110 AC RG 492 AD CLUDING YADKIN RI		DMPLETE			
					TRN AF INCLUDI	NORTH CAROLINA IMPLEMENTATION ES B-3833; GARVEE I NANCE DISCRETION	N OF INTELLIGENT BOND FUNDING: \$1	TRANSPORTATION TO THE TRANSPORTATION TO THE TRANSPORTATION FOR	ON SYSTEM (ITS) -	UNDER CONSTRU		2021; \$111.7 MILLIO	N FOR CONSTRUC	TION, SECTIONS A	AC, PAYBACK FY 2	2010-2021; TIGER A	WARD / INTERSTATE
ROWAN	I-85	I-5858 SW	1.3 MILES NORTH OF SR 2539 (PEACH ORCHARD RD) TO 0.8 MILE NORTH OF SR 2528 (JULIAN RD) IN SALISBURY. PAVEMENT REHABILITATION.	1	1250 NHPIM						C 1250						
					COORDI	NATE WITH I-5505, I-	5741 AND I-5859										
ROWAN	I-85	I-5741 SW	US 601 TO 0.5 MILE SOUTH OF US 52 IN SALISBURY. PAVEMENT REHABILITATION.	1	2271 NHPIM		C 2271										
					COORDI	NATE WITH I-5505, I-	5858 AND I-5859										
ROWAN	I-85	I-5505	US 52 (INNES STREET) AND US 601 (JAKE ALEXANDER BOULEVARD) INTERCHANGES. STABILIZE SLOPES, REPLACE EMERGENCY LANE / SHOULDER , AND RESEAL JOINTS.		80 80												
					PROGR/	AMMED FOR PLANNI	NG AND ENVIRON	MENTAL STUDY O	NLY - IN PROGRES	SS - COORDINATE V	WITH I-5741, I-5858 A	ND I-5859					
ROWAN	I-85 / US 601	I-5824 SW	0.5 MILE NORTH OF SR 1505 (MOUNT HOPE CHURCH ROAD) TO 1.3 MILES NORTH OF SR 2539 (PEACH ORCHARD ROAD). PAVEMENT REHABILITATION.		4552 NHPIM					C 4552							

					TOTAL					TYPE OF WO	RK / ESTIMATED CO	SI IN I HOUSAI	NDS / PROJECT	BHEAKS			
		ID			PROJ COST	YEARS COST		STATE T	RANSPORTATIO	N PROGRAM			DEVE	LOPMENTAL PR	OGRAM		UNFUNDED
COUNTY	ROUTE/CITY	NUMBER	R LOCATION / DESCRIPTION	LENGTH		(THOU) FUNDS FY 2015	FY 2016	FY 2017	FY 2018	FY 2019	FY 2020	FY 2021	FY 2022	FY 2023	FY 2024	FY 2025	FUTURE YEARS
·	RSTATE PROJECTS																
ROWAN	I-85	I-4718 TRN	CABARRUS COUNTY LINE TO NC 152. REPAIR PAVEMENT AND OVERLAY.	5	7595	6271 NHP CG 331	CG 331	CG 331	CG 331								
						PROJECT COMPLETE - GAR	VEE BOND FUNDIN	G \$3.4 MILLION; F	AYBACK FY 2007 -	FY 2018							
CABARRUS ROWAN	I-85	I-3802	NC 73 IN CABARRUS COUNTY (EXIT 55) TO US 29/US 601 CONNECTOR (EXIT 68) IN ROWAN COUNTY. WIDEN TO EIGHT LANES.		413548	82109 NHP C 53673 A CMAQ	C 53673 A  RG 1025 B  R 1200 B  U 2753 B  M 1471 B  CG 9533 B  C 10000 B  C 1334 B  RUS COUNTY (EXIT 6	RG 1025 B R 1200 B CG 9533 B C 10000 B C 1333 B	C 1900 AA RG 1025 B R 1200 B CG 9533 B C 10000 B C 1333 B	RG 1025 B		RG 1025 B  CG 9533 B  TION	RG 1025 B	RG 1025 B	RG 1025 B	RG 1025 B	RG 2050 B  CG 19066 B
						SW B LANE STREET (E	XIT 63) IN CABARRU	JS COUNTY TO US	29/US 601 CONNE	CTOR (EXIT 68) IN	ROWAN COUNTY - PL	ANNING / DESIGN	I IN PROGRESS - D	DESIGN-BUILD PRO	JECT		
						PART B INCLUDES B-5365 A	ND I-3610 - PART B	GARVEE BOND F	UNDING \$10 MILLIC	ON FOR RIGHT OF		N FOR CONSTRUC	TION - PAYBACK	FY 2016 - FY 2027			
ROWAN	I-85	I-5859 SW	0.4 MILE NORTH OF SR 1002 (OLD CONCORD RD) TO SR 1002 (BRINGLE FERRY RD) IN SALISBURY. PAVEMENT REHABILITATION.	) 1.4	1900	NHPIM					C 1900						
						COORDINATE WITH I-5505, I	-5741 AND I-5858										
ROWAN	NC 152	I-3610	WEST OF US 29 / US 601 TO EAST OF I-85 IN CHINA GROVE. REVISE INTERCHANGES WITH US 29 / US 601 AND WITH I-85, AND IMPROVE CORRIDOR.														
						INCLUDED IN 1-3802											
URBA	AN PROJECTS						-										
ROWAN	SR 2528 (JULIAN ROAD)	U-5738	US 601 (JAKE ALEXANDER BOULEVARD) TO SR 2667 (SUMMIT PARK DRIVE) IN SALISBURY. WIDEN TO MULTILANES.	1.3	11514	T					R 814 U 98	C 10602					
		DIV									_						
ROWAN	NEW ROUTE	U-5820	BENDIX DRIVE TO US 52 AT NEWSOME	0.6	1865	Т					R 1015						
		DIV	ROAD IN SALISBURY. CONSTRUCT A NEW MULTILANE ROADWAY.			<u> T                                    </u>		1				C 850					
						STI FUNDING ELIGIBILITY D	ETERMINATION PE	NDING									
ROWAN	NEW ROUTE	U-5608	SR 1211 (KIMBALL ROAD) EXTENSION, NORTH CHAPEL STREET TO SR 1221 (BOSTIAN ROAD) IN LANDIS. CONSTRUCT TWO-LANE CONNECTOR ON NEW LOCATION.	0.6	9350	500 STPDA S(M) STPDA S(M) STPDA STPDA STPDA S(M) STPDA S(M) STPDA S(M) S(M) S(M) S(M) S(M) S(M) S(M) S(M)		R 2640 R 660 U 960 U 240	C 3480 C 870								
		DIV				<del></del>		1 1	, 5, 0,0,	<del></del>				<del> </del>			
						PLANNING / DESIGN IN PRO	GRESS										
ROWAN	NEW ROUTE	U-5541	ACCESS ROAD OFF SR 2528 (HEILIG ROAD).		1435	75 T C 583											
		DIV	CONSTRUCT ROADWAY TO SERVE NEW MANUFACTURING SITE NEAR SALISBURY.			O C 777											
						"O" FUNDING REFLECTS NO	DEPARTMENT OF	COMMERCE PAR	TICIPATION - PLANI	NING / DESIGN IN	PROGRESS						
CABARRUS ROWAN	VARIOUS	U-5614 DIV	STP-DA IN THE CABARRUS-ROWAN METROPOLITAN PLANNING ORGANIZATION (MPO) AREA.		24900	STPDA L	C 1020 C 255			C 2700 C 675	C 2700	C 2700 C 675	C 2700 C 675	C 2700 C 675	C 2700 C 675	C 2700 C 675	

•				ΤΟΤΔΙ	PRIOR					TYPE OF V	ORK / ESTIMAT	ED COST IN THO	OUSANDS / PR	OJECT BREAK	KS			
	ID			PROJ	YEARS			STATE 1	RANSPORTAT	ION PROGRAM				DEVELOPME	ENTAL PRO	GRAM		UNFUNDED
ROUTE/CITY		LOCATION / DESCRIPTION	LENGTH			FY 2015	FY 2016	FY 2017	FY 2018	FY 2019	FY 2020	FY 20	021 FY 2	2022 F	Y 2023	FY 2024	FY 2025	FUTURE YEAR
RAL BRIDGE PROJECTS																		
US 29; NC 152		34 OVER NORFOLK SOUTHERN RAILROAD AND US 29 IN CHINA GROVE.		150	150													
						IN I-3802												
NC 8 / NC 49	B-4626 SW	PRESERVATION TREATEMENT TO BRIDGE		6898	NHPB NHPB NHPB				R 300 U 300		C 3083	C 308	32					
					DI ANNING	/ DESIGN IN DDO	ODECC.											
NC 150	B-5767	REPLACE BRIDGE NO. 63 OVER KERR		2090	HFB	/ DESIGN IN PRO	ARESS				R 190	$\neg \vdash \vdash$				$\overline{}$		
	HF	CREEK.			HFB							C 190	00					
NC 801	B-5778	REPLACE BRIDGE NO. 61 OVER FOURTH		3520	HFB							R 32		2000				
	HF	CHEEK.			HER								3	3200		1 1	1 1 1	
SR 1004 (STOKES FERRY	B-4808	REPLACE BRIDGE NO. 141 OVER SOUTH SECOND CREEK.		2150	300 STPON HFB	R 300	C 1550											
ROAD)	DIV																	
					PLANNING	/ DESIGN IN PRO	GRESS											
SR 1348 (GOLD FISH ROAD)		REPLACE BRIDGE NO. 122 OVER AN UNNAMED CREEK.		595	100 STPOFF STPOFF					R 45	C 450							
	DIV																	
SR 1724 (HURLEY	B-5772	REPLACE BRIDGE NO. 66 OVER NORFOLK		1625	STPOFF	/ DESIGN IN PRO	GRESS				R 77	$\neg \vdash$			1 1	1 1		
SCHOOL ROAD)	DIV	SOUTHERN RAILROAD.			STPOFF								C 1	1548				
SR 1735 (GOODNIGHT ROAD)	B-5366	REPLACE BRIDGE NO. 19 OVER SLOANS CREEK.		1585	100 HFB HFB			R 135	C 1350									
	HF																	
CD 1750	B-4629	DEDI ACE BRIDGE NO 6 OVER BACK CREEK	<u> </u>	1212		/ DESIGN IN PRO	GRESS	I RI 1101			1 1 1		1 1 1	1 1 1		1 1	<del> </del>	
(BELK ROAD)	HF	NEFEACE BRIDGE NO. 0 OVER BACK CREEK	· ·	1312	HFB			111111111111111111111111111111111111111	C 1185									
					PROJECT	PART OF LOW-IM	ACT BRIDGE PRO	GRAM (LIBR)										
SR 1986 (MT. VERNON ROAD)		REPLACE BRIDGE NO. 50 OVER NAILS BRANCH.		595	100 STPOFF STPOFF	R 45	C 450											
					PLANNING	/ DESIGN IN PRO	GRESS - DIVISION	PURCHASE ORDE	R CONTRACT (E	POC)								
SR 2539 (PEACH ORCHARD ROAD)	B-5769 DIV	REPLACE BRIDGE NO. 200 OVER TOWN CREEK.		606	STPOFF STPOFF									R	29	C 577		
	NC 152  NC 152  NC 152  NC 152  NC 87 NC 49  NC 801  NC 801  SR 1004 (STOKES FERRY ROAD)  SR 1348 (GOLD FISH ROAD)  SR 1724 (HURLEY SCHOOL ROAD)  SR 1735 (GOODNIGHT ROAD)  SR 1759 (BELK ROAD)  SR 1986 (MT. VERNON ROAD)	NC 8 / NC 49	ROUTE/CITY   NUMBER   LOCATION / DESCRIPTION	ROUTE/CITY   NUMBER   LOCATION / DESCRIPTION   LENGTH	ROUTE/CITY	ROUTECITY   NUMBER   LOCATION / DESCRIPTION   LENGTH (THOU) (THOU) FUNDS	ROUTE/CITY	ROUTE/CITY	ROUTEICITY	ROUTECITY	ROLIFECITY	ROUTECHTY NUMBER LOCATION / DESCRIPTION   LENGTH (THOU) (THOU) FUNDS FY 2015	### ROUTE/CITY NUMBER LOCATION / DESCRIPTION LENGTH (THOU) (THOU) FV 2015 FV 2015 FV 2016 FV 2017 FV 2018 FV 2019 FV 2010 FV 2	PART   PART	NO.   10   10   10   10   10   10   10   1	ROUTEOTY NUMBER LOCATION DESCRIPTION LENGTH (FIND) (FIND) FUNDS PY 2015 FY 2015 FY 2017 FY 2019 FY 201	SCHEDOTY   MAIN   MAI	PAGE   PAGE

#### TYPE OF WORK / ESTIMATED COST IN THOUSANDS / PROJECT BREAKS

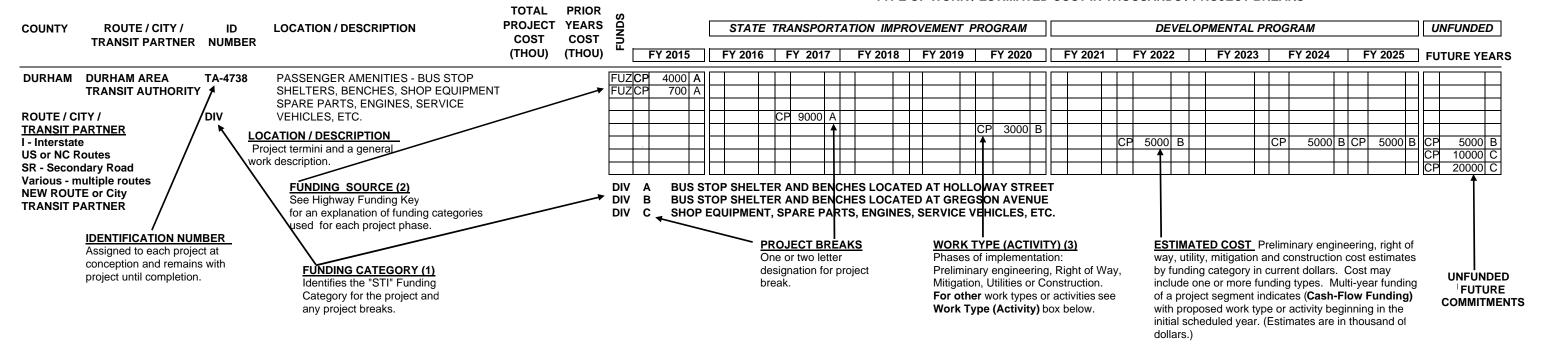
					TOTAL						TIPE OF WO	ORK/ESTIMATED		ANDS / PROJEC	I DREAKS			
		ID				YEARS COST			STATE TRA	ANSPORTATIOI	N PROGRAM			DEV	ELOPMENTAL P	ROGRAM		UNFUNDED
COUNTY	ROUTE/CITY	NUMBER	LOCATION / DESCRIPTION	LENGTH		(THOU) FUNDS	FY 2015	FY 2016	FY 2017	FY 2018	FY 2019	FY 2020	FY 2021	FY 2022	FY 2023	FY 2024	FY 2025	FUTURE YEARS
	AL BRIDGE PROJECTS																	
DAVIDSON	VARIOUS	BD-5109	DIVISION 9 PURCHASE ORDER CONTRACT BRIDGE REPLACEMENT PROJECTS AT		16947		R 200 C 1800					++-+	+	+	+++	++-+	+	
DAVIE FORSYTH			SELECTED LOCATIONS.			SIPOFF	C  1800						1					
ROWAN																		
STOKES																		
		DIV																
						IN PROGRI	ESS - BRIDGE PUF	RCHASE ORDER CON	NTRACT (BPOC)				-					
DAVIDSON	ATION PROJECTS VARIOUS	FF-4909	ECOSYSTEM ENHANCEMENT PROGRAM		16572	16572												
DAVIE	VAIIIOOO	LL 4000	FOR DIVISION 9 PROJECT MITIGATION.		10072	10072												
FORSYTH																		
ROWAN STOKES																		
STORES																		
						IN PROCES	ECC											
HAZAD	D ELIMINATION PROJECTS					IN PROGR	L33						-					
ROWAN	US 52	W-5316	SR 2342 (GOLD KNOB ROAD), SR 2319		3013	1913 HSIP	C 1100	П					1					
		SW	(CRESCENT ROAD), AND SR 2382 (ANTHONY ROAD). INTERSECTION IMPROVEMENTS.										·		<u> </u>	<u> </u>		<u> </u>
			HOAD). INTERSECTION IMPROVEMENTS.															
							WAY IN PROGRES	SS										
ROWAN	NC 801;	W-5314	NC 801 AT SR 2048 (COOL SPRINGS ROAD / WOODLEAF ROAD), SR 1951 (PARKS ROAD)		1019	100 HSIP HSIP	R 119	C 800					+		++++	++-+	+	
	SR 1951 (PARKS ROAD)		AT SR 2048 (WOODLEAF ROAD) AND NC 801			Hoir		<u> </u>	1 1 1		1 1 1		. <u> </u>					
	(FAIRC HOAD)	REG	AT SR 2004 (WOODLEAF BARBER ROAD / QUARRY ROAD). WIDENING, INTERSECTION															
			REALIGNMENT, TURN LANES AND GEOMETRIC IMPROVEMENTS.															
			GLOMETTIC IMPTIOVEMENTS.				/ <b></b>											
							/ DESIGN IN PRO	GHESS					-					
ROWAN	SR 1004 (STOKES FERRY	W-5303	SR 2380 (ODDIE ROAD). INTERSECTION IMPROVEMENTS.		230	230												
	ROAD)																	
	,																	
							NSTRUCTION - LE	ET WITH B-4257										
ROWAN	SR 1221	W-5516	SR 1210 (OLD BEATTY FORD ROAD) / SR	2.9	16800		C 4215											
	(OLD BEATTY FORD ROAD)		1221 (BOSTIAN ROAD) TO SR 1337 (LENTZ ROAD). RELOCATE EXISTING			1	C 10885						J <u> </u>					
	nOAD)	DIV	ROAD WITH GRADE SEPARATION OVER I-85.															
						RIGHT OF	WAY IN PROGRES	SS										
ROWAN	SR 1221	W-5313	SR 2335 (LOWER STONE CHURCH ROAD) TO	7.4	15635				C 2333	C 2333								
	(OLD BEATTY		SR 1337 (LENTZ ROAD). WIDEN AND INSTALL RUMBLE STRIPS.	•							<u> </u>		. <u> </u>		<u> </u>			
	FORD ROAD)		NUMBLE STRIPS.															
		DIV																
						DICUT OF	WAY IN DDOOD	20										
DAVIDOON	VARIOUS	W 5000	DIVICION O DUMPI E OTDIDO OUADDOS."		0000		WAY IN PROGRES						_					
DAVIDSON DAVIE	VARIOUS	W-5209	DIVISION 9 RUMBLE STRIPS, GUARDRAIL, SAFETY AND LIGHTING IMPROVEMENTS AT		3890	3890												
FORSYTH			SELECTED LOCATIONS.															
ROWAN																		
STOKES																		
						DIVISION F	PURCHASE ORDER	R CONTRACT (DPOC)	) - IN PROGRESS									
									,									

DIV - Division Category EX - Exempt Category HF - State Dollars (Non STI) REG - Regional Category SW - Statewide Category TRN - Transition Project

DIVISION 9					TOTAL PRIOR				TYPE OF	WORK / ESTIMATE	D COST IN	N THOUSAN	NDS / PROJEC	T BREAKS			
		ID			PROJ YEARS COST COST		STATE TR	RANSPORTATIO	N PROGRAM	1			DEV	ELOPMENTAL PR	ROGRAM		UNFUNDED
COUNTY	ROUTE/CITY	NUMBER	R LOCATION / DESCRIPTION	LENGTH	(THOU) (THOU) FUNDS FY 2015	FY 2016	FY 2017	FY 2018	FY 2019	FY 2020		FY 2021	FY 2022	FY 2023	FY 2024	FY 2025	FUTURE YEAR
CONGE ROWAN	ESTION MITIGATION PROJE NEWSOME ROAD	<u>C-5160</u> C-5160 EX	CITY OF SALISBURY - CONSTRUCT BIKE LANES.		CMAQ PE 11  L PE 3  CMAQ R 101  L R 25  CMAQ C 1005  L C 251												
ROWAN	VARIOUS	C-4908	CONSTRUCT SIDEWALKS AT SELECTED LOCATIONS IN SALISBURY.		PLANNING / DESIGN / RIGHT  1260 389	OF WAY / CONSTRU	UCTION BY CITY	DE SYLISBORY									
		EX			EX A BRENNER AVENUEX EX B SPORTS COMPLIEX C SALISBURY HIGH EX D ARLINGTON AVE EX E LONG STREET T EX F SR 1002 (BRINGL EX G US 601 (JAKE AL EX H "D" AVENUE TO	O NEWSOME ROAD E FERRY ROAD) TO EXANDER BOULEVA SUNSET DRIVE	O CELEBRATION I OUS STREETS ARI PARKING LOT - CO SR 1004 (STOKES IRD) - IN PROGRE	DRIVE AND SOUT OUND HIGH SCHO OMPLETE FERRY ROAD) - SS	H BOUNDARY : DOL - COMPLE	TE		HILLS STRE	EET - COMPLETI	E			
ROWAN	VARIOUS	C-5553	CITY OF SALISBURY SIGNAL SYSTEM		PLANNING / DESIGN / RIGH	OF WAY / CONSTRI	UCTION BY CITY (	OF SALISBURY									
HOWAII	VALIGOO	EX	REPLACEMENT.		0203												
					UNDER CONSTRUCTION						<u> </u>						
CABARRUS ROWAN	VARIOUS	C-5603	PROJECTS TO IMPROVE CONGESTION AND AIR QUALITY IN THE CABARRUS-ROWAN MPO.		3268 CMAQ	C 1634	C 1634						<u>                                     </u>		1 1 1		J [
ROWAN	VARIOUS	C-5158	CONSTRUCT SIDEWALKS ON KERN STREET SALISBURY AVENUE, CROOK STREET, OAK STREET AND BALFOUR QUARRY ROAD IN GRANITE QUARRY.		CMAQ PE 29 L PE 7 CMAQ R 4 L R 1 CMAQ L R 1	C 325 C 81											
		EX															
					PLANNING / DESIGN / RIGH	OF WAY / CONSTRU	UCTION BY TOWN	I OF GRANITE QU	IARRY								
ROWAN	CATAWBA COLLEGE	C-4911 EX	EXPANSION OF AIR QUALITY OUTREACH PROGRAM TO REDUCE OZONE AIR POLLUTION.		1088 1088												
CABARRUS	CHARLOTTE	C-5536	MECKLENBURG COUNTY AIR QUALITY -		IN PROGRESS BY CATAWB	COLLEGE											_
GASTON IREDELL LINCOLN MECKLENBURG ROWAN UNION	CHARLOTTE	0-3330	GRADE (GRANTS TO REPLACE AGING DIESEL ENGINS). REPLACE, REPOWER OR RETROFIT AGING DIESEL VEHICLES AND EQUIPMENT.		300 300												
		EX															
					IN PROGRESS												

5,,,,,,,,,,,,,,,,,,,,,,,,,,,,,,,,,,,,,,					TOTAL	PRIOR					TYPE	OF WORK	/ ESTIMATI	ED COST	IN THOUS	NDS / PROJEC	T BREAKS			
		ID				YEARS			STATE	RANSPORTA	TION PROG	RAM				DE	VELOPMENTAL F	PROGRAM		UNFUNDED
COUNTY	ROUTE/CITY	NUMBER	LOCATION / DESCRIPTION	LENGTH			FY 2015	FY 2016	FY 2017	FY 201	8 FY	2019	FY 2020		FY 2021	FY 2022	FY 2023	FY 2024	FY 2025	FUTURE YEARS
INTEI STOKES	RSTATE PROJECTS US 52 / FUTURE I-74	I-5887 DIV	SR 1102 (TRINITY CHURCH ROAD) NEAR KING. CONVERT EXISTING GRADE SEPARATION TO FULL-MOVEMENT INTERCHANGE.		11190	T T												R 930	C 10260	
	N PROJECTS																			
DAVIDSON DAVIE FORSYTH STOKES	VARIOUS	U-5506 DIV	SMALL ROADWAY PROJECTS IN THE WINSTON-SALEM URBAN AREA METROPOLITAN PLANNING ORGANIZATION (MPO) AREA.		7000	STPDA (	E 140													
DANIBOON	VARIOUS	11 5000	WINGTON OAL EN UDDAN ADEA		20005	PLANNING /	/ DESIGN / RIGHT	OF WAY / CONSTR	UCTION BY OTH	ERS		1410	C 4011		1011	I O 4011	0 4011	L C   4044	C  4044	
DAVIDSON DAVIE FORSYTH STOKES	VARIOUS	U-5022	WINSTON-SALEM URBAN AREA METROPOLITAN PLANNING ORGANIZATION (WSUAMPO) STPDA FUNDS - RESERVED FOF FUTURE PROGRAMMING.		30885	STPDA			1 1 1		<u>                                     </u>	1419	C 4911		4911	C 4911	C 4911	C 4911	C 4911	
		DIV																		
DAVIDSON DAVIE FORSYTH STOKES	VARIOUS	U-4951	WINSTON-SALEM URBAN AREA METROPOLITAN PLANNING ORGANIZATION PLANNING (PL) SUPPLEMENT.		4990	4790 STPDA PE								3 E						
0.01120		DIV																		
						FORMERLY	U-9999D - IN PRO	OGRESS												
DAVIDSON DAVIE FORSYTH STOKES	VARIOUS	U-4742	INTERSECTION IMPROVEMENT PROJECTS IN THE WINSTON-SALEM URBAN AREA METROPOLITAN PLANNING ORGANIZATION (WSUAMPO) AREA.		8334	7834 STPDA PE L PE STPDA F L F	E 40 E 10 R 80													
		DIV																		
						PLANNING /	/ DESIGN / RIGHT	OF WAY / CONSTR	UCTION BY OTH	IERS - IN PROG	RESS									
FEAS STOKES	IBILITY STUDIES US 311	FS-1509B	NC 65 IN VICINITY OF SR 1928 (STOKESBURG ROAD) IN WALNUT COVE. UPGRADE INTERSECTION WITH RAILROAD CROSSING IMPROVEMENTS.	à																
						SCHEDULED	D FOR FEASIBILI	TY STUDY												
STOKES FEDE	RAL BRIDGE PROJECTS US 52	B-4645 SW	REPLACE BRIDGE NO. 29 AND BRIDGE NO. 30 OVER LITTLE YADKIN RIVER.		7903	7903														
STOKES	SR 1484 (DAN GEORGE ROAD)	B-5784 DIV	REPLACE BRIDGE NO. 125 OVER NORTH DOUBLE CREEK.		1139	UNDER CON STPOFF STPOFF	NSTRUCTION		Н							$\Box$		R 54	C 1085	
STOKES	SR 1674 (SHEPPARD MILL ROAD)	B-5766 DIV	REPLACE BRIDGE NO. 82 OVER DAN RIVER IN DANBURY.		4568	STPOFF STPOFF			Н						218	C 4350				

					TOTAL	PRIOR					TYPE OF WO	ORK / ESTIMATED (	COST IN THOUS	ANDS / PROJEC	BREAKS			
					PROJ	YEARS			STATE	RANSPORTATIO	N PROGRAM			DEV	ELOPMENTAL PR	OGRAM		UNFUNDED
COUNTY	ROUTE/CITY	ID Number	LOCATION / DESCRIPTION	LENGTH	COST (THOU)		FY 2015	FY 2016	FY 2017	FY 2018	FY 2019	FY 2020	FY 2021	FY 2022	FY 2023	FY 2024	FY 2025	FUTURE YEARS
	RAL BRIDGE PROJECTS	NOMBLI	200ATION/ BECOME HON	LENGIII	(11100)	(THOO) TONDO	1 1 2010	- 112010	112017	112010	112010	1 1 2020	112021	112022	11 2020	112027	1 1 2020	TOTOTIC TEATIO
STOKES	SR 1697 (PITZER ROAD)	B-4819	REPLACE BRIDGE NO. 105 OVER SNOW CREEK.		2033	163 HFB HFB			R 170	C 1700								
		HF																
						PLANNING /	DESIGN IN PRO	GRESS										
STOKES	SR 1961	B-5509	REPLACE BRIDGE NO. 62 OVER NEATMAN		2225	HFB					R 200							
	(BOLEJACK ROAD)		CREEK.			HFB						C 2025						
		HF																
DAVIDSON	VARIOUS	BD-5109	DIVISION 9 PURCHASE ORDER CONTRACT		16947	14947 STPOFF	R 200							TTT				
DAVIE			BRIDGE REPLACEMENT PROJECTS AT				C 1800											
FORSYTH			SELECTED LOCATIONS.															
ROWAN																		
STOKES		DIV																
		5.1																
						IN PROGRE	SS - BRIDGE PUF	RCHASE ORDER C	ONTRACT (BPOC)									
MITIG	ATION PROJECTS								· · · ·									· ·
DAVIDSON	VARIOUS	EE-4909	ECOSYSTEM ENHANCEMENT PROGRAM		16572	16572												
DAVIE			FOR DIVISION 9 PROJECT MITIGATION.															
FORSYTH																		
ROWAN STOKES																		
STORES																		
						IN PROGRE	99											
	RD ELIMINATION PROJECTS					INTIIOGILE							·					· -
DAVIDSON	VARIOUS	W-5209	DIVISION 9 RUMBLE STRIPS, GUARDRAIL,		3890	3890												
DAVIE			SAFETY AND LIGHTING IMPROVEMENTS AT															
FORSYTH			SELECTED LOCATIONS.															
ROWAN																		
STOKES																		
						DIVISION PL	URCHASE ORDER	R CONTRACT (DP	OC) - IN PROGRES	S								



#### (1) FUNDING CATEGORY

**DIV** - Division

**HF** - State Dollars (Non-STI)

**REG** - Regional

SW - Statewide

#### (2) FUNDING SOURCES KEY

C - City L - Local CMAQ - Congestion Mitigation

**DP** - Discretionary or Demonstration FBUS - Capital Program - Bus Earmark (5309)

FED - Federal Rail Funds

FEPD - Elderly and Persons with Disablity (5310)

FF - Federal Ferry

FLAP - Federal Lands Access Program

FMOD - Fixed Guideway Modifications

FMPL - Metropolitan Planning (5303)

FNF - New Freedom Program

FNS - New Starts - Capital (5309)

FNU - Non Urbanized Area Formula Program (5311)

FSPR - State Planning and Research

FUZ - Urbanized Area Formula Program (5307)

HP - Federal-Aid High Priority

JARC - Job Assistance and Reverse Commute (3037)

O - Other

RR - Rail-Highway Safety

RTAP - Rural Transit Assistance Program

S - State

S (M) - State Match

**SMAP** - Operating Assistance and State Maintenance

SRTS - Safe Routes to School

STAT - State

STHSR - Stimulus High Speed Rail

STPDA - Surface Transportation Program - Direct Attributable

**STPE -** Surface Transportation Program, Enhancements

**STPEB -** Surface Transportation Program, Enhancements (Bike)

T - State Highway Trust Funds

T2001 - State Rail Funds

TAP - Transportation Alternatives Program

TIGER DISC - TIGER Discretionary Grants

#### (3) WORK TYPE (ACTIVITY)

A - Acquisition

AD - Administrative

C - Construction

CP - Capital

I - Impementation

O - Operations

Oc - OPS Funded Capital

PE - Preliminary Engineering

PL - Planning / Design

R - Right-of-Way

					TOTAL	PRIOR				TYPE OF W	ORK / ESTIMATED	COST IN	THOUSAN	IDS / PROJE	CT BREAKS				
					PROJ	YEARS		STATE 1	RANSPORTATIO	ON PROGRAM		1 [		Di	VELOPMENT	AL PRO	GRAM		UNFUNDED
COUNTY	ROUTE/CITY	ID NUMBER	LOCATION / DESCRIPTION	LENGTH		COST (THOU) FUNDS FY 2015	FY 2016	FY 2017	FY 2018	FY 2019	FY 2020	F	Y 2021	FY 2022	FY 2	023	FY 2024	FY 2025	FUTURE YEA
<u>aviati</u> Davidson	ON PROJECTS  DAVIDSON COUNTY  AIRPORT (EXX)	AV-5749 DIV	INSTALL RUNWAY 6 MEDIUM INTENSITY APPROACH LIGHTING SYSTEM WITH RUNWAY ALIGNMENT INDICATOR LIGHTS ACROSS I-85, INCLUDING INTERCHANGE LIGHTING.		3071	T L					C 2764 C 307								
BICYC	E AND PEDESTRIAN PROJEC	TS																	
DAVIDSON DAVIE FORSYTH STOKES	VARIOUS	U-5539 DIV	STREETSCAPE IMPROVEMENT PROJECTS IN THE WINSTON-SALEM URBAN AREA METROPOLITAN PLANNING ORGANIZATION (MPO) AREA.		2126	STPDA         PE         80           L         PE         20           STPDA         R         160           L         R         40           STPDA         C         560           L         C         140	PE 10 PE 3 R 20 R 5 C 70 C 18	PE 80 PE 20 R 160 R 40 C 560 C 140											
DAVIDSON DAVIE FORSYTH STOKES	VARIOUS	U-4741 DIV	BICYCLE, PEDESTRIAN, AND TRANSPORTATION ALTERNATIVES PROGRAM (TAP)-ELIGIBLE PROJECTS IN THE WINSTON-SALEM URBAN AREA METROPOLITAN PLANNING ORGANIZATION (MPO) AREA		9907	4467 STPDA PE 120 L PE 30 STPDA R 240 L R 60 STPDA C 840 L C 210 TAP	C 394	C 394	C 394	C 394	C 394	c	394	C 394	C	394	C 394	C 394	
						PLANNING / DESIGN / RIGHT	OF WAY / CONSTR	LICTION BY OTH	ERS - IN PROGRES	SS: TAP FUNDING	REFLECTS LINPROG	RAMMED F	BALANCE -	PROGRAMMI	NG SUBJECT T	O MPO A	PPROVAI		
PHRI I	TRANSPORTATION PROJECT	rs				T EMMINIO, DEGICAL, MIGHT			- INT HOUSE		. 112. 220.0 011. 1100		JALA 1102	1110 01171111111		- III - 7			_
DAVIDSON	DAVIDSON COUNTY		CAPITAL		528	266 FNU CP 262													
DAVIDSON	DAVIDSON COUNTY	TA-9001 HF	CAPITAL - PURCHASE OF SERVICE		200	FEPD CP 160 L CP 20 S CP 20													
DAVIDSON	DAVIDSON COUNTY	TK-6125 HF	ADMINISTRATION		2928	838 FNU O 418 FNU	O 209	O 209	O 209	O 209	O 209	0	209	O 209	0 :	209			
DAVIDSON GUILFORD RANDOLPH	HIGH POINT TRANSIT SYSTEM	TO-4790 HF	OPERATING ASSISTANCE		47708	12938 FUZ O 7250 SMAP O 870	O 3640 O 435	O 3650 O 435	O 3660 O 435	O 2404 O 475				0 2404 0 475		104 175			
DAVIDSON GUILFORD RANDOLPH	HIGH POINT TRANSIT SYSTEM / HI-TRAN	TS-5113	SAFETY & SECURITY - MIN. 1% SET ASIDE		220	60 <b>FUZ CP 32</b>	CP 16	CP  16	CP  16	CP 16	CP  16	СР	16	CP 16	CP	16			
DAVIDSON	PIEDMONT AUTHORITY FOR REGIONAL TRANSIT	TA-5126 HF	EXPANSION VAN - VANPOOL		124	CMAQ CP 124													
DAVIDSON GUILFORD RANDOLPH	HIGH POINT TRANSIT SYSTEM / HI TRAN	TG-4814 HF	ROUTINE CAPITAL - BUS STOP SHELTERS, BENCHES, SHOP EQUIPMENT, SPARE PARTS, ENGINES, FAREBOX, SERVICE VEHICLES, ETC (\$40K CAPITAL COST OF CONTRACTING)		3206	916 FUZ CP 458	CP 229	CP 229	CP 229	CP 229	CP 229	СР	229	CP 229	CP :	229			

					TOTAL									TYPE OF	WORK /	ESTIMATE	ED COST	IN THO	USAND	S / PROJ	ECT BRE	AKS					
		ID			PROJ COST	YEARS COST					STATE T	RANSPOR	RTATION	PROGRAI	И					E	DEVELOF	MENTAL P	ROGRAM			UNFUNDED	i
COUNTY	ROUTE/CITY	NUMBER	LOCATION / DESCRIPTION	LENGTH	(THOU)		FUNDS	FY 2015	FY 2016	;	FY 2017	FY 2	2018	FY 201	9	FY 2020		FY 20	21	FY 202	22	FY 2023	FY 20	024	FY 2025	FUTURE YEARS	<u>;</u>
PUBLIC T DAVIDSON	TRANSPORTATION PROJECT THE LIFE CENTER		CAPITAL - PURCHASE OF SERVICE		150	F	EPD	CP 120																			]
						<u> </u>		CP 15 CP 15																			1
		HF					<u> </u>			<u> </u>													<u> </u>		•	<u> </u>	•
DAVIDSON	THE WORKSHOP OF	TQ-9008	CAPITAL - PURCHASE OF SERVICE		160	Te	EPD	CP 160				T I	1 1	ı	1 1		— r		1 1							<del> </del>	1
DAVIDOON	DAVIDSON		CAPITAL - FUNDINGL OF SERVICE		100	<u>.</u>		01 100														1 1				<u> </u>	
		HF																									
	GER RAIL PROJECTS	0.4004	DOWERS TO LAKE IN DAVIDOON COUNTY	4.5	40700	05050	THOD I	ol zocola	0 5000				1 1		1 1			1								- 1	T
DAVIDSON	NC RAILROAD	C-4901 EX	BOWERS TO LAKE IN DAVIDSON COUNTY. RESTORE DOUBLE TRACK AND GRADE	4.5	49729	_		C 7862 A RAILROAD ROADB	C 5908 ED. TRACKWO		SIGNALS - I	JNDER COI	NSTRUCT	ION	<u> </u>												J
			SEPARATE.			E	Х В	PHASE 1 - GRADIN	G, DRAINAGE,	, PAVING,	STRUCTURE	- UNDER	CONSTRU	JCTION													
						Ŀ	X C	PHASE 2 - GRADIN	G, DRAINAGE,	, PAVING,	STRUCTURE	:- UNDER	CONSTRU	JCTION													
ALAMANCE	VARIOUS	P-4405	PRIVATE CROSSING SAFETY INITIATIVE TO		21625	11673		PE 64																			]
CABARRUS DAVIDSON			CLOSE OR ENHANCE PROTECTION AT RAILROAD CROSSINGS BETWEEN RALEIGH			_		R 712 C 3000	R 474 C 3000		941																1
DURHAM			AND CHARLOTTE.			<u> </u>	)	C 881	C 880																		]
GUILFORD MECKLENBURG																											
ORANGE ROWAN																											
WAKE																											
		TRN																									
							IN PROGR	RESS																			
ALAMANCE	PIEDMONT CORRIDOR	P-2918	TRAIN 74 / 75 OPERATIONS BETWEEN		120583			O 3750	O 3750																		1
CABARRUS DAVIDSON			CHARLOTTE AND RALEIGH, EQUIPMENT AND CAPITAL YARD MAINTENANCE																								
DURHAM			FACILITY.																								
GUILFORD MECKLENBURG																											
ORANGE RANDOLPH																											
ROWAN																											
WAKE		EX					Α	EQUIPMENT REBU	ILD - 2 F59PHI	LOCOMO	TIVES - IN P	ROGRESS	<b>;</b>														
							В	PURCHASE 2 USED	LOCOMOTIVI	ES - COM	IPLETE																
								EQUIPMENT REHA																			
								PASSENGER TRAIN																			
							G	PURCHASE 4 USED	PASSENGER	CARS AN	ID REHABILI	TATE 7 PAS	SSENGER	CARS - IN	PROGRES	SS											
								CAPITAL YARD PH. EQUIP 9 STATIONS					,		TRACK 3 -	IN PROGR	ESS										
BICYCI E	AND PEDESTRIAN PROJEC	TS					ADDITION	AL PROJECT FUNDI	ING INCLUDES	S ANTICIP/	ATED \$6.6 M	LLION / YR	R LEGISLA	ATIVE APPR	ROPRIATIO	ON FROM ST	TATE HIG	HWAY FU	ND, TO E	BE USED F	OR OPER	ATIONS				_	-
DAVIDSON	VARIOUS	U-5539	STREETSCAPE IMPROVEMENT PROJECTS IN	N	2126	<u> </u>		PE 80	PE 10		80		Ш											$\Box$			1
DAVIE FORSYTH			THE WINSTON-SALEM URBAN AREA METROPOLITAN PLANNING ORGANIZATION (MBO) AREA			<u>   </u>	STPDA	PE 20 R 160	PE 3 R 20	_	160						$\exists \mid$							$\pm$			1
STOKES			(MPO) AREA.			<u>  L</u>		R 40 C 560	R 5	R	40 560						╝┞										ŀ
		DIV				Ī	-	C 140	C 18	С	140																]

					TOTAL						TYPE OF WO	ORK / ESTIMATED	COST IN	THOUSAN	IDS / PROJECT I	BREAKS			
		ID			PROJ COST	YEARS			STATE 1	RANSPORTATI	ON PROGRAM				DEVE	LOPMENTAL PR	OGRAM		UNFUNDED
COUNTY	ROUTE/CITY	NUMBER	R LOCATION / DESCRIPTION	LENGTH	(THOU)	(THOU) FUNDS FY 2	2015	FY 2016	FY 2017	FY 2018	FY 2019	FY 2020	F	Y 2021	FY 2022	FY 2023	FY 2024	FY 2025	FUTURE YEARS
	CLE AND PEDESTRIAN PROJECT					ALCO OTROA LOCI	400						1	1					
DAVIDSON DAVIE FORSYTH STOKES	VARIOUS	U-4741	BICYCLE, PEDESTRIAN, AND TRANSPORTATION ALTERNATIVES PROGRAM (TAP)-ELIGIBLE PROJECTS IN THE WINSTON-SALEM URBAN AREA METROPOLITAN PLANNING ORGANIZATION (MPO) AREA		9907	L PE STPDA R L R STPDA C	120 30 240 60 840 210	C 394	C 394	C 394	C 394	C 204	C	394	C 204	C 394	C 394	C 394	
		DIV				TAP		C 394	C 394	C 394	C 394	C 394	L C	394	C 394	C 394	C 394	C 394	
						PLANNING / DESIG	GN / RIGHT (	F WAY / CONSTR	RUCTION BY OTH	ERS - IN PROGRE	SS; TAP FUNDING	REFLECTS UNPROG	RAMMED E	BALANCE -	PROGRAMMING S	SUBJECT TO MPO	APPROVAL		
DAVIE	RICH PARK GREENWAY	EB-5005 TRN	US 158, SR 1400 (CAMPBELL ROAD), AND RICH PARK IN MOCKSVILLE. CONSTRUCT MULTI-USE PATH.		700	STPEB C	700												
						PLANNING, DESIG	AN, RIGHT O	F WAY AND CONS	STRUCTION BY T	OWN OF MOCKSV	ILLE								
PUBL	IC TRANSPORTATION PROJECT	<u>ΓS</u>																	
DAVIE STOKES SURRY YADKIN	YADKIN VALLEY ECONOMIC DEVELOPMENT DISTRICT		CAPITAL		1973	899 FNU CP 1	1074												
		HF																	
DAVIE STOKES SURRY YADKIN	YADKIN VALLEY ECONOMIC DEVELOPMENT DISTRICT	TK-6174	ADMINISTRATION		6002	1742 FNU 0 FNU	852	0 426	0 426	0 426	0 426	0 426	0	426	0 426	0 426			
TADIKIN		HF																	
													· —	•					
DAVIE RANDOLPH	PIEDMONT AUTHORITY FOR REGIONAL TRANSPORTATION		VAN POOL REPLACEMENT TO SUPPORT NEW ROUTES		1551	776 CMAQ CP	775						J L_L		1 1 1	1 1 1			
DAVIE STOKES SURRY YADKIN	YADKIN VALLEY ECONOMIC DEVELOPMENT DISTRICT	TN-6122	OPERATING		12	FNF 0	12												
TADKIN		HF																	
DAVIE STOKES SURRY	YADKIN VALLEY ECONOMIC DEVELOPMENT DISTRICT	TO-6113	OPERATING ASSISTANCE		356	FNU O	267 89												
YADKIN		HF																	
DAVIE STOKES SURRY YADKIN	YADKIN VALLEY ECONOMIC DEVELOPMENT DISTRICT	TQ-6798	OPERATING		100	FEPD 0 L 0	50 50												
		HF																	
DAVIE STOKES SURRY YADKIN	YADKIN VALLEY ECONOMIC DEVELOPMENT DISTRICT	TQ-8004	CAPITAL - MOBILITY MANAGEMENT		44	FNF CP L CP S CP	36 4 4												
INDIN		HF																	
																			· <u></u>
												<u> </u>						<u> </u>	

					TOTAL	PRIOR					TYPE OF WO	ORK / ESTIMATED	COSTINTH	OUSANDS /	/ PROJECT BI	REAKS			
		ID			PROJ COST				STATE	TRANSPORTATI	ON PROGRAM				DEVELO	PMENTAL PRO	OGRAM		UNFUNDED
COUNTY	ROUTE/CITY	NUMBER	LOCATION / DESCRIPTION	LENGTH		THOU) FUNDS	FY 2015	FY 2016	FY 2017	FY 2018	FY 2019	FY 2020	FY	2021	FY 2022	FY 2023	FY 2024	FY 2025	FUTURE YEARS
· · · · · · · · · · · · · · · · · · ·	ON PROJECTS																		
FORSYTH	SMITH REYNOLDS AIRPORT (INT)	AV-5738 DIV	CLEAR TERRAIN OBSTRUCTIONS EAST OF RUNWAY 15-33 AND TRANSPORT MATERIAL TO TAXIWAY EXTENSION SITE ON NORTH SIDE OF AIRFIELD.		2100	T L		C 1890 C 210					<del>                                      </del>	++					
BICYCI	E AND PEDESTRIAN PROJEC	TS						-											<del></del>
FORSYTH	NC 67 (SILAS CREEK PARKWAY)	EB-5722 DIV	BOLTON STREET TO LOCKLAND AVENUE IN WINSTON-SALEM. CONSTRUCT SIDEWALK ON NORTH SIDE TO CONNECT EXISTING SECTIONS.	1.5	495	TAP L TAP L							PE PE	36 9 C					
DAVIDSON DAVIE FORSYTH STOKES	VARIOUS	U-4741 DIV	BICYCLE, PEDESTRIAN, AND TRANSPORTATION ALTERNATIVES PROGRAM (TAP)-ELIGIBLE PROJECTS IN THE WINSTON-SALEM URBAN AREA METROPOLITAN PLANNING ORGANIZATION (MPO) AREA		9907	STPDA L STPDA	PE 120 PE 30 R 240 R 60 C 840 C 210	C 394	C 394	C 394	C 394	C 394	C	394 C	394	C 394	C 394	C 394	
						PLANNING	/ DESIGN / RIGH	T OF WAY / CONSTE	RUCTION BY OTH	IERS - IN PROGRE	SS: TAP FUNDING	REFLECTS UNPRO	GRAMMED BAI	ANCE - PRO	GRAMMING SU	BJECT TO MPO A	APPROVAL		
DAVIDSON DAVIE FORSYTH STOKES	VARIOUS	U-5539	STREETSCAPE IMPROVEMENT PROJECTS IN THE WINSTON-SALEM URBAN AREA METROPOLITAN PLANNING ORGANIZATION (MPO) AREA.	I	2126	STPDA I L STPDA L STPDA	PE 80 PE 20 R 160 R 40 C 560 C 140	PE 10 PE 3 R 20 R 5 C 70 C 18	PE 80 PE 20 R 160 R 40 C 560 C 140										
		DIV				<u> </u>	C  140		1 0 140					1 1	1 1		1 1 1	1 1 1	
FORSYTH	BRUSHY FORK GREENWAY	EB-4020	WATERWORKS ROAD TO REYNOLDS PARK ROAD IN WINSTON-SALEM. PAVED MULTI- USE TRAIL.	2.2	1968	L STPDA STPEB L A B	OLD GREENSBO	ROAD TO OLD GREE RO ROAD TO LOWE T TO REYNOLDS PA	RY STREET - CO	MPLETE	N PROGRESS								
						PLANNING	/ DESIGN / RIGH	T OF WAY / CONSTR	RUCTION BY CIT	OF WINSTON-SA	LEM								
FORSYTH	MUDDY CREEK / CEDAR TRAIL CONNECTION	EB-5523	CEDAR TRAIL TO MUDDY CREEK GREENWAY IN WINSTON-SALEM. CONSTRUCT MULTI-USE PATH AND PEDESTRIAN BRIDGE OVER MUDDY CREEK.	0.6	920		C 500 C 240 C 60												
						PLANNING	/ DESIGN / RIGH	T OF WAY / CONSTE	RUCTION BY CIT	OF WINSTON-SA	LEM								
PUBLIC	TRANSPORTATION PROJECT	TS																	
FORSYTH GUILFORD WATAUGA WILKES YADKIN	COACH AMERICA	TI-6103	INTERCITY BUS - GREENSBORO TO BOONE		12802	3566 FNU	O 2196	O 880	O 880	O 880	O 880	O 880	0 1	880 O	880	O 880			
FORSYTH GUILFORD	PIEDMONT AUTHORITY FOR REGIONAL TRANSPORTATION	TM-6139 HF	OPERATING ASSISTANCE		634		0 317 0 317												

					TOTAL	PRIOR YEARS								KK/ESIIW	ATED CO	31 IN 11	IOUSAN							,
		ID			COST	COST					TRANSPORTA									MENTAL P	ROGRAM			UNFUNDED
COUNTY	ROUTE/CITY	NUMBER	LOCATION / DESCRIPTION	LENGTH	(THOU)	(THOU) FUNDS	FY 2015	F	Y 2016	FY 2017	FY 201	8 F	Y 2019	FY 20	20	FY	2021	FY 20	22	FY 2023	FY 202	4	FY 2025	FUTURE YEARS
PUBLI FORSYTH	IC TRANSPORTATION PROJECT PIEDMONT AUTHORITY FOR		OPERATING ASSISTANCE		1800	FUZ	O 900	П	1 1											1 1		П	<del>                                     </del>	
GUILFORD	REGIONAL TRANSPORTATION		OFERATING ASSISTANCE		1000		0 900																	
FORSYTH	PIEDMONT AUTHORITY FOR		OPERATING Assistance		700	FUZ	O 700																	
GUILFORD	REGIONAL TRANSPORTATION	HF																						
ALAMANCE FORSYTH GUILFORD	PIEDMONT AUTHORITY FOR REGIONAL TRANSPORTATION		SAFETY & SECURITY - MIN. 1% SET ASIDE		39	19 FUZ (	CP 4	СР	2	CP 2	CP 2	СР	2	СР	2	СР	2	СР	2 CI	2				
doi:1 ons		HF																						
FORSYTH GUILFORD	PIEDMONT AUTHORITY FOR REGIONAL TRANSPORTATION		PURCHASE VANS		750	375 L C	CP 75 CP 300	H							$\blacksquare$							Н		
		REG														_								
FORSYTH	PIEDMONT AUTHORITY FOR REGIONAL TRANSPORTATION		REPLACEMENT BUS		845	469 CMAQ (	CP 376																	
FORSYTH GUILFORD	PIEDMONT AUTHORITY FOR REGIONAL TRANSPORTATION		PREVENTIVE MAINTENANCE		1312	500 STPDA	CP 812																	
		REG																						
FORSYTH GUILFORD	PIEDMONT AUTHORITY FOR REGIONAL TRANSPORTATION		ROUTINE CAPITAL		375		CP 300 CP 75																	
FORSYTH GUILFORD	PIEDMONT AUTHORITY FOR REGIONAL TRANSPORTATION		ROUTINE CAPITAL		188		CP 150 CP 38																	
FORSYTH	PIEDMONT AUTHORITY FOR REGIONAL TRANSPORTATION	TM-5135	OPERATING ASSISTANCE		1800	400 JARC	O 400	0	200	O 200	0 200		200	0 20	00									
		HF																						
FORSYTH	TOWN OF KERNERSVILLE	TQ-6170	OPERATING ASSISTANCE -PURCHASE OF SERVICE		60	L (	CP 48 CP 6 CP 6	Ħ							$\blacksquare$				$\blacksquare$					
		HF				<u></u>	<del> </del>	<u>, , , , , , , , , , , , , , , , , , , </u>	•	· ·									<u> </u>		•	<u> </u>	•	
FORSYTH	WINSTON SALEM TRANSIT	TA-5127 HF	REPLACEMENT BUSES - LARGE AND SMALL	-	4118	CMAQ	CP 4118																	
							Iment #1 to 2012-20	018 STIP	1															
FORSYTH	WINSTON SALEM TRANSIT	TA-4795A	REPLACEMENT BUS		14240	FBUS FUZ	CP 1403 CP 8235																	
		HF				OII DA T	2.   0200					<u> </u>	ı	1 1			1			<u> </u>	1 1		<u> </u>	
FORSYTH	WINSTON SALEM TRANSIT	TG-5241 HF	PREVENTIVE MAINTENANCE		16980	3670 FUZ (	CP 5435	СР	2625	CP 2625	CP 2625	5							П					
																								<u> </u>

					TOTAL							TIPE OF WC	KK/ESIIMAIED	COST IN THOUS	ANDS / PROJECT	DNEARS			
		ID			PROJ COST	YEARS COST				STATE T	RANSPORTATIO	ON PROGRAM			DEVE	LOPMENTAL PR	OGRAM		UNFUNDED
COUNTY	ROUTE/CITY	NUMBER	LOCATION / DESCRIPTION	LENGTH		(THOU) FUNDS	FY 2015	FY	2016	FY 2017	FY 2018	FY 2019	FY 2020	FY 2021	FY 2022	FY 2023	FY 2024	FY 2025	FUTURE YEARS
PUBLI	C TRANSPORTATION PROJEC	<del></del>				-													
FORSYTH	WINSTON SALEM TRANSIT	TG-4805 DIV	ROUTINE CAPITAL - BUS STOP SHELTERS, BENCHES, SHOP EQUIPMENT, SPARE PARTS, ENGINES, FAREBOX, SERVICE VEHICLES, ETC		11348		CP 1643 CP 625	СР	856 CI	P 856	CP 856	CP 856	CP 750	CP 750	CP	CP 750			
						see amend	dment #1 to 2012-201	8 STIP											
FORSYTH	WINSTON SALEM TRANSIT	TG-4805C	PREVENTIVE MAINTENANCE		27000		O 3600 O 900			0 1800 0 450	O 1800 O 450	O 1800 O 450	O 1800 O 450	O 1800 O 450	O 1800 O 450	O 1800 O 450			
		III				see amend	dment #1 to 2012-201	8 STIP											
FORSYTH	WINSTON SALEM TRANSIT	TM-5004 HF	OPERATING ASSISTANCE		4860	1320 JARC	O 708	0	354 (	0 354	O 354	O 354	0 354	O 354	O 354	O 354			
FORSYTH	WINSTON SALEM TRANSIT	TM-5303 HF	WINSTON-SALEM TRANSIT, HERE 2 THERE TRANSPORTATION SERVICE, FAMILY SERVICES OF WINSTON-SALEM JOB ACCESS REVERSE COMMUTE OPERATING ASSISTANCE		2652	442 JARC	O 884	0	442 (	0 442	0 442								
FORSYTH	WINSTON SALEM TRANSIT	TM-5309 HF	FTA SECTION 5307 WINSTON-SALEM URBANIZED AREA SET ASIDE FOR JOB ACCESS REVERSE COMMUTE (JARC) PROJECTS		220		O 55 O 55												
FORSYTH	WINSTON SALEM TRANSIT	TN-5005 HF	OPERATING ASSISTANCE - NEW FREEDOM - URBAN	•	2956	876 FNF	O 416	0	208	0 208	O 208	0 208	0 208	O 208	0 208	0 208			
FORSYTH	WINSTON SALEM TRANSIT	TN-5113 HF	WINSTON-SALEM TRANSIT, PIEDMONT TRIAD REGIONAL COUNCIL, SHEPHERD'S CENTER, NEPAT MOBILE TRANSPORT, ENRICHMENT CENTER OF WINSTON- SALEM, AND GROMEDS INC, NEW FREEDOM ASSISTANCE		1620	270 FNF FNS	0 540	0		0 135 0 135	0 270								
FORSYTH	WINSTON SALEM TRANSIT	TO-5126 HF	OPERATING ASSISTANCE		38612	SMAP	O 4128 O 1812	0		0 1812 0 906	O 1812 O 906	O 1812 O 906	O 1812 O 906	O 1812 O 906	O 1812 O 906	O 1812 O 906			
FORSYTH	WINSTON SALEM TRANSIT	TP-5105 HF	PLANNING ASSISTANCE - 5303		1442		CP 206	CP	103 CI	P 103	CP 103	CP 103	CP 103	CP 103	CP 103	CP 103			
FORSYTH	WINSTON SALEM TRANSIT		FTA SECTION 5310 WINSTON-SALEM ALLOCATION SET ASIDE FOR COMPET GRANT TO ELIGIBLE AGENCIES TO ASSIST IN MEETING THE TRANSPORTATION NEEDS OF LOW INCOME, DISABLED, AND ELDERLY POPULATIONS		756		O 337 O 84												
FORSYTH	WINSTON SALEM TRANSIT	TS-5120 HF	SAFETY & SECURITY - MIN. 1% SET ASIDE		578	108 FUZ	CP 102	СР	51 CI	P 51	CP 51	CP 51	CP  41	CP 41	CP 41	CP 41			
						see amend	dment #1 to 2012-201	8 STIP											
FORSYTH	WINSTON-SALEM INTERMODAL TRANSPORTATION FACILITY	TD-4743	RESTORE FORMER PASSENGER RAIL STATION FOR USE AS A REGIONAL / LOCAL BUS TERMINAL AND FUTURE RAIL STATION		16550	FED T L			(	C 13228 C 1661 C 1661									
		DIV																	

#### TYPE OF WORK / ESTIMATED COST IN THOUSANDS / PROJECT BREAKS

DIVISION 9					TOTAL	PRIOR					TYI	PE OF WO	RK / ESTIN	IATED CO	ST IN THOUS	ANDS / PROJ	IECT BF	REAKS			
		ID			PROJ COST	YEARS			STATE T	RANSPORT	TATION PRO	OGRAM					DEVELO	PMENTAL PROG	RAM		UNFUNDED
COUNTY	ROUTE/CITY	NUMBER	LOCATION / DESCRIPTION	LENGTH		(THOU) FUNDS FY 2015	F	Y 2016	FY 2017	FY 20	)18	FY 2019	FY 20	)20	FY 2021	FY 202	22	FY 2023	FY 2024	FY 2025	FUTURE YEARS
<u>AVIAT</u> ROWAN	I <u>on Projects</u> Rowan County Airport (Ruq)	AV-5754 DIV	EXTEND RUNWAY 20 AND 600-FOOT EXTENDED RUNWAY SAFETY AREA, AND RELOCATE AND REPLACE EXISTING MEDIUM INTENSITY APPROACH LIGHTING SYSTEM WITH RUNWAY ALIGNMENT INDICATOR LIGHTS AND GLIDESLOPE.		7904	T L									C 7114 C 790		H				
BICYC	LE AND PEDESTRIAN PROJEC	TS																			
CABARRUS ROWAN	VARIOUS	U-5545 DIV	CABARRUS ROWAN MPO TRANSPORTATION ALTERNATIVES (TA) PROGRAM.		3025	TAP R 20 L R 5 TAP C 200 L C 50	R R C	5 200	R 20 R 5 C 200 C 50	R C 2	20 R 5 R 00 C 50 C	20 5 200 50	R C 2	5 000 50	R 20 R 5 C 200 C 50	R 2 R C 20 C 5	5	R 20 F R 5 F C 200 C	C 200	R 20 R 5 C 200 C 50	
PURU	C TRANSPORTATION PROJECT	TS																			_
ANSON CABARRUS GASTON IREDELL LINCOLN MECKLENBURG ROWAN STANLY UNION	CENTRALINA COUNCIL OF GOVERNMENTS		MOBILITY MANAGEMENT		490	FEPD CP 400 L CP 40 S CP 50															
		•••																			
ROWAN	CITY OF SALISBURY	TA-6240 HF	CAPITAL		423	350 FNU CP 73															
ROWAN	CITY OF SALISBURY	TK-5177 HF	ADMINISTRATION		2996	856 FNU O 428 FNU I	0	214	0 214	0 2	14 0	214	0 2	14	0 214	0 21	4	0 214			
ROWAN	CITY OF SALISBURY	TO-6136 HF	OPERATING - ELDERLY AND DISABLED PERSONS		768	128 FNU 0 128	0	64	O 64	0	64 O	64	0	64	O 64	0 6	64	O 64			
ROWAN	CITY OF SALISBURY	TO-6105 HF	OPERATING ASSISTANCE		10094	2884 FNU O 1442	0	721	0 721	0 7	21 0	721	0 7	21	0 721	0 72	21	0 721			
ROWAN	CITY OF SALISBURY	TO-5201 HF	OPERATING ASSISTANCE - NEW SERVICE		4475	1341 CMAQ 0 874 SMAP 0 452	0	226	O 226	0 2	26 0	226	0 2	26	0 226	0 22	26	O 226			
CABARRUS ROWAN	RIDER TRANSIT / CONCORD	TG-5103A HF	ROUTINE CAPITAL - BUS STOP SHELTERS, BENCHES, SHOP EQUIPMENT, SPARE PARTS, ENGINES, FAREBOX, SERVICE VEHICLES, ETC		7243	993 FUZ CP 1250	СР	625 C	CP 625	CP 6	25 CP	625	CP 6	25	CP 625	CP 62	25	CP 625	П		
CABARRUS ROWAN	RIDER TRANSIT / CONCORD	TG-5103B	ROUTINE CAPITAL - ADA SERVICES		2256	376 FUZ Oc 376	Oc	188 (	Oc 188	Oc 1	88 Oc	188	Oc 1	88	Oc 188	Oc 18	38	Oc 188			
CABARRUS ROWAN	RIDER TRANSIT / CONCORD	TG-5103C	PREVENTIVE MAINTENANCE		9825	1075 FUZ Oc 1750	Oc	875	Oc 875	Oc 8	75 Oc	875	Oc 8	75	Oc 875	Oc 87	75	Oc 875			
ROWAN	ROWAN COUNTY	TA-6214 HF	CAPITAL		464	61 FNU   CP  403															
ROWAN	ROWAN COUNTY	TK-6160 HF	ADMINISTRATION		2562	726 FNU 0 380 FNU	0	182	0 182	0 1	82 O	182	0 1	82	O 182	0 18	32	O 182			

DIV - Division Category EX - Exempt Category
HF - State Dollars (Non STI)
SW - Statewide Category TRN - Transition Project

					TOTAL PI	RIOR					TYPE OF	WORK / EST	MATED CO	OST IN THO	USANDS /	PROJECT B	REAKS			
		ID			PROJ YI				STATE	TRANSPORTA	TION PROGRA	М				DEVEL	OPMENTAL PR	OGRAM		UNFUNDED
COUNTY	ROUTE/CITY	NUMBER	R LOCATION / DESCRIPTION	LENGTH		HOU) FUNDS	FY 2015	FY 2016	FY 2017	FY 2018	B FY 20	19 FY	2020	FY 20	21 F	FY 2022	FY 2023	FY 2024	FY 2025	FUTURE YEARS
	TRANSPORTATION PROJE					T	-11	1												ı <del></del>
ROWAN	ROWAN COUNTY	TM-6132	OPERATING ASSISTANCE		480		O 240 O 240		++++										++ +	
		HF					•		•		· · ·						•	•		
ROWAN	ROWAN COUNTY	TQ-6169	OPERATING ASSISTANCE		670		O 335													
		HF				L	O 335		$\bot$											
		•••																		
PASSEN ALAMANCE	NGER RAIL PROJECTS VARIOUS	P-4405	PRIVATE CROSSING SAFETY INITIATIVE TO		21625 1	1673 STHSR	PE 64													
CABARRUS			CLOSE OR ENHANCE PROTECTION AT RAILROAD CROSSINGS BETWEEN RALEIGH			STHSR	R 712	R 474	0 044											
DAVIDSON DURHAM			AND CHARLOTTE.				C 3000 C 881	C 3000 C 880	C 941										++++	
GUILFORD							-			-						-		-		
MECKLENBURG																				
ORANGE ROWAN																				
WAKE																				
		TRN																		
						IN PROOF	NE00													
ROWAN	NORTH CAROLINA	U-3459	SR 2541 (KLUMAC ROAD) IN SALISBURY.	0.4	20434 2	IN PROGR	ESS													
HOWAIN	RAILROAD	0-3439	CONSTRUCT A GRADE SEPARATION.	0.4	20434 2	0434														
							ONSTRUCTION													
ALAMANCE CABARRUS	PIEDMONT CORRIDOR	P-2918	TRAIN 74 / 75 OPERATIONS BETWEEN CHARLOTTE AND RALEIGH, EQUIPMENT		120583 11	3083 CMAQ	O 3750	O 3750												
DAVIDSON			AND CAPITAL YARD MAINTENANCE FACILITY.																	
DURHAM			PACILITY.																	
GUILFORD MECKLENBURG																				
ORANGE																				
RANDOLPH																				
ROWAN WAKE																				
		EX						BUILD - 2 F59PHI LO		N PROGRESS										
								SED LOCOMOTIVES HABILITATION - 3 L		N DROGRESS										
								HABILITATION - 3 F												
								AIN SECURITY SYS	*											
								ITE MAINTENANCE ED PASSENGER C					ESS							
						Н	CAPITAL YARD	PHASE 1 IMPROVE	MENTS - EXTEND	TRACKS 1 AND	2, MAJOR WORK		ROGRESS							
						I	EQUIP 9 STATIO	NS AND PLATFOR	MS WITH ADA/FR	A PIDS - IN PRO	GRESS									
						ADDITION	AL PROJECT FU	NDING INCLUDES A	ANTICIPATED \$6.6	MILLION / YR LE	EGISLATIVE APP	ROPRIATION FF	OM STATE I	HIGHWAY FU	IND, TO BE U	USED FOR OP	ERATIONS			
ROWAN	PIEDMONT CORRIDOR	P-5206	RESTORE DOUBLE TRACK, REID TO NORTH KANNAPOLIS.		93893 9	3893														
		TRN	KANINAFULIS.																	
						UNDER CO	ONSTRUCTION													
<u>BICYCL</u> Davidson	<u>E AND PEDESTRIAN PROJE</u> VARIOUS	<u>CTS</u> U-5539	STREETSCAPE IMPROVEMENT PROJECTS IN	N	2126	STPDA	PE 80	PE 10	PE 80											
DAVIE			THE WINSTON-SALEM URBAN AREA METROPOLITAN PLANNING ORGANIZATION				PE 20 R 160	PE 3 R 20	PE 20 R 160											
FORSYTH STOKES			(MPO) AREA.			L	R 40	R 5	R 40						<u> </u>					
J. J. 120						STPDA	C 560 C 140	C 70 C 18	C 560 C 140				干							
		DIV				L	OJ 140J	<u> </u>	C  140		<u> </u>				1 1 1					

					TOTAL	PRIOR					TYPE OF	WORK /	ESTIMATED (	COST IN 1	THOUSAN	DS / PROJEC	T BREAKS				
		ID			PROJ	J YEARS I COST	STATE TRANSPORTATION PROGRAM								DEVELOPMENTAL PROGRAM						
COUNTY	ROUTE/CITY	NUMBER	LOCATION / DESCRIPTION	LENGTH		(THOU) FUNDS FY 2015	FY 2	016	FY 2017	FY 2018	FY 20	19	FY 2020	F	Y 2021	FY 2022	FY 20	23 FY 20	)24 FY	2025	FUTURE YEARS
BICYC DAVIDSON DAVIE FORSYTH STOKES	<u>LE AND PEDESTRIAN PROJEC</u> VARIOUS	<u>rs</u> U-4741 DIV	BICYCLE, PEDESTRIAN, AND TRANSPORTATION ALTERNATIVES PROGRAM (TAP)-ELIGIBLE PROJECTS IN THE WINSTON-SALEM URBAN AREA METROPOLITAN PLANNING ORGANIZATION (MPO) AREA	ı	9907	4467 STPDA PE 120 L PE 30 STPDA R 240 L R 60 STPDA C 840 L C 210 TAP	C	394 C	394	C 394	C 3	94 (	C 394	C	394	C 394	C 39	1 C 3	94 C	394	
						PLANNING / DESIGN / RIGH	T OF WAY / 0	CONSTRUCTI	ON BY OTHE	RS - IN PROGR	ESS; TAP FUND	ING REFLI	ECTS UNPROGE	RAMMED B	BALANCE -	PROGRAMMIN	G SUBJECT TO	MPO APPROVAL			
PUBLIC DAVIE STOKES SURRY YADKIN	C TRANSPORTATION PROJECT YADKIN VALLEY ECONOMIC DEVELOPMENT DISTRICT	TA-6139	CAPITAL		1973	899 FNU CP 1074									I						
DAVIE STOKES SURRY YADKIN	YADKIN VALLEY ECONOMIC DEVELOPMENT DISTRICT	HF TK-6174	ADMINISTRATION		6002	1742 FNU 0 852 FNU   FNU	0	426 O	426	O 426	O 4	26 (	426	0	426	0 426	0 42	6			
		HF				Taxas - Francisco - Carlo															
DAVIE STOKES SURRY YADKIN	YADKIN VALLEY ECONOMIC DEVELOPMENT DISTRICT	TN-6122 HF	OPERATING		12	FNF   O  12				1 1 1								1 1 1	1 1 1		
DAVIE STOKES SURRY YADKIN	YADKIN VALLEY ECONOMIC DEVELOPMENT DISTRICT		OPERATING ASSISTANCE		356	FNU 0 267 L 0 89														$\blacksquare$	
DAVIE STOKES SURRY	YADKIN VALLEY ECONOMIC DEVELOPMENT DISTRICT	HF TQ-6798	OPERATING		100	FEPD 0 50 L 0 50														$\blacksquare$	
YADKIN		HF																			
DAVIE STOKES SURRY YADKIN	YADKIN VALLEY ECONOMIC DEVELOPMENT DISTRICT		CAPITAL - MOBILITY MANAGEMENT		44	FNF CP 36 L CP 4 S CP 4															
		HF												. <u></u>							