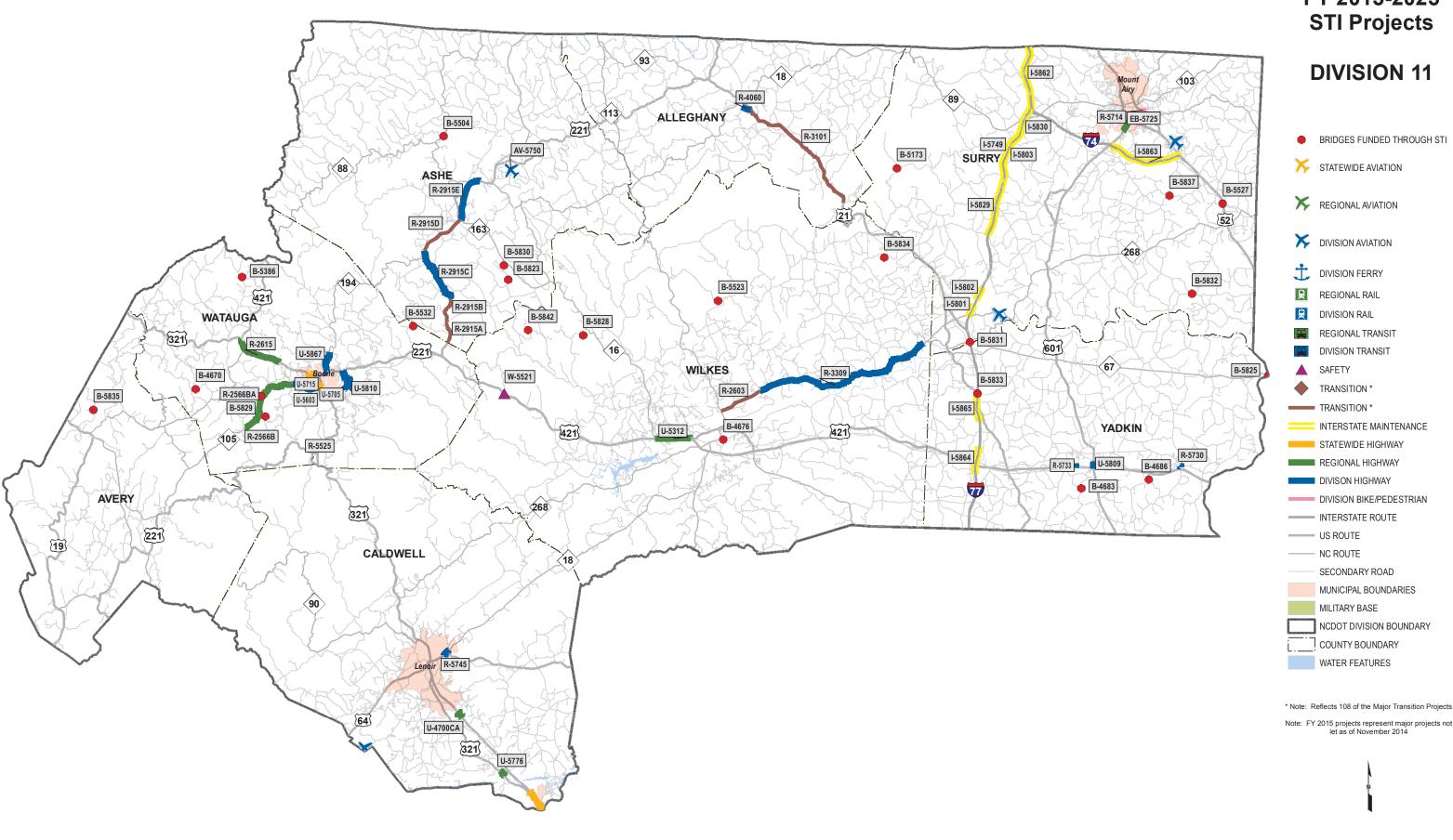
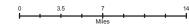


# Division 11

Alleghany Ashe Avery Caldwell Surry Watauga Wilkes Yadkin

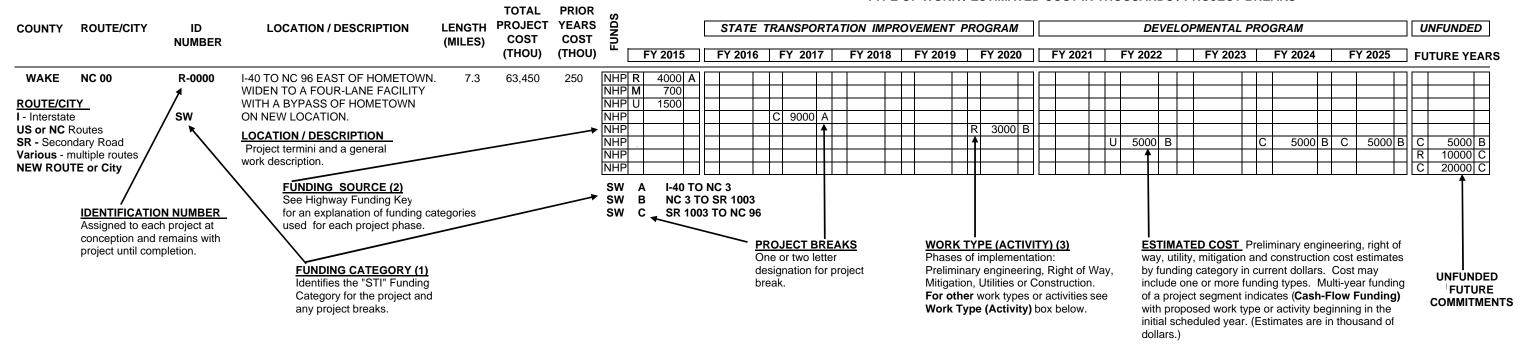


## DRAFT STIP FY 2015-2025 STI Projects



**DIVISION 00 HIGHWAY PROGRAM** 

#### TYPE OF WORK / ESTIMATED COST IN THOUSANDS / PROJECT BREAKS



#### (1) FUNDING CATEGORY

**DIV** - Division

EX - Exempt

HF - State Dollars (Non-STI)

**REG** - Regional

SW - Statewide

TRN -Transition Project FED - Federal Rail Funds FLPI - Federal Lands Program (Indian Reservation Roads)

HFB - Highway Fund Bridge Replacement Program

**DP** - Discretionary or Demonstration

**HP** - Federal-Aid High Priority

**CMAQ** - Congestion Mitigation

ER - Emergency Relief Funds

HRRR - High Risk Rural Roads

HSIP - Highway Safety Improvement Program

L - Local

NHP - National Highway Performance Program

(2) FUNDING KEY FOR HIGHWAY FUNDING SOURCES

APD - Appalachian Development **NHPB** - National Highway Performance Program (Bridge) BOND (R) - Revenue Bond

NHPIM - National Highway Performance Program (Interstate Maintenance)

O - Others

RR - Rail-Highway Safety

S (M) - State Match

SRTS - Safe Routes to School

STP - Surface Transportation Program

**STPDA** - Surface Transportation Program - Direct Attributable STPEB - Surface Transportation Program, Enhancements (Bike)

**STPON -** Surface Transportation Program Bridge (On System Bridge)

**STPOFF** -Surface Transportation Program (Off System Bridge)

**T** - State Highway Trust Funds

**TAP** - Transportation Alternatives Program

#### (3) WORK TYPE (ACTIVITY)

A - Acquisition

C - Construction

CG - Construction (GARVEE)

F - Feasibility Study

**G** - Grading and Structures

I - Implementation

L - Landscaping

**M** - Mitigation

O - Operations **P** - Paving

PE - Preliminary Engineering

R - Right of Way

RG - Right of Way (GARVEE)

S - Structure **U** - Utilities

					TOTAL	PRIOR				TYPE OF \	WORK / ESTIMATED	COST IN THOU	SANDS / PROJE	CT BREAKS			
		ID			PROJ COST	YEARS		STATE	TRANSPORTA	TION PROGRAM	1		D	EVELOPMENTAL P	ROGRAM		UNFUNDED
COUNTY	ROUTE/CITY	NUMBER	R LOCATION / DESCRIPTION	LENGTH		(THOU) FUNDS FY 2015	FY 2016	FY 2017	FY 201	8 FY 2019	FY 2020	FY 202	FY 2022	FY 2023	FY 2024	FY 2025	FUTURE YEARS
<u>RURAI</u> ALLEGHANY	<u>- PROJECTS</u> US 21	R-3101 TRN	ROARING GAP TO SPARTA. UPGRADE ROADWAY TO TWENTY-FOUR FEET WITH TWO FOOT PAVED SHOULDERS.	12	28196	18210 STP C 9986											
ALLEGHANY	US 21 SPARTA WESTERN LOOP	R-4060 DIV	SR 1172 (GRANDVIEW DRIVE) TO US 21. TWO LANES ON NEW LOCATION.	0.8	9639	UNDER CONSTRUCTION  839	C 6400										
						PLANNING/DESIGN IN PROGR	FSS										
FEDER	AL BRIDGE PROJECTS					T EANNING/DESIGN IN TROOK						_					
ALLEGHANY	NC 18	B-5388 HF	REPLACE BRIDGE NO. 21 OVER LITTLE RIVER.		6491	HFB HFB			R 590	C 5900							
ALLEGHANY	SR 1341 (OSBORNE MEMORIAL ROAD)	B-4701	REPLACE BRIDGE NO. 15 OVER ELK CREEK	ζ.	1437	1437											
		DIV															
ALLEGHANY ASHE AVERY CALDWELL SURRY WATAUGA	VARIOUS	BD-5111	DIVISION 11 PURCHASE ORDER CONTRACT BRIDGE REPLACEMENT PROJECTS AT SELECTED LOCATIONS.	ī	18656	UNDER CONSTRUCTION  16656 STPOFF R 200 STPOFF C 1800											
WILKES YADKIN		DIV															
						PART UNDER CONSTRUCTION	- BRIDGE PURCH	HASE ORDER CO	NTRACT (BPOC	)		_					
MITIGA ALLEGHANY ASHE AVERY CALDWELL SURRY WATAUGA WILKES YADKIN	ATION PROJECTS VARIOUS	EE-4911	ECOSYSTEM ENHANCEMENT PROGRAM FO DIVISION 11 PROJECT MITIGATION.	DR	17405	17405											
						IN PROGRESS											
HAZAF ALLEGHANY ASHE AVERY CALDWELL SURRY WATAUGA WILKES YADKIN	RD ELIMINATION PROJECTS VARIOUS	W-5211	DIVISION 11 RUMBLE STRIPS, GUARDRAIL, SAFETY AND LIGHTING IMPROVEMENTS AT SELECTED LOCATIONS.		450	450											
						DIVISION PURCHASE ORDER	CONTRACT (DPOC	C) - IN PROGRES	S								
							- ,					_					

DIVISION 11	•				TOTAI	PRIOR					TYPE OF WO	RK / ESTIMATED	COST IN THOUS	ANDS / PROJECT	BREAKS			
		ID			PROJ	YEARS COST			STATE TH	RANSPORTATIO	N PROGRAM			DEVE	LOPMENTAL PR	ROGRAM		UNFUNDED
COUNTY	ROUTE/CITY	NUMBER	R LOCATION / DESCRIPTION	LENGTH	(THOU)	(THOU) FUNDS	FY 2015	FY 2016	FY 2017	FY 2018	FY 2019	FY 2020	FY 2021	FY 2022	FY 2023	FY 2024	FY 2025	FUTURE YEAF
<u>enhai</u> Alleghany	NCEMENT (CALL PROJECTS)  VARIOUS	E-4975	BLUE RIDGE NATIONAL HERITAGE SITES.		576	576												
ASHE	VARIOUS	E-4973	INTERPRETATIVE AND GATEWAY MARKERS		370	376												
AVERY																		
BUNCOMBE BURKE																		
CALDWELL																		
CHEROKEE CLAY																		
GRAHAM																		
HAYWOOD HENDERSON																		
JACKSON																		
MACON																		
MADISON McDOWELL																		
MITCHELL																		
POLK RUTHERFORD																		
SURRY																		
SWAIN TRANSYLVANIA																		
WATAUGA																		
WILKES																		
YANCEY																		
						UNDER CO	NSTRUCTION											
<u>rura</u> i Ashe	L PROJECTS US 221	R-2915	US 421 IN WATAUGA COUNTY TO US 221	16.1	180750	28678 STP	C 13150 A	C 13150 A		<del> </del>	<del>                                     </del>		1	111		1 1		1
WATAUGA			BUSINESS/NC 88 IN JEFFERSON. WIDEN TO FOUR LANES DIVIDED.			STP	C 11550 B R 15000 C	C 11550 B										
			TOOK EARLES DIVIDED.			STP	U 720 C											
						STP STP	M 2 C	$H \longrightarrow H$	C 11000 C	C 11000 C	C 11000 C	C 11000 C						
						STP	C 13300 D	C 13300 D		0 11000 0	0 11000 0	0 11000 0						
						STP STP		l <del>                                    </del>	R 900 E U 50 E									
						STP					C 15400 E							
								UGA COUNTY TO SR LD ROAD) TO NORTH					5					
								TH FORK NEW RIVER			on or war in the	OUNESS						
								94 TO US 221 BYPASS TO US 221 BUSINESS										
									WINC OO IN JEITER	SON								
URBA	N PROJECTS					PLANNING	/DESIGN IN PROG	KE22										_
ASHE	NC 88	U-3812	NC 194 TO US 221 BUSINESS IN JEFFERSON. UPGRADE EXISTING ROADWAY.	1.6	10410	10410												
			UPGRADE EXISTING RUADWAY.			LINDER CO	INSTRUCTION											
	RAL BRIDGE PROJECTS																	
ASHE	US 221	B-5821	REPLACE BRIDGE NO. 10 OVER SOUTH FORK NEW RIVER.		3520	HFB HFB	$+$ $\overline{+}$			++		R 320	C 3200	++	+		++	<del>                                     </del>
		HF				, ii 5		· —										<u> </u>
ASHE	NC 88	B-4704	REPLACE BRIDGE NO. 49 OVER BUFFALO CREEK.		2795	100 HFB HFB				R 245	C 2450							
		HF	CREEN.			HFB		J			C 2450							
ASHE	SR 1181	B-5823	REPLACE BRIDGE NO. 355 OVER SOUTH		735	STPOFF						R 35						
	(HARTSOG FORD ROAD)	D.11.	FORK NEW RIVER.			STPOFF							C 700					
ACHE	CD 1101	DIV	DEDI ACE DDIDOE NO 477 OVED DE AVED		F0F	CTDOFF		) <del>[                                   </del>	<del>                                      </del>	<del>                                      </del>		1 1	\ <del></del>		<del>                                      </del>	D orl		, <del>, , , , , , , , , , , , , , , , , , </del>
ASHE	SR 1181 (HARTSOG FORD ROAD)	B-5830	REPLACE BRIDGE NO. 177 OVER BEAVER CREEK.		505	STPOFF STPOFF										R 25	C 480	
	,	DIV																

TYPE OF WORK / ESTIMATED COST IN THOUSANDS / PROJECT BREAKS

		ID		P	ROJ	PRIOR YEARS		STATE	TRANSPOR	TATION	PROGRAM					L	DEVELO	PMENTAL F	PROGR	?AM			٦г	UNFUNDED
COUNTY	ROUTE/CITY	ID Number	LOCATION / DESCRIPTION L	ENGTH (TI	10U) (	COST (THOU) FUNDS FY 2015		FY 2016 FY 2017	FY 2	018	FY 2019	FY	2020	FY 2	2021	FY 2022	2	FY 2023		FY 2024	1	FY 2025	Fl	JTURE YEARS
FEDER ASHE	AL BRIDGE PROJECTS SR 1347 (TEABERRY ROAD)	B-4016 HF	REPLACE BRIDGE NO. 273 OVER BIG HORSE CREEK.		972	312 HFB HFB			R	60	C 600					$\equiv$	$\overline{\pm}$						 Э Е	
ASHE	SR 1351 (CAMPBELL ROAD)	B-3804 HF	REPLACE BRIDGE NO. 296 OVER NORTH FORK NEW RIVER.		4264	59 HFB HFB					R 380	C	3825			<del>-</del>	$\overline{\mathbf{H}}$				$\overline{\Box}$			
ASHE	SR 1376 (JOE THOMAS ROAD)	B-4705 DIV	REPLACE BRIDGE NO. 69 OVER LITTLE HELTON CREEK.		917	917 UNDER CONSTRUCTION																		
ASHE	SR 1503 (LOW WATER BRIDGE ROAD)	B-5504	REPLACE BRIDGE NO. 337 OVER NORTH FORK NEW RIVER.		1980	STPOFF STPOFF			R	180	C 1800						丑				$\overline{\blacksquare}$		3 E	
ASHE	SR 1509 (CLAYBANK ROAD)	B-5147 HF	REPLACE BRIDGE NO. 327 OVER CREEK.		725	300 HFB HFB	R	40 C 385								<u> </u>	oxdot				$\blacksquare$		3 E	
ASHE	SR 1523 (SILAS CREEK ROAD)	B-5838 HF	REPLACE BRIDGE NO. 309 OVER SILAS CREEK.		385	HFB HFB										R 35	j	C 350					$\exists E$	
ASHE	SR 1527 (HELTON ROAD)	B-4706 HF	REPLACE BRIDGE NO. 48 OVER BIG HELTON CREEK.		685	HFB HFB					R 60	С	625				$\blacksquare$				$\blacksquare$		3 E	
ALLEGHANY ASHE AVERY CALDWELL SURRY WATAUGA WILKES YADKIN	VARIOUS	BD-5111	DIVISION 11 PURCHASE ORDER CONTRACT BRIDGE REPLACEMENT PROJECTS AT SELECTED LOCATIONS.	1:	8656	16656 STPOFF R 200 STPOFF C 1800																	3 E	
						PART UNDER CONSTRUCTION	I - BRI	IDGE PURCHASE ORDER CO	NTRACT (BPC	OC)														
MITIGA ALLEGHANY ASHE AVERY CALDWELL SURRY WATAUGA WILKES YADKIN	ITION PROJECTS VARIOUS	EE-4911	ECOSYSTEM ENHANCEMENT PROGRAM FOR DIVISION 11 PROJECT MITIGATION.	1	7405	17405																		
HAZAR	D ELIMINATION PROJECTS					IN PROGRESS	_																	
ALLEGHANY ASHE AVERY CALDWELL SURRY WATAUGA WILKES YADKIN	VARIOUS	W-5211	DIVISION 11 RUMBLE STRIPS, GUARDRAIL, SAFETY AND LIGHTING IMPROVEMENTS AT SELECTED LOCATIONS.		450	450																		

DIVISION PURCHASE ORDER CONTRACT (DPOC) - IN PROGRESS

DIV - Division Category EX - Exempt Category
HF - State Dollars (Non STI) REG - Regional Category
SW - Statewide Category TRN - Transition Project

					TOTAL						TYPE OF WO	KK/ESIIMATED	COST IN THOUSA	ND2 / PROJECT	RKFWK2			
		ID			PROJ COST				STATE TH	PANSPORTATIO	N PROGRAM			DEVI	ELOPMENTAL PA	ROGRAM		UNFUNDED
COUNTY	ROUTE/CITY	NUMBER	LOCATION / DESCRIPTION	LENGTH	(THOU)	(THOU) FUNDS	FY 2015	FY 2016	FY 2017	FY 2018	FY 2019	FY 2020	FY 2021	FY 2022	FY 2023	FY 2024	FY 2025	FUTURE YEARS
	CEMENT (CALL PROJECTS)																	
ALLEGHANY ASHE AVERY	VARIOUS	E-4975	BLUE RIDGE NATIONAL HERITAGE SITES. INTERPRETATIVE AND GATEWAY MARKERS		576	576												
BUNCOMBE BURKE																		
CALDWELL CHEROKEE CLAY																		
GRAHAM HAYWOOD																		
HENDERSON JACKSON																		
MACON MADISON																		
McDOWELL MITCHELL POLK																		
RUTHERFORD SURRY																		
SWAIN TRANSYLVANIA																		
WATAUGA WILKES																		
YANCEY						LINDED CO.	NCTRUCTION											
RURAL	PROJECTS					UNDER COI	NSTRUCTION						<u> </u>					
AVERY WATAUGA	NC 105	R-2566*	US 221 TO SR 1107 (NC 105 BYPASS) IN BOONE. WIDEN TO MULTI-LANES.	14.8	113105	2455 NHP NHP NHP									R 1000 B			R 1000 A C 60350 A
						NHP NHP NHP				R 100 BA	C 1400 BA				U 6800 B			C 40000 B
						REG B	SR 1136 (CLARKS	COUNTY TO SR 1136 CREEK ROAD) TO S BRIDGE OVER WA	SR 1107 (NC 105 B	YPASS) IN BOON	E.	DADSTONE ROAD).	- WITHIN THE LIMIT	S OF R-2566 B				
						PLANNING/	DESIGN IN PROGR	RESS										
<u>FEDER</u> AVERY	AL BRIDGE PROJECTS SR 1114 (BIG PLUMTREE	B-5380	REPLACE BRIDGE NO. 141 OVER CREEK.		805	200 HFB HFB		R 55	C 550									
	CREEK ROAD)	HF																
AVERY	SR 1166	BK-5117 DIV	REPLACE BRIDGE NO. 16 OVER HORSE CREEK.		765	765												
AVERY	SR 1168 (TUCKER HOLLOW ROAD)	B-5524	REPLACE BRIDGE NO. 149 OVER HORSE CREEK.		440	UNDER COI HFB HFB	NSTRUCTION - BRI	IDGE PURCHASE OR	RDER CONTRACT		R 40	C 400						
		HF																
AVERY	SR 1306 (HICKS HOLLOW ROAD)	B-5835 DIV	REPLACE BRIDGE NO. 125 OVER ELK RIVER.		790	STPOFF STPOFF							R 40	C 750				
AVERY	SR 1536 (GREENE ROAD)	B-5383	REPLACE BRIDGE NO. 143 OVER LINVILLE RIVER.		1020	200 HFB HFB		R 95	C 725									
		HF											<u> </u>					

### TYPE OF WORK / ESTIMATED COST IN THOUSANDS / PROJECT BREAKS

					TOTAL	PRIOR										/ ESTIVIF	TED CO:	ST IN THO	USAND								,	
		ID			COST	YEARS COST					STATE		PORTATI									PMENTAL PI					. —	FUNDED
COUNTY	ROUTE/CITY	NUMBER	R LOCATION / DESCRIPTION	LENGTH	(THOU)	(THOU) FUI	NDS F	Y 2015	FY 2016		FY 2017		FY 2018	FY 2019	١	FY 202	.0	FY 20	)21	FY 202	2	FY 2023	F	Y 2024	F۱	2025	FUTU	RE YEARS
	AL BRIDGE PROJECTS	DD 5444	DIVIDION 44 DUDOUAGE ODDED CONTDAGE		40/5/	4//F/ CTD/	orr I bl	200					1	 1 1		1				-	1 1		1 1			-	1	
ALLEGHANY ASHE AVERY CALDWELL SURRY WATAUGA WILKES	VARIOUS	BD-5111	DIVISION 11 PURCHASE ORDER CONTRACT BRIDGE REPLACEMENT PROJECTS AT SELECTED LOCATIONS.		18656		OFF C	1800											<del>     </del>		<del>   </del>	+ +					l <u>                                    </u>	
YADKIN																												
		DIV																										
MITICA	ATION PROJECTS					PAR	T UNDER CO	ONSTRUCTION	N - BRIDGE PURC	CHASE (	ORDER CO	NTRACT	(BPOC)															
ALLEGHANY ASHE AVERY CALDWELL SURRY WATAUGA WILKES YADKIN	VARIOUS	EE-4911	ECOSYSTEM ENHANCEMENT PROGRAM FOR DIVISION 11 PROJECT MITIGATION.		17405	17405																						
						IN PR	ROGRESS																					
HAZAR	D ELIMINATION PROJECTS																											
ASHE AVERY CALDWELL SURRY WATAUGA WILKES YADKIN			SAFETY AND LIGHTING IMPROVEMENTS AT SELECTED LOCATIONS.																									
						DIVIS	SION PURCH	HASE ORDER	CONTRACT (DPC	OC) - IN	PROGRESS	S																
ENHAN	ICEMENT (CALL PROJECTS)																											
ALLEGHANY ASHE AVERY BUNCOMBE BURKE CALDWELL CHEROKEE CLAY GRAHAM HAYWOOD HENDERSON JACKSON MACON MADISON MCDOWELL MITCHELL POLK RUTHERFORD SURRY SWAIN TRANSYLVANIA WATAUGA WILKES YANCEY	VARIOUS	E-4975	BLUE RIDGE NATIONAL HERITAGE SITES. INTERPRETATIVE AND GATEWAY MARKERS.		576	576																						
						UNDI	ER CONSTR	RUCTION																				

DIV - Division Category EX - Exempt Category
HF - State Dollars (Non STI) REG - Regional Category
SW - Statewide Category TRN - Transition Project

Mary	DIVISION	•				TOTAL PRIO	IR				TYPE OF WO	RK / ESTIMATED C	OST IN THOUS	ANDS / PROJECT	BREAKS			
March   Marc			ID			PROJ YEAF	RS		STATE TR	RANSPORTATIO	N PROGRAM			DEVI	LOPMENTAL P	ROGRAM		UNFUNDED
Surface   Surf	COUNTY	ROUTE/CITY		R LOCATION / DESCRIPTION	LENGTH	(THOU) (THO	U) FUNDS FY 2015	FY 2016	FY 2017	FY 2018	FY 2019	FY 2020	FY 2021	FY 2022	FY 2023	FY 2024	FY 2025	FUTURE YEAR
A	<b>RURA</b> CALDWELL	US 64/NC 90/NC 18		(WILKESBORO BOULEVARD) AND US 64/NC 90 (TAYLORSVILLE ROAD). CONSTRUCT		235	T T							R 45		C 190		
Substitution   Subs	CALDWELL WATAUGA	US 321	R-2237*	OF BLOWING ROCK. WIDEN TO MULTI-	15.3	254862 23726	A NORTH OF NC 268 B SR 1370 (KIRBY MO	OUNTAIN ROAD) TO S	SR 1500 (BLACK	BERRY ROAD) - (								
Link   Mile	URBA	N PROJECTS																
CALINYELL   SP 1001   PREMETRY   U271   SE 1913   SQUITMEST BOUL FLARES (TO US 211)   LEDGIC WORLD'S LEDGIC TO ULL'S LEDGIC STORY (LEDGIC CONTINUE)   LEDGIC WORLD'S LEDGIC TO ULL'S LEDGIC CONTINUE CO	BURKE CALDWELL CATAWBA	US 321	U-4700		17.2	440818 409	NHP	08 (MISSION ROAD) ROAD) TO US 64/NC 1		R 420 CA		C 583 CA	C 8350 /			C 17525 A		R 25400 B M 2372 B C 41800 B R 94400 C C 98400 C
PRINCE   Transfer							PLANNING/DESIGN IN PROGR	ESS - INCLUDES B-44	150									
HICKORY CONSTRUCT A TWO LANK FACILITY ON REVAILURATION (AND CANDER)  ALEXANDER VARIOUS  USS16  STPDA IN THE GREATER HICKORY METROPOLITAN H-JANNING ORGANIZATION (METROPOLITAN H-JANNING ORGANIZATION)  METROPOLITAN H-JANNING ORGANIZATION  METROPOLITAN H-JANNING ORGANIZATIO	CALDWELL	·	U-2211	1712 (STARCROSS ROAD) EAST OF US 321 IF LENOIR. WIDEN TO MULTILANES WITH CURB AND GUTTER, PART ON NEW LOCATION AND CONSTRUCT AN		39149 3914	A SOUTH OF SR 1933											
ALEXANDER VARIOUS U-5615 STEPLA IN THE GREATER MICKORPY METROPOLITAR PLANNING ORGANIZATION (MPO) AREA.  DIV  CALDWELL GRANTE FALLS U-576 NTERSECTION OF SR 1106 (MUKE STREET) AND US STATA REALGEM INTERSECTION.  REG  PLANNINGODESIGNALET BY DIVISION  1912 1912  FEASIBILITY STUDIES  CALDWELL US 321A U-254 SR 100 (FALSE) AND THE GREATER FALLS 8.6 188 188 188 188 188 188 188 188 188 18	CALDWELL	NEW ROUTE	U-5204	HICKORY. CONSTRUCT A TWO-LANE		7566 756												
DIV   CALDWELL   GRANTE FALLS   U-5776   NTERSECTION OF SR 1106 (DUKE STREET)   235	ALEXANDER BURKE CALDWELL CATAWBA	VARIOUS	U-5615	METROPOLITAN PLANNING ORGANIZATION		42525	STPDA C 8100				C 2700 C 675				0 2700			
AND US 321A REALIGN INTERSECTION.  REG  PLANNING/DESIGN/LET BY DIVISION  CALDWELL HUDSON U-3437 ROAD) AND ROVE. COFFEY DRIVE IN HUDSON. INTERSECTION MPROVEMENTS.  UNDER CONSTRUCTION  FEASIBILITY STUDIES CALDWELL US 321A U-2543 SR 1107 (FALLS AVENUE) IN GRANITE FALLS 8.6 188 188 180 FEASIBILITY STUDIES CALDWELL US 321A U-2543 REG GUNPOWDER CREEK.  FEASIBILITY STUDY RE-EVALUATION IN PROGRESS  FEASIBILITY STUDY RE-EVALUATION IN PROGRESS			DIV															
CALDWELL HUDSON U-3437 INTERSECTION OF SR 1160 (MT. HERMAN ROAD) AND ROY E. COFFEY DRIVE IN HODSON. INTERSECTION IMPROVEMENTS.  FEASIBILITY STUDIES CALDWELL US 321A U-2543 SR 1107 (FALLS AVENUE) IN GRANITE FALLS 8.6 188 188 188 170 SR 1180 (MCLEAN DRIVE) IN LENOIR. TWO-LANE UPGRADE.  FEDERAL BRIDGE PROJECTS CALDWELL US 321A B-5138 REPLACE BRIDGE NO. 6 OVER LITTLE 1269 1269 REG GUINPOWDER CREEK.	CALDWELL	GRANITE FALLS				235	T T			R 45		C 190						
FEASIBILITY STUDIES CALDWELL US 321A U-2543 SR 1107 (FALLS AVENUE) IN GRANITE FALLS 8.6 188 188 TO SR 1180 (MCLEAN DRIVE) IN LENOIR. TWO-LANE UPGRADE.  FEDERAL BRIDGE PROJECTS CALDWELL US 321A B-5138 REPLACE BRIDGE NO. 6 OVER LITTLE 1269 1269 REG GUNPOWDER CREEK.	CALDWELL	HUDSON	U-3437	ROAD) AND ROY E. COFFEY DRIVE IN		1912 191.	2	VISION										
CALDWELL US 321A U-2543 SR 1107 (FALLS AVENUE) IN GRANITE FALLS 8.6 188 188 TO SR 1180 (MCLEAN DRIVE) IN LENOIR. TWO-LANE UPGRADE.  FEDERAL BRIDGE PROJECTS CALDWELL US 321A B-5138 REPLACE BRIDGE NO. 6 OVER LITTLE 1269 1269 REG GUNPOWDER CREEK.	EEASI	BII ITV STUDIES					UNDER CONSTRUCTION											
FEDERAL BRIDGE PROJECTS CALDWELL US 321A B-5138 REPLACE BRIDGE NO. 6 OVER LITTLE 1269 1269 REG GUNPOWDER CREEK.	CALDWELL		U-2543	TO SR 1180 (MCLEAN DRIVE) IN LENOIR.	S 8.6	188 18	8											
CALDWELL US 321A B-5138 REPLACE BRIDGE NO. 6 OVER LITTLE 1269 1269  REG GUNPOWDER CREEK.		AL DRIDGE DES LEGTS					FEASIBILITY STUDY RE-EVALU	UATION IN PROGRES	SS									
UNDER CONSTRUCTION	<u>FEDEI</u> CALDWELL					1269 126	9											
							UNDER CONSTRUCTION											

March   Marc						TOTAL	PRIOF	₹					TYPE OF	F WORK / ES	STIMATED C	COST IN THOUS	ANDS / PROJEC	T BREAKS			
Marie   Mari			ID			PROJ	YEAR	S			STATE	TRANSPORTAT	ON PROGRA	М			DE	ELOPMENTAL F	PROGRAM		UNFUNDED
State   Stat	COUNTY	ROUTE/CITY	NUMBER	R LOCATION / DESCRIPTION	LENGTH				2015	FY 2016	FY 2017	FY 2018	FY 20	19 F	Y 2020	FY 2021	FY 2022	FY 2023	FY 2024	FY 2025	FUTURE YEARS
CLIPPEL   STATE   ST	FEDER/	AL BRIDGE PROJECTS							-												
The content of the	CALDWELL	US 321	B-4450			17	17														
Substitute   Sub				MVER.				TO BE CONSTRUC	CTED WITH U	I-4700											
State   Stat	CALDWELL	SR 1356	B-3819			1093	1093		<u> </u>	1700											
Section   1973		(OLD JOHNS RIVER ROAD)		RIVER.																	
Mark			DIV																		
Marie   Mari	CALDWELL	CD 1702	D 4701	DEDLACE DRIDGE NO. 57 OVED MIDDLE		/07	/07		ICTION												
Maria   Mari	CALDWELL		D-4/21			087	087														
MALSON MALOUS PROJECTS  OUT OF THE PROJECT STATE OF		(,	DIV																		
SPECT OF 1990   1990								UNDER CONSTRU	ICTION												
MANY STATES STATE AND ADDRESS STATES OF THE PROPERTY SMILE OF THE	ALLEGHANY	VARIOUS	BD-5111	DIVISION 11 PURCHASE ORDER CONTRACT		18656	16656	STPOFF R													
ALLIGORING MORES  NOTICE  MORES  MORE								STPOFF C	1800		1										
9.9887   19.00																					
MARCHIPAL BRIDGE PROJECTS   1/10	SURRY																				
MUNICIPAL   SET 195   CREEK	WATAUGA																				
MUNICIPAL BRIDGE PROJECTS   P. 4911   PROJECT MINICIPAL PROGRAM   P. 492   P. 493   P. 494																					
SHIDE   CRUM   SHIDE   PROJECTS   CALDWELL   SHOULD NO. 72 OVER ISSIS MILL   40   BF   M   C   450   M   M   M   M   M   M   M   M   M	TABILITY .		DIV																		
SHIDE   CRUM   SHIDE   PROJECTS   CALDWELL   SHOULD NO. 72 OVER ISSIS MILL   40   BF   M   C   450   M   M   M   M   M   M   M   M   M																					
OIL DIOMESTRATE   READING PROJECTS   CAUNULIPAL BRIDGE PROJECTS   CREEK.   UNDER CONSTRUCTION - CITY OF LENGIR - MUNICIPAL PROJECT	CALDWELL	SD1354	D 5205	DEDI ACE DDIDCE NO. 122 OVED ESTES MIL	<u> </u>	440			NSTRUCTION	I - BRIDGE PURCH	ASE ORDER CO		<u> </u>	<del> </del>	<u> </u>					1 1 1	1 —
MUNICIPAL   RIDGE PROJECTS   FORWARD   FORWA	CALDWLLL		D-3363	CREEK.	.L	440						K 40	C 40	00							
MUNICIPAL BRIDGE PROJECTS CALDWELL LENGER (PARKINE BROWLY) DIV  MITIGATION PROJECTS ASSIE WATARIA BRUNKEN WARRING AND PROJECTS MUNICIPAL BRIDGE PROJECT MITIGATION.  MITIGATION PROJECTS ASSIE WATARIAGA WATAR																					
LENOR B 5911 REPLACE BRIDGE NO 74 OVER LOWER 719 719  DIV LINDER CONSTRUCTION - CITY OF LENOR - MUNICIPAL PROJECT  ALLEGIANY VARIOUS EL-4911 CONSTRUCTION-INFO, LET MINICATION, PROJECT MI			HF																		
LENOR B 5911 REPLACE BRIDGE NO 74 OVER LOWER 719 719  DIV LINDER CONSTRUCTION - CITY OF LENOR - MUNICIPAL PROJECT  ALLEGIANY VARIOUS EL-4911 CONSTRUCTION-INFO, LET MINICATION, PROJECT MI	MUNICU	DAL PRINCE PROJECTS																			
CRAINVIEW DRIVE)   CREEK   C	CALDWELL		B-5011	REPLACE BRIDGE NO. 74 OVER LOWER		719	719	1													
MITIGATION PROJECTS  ALLEGIANY VARIOUS ASSIE ASSIE ASSIE ASSIE ASSIE ASSIE ASSIE ASSIE ASSIE AUGUS AUG		(FAIRVIEW DRIVE)		CREEK.																	
MITGATION PROJECTS  ALLECHAMY VARIOUS EC 4911 ECOSYSTEM ENHANCEMENT PROGRAM FOR 17405 17405  ASSIE AVERY CALDWELL SURRY VARIOUS WITHOUT PROJECT MITIGATION.  IN PROGRESS   HAZARD ELIMINATION PROJECTS ASSIE ALLECHAMY VARIOUS W-5211 SKETY AND LICHTINGS IMPROVEMENTS AT SELECTED LOCATIONS.  ASSIE AVERY CALDWELL SURRY VARIOUS W-5211 SKETY AND LICHTINGS IMPROVEMENTS AT SELECTED LOCATIONS.  AURERY CALDWELL SURRY VARIOUS W-5211 SKETY AND LICHTINGS IMPROVEMENTS AT SELECTED LOCATIONS.			DIV																		
ALLECHANY VARIOUS EL-491 COSYSTEM EMIANCEMENT PROCRAM FOR 17405 17405 ASSES VARIOUS UNISION 11 PROJECT MITIGATION.  WITIGATION OF THE PROJECT MITIGATION.  IN PROGRESS  MEACH PROJECT VARIOUS								UNDER CONSTRU	ICTION - CITY	Y OF LENOIR - MUN	IICIPAL PROJE	CT									
ASHE DIVISION 11 PROJECT MITIGATION.  AVERY CALDWELL SURRY WATAUGA WILKES YADKIN  IN PROGRESS  LLEGHANY VARIOUS W5211 AVERY AVERY AVERY AVERY AVERY AVERY WATAUGA WILKES SAFETY AND LIGHTING IMPROVEMENTS AT SELECTED LOCATIONS.  SELECTED LOCATIONS.  AVERY WATAUGA WILKES YADKIN  WILKES YADKIN  WATAUGA WILKES YADKIN  WATAUGA WILKES			FF-4911	FCOSYSTEM ENHANCEMENT PROGRAM FO	P	17405	17405														
AUCRY CALD WELL SURRY WATAGRA WILLES VADARIN    MACRO   SUMMATION PROJECTS ALLEGHANY   VARIOUS   W-5211   SAFETY AND LICHTHICK IMPROVEMENTS AT SAFETY AND LICHT	ASHE	VARIOUS	LL-4711		IX.	17403	17403														
SURTY WATAUGA WATAUGA WATAUGA WATAUGA WATAUGA WALES YADKIN  IN PROGRESS  IN PROGRESS  ALLEGHANY VARIOUS W-521 SAFETY AND LIGHTING IMPROVEMENTS AT SELECTED LOCATIONS.  ASHE AVERY SELECTED LOCATIONS. SURTY WATAUGA WATAUGA WATAUGA YADKIN  WATAUGA YADKIN	AVERY																				
WATAUGA WILKES YADKIN  HAZARD ELIMINATION PROJECTS ALLEGHANY VARIOUS W-5211 SAFETY AND LIGHTING IMPROVEMENTS AT SELECTED LOCATIONS.  SURTY WATAUGA WILKES YADKIN  WILKES YADKIN																					
WILKES YADKIN  HAZARD ELIMINATION PROJECTS  ALLEGHANY VARIOUS W-5211 ASHE AUERY AUERY SELECTED LOCATIONS. SELECTED LOCATIONS. SURY WATAUGA WILKES YADKIN																					
HAZARD ELIMINATION PROJECTS ALLEGHANY VARIOUS W-5211 DIVISION 11 RUMBLE STRIPS, GUARDRAIL, 450 450 ASHE SAFETY AND LIGHTING IMPROVEMENTS AT SELECTED LOCATIONS.  AVERY SELECTED LOCATIONS.  WATAUGA WILKES YADKIN	WILKES																				
HAZARD ELIMINATION PROJECTS  ALLEGHANY VARIOUS W-5211 DIVISION 11 RUMBLE STRIPS, GUARDRAIL, 450 450 ASHE SAFETY AND LIGHTING IMPROVEMENTS AT  AVERY SELECTED LOCATIONS.  SURRY  WATAUGA WILKES YADKIN	YADKIN																				
HAZARD ELIMINATION PROJECTS  ALLEGHANY VARIOUS W-5211 DIVISION 11 RUMBLE STRIPS, GUARDRAIL, 450 450 ASHE SAFETY AND LIGHTING IMPROVEMENTS AT  AVERY SELECTED LOCATIONS.  SURRY  WATAUGA WILKES YADKIN								IN PROGRESS													
ALLEGHANY VARIOUS W-5211 DIVISION 11 RUMBLE STRIPS, GUARDRAIL, 450 450 ASHE AVERY AVERY SELECTED LOCATIONS.  SURRY WATAUGA WILKES YADKIN	HAZARI	ELIMINATION PROJECTS						IIV I ROURESS		-											
AVERY CALDWELL SURRY WATAUGA WILKES YADKIN	ALLEGHANY		W-5211			450	450	1													
AVERY CALDWELL SURRY WATAUGA WILKES YADKIN	ASHE																				
SURRY WATAUGA WILKES YADKIN																					
WILKES YADKIN	SURRY																				
YADKIN	WATAUGA																				
	WILKES																				
DIVISION PURCHASE ORDER CONTRACT (DPOC) - IN PROGRESS	TAUKIN																				
DIVISION PURCHASE ORDER CONTRACT (DPOC) - IN PROGRESS																					
								DIVISION PURCHA	ASE ORDER (	CONTRACT (DPOC)	- IN PROGRES	S									·

TYPE OF WORK / ESTIMATED COST IN THOUSANDS / PROJECT BREAKS

					TOTAL PRIOR		-				KK / ESTIMATED	COST IN THOUSAN					
		ID			PROJ YEARS COST COST			STATE TR	PANSPORTATIO	N PROGRAM			DEVE	LOPMENTAL PR	POGRAM		UNFUNDED
COUNTY	ROUTE/CITY	NUMBER	R LOCATION / DESCRIPTION	LENGTH	(THOU) (THOU) FUNDS	FY 2015	FY 2016	FY 2017	FY 2018	FY 2019	FY 2020	FY 2021	FY 2022	FY 2023	FY 2024	FY 2025	FUTURE YEARS
ENHAN	CEMENT (CALL PROJECTS)																
ALLEGHANY	VARIOUS	E-4975	BLUE RIDGE NATIONAL HERITAGE SITES.		576 576												
ASHE			INTERPRETATIVE AND GATEWAY MARKERS	<b>)</b> .													
AVERY BUNCOMBE																	
BURKE																	
CALDWELL																	
CHEROKEE																	
CLAY																	
GRAHAM																	
HAYWOOD																	
HENDERSON JACKSON																	
MACON																	
MADISON																	
McDOWELL																	
MITCHELL																	
POLK																	
RUTHERFORD SURRY																	
SWAIN																	
TRANSYLVANIA																	
WATAUGA																	
WILKES																	
YANCEY																	
					LINDED CO	ONSTRUCTION											
ROADSI	DE ENVIRONMENTAL PROJE	CTS (SCE	:NIC)		UNDER CC	DNSTRUCTION						<u> </u>					
CALDWELL	UPPER YADKIN	S-5504	UPPER YADKIN WAY SCENIC BYWAY.		57 57												
WILKES	WAY SCENIC		INSTALL WAYSHOWING SIGNAGE.														
	BYWAY																
					LINDED OF	ONICEDIACTION COM	40 NATIONAL COEN	IO DVINAVO ODANI	<del>-</del>								
INTERS	TATE PROJECTS				UNDER CC	DNSTRUCTION - 20	12 <u>NATIONAL SCEN</u>	IC BYWAYS GRAN	I								
SURRY	1-74	I-5002	I-77 TO US 601. PAVEMENT REHABILITATION	N. 6	12090 10034 NHP	CG 514	CG 514	CG 514	CG 514								
		TRN															<u> </u>
					PRO IECT	COMPLETE - GARV	/EE BOND FUNDING	\$ \$4 69 MILLION: PA	AYBACK FY 2007 -	FY 2018							
SURRY	I-74	I-5862	VIRGINIA STATE LINE TO I-77. PAVEMENT	4.9	4000 NHPIM	OGNIT ELTE OF INC	LEE BOND I GIRBING	, t.:07 MILEE OIT, 17	T T T T T T T T T T T T T T T T T T T	1 1	C 4000						1 <del></del>
		SW	REHABILITATION.									<u> </u>					<u> </u>
SURRY	1-74	I-5863	0.3 MILE EAST OF SR 2258 (OLD 601) TO 0.6	5.2	2400 NHPIM		<del> </del>	<del>                                     </del>	<del>                                      </del>	<del>                                     </del>	C 2400	i <del></del>	<del> </del>	T   T	<del>                                     </del>	<del>                                     </del>	<del></del>
JUNNI	1-74	1-3863 SW	MILE EAST OF US 52. PAVEMENT	J.Z	Z4UU [NHIF IIVI			1 1 1		1 1 1	C 2400	·		<del></del>	<del></del>		J []
		SW	REHABILITATION.														_
SURRY	I-77	I-5830	0.3 MILE NORTH OF SR 1345 (BEULAH ROAD	) 2.2	2993 NHPIM					C 2993							
		SW	TO I-74. PAVEMENT REHABILITATION.														
SURRY	I-77	I-5829	SR 1122 (DOBBINS MILL ROAD) TO SR 1341	4.4	3684 NHPIM					C 3684							
		SW	(WHITE DIRT ROAD). PAVEMENT														<u> </u>
			REHABILITATION.														- ————
SURRY	I-77	I-5803	SR 1341 (WHITE DIRT ROAD) TO 1.3 MILES NORTH OF SR 1345 (BEULAH CHURCH	4	2300 NHPIM				C 2300								
		SW	ROAD). PAVEMENT REHABILITATION.														
SURRY	I-77	I-5802	SR 1131 (FAX WELBORN ROAD) TO 1 MILE	1	1650 NHPIM				C 1650							<del> </del>	1 —
JUNKT	1-77	SW	NORTH OF SR 1131 (FAX WELBORN ROAD).	ı	1000 INTIT IIW				C 1030		1 1 1	l	1 1 1	1 1	1 1 1	1 1 1	J
		SVV	PAVEMENT REHABILITATION.														
SURRY	I-77	I-5801	1.2 MILES NORTH OF US 21 TO 0.4 MILE	1	900 NHPIM				C 900								
		SW	NORTH OF SR 1136 (EBENEZER CHURCH ROAD). PAVEMENT REHABILITATION.		. —		-	-			-	-			-	-	
<del></del>			<u> </u>														
SURRY	I-77	I-5603	MILEMARKER 95 TO MILEMARKER 99. PAVEMENT REHABILITATION.	4	3085 3085												
			. AVENERI REHADILHA HON.		LINDED CO	MICTULICAL											
					UNDER CC	ONSTRUCTION											

DIV - Division Category EX - Exempt Category
HF - State Dollars (Non STI)
SW - Statewide Category TRN - Transition Project

					TOTAL	PRIOR					TYPE OF V	VORK / ESTIMAT	TED COST	IN THOUSAN	DS / PROJECT I	BREAKS			
		ID			PROJ COST	YEARS			STATE T	RANSPORTATION	I PROGRAM				DEVE	LOPMENTAL PR	POGRAM		UNFUNDED
COUNTY	ROUTE/CITY	NUMBER	LOCATION / DESCRIPTION	LENGTH		(THOU) FUNDS	FY 2015	FY 2016	FY 2017	FY 2018	FY 2019	FY 2020	)	FY 2021	FY 2022	FY 2023	FY 2024	FY 2025	FUTURE YEARS
	RSTATE PROJECTS																		
SURRY YADKIN	I-77	I-2808	SOUTH OF SR 1125 (MILE MARKER 71) IN YADKIN COUNTY TO US 21 BYPASS (MILE	12	139806	63822 NHP (	CG 3746 A	CG 3746 A	CG 3746 A	CG 3746 A			$\vdash$						C 61000 B
			MARKER 83.5) IN SURRY COUNTY (EXIT 83). PAVEMENT REHABILITATION.							OST 71) TO US 21 IN (EXIT 83) IN SURRY		NTY (EXIT 79) - CC	OMPLETE						
						SECTION A	- GARVEE BOND F		LION; PAYBACK FY	2007 - FY 2018									_
SURRY	I-77	I-5749 SW	SR 1341 (WHITE DIRT ROAD) TO 1.3 MILES NORTH OF SR 1345 (BEULAH ROAD). PAVEMENT REHABILITATION.	4	1600	NHPIM		C 1600											
	AL PROJECTS																		-
SURRY	US 601	FS-1511A	I-74 TO SR 1104 (CODY TRAIL). WIDEN TO 4- LANES.	7.2		SCHEDULEI	D FOR FEASIBILITY	/ STUDY											
SURRY	US 601	R-5714	US 52 TO SR 1365 (FORREST DRIVE). UPGRADE ROADWAY.	1	6200	T T						R 850 U 100		850 1 100	C 4300				
		REG				ı <u>ı</u>								1	C 4300	1 1 1			J
SURRY	SR 1627 (HOLLY SPRINGS ROAD)	R-5309 TRN	JANICE DRIVE TO COTTAGE DRIVE. RELOCATE ROADWAY FOR MOUNT AIRY- SURRY COUNTY AIRPORT RUNWAY EXTENSION.	1.2	1000	1000													
						UNDER COM	NSTRUCTION BY M	OUNT AIRY-SURI	RY COUNTY AIRPO	रा									
FEDE	ERAL BRIDGE PROJECTS																		
SURRY	I-77 NORTH	B-5831 SW	REPLACE BRIDGE NO. 6 OVER NC 268, SOUTHERN RR, AND YADKIN RIVER.		13000	NHPB NHPB							F	600	C 6200	C 6200			
SURRY	US 52 (NORTH- BOUND LANE)	B-5527 SW	REPLACE BRIDGE NO. 122 OVER TOMS CREEK.		4550	NHPB NHPB					R 400	C 2075		2075					
SURRY	SR 1315 (ZEPHYR MOUNTAIN PARK ROAD)	B-5836 HF	REPLACE BRIDGE NO. 15 OVER MITCHELL RIVER.		2640	HFB HFB									R 240	C 2400			
SURRY	SR 1328 (HAYSTACK ROAD)	B-5173	REPLACE BRIDGE NO. 39 OVER MITCHELL RIVER.		1133	200 STPOFF STPOFF STPOFF	R 85 U 23	C 825											
SURRY	SR 1350 (RED BRUSH ROAD)	B-5841 HF	REPLACE BRIDGE NO. 62 OVER STEWARTS CREEK.		1870	HFB HFB									R 170	C 1700			
SURRY	SR 1621 (SPARGER ROAD)	B-4821	REPLACE BRIDGE NO. 88 OVER PAUL'S CREEK.		1624	1624													-
		DIV					IOTDI IOTICI												
SURRY	SR 1624 (DON BARE ROAD)	B-5824	REPLACE BRIDGE NO. 92 OVER PAULS CREEK.		1870	UNDER COM HFB HFB	NSTRUCTION					R 170		1700					
SURRY	SR 2017 (ARARAT ROAD)	HF B-5837	REPLACE BRIDGE NO. 129 OVER FLAT SHOAL CREEK.		1160	STPOFF STPOFF											R 60	C 1100	
	·	DIV																	
SURRY	SR 2080 (QUAKER CHURCH ROAD)	B-5832	REPLACE BRIDGE NO. 152 OVER ARARAT RIVER.		3800	STPOFF STPOFF							F	200	C 1800	C 1800			
		DIV																	

					TOTAL P						TYPE OF WO	KK / ESTIMATED CC	JST IN THOUSAL	NDS / PROJECT I	SKEAKS			
		ID			PROJ Y				STATE 1	RANSPORTATIO	ON PROGRAM			DEVE	LOPMENTAL PR	OGRAM		UNFUNDED
COUNTY	ROUTE/CITY	NUMBER	R LOCATION / DESCRIPTION LEI	ENGTH	(THOU) (T	HOU) FUNDS	S FY 2015	FY 2016	FY 2017	FY 2018	FY 2019	FY 2020	FY 2021	FY 2022	FY 2023	FY 2024	FY 2025	FUTURE YEARS
	RAL BRIDGE PROJECTS																	
ALLEGHANY	VARIOUS	BD-5111	DIVISION 11 PURCHASE ORDER CONTRACT		18656 1	6656 STPOFF												
ASHE			BRIDGE REPLACEMENT PROJECTS AT SELECTED LOCATIONS.			STPOFF	C 1800											
AVERY			32220723 2337110143.															
CALDWELL SURRY																		
WATAUGA																		
WILKES																		
YADKIN																		
		DIV																
						PART UN	NDER CONSTRUCTION	ON - BRIDGE PURCH	ASE ORDER CON	TRACT (BPOC)								
	ATION PROJECTS																	
ALLEGHANY	VARIOUS	EE-4911	ECOSYSTEM ENHANCEMENT PROGRAM FOR DIVISION 11 PROJECT MITIGATION.		17405 1	7405												
ASHE AVERY			DIVISION TITROSEOT MITTOATION.															
CALDWELL																		
SURRY																		
WATAUGA																		
WILKES																		
YADKIN																		
						IN PROG	RESS											
	RD ELIMINATION PROJECTS																	
SURRY	US 52	SF-4911E	US 52, STOKES COUNTY LINE TO US 52 BUSINESS. INSTALL SHOULDER RUMBLE STRIPS.	2.5	50	50												
						UNDER (	CONSTRUCTION - PL	JRCHASE ORDER CC	NTRACT (POC)									
SURRY	NC 89	W-5307		0.2	2074	2074												
			CURVE RE-ALIGNMENT, PAVEMENT															
			WIDENING, AND PAVED SHOULDERS.															
	Manana	11/ 5044	DUMBION AS DUMBI E OTRIBO OLIABRIDA		450		CONSTRUCTION	· -										
ALLEGHANY	VARIOUS	W-5211	DIVISION 11 RUMBLE STRIPS, GUARDRAIL, SAFETY AND LIGHTING IMPROVEMENTS AT		450	450												
ASHE AVERY			SELECTED LOCATIONS.															
CALDWELL																		
SURRY																		
WATAUGA																		
WILKES																		
YADKIN																		
						DIVISION	I PURCHASE ORDEF	R CONTRACT (DPOC)	- IN PROGRESS									

DIVISION 11					TOTAL PRIOR					TYPE OF WOF	RK / ESTIMATED (	COST IN THOUSAN	DS / PROJECT I	BREAKS			
		ID			PROJ YEARS			STATE TR	ANSPORTATIOI	I PROGRAM			DEVE	LOPMENTAL PR	POGRAM		UNFUNDED
COUNTY	ROUTE/CITY	ID Number	R LOCATION / DESCRIPTION LE	ENGTH	COST COST (THOU) (THOU) FUNDS F	Y 2015	FY 2016	FY 2017	FY 2018	FY 2019	FY 2020	FY 2021	FY 2022	FY 2023	FY 2024	FY 2025	FUTURE YEAR
	NCEMENT (CALL PROJECTS)																
ALLEGHANY ASHE	VARIOUS	E-4975	BLUE RIDGE NATIONAL HERITAGE SITES. INTERPRETATIVE AND GATEWAY MARKERS.		576 576												
AVERY																	
BUNCOMBE																	
BURKE CALDWELL																	
CHEROKEE																	
CLAY																	
GRAHAM HAYWOOD																	
HENDERSON																	
JACKSON																	
MACON																	
MADISON McDOWELL																	
MITCHELL																	
POLK																	
RUTHERFORD SURRY																	
SWAIN																	
TRANSYLVANIA																	
WATAUGA																	
WILKES YANCEY																	
					UNDER CONSTR	RUCTION											_
SURRY	SIDE ENVIRONMENTAL PROJ YADKIN VALLEY	S-5503	NIC) YADKIN VALLEY SCENIC BYWAY		68 68												
YADKIN	SCENIC BYWAY	5 5555	WAYFINDING PROGRAM.		00												
					IN PROGRESS -	2012 NATION	IAL SCENIC BYWAYS	S GRANT									
ASHE RURAL	L PROJECTS US 221	R-2915	US 421 IN WATAUGA COUNTY TO US 221 1	16.1	180750 28678 STP C	13150 A	C 13150 A										1
WATAUGA	00 11.		BUSINESS/NC 88 IN JEFFERSON. WIDEN TO		STP C	11550 B	C 11550 B										
			FOUR LANES DIVIDED.		STP R STP U	15000 C 720 C										++-+	+
					STP M	2 C											
					STP C	13300 D	C 13300 D	C 11000 C	C 11000 C	C 11000 C	C 11000 C						1
					STP	13300 D	C 13300 D	R 900 E									
					STP STP			U 50 E		C 15400 F							
					<u> </u>	421 IN WATAI	JGA COUNTY TO SR	1002 (IDI EWII D D		C 15400 E	WAY IN DDOCDESS	<u>                                   </u>			1 1 1		J
							LD ROAD) TO NORTH					,					
							TH FORK NEW RIVER										
							4 TO US 221 BYPASS										
							ro us 221 Business	S/INC 88 IIN JEFFER	SUN								
CALDWELL	110 224	D 2227*	NORTH OF NO 2/0 TO MULTILIANICS NORTH	15.0	PLANNING/DESI		RESS										, <del>, , , , ,</del>
CALDWELL WATAUGA	US 321	R-2237*	NORTH OF NC 268 TO MULTI-LANES NORTH 1 OF BLOWING ROCK. WIDEN TO MULTI-	15.3	254862 237266 T C	17596 C											J
William			LANES.		A NOR	RTH OF NC 26	8 TO SR 1370 (KIRB)	Y MOUNTAIN ROAF	O) - COMPLETE								
							MOUNTAIN ROAD) TO			OMPLETE							
							BERRY ROAD) TO US										
WATAUGA	US 421/US 321	R-2615*	US 321/US 421 JUNCTION NEAR VILAS TO SR	3.5	58400 T									R 26500			
			1107 (105 BYPASS) - TERMINI OF PROPOSED BOONE BYPASS (U-2703). WIDEN TO MULTI-		T									U 3200		C 7175	0 34535
		REG	LANES.		<u> </u>	[										C 7175	C 21525

Dividion	•				TOTAL	PRIOR				TYPE OF WO	ORK / ESTIMATED CO	OST IN THOUSAN	IDS / PROJECT I	BREAKS			
		ID			PROJ COST	YEARS		STATE T	RANSPORTATIO	N PROGRAM		T	DEVE	LOPMENTAL PR	OGRAM		UNFUNDED
COUNTY	ROUTE/CITY	NUMBE	R LOCATION / DESCRIPTION	LENGTH		(THOU) FUNDS FY 2015	FY 2016	FY 2017	FY 2018	FY 2019	FY 2020	FY 2021	FY 2022	FY 2023	FY 2024	FY 2025	FUTURE YEARS
RURA AVERY WATAUGA	AL PROJECTS NC 105	R-2566*	US 221 TO SR 1107 (NC 105 BYPASS) IN BOONE. WIDEN TO MULTI-LANES.	14.8	113105	2455 NHP	CREEK ROAD) TO	SR 1107 (NC 105	BYPASS) IN BOOM	C 1400 BA AUGA COUNTY. E.		WITHIN THE LIMITS	6 OF R-2566 B	R 1000 B U 6800 B			R 1000 A C 60350 A C 40000 B
						PLANNING/DESIGN IN PROGR	ESS										
WATAUGA	BLOWING ROCK	R-5525 TRN	BLOWING ROCK POST ACUTE CARE FACILITY. CONSTRUCT ACCESS ROAD.	0.25	2476	2476 UNDER CONSTRUCTION. ARG	C PROJECT NO. 174	476									
	AN PROJECTS																
WATAUGA	US 221/321	U-5705 SW	NC 105 INTERSECTION. CONSTRUCT UPGRADES.		2350	NHP NHP				R 450		C 1900					
WATAUGA	US 321/421, NC 194 (KING STREET)	U-5715	COLLEGE STREET INTERSECTION. CONSTRUCT IMPROVEMENTS.		235	NHP NHP			R 45		C 190						
		SW				PLANNING/DESIGN/LET BY DI	VISION										
WATAUGA	NC 105	U-5603 DIV	US 321 (BLOWING ROCK ROAD) TO NC 105 BYPASS. UPGRADE ROADWAY.	2.1	6500	NHP NHP					R 1100		C 5400				
WATAUGA	NC 194	U-5867 DIV	US 421 (KING STREET) TO SR 1306 (HOWARDS CREEK ROAD). WIDEN TO MULLANES.	1.6 TI-	17200	T T								R 4000 U 500		C 6350	C 6350
WATAUGA	SR 1514 (BAMBOO ROAD); SR 1523 (WILSON RIDGE)	U-5810 DIV	US 421/US 221 TO SR 1522 (DEERFIELD ROAD). WIDEN ROADWAY TO 12-FEET LANES WITH 4-FEET PAVED SHOULDERS.	1.9	3100	T T			R 100		C 3000						
EEDE	RAL BRIDGE PROJECTS																
WATAUGA	NC 105	B-5829 SW	REPLACE BRIDGE NO. 5 OVER WATAUGA RIVER.		4100	NHPB NHPB					R 200	C 1950	C 1950				
WATAUGA	SR 1130 (WORLEY ROAD)	B-4670 DIV	REPLACE BRIDGE NO. 200 OVER CREEK.		390	5 STPOFF STPOFF								R 35	C 350		
WATAUGA	SR 1225	BK-5119	REPLACE BRIDGE NO. 25 OVER CREEK.		469	469											
		DIV				BRIDGE PURCHASE ORDER O	ONTRACT (RPOC)	- LINDER CONSTE	LICTION								
WATAUGA	SR 1227 (NORTH FORK ROAD)	B-5386	REPLACE BRIDGE NO. 87 OVER NORTH FORK CREEK.		440	STPOFF STPOFF	DIVINACI (BI GC)	- UNDER CONSTI	R 40	C 400							
WATAUGA	SR 1331 (ROBY GREENE ROAD)	DIV B-4836 DIV	REPLACE BRIDGE NO. 59 OVER SOUTH FORK NEW RIVER.		2008	2008											
WATAUGA	SR 1359 (BROWNWOOD ROAD)	B-5532	REPLACE BRIDGE NO. 142 OVER CREEK.		355	UNDER CONSTRUCTION STPOFF STPOFF				R 30	C 325						
		DIV															

				TOTAL PRIOR				TYPE OF	WORK / ESTI	MATED CO	ST IN THOUS	ANDS / PRO	DJECT BR	EAKS			
		ID		PROJ YEARS COST COST		STATE	TRANSPORTAT	ION PROGRAI	М				DEVELO	PMENTAL PR	POGRAM		UNFUNDED
COUNTY	ROUTE/CITY	NUMBER	R LOCATION / DESCRIPTION LENGTH		FY 2016	FY 2017	FY 2018	FY 201	19 FY 2	2020	FY 2021	FY 2	2022	FY 2023	FY 2024	FY 2025	FUTURE YEARS
	RAL BRIDGE PROJECTS													_			
WATAUGA	SR 1540 (TWEETSIE	B-5177	REPLACE BRIDGE NO. 278 OVER MIDDLE FORK CREEK AND REALIGN INTERSECTIONS	3100 100 HFB HFB				R 50		500			+		++-+		
	(TWEETSIE RAILROAD)		OF US 321 WITH SR 1540 AND SR 1531.			1 1	1 1 1	1 1	1 1 01 2					1	1 1 1		
	TO HEROPIE)	HF															
WATAUGA	SR 1557	B-5118	REPLACE BRIDGE NO. 55 OVER CREEK.	881 250 STPOFF R 40													
	(SHULL'S MILL ROAD)			STPOFF U 116 STPOFF	C 475				+++	+			++		++++	++-+	
		DIV		<u> </u>													·
ALLEGHANY	VARIOUS	BD-5111	DIVISION 11 PURCHASE ORDER CONTRACT	18656 16656 STPOFF R 200				<del></del>	<del></del>	<del></del> i		1 1	1 1		<del>                                     </del>	<del>                                     </del>	<del></del>
ASHE	VARIOUS	ווונ-עם	BRIDGE REPLACEMENT PROJECTS AT	STPOFF C 1800												++++	
AVERY			SELECTED LOCATIONS.														
CALDWELL																	
SURRY																	
WATAUGA WILKES																	
YADKIN																	
		DIV															
				PART UNDER CONSTRUCTION	NI - RDINGE DI IDCH	VSE UDDED CUI	NTDACT (RDOC)										
MITIG	ATION PROJECTS			TAKT UNDER CONSTRUCTION	DRIDGE FORCE	ASE ORDER COI	TITACT (DI OC)										
ALLEGHANY	VARIOUS	EE-4911	ECOSYSTEM ENHANCEMENT PROGRAM FOR	17405 17405													
ASHE			DIVISION 11 PROJECT MITIGATION.														
AVERY																	
CALDWELL SURRY																	
WATAUGA																	
WILKES																	
YADKIN																	
				IN PROGRESS													
HAZA	RD ELIMINATION PROJECTS			IN FROGRESS													· -
ALLEGHANY	VARIOUS		DIVISION 11 RUMBLE STRIPS, GUARDRAIL,	450 450													
ASHE			SAFETY AND LIGHTING IMPROVEMENTS AT SELECTED LOCATIONS.														
AVERY			SELECTED EOGRIFIONS.														
CALDWELL SURRY																	
WATAUGA																	
WILKES																	
YADKIN																	
				DIVISION PURCHASE ORDER	CONTRACT (DPOC	) - IN PROGRESS	;										

March   Marc						TOTAL P						TYPE OF WOI	KK / ESTIMATED	COST IN THOUSAN	D2 / PROJECT I	BKFWK2			
Triangle			ID							STATE TR	PANSPORTATIOI	N PROGRAM			DEVE	LOPMENTAL PR	ROGRAM		UNFUNDED
MICHON   MOVE				LOCATION / DESCRIPTION	LENGTH	(THOU) (T	THOU) FUNDS	FY 2015	FY 2016	FY 2017	FY 2018	FY 2019	FY 2020	FY 2021	FY 2022	FY 2023	FY 2024	FY 2025	FUTURE YEAR
Marked   M																			
NOTICE STATE OF THE STATE OF TH		VARIOUS	E-4975		5.	576	576												
MACRO   Macr																			
Company   Comp																			
CHICAGO   CHIC																			
CAMP																			
MANUAL MECHANICAN MECH																			
MICHIGAN																			
MARCE   MARC																			
MACRON MACRON MACRON MACRON MACRON MACRO M																			
MOORE   MOOR																			
MICHAEL POLICE SUPPLIES AND																			
MILETOR S SURVEY STANDAY MAN A																			
SIMPLY STATE TRANSPLYMINA WATALICA  8 CODIE  6 4905  FINASE E VIN SCHIEDERUN BOOME CONSTRUCTION  WATALICA  8 CODIE  6 4905  FINASE E VIN SCHIEDERUN BOOME CONSTRUCTION  WATALICA  8 CODIE  6 4905  FINASE E VIN SCHIEDERUN BOOME CONSTRUCTION  WATALICA  8 CODIE  6 4905  FINASE E VIN SCHIEDERUN BOOME CONSTRUCTION  WATALICA  8 CODIE  6 4905  FINASE E VIN SCHIEDERUN BOOME CONSTRUCTION  WATALICA  8 CODIE  6 4905  FINASE E VIN SCHIEDERUN BOOME CONSTRUCTION  WATALICA  8 CODIE  6 4905  FINASE E VIN SCHIEDERUN BOOME CONSTRUCTION  WATALICA  8 CODIE  6 4905  FINASE E VIN SCHIEDERUN BOOME CONSTRUCTION  WATALICA  8 CODIE  6 4905  FINASE E VIN SCHIEDERUN BOOME CONSTRUCTION  WATALICA  8 CODIE  6 4905  FINASE E VIN SCHIEDERUN BOOME CONSTRUCTION  WATALICA  8 CODIE  6 4905  FINASE E VIN SCHIEDERUN FINASE CONSTRUCTION  FINASE CONSTRUCTION  FINASE E VIN SCHIEDERUN BOOME FINASE STRUCT UDER TO FINASE AUGUST OF THE CARROL  FINASE STRUCT																			
MATABOR   MATA																			
MATALIAN   MOONE																			
WATALICA   WATALICA   BOONE																			
MATAUGA																			
WATAUGA   BOONE																			
WATALIGN	ICEY																		
### RUNAL PROJECTS #### RUNAL PROJECTS ####################################							UNDER COI	NSTRUCTION											
SHOULDERS	TAUGA F	BOONE	E-4955			287													_
NUMBER   PROJECTS   NUMBER   10 TO MODULTAN VERY ROAD) TO SR   15   2879   28																			
RURAL PROJECTS   R 3405   SP 1002 (MOUNTAIN VIEW ROAD) TO SR   3.5   23879   238199							UNDER COI	NSTRUCTION											
WILKES   NC 268	RURAL PRO	JECTS																	_
WILKES   NC 268   R 2603   NC 18 TO SR 1966 (AIRPORT ROAD),   S 36   S 58   1969   S 70   C   8400   C   840	.KES N	NC 18	R-3405		3.5	23879	23879												
NC 268   R. 2693   NC 18 TO SR 1946 (AIRPORT ROAD)   3.6   35569   10349   SIP   C   8400   C   8				1717. WIDEN TO THREE LANES.			LINDED COL	NETDUCTION											
TRN SHARKER STREET, WORK STREET TO FAIRFLAINS ROAD TO SET 105 AND MEN TO FUELANES FROM SHAVER STREET TO FAIRFLAINS ROAD. WIEN TO FOULANES FROM SHAVER STREET TO FAIRFLAINS ROAD TO SR 1966 (AIRPORT ROAD).  RIGHT OF WAY IN PROGRESS  WILKES NC 268 R 3309 SR 1966 TO THE ELKIN BYPASS. UPGRADE 13.5 125200 STP	KES 1	NC 268	R-2603	NC 18 TO SR 1966 (AIRPORT ROAD)	3.6	35569			C 8400	C 8400	<del>1                                      </del>	<del>1 1 1 1</del>	<del>11 1</del>	1 —			1 1 1		1 <del></del>
SHAVER STREET IN FARRILAINS   RESERVENCE DIVIDED   FROM FAIR STREET TO FARRILAINS   RESERVENCE DIVIDED   FROM FAIR STREET   FARRILAINS	NES II	110 200		CONSTRUCT SIDEWALK FROM NC 18 TO	0.0	00007	10007			1 -1 -1					<u> </u>				
## FROM FAIRPLAINS ROAD TO SR 1966 (AIRPORT ROAD).  ## RIGHT OF WAY IN PROGRESS  ## RIGHT OF WAY IN PRO																			
MILKES   NC 268   R.3309   SR 1966 TO THE ELKIN BYPASS. UPGRADE   13.5   12500   STP																			
WILKES   NC 268   R-3309   SR 1966 TO THE ELKIN BYPASS. UPGRADE   13.5   125200   STP																			
ROADWAY.  WILKES NEW ROUTE  RE5186 WILKES INDUSTRIAL PARK. EAST OF INTERSECTION OF RIVER ROAD, LIBERTY GROVE ROAD AND COLONIAL DRIVE ROAD. CONSTRUCT ACCESS ROAD TO PARK.  UNDER CONSTRUCTION  WILKES NEW ROUTE  UNDER CONSTRUCTION  UNDER CONSTRUCTION  UNDER CONSTRUCTION  WILKES NEW ROUTE  UNDER CONSTRUCTION  UNDER CONSTRUCTION  WILKES NEW ROUTE  UNDER CONSTRUCTION  WILKES NEW ROUTE  UNDER CONSTRUCTION  WILKES NEW ROUTE  UNDER CONSTRUCTION  UNDER CONSTRUCTION  WILKES NEW ROUTE  UNDER CONSTRUCTION  WILKES NEW ROUTE  UNDER CONSTRUCTION  UNDER							RIGHT OF V	WAY IN PROGRES	s										_
DIV  WILKES NEW ROUTE  R-5186 WILKES INDUSTRIAL PARK. EAST OF INTERSECTION OF RIVER ROAD, LIBERTY GROVE ROAD AND COLONIAL DRIVE NORTHEAST TO LIBERTY GROVE ROAD.  CONSTRUCT ACCESS ROAD TO PARK.  UNDER CONSTRUCTION  URBAN PROJECTS  WILKES  WIS 421  U-5312 V-5312 V-5312 NC 16 TO US 421 BUSINESS. CONVERT EXISTING ROADWAY TO SUPER STREET AND ADD SERVICE ROADS.  REG  FEDERAL BRIDGE PROJECTS	KES N	NC 268	R-3309		13.5	125200									R 1000		0 44400	0 44400	0 44400
WILKES NEW ROUTE  R-5186 WILKES INDUSTRIAL PARK. EAST OF INTERSECTION OF RIVER ROAD, LIBERTY GROVE ROAD AND COLONIAL DRIVE NORTHEAST TO LIBERTY GROVE ROAD. CONSTRUCT ACCESS ROAD TO PARK.  URBAN PROJECTS  WILKES  US 421  U-5312 NC 16 TO US 421 BUSINESS. CONVERT EXISTING ROADWAY TO SUPER STREET AND ADD SERVICE ROADS.  FEDERAL BRIDGE PROJECTS  FEDERAL BRIDGE PROJECTS			DIV	NOADWAT.			215										C 41400	C 41400	C 41400
INTERSECTION OF RIVER ROAD, LIBERTY GROVE ROAD AND COLONIAL DRIVE NORTHEAST TO LIBERTY GROVE ROAD. CONSTRUCT ACCESS ROAD TO PARK.  URBAN PROJECTS  WILKES  US 421  U-5312  NC 16 TO US 421 BUSINESS. CONVERT 2.6 22200 1000 NHP	KES 1	NEW ROUTE		WILKES INDUSTRIAL PARK FAST OF		756	756							<del></del>					
NORTHEAST TO LIBERTY GROVE ROAD. CONSTRUCT ACCESS ROAD TO PARK.  UNDER CONSTRUCTION  URBAN PROJECTS  WILKES US 421 U-5312 NC 16 TO US 421 BUSINESS. CONVERT EXISTING ROADWAY TO SUPER STREET AND ADD SERVICE ROADS.  REG  FEDERAL BRIDGE PROJECTS				INTERSECTION OF RIVER ROAD, LIBERTY		, 66	700												
CONSTRUCT ACCESS ROAD TO PARK.   UNDER CONSTRUCTION   URBAN PROJECTS   US 421   U-5312   NC 16 TO US 421 BUSINESS. CONVERT EXISTING ROADWAY TO SUPER STREET AND ADD SERVICE ROADS.   NC 16 TO US 421 BUSINESS. CONVERT EXISTING ROADWAY TO SUPER STREET AND ADD SERVICE ROADS.   NC 16 TO US 421 BUSINESS. CONVERT EXISTING ROADWAY TO SUPER STREET AND ADD SERVICE ROADS.   NC 16 TO US 421 BUSINESS. CONVERT EXISTING ROADWAY TO SUPER STREET AND ADD SERVICE ROADS.   NC 16 TO US 421 BUSINESS. CONVERT EXISTING ROADWAY TO SUPER STREET AND ADD SERVICE ROADS.   NC 16 TO US 421 BUSINESS. CONVERT EXISTING ROADWAY TO SUPER STREET AND ADD SERVICE ROADS.   NC 16 TO US 421 BUSINESS. CONVERT EXISTING ROADWAY TO SUPER STREET AND ADD SERVICE ROADS.   NC 16 TO US 421 BUSINESS. CONVERT EXISTING ROADWAY TO SUPER STREET AND ADD SERVICE ROADS.   NC 16 TO US 421 BUSINESS. CONVERT EXISTING ROADWAY TO SUPER STREET AND ADD SERVICE ROADS.   NC 16 TO US 421 BUSINESS. CONVERT EXISTING ROADWAY TO SUPER STREET AND ADD SERVICE ROADS.   NC 16 TO US 421 BUSINESS. CONVERT EXISTING ROADWAY TO SUPER STREET AND ADD SERVICE ROADS.   NC 16 TO US 421 BUSINESS. CONVERT EXISTING ROADWAY TO SUPER STREET AND ADD SERVICE ROADS.   NC 16 TO US 421 BUSINESS. CONVERT EXISTING ROADWAY TO SUPER STREET AND ADD SERVICE ROADS.   NC 16 TO US 421 BUSINESS. CONVERT EXISTING ROADWAY TO SUPER STREET AND ADD SERVICE ROADS.   NC 16 TO US 421 BUSINESS. CONVERT EXISTING ROADWAY TO SUPER STREET AND ADD SERVICE ROADS.   NC 16 TO US 421 BUSINESS. CONVERT EXISTING ROADWAY TO SUPER STREET AND ADD SERVICE ROADS.   NC 16 TO US 421 BUSINESS. CONVERT EXISTING ROADWAY TO SUPER STREET AND ADD SERVICE ROADS.   NC 16 TO US 421 BUSINESS. CONVERT EXISTING ROADWAY TO SUPER STREET AND ADD SERVICE ROADS.   NC 16 TO US 421 BUSINESS. CONVERT EXISTING ROADWAY TO SUPER STREET AND ADD SERVICE ROADS.   NC 16 TO US 421 BUSINESS. CONVERT EXISTING ROADWAY TO SUPER STREET AND ADD SERVICE ROADS.   NC 16 TO US 421 BUSINESS. CONVERT EXISTING ROADWAY TO SUPER STREET AND ADD SERVICE ROADS.   NC 16 TO US 421 BUSINES																			
URBAN PROJECTS				CONSTRUCT ACCESS ROAD TO PARK.															
WILKES US 421							UNDER COI	NSTRUCTION						<u> </u>					_
EXISTING ROADWAY TO SUPER STREET AND ADD SERVICE ROADS.  REG  FEDERAL BRIDGE PROJECTS			11 5212	NC 14 TO HE 421 DUCINESS CONVEST	2.4	22200	1000 NHD	<del>                                     </del>			ם אנחח	<del>                                      </del>	<del>                                     </del>			<del>                                     </del>	1 1	<del> </del>	1
REG FEDERAL BRIDGE PROJECTS	KES U	US 421	U-031Z	EXISTING ROADWAY TO SUPER STREET	2.0	22200								1					1
FEDERAL BRIDGE PROJECTS				AND ADD SERVICE ROADS.			NHP							C 7050	C 7050				
			REG																
	FEDERAL BI	RIDGE PROJECTS																	
WILKES         SR 1001         B-4676         REPLACE BRIDGE NO. 29 OVER CUB CREEK.         2100         250         STPOFF         C         1850	KES S	SR 1001	B-4676	REPLACE BRIDGE NO. 29 OVER CUB CREEK		2100	250 STPOFF	C 1850											
(OAKWOODS ROAD)	((	(OAKWOODS ROAD)	D.".																
DIV			DIV				DIOUT 6	MAY IN DECCE==											
RIGHT OF WAY IN PROGRESS							RIGHT OF V	WAY IN PROGRES	s										

					TOTAL										( / ESTIMATEL		THOUSANI					
		ID			PROJ COST	YEARS COST				STATE	TRANS	SPORTATI	ON PROGR	PAM				DEVE	LOPMENTAL PI	ROGRAM		UNFUNDED
COUNTY	ROUTE/CITY	NUMBER	R LOCATION / DESCRIPTION	LENGTH		(THOU) FUNDS	FY 2015		FY 2016	FY 2017	1	FY 2018	FY 2	2019	FY 2020		FY 2021	FY 2022	FY 2023	FY 2024	FY 2025	FUTURE YEARS
	AL BRIDGE PROJECTS	D 500/				uen I						1			D (E							
WILKES	SR 1002 (MOUNTAIN VIEW ROAD)	B-5826 HF	REPLACE BRIDGE NO. 136 OVER MULBERRY CREEK.		715	HFB HFB									R 65	С	650					
WILKES	SR 1154 (MT PLEASANT ROAD)	B-4978 HF	REPLACE BRIDGE NO. 82 OVER SOUTH PRONG LEWIS FORK CREEK.		1640	100 HFB HFB		Ē		R 140	C	2 1400				$\exists  \exists$						
WILKES	SR 1313 (CONGO ROAD)	B-4977	REPLACE BRIDGE NO. 75 OVER FISH DAM CREEK.		650	100 HFB HFB		Ε		R 50	C	500				$\exists  \exists$						
		HF				DIVISION PI	URCHASE ORDE	R CONT	RACT (DPOC)													
WILKES	SR 1355 (WHITE OAK ROAD)	B-5828	REPLACE BRIDGE NO. 340 OVER SOUTH FORK REDDIES RIVER.		420	STPOFF STPOFF		Ē								R	20	C 400				
WILKES	SR 1363 (BIG IVY ROAD)	DIV B-5842	REPLACE BRIDGE NO. 110 OVER NORTH PRONG LEWIS FORK CREEK.		370	STPOFF STPOFF		ЭΕ								$\exists \; \boxminus$				R 20	C 350	
		DIV														_						
WILKES	SR 1562 (OLD NC 16)	B-5146 DIV	REPLACE BRIDGE NO. 302 OVER MIDDLE FORK OF REDDIES RIVER.		1564	1564																
		2				UNDER COM	NSTRUCTION															
WILKES	SR 1580 (KUENZEL ELLER DRIVE)	B-4325	REPLACE BRIDGE NO. 718 OVER MIDDLE FORK REDDIES RIVER.		1232																	
		DIV				LINDED COM	NSTRUCTION															
WILKES	SR 1725 (CANE CREEK	B-5523	REPLACE BRIDGE NO. 168 OVER CREEK.		385	STPOFF STPOFF	NSTRUCTION	BE					R	35	C 350	$\exists  \exists$						
	CHURCH ROAD)	DIV																				
WILKES	SR 1753 (ROARING GAP	B-5834	REPLACE BRIDGE NO. 235 OVER CREEK.		210	STPOFF STPOFF		E								R	10	C 200				
	CHURCH)	DIV																				
WILKES	SR 1943 (BREWER HILL ROAD)	B-5525	REPLACE BRIDGE NO. 436 OVER EAST PRONG ROARING RIVER.		1320	HFB HFB		] [					R	120	C 1200	$\exists  \boxminus$						
		HF														_						
WILKES	SR 2418 (MITCHELL MILL ROAD)	B-4846	REPLACE BRIDGE NO. 5 OVER LITTLE HUNTING CREEK.		1192	1192																
		DIV																				
							NSTRUCTION															
ALLEGHANY ASHE AVERY CALDWELL SURRY WATAUGA	VARIOUS	BD-5111	DIVISION 11 PURCHASE ORDER CONTRACT BRIDGE REPLACEMENT PROJECTS AT SELECTED LOCATIONS.		18656	16656 STPOFF STPOFF										$\exists \; \boxminus$						
WILKES YADKIN																						
		DIV																				
						PART UNDE	ER CONSTRUCTI	ON - BR	IDGE PURCHA	SE ORDER CO	ONTRAC	T (BPOC)										

					TOTAL	PRIOR						IYI	'E OF WO	RK / ESTIMA	ATED COS	I IN THOU	SANDS / PI	KOJEĆI B	REAKS				
		ID			PROJ COST	YEARS				STATE	TRANSPORTA	TION PRO	GRAM					DEVEL	OPMENTAL	PROGRAM	i		UNFUNDED
COUNTY	ROUTE/CITY	טו NUMBER	LOCATION / DESCRIPTION LE	ENGTH		(THOU) F	UNDS	FY 2015	FY 2016	FY 2017	FY 201	8 F	Y 2019	FY 202	20	FY 202	1 FY	/ 2022	FY 2023	FY:	2024	FY 2025	FUTURE YEARS
MITIGA	ATION PROJECTS																						
ALLEGHANY ASHE AVERY CALDWELL SURRY WATAUGA WILKES YADKIN	VARIOUS	EE-4911	ECOSYSTEM ENHANCEMENT PROGRAM FOR DIVISION 11 PROJECT MITIGATION.		17405	17405																	
						IN	PROGRES	SS															
HAZAF	RD ELIMINATION PROJECTS																						
WILKES	US 421	W-5521 SW	US 421 NEAR SR 1301 (FALL CREEK ROAD). REALIGNMENT, MEDIAN BARRIER INSTALLATION, AND RUMBLE STRIPS.		3220	HS	SIP I	R 320	C 1450	C 1450													
WILKES	NC 16/NC 18	SF-4911D	INTERSECTION OF NC 16 AND 18 NORTH TO SR 2545 (PLAZA DRIVE). CONSTRUCT A TWO-WAY LEFT TURN LANE AND INSTALL A SOUTHBOUND LEFT TURN LANE ON NC 16/NC 18 AT SR 2545.		825	825																	
								STRUCTION - P	URCHASE ORDER	CONTRACT (POC	)												
WILKES	NC 268	W-5503 REG	NC 268 EAST OF NORTH WILKESBORO. WIDEN MULTIPLE SECTIONS AND IMPROVE SHOULDERS.		6650	600 HS		R 3125 C 2925															
WILKES	SR 2324	W-5511 DIV	SR 2324 (RED, WHITE, AND BLUE ROAD) NEAR SR 2326 (RUTH LINNEY ROAD). IMPROVE HORIZONTAL AND VERTICAL ALIGNMENTS ON SR 2324 NEAR SR 2326 AND REPLACE BRIDGE NO. 193.		1600	225 HS	SIP (	C 1375															
						RIC	GHT OF W	AY IN PROGRE	SS														
ALLEGHANY ASHE AVERY CALDWELL SURRY WATAUGA WILKES YADKIN	VARIOUS	W-5211	DIVISION 11 RUMBLE STRIPS, GUARDRAIL, SAFETY AND LIGHTING IMPROVEMENTS AT SELECTED LOCATIONS.		450	450																	
						DIV	/ISION PUI	RCHASE ORDE	R CONTRACT (DPC	OC) - IN PROGRES	S												

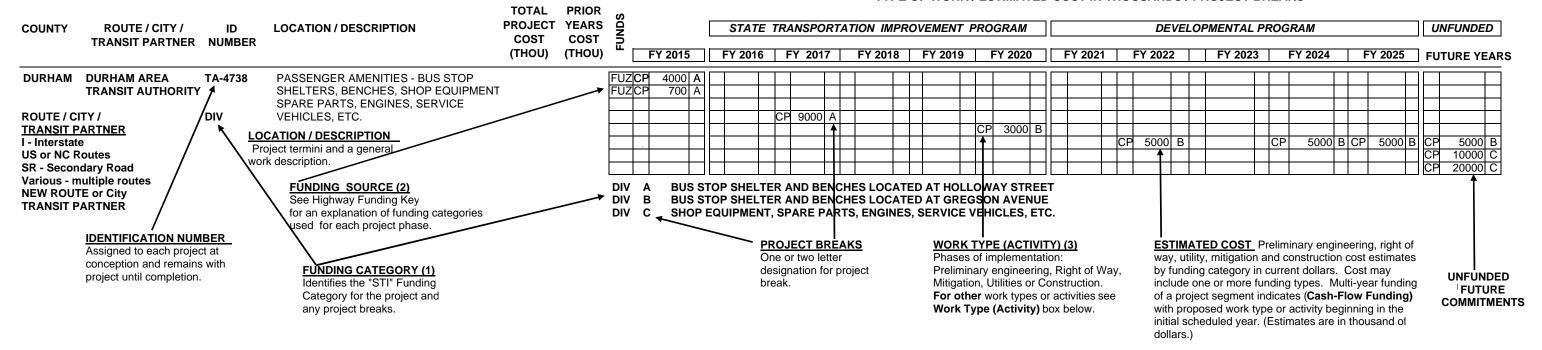
					TOTAL PRIO						TYPE OF WO	RK/ESTIMATED	COST IN THOUSAN	IDS / PROJECT E	BREAKS			
		ID			PROJ YEAF COST COS				STATE TR	ANSPORTATIO	V PROGRAM			DEVE	LOPMENTAL PR	OGRAM		UNFUNDED
COUNTY	ROUTE/CITY	NUMBER	R LOCATION / DESCRIPTION	LENGTH	(THOU) (THO		FY 2015	FY 2016	FY 2017	FY 2018	FY 2019	FY 2020	FY 2021	FY 2022	FY 2023	FY 2024	FY 2025	FUTURE YEARS
ENHAN	CEMENT (CALL PROJECTS)																	
ALLEGHANY ASHE AVERY BUNCOMBE BURKE CALDWELL CHEROKEE CLAY GRAHAM HAYWOOD HENDERSON JACKSON MACON MADISON MCDOWELL MITCHELL POLK RUTHERFORD SURRY SWAIN TRANSYLVANIA	VARIOUS  VARIOUS	E-4975	BLUE RIDGE NATIONAL HERITAGE SITES. INTERPRETATIVE AND GATEWAY MARKERS	i.	576 576	6												
WATAUGA																		
WILKES																		
YANCEY																		
						UNDER COM	NSTRUCTION											
ROADS	IDE ENVIRONMENTAL PROJ	ECTS (SCE	NIC)															
CALDWELL WILKES	UPPER YADKIN WAY SCENIC BYWAY	S-5504	UPPER YADKIN WAY SCENIC BYWAY. INSTALL WAYSHOWING SIGNAGE.		57 5 <sup>-</sup>	7												
						UNDER CON	NSTRUCTION - 20	12 NATIONAL SCENI	C BYWAYS GRANT	Г								
	STATE PROJECTS						, ,		, ,		, , ,		- <del> </del>	, ,		, , ,	, ,	
YADKIN	I-77	I-5865 SW	0.6 MILE NORTH OF SR 1103 (MARIER RD) TO 0.9 MILE NORTH OF SR 1316 (RENA RD). PAVEMENT REHABILITATION.	) 2	1700	NHPIM			1 1 1	1 1 1		C 1700		1 1 1			1 1 1	
YADKIN	I-77	I-5864 SW	0.8 MILE NORTH OF SR 1125 (ASBURY CHURCH) TO 0.8 MILE NORTH OF SR 1314 (OLD US 421). PAVEMENT REHABILITATION	1.8	2100	NHPIM						C 2100						
SURRY YADKIN	I-77	I-2808	SOUTH OF SR 1125 (MILE MARKER 71) IN YADKIN COUNTY TO US 21 BYPASS (MILE MARKER 83.5) IN SURRY COUNTY (EXIT 83). PAVEMENT REHABILITATION.	12	139806 6382	NHP TRN A		CG 3746 A 25 (ASHBURY CHUR COUNTY (EXIT 79) T	CH ROAD-MILEPO		I YADKIN COUNTY	(EXIT 79) - COMP	LETE					C 61000 B
						SECTION A	- GARVEE BOND	FUNDING \$35 MILLIC	ON; PAYBACK FY 2	2007 - FY 2018			_					
	PROJECTS																	_ <del></del>
YADKIN	US 421	R-5733 DIV	CONSTRUCT NEW INTERCHANGE ON US 42° BETWEEN EXISTING EXITS 257 AND 259.	1	12900	T T							R 100 U 100		C 12700			
VADVIN	CD 1/0E /OLD UC 404\		CD 114/ (CHA CVTOMA) DOAD) TO CD 4744	0.2	21400	т	- I		T   T		1 1 1	R 5200	) <del>                                    </del>	<del> </del>	1 1	1 1 1		, <del></del>
YADKIN	SR 1605 (OLD US 421)	R-5730 DIV	SR 1146 (SHACKTOWN ROAD) TO SR 1711 (SPEER BRIDGE ROAD). CONSTRUCT NEW ROADWAY TO REALIGN SR 1605 WITH SR 1711 AND CONSTRUCT A ROUNDABOUT AT THE INTERSECTION WITH SR 1146.	0.2	31400	T T						R 5200 U 600		C 12800	C 12800			
													_					_

						YEARS				STATE	TRANSPORTA	ATION PROGRAM			L	EVELOPMENTAL F	PROGRAM			UNFUNDED
COUNTY	ROUTE/CITY	ID Number	R LOCATION / DESCRIPTION	LENGTH	COST (THOU)	(THOU) FUNDS	FY 2015	F`	Y 2016	FY 2017	FY 201	8 FY 2019	FY 2020	FY 202	1 FY 202	2 FY 2023	FY 2024	FY	2025	FUTURE YEARS
	AN PROJECTS				, ,	,		-												
YADKIN	US 601 (STATE STREET)	U-5809	US 421 TO SR 1146 (LEE AVENUE). CONSTRUCT MEDIAN AND ROUNDABOUTS.	0.6	10300	T T T						R 1500 U 200		C 8600						
		DIV																		
FEDE	RAL BRIDGE PROJECTS																			
YADKIN	US 21 BUSINESS	B-5833	REPLACE BRIDGE NO. 29 OVER I-77.		6400	NHPB NHPB		$\vdash$						R 300	C 3050	C 3050				
		REG				WIII D			<u> </u>	<u> </u>	1 1	1	1 1		0 3030	C 3030	I I			
YADKIN	US 21 BUSINESS	B-4979	REPLACE BRIDGE NO. 59 OVER JONESVILLE	E	1395	HFB		口				R 120								
		HF	CREEK.			HFB		1 LLL					C 1275							
YADKIN	US 421 NBL	B-5389	REPLACE BRIDGE NO. 105 OVER YADKIN		7480	HFB						R 580								
		HF	RIVER OVERFLOW.			HFB							C 6900							
YADKIN	NC 67	B-5825	REPLACE BRIDGE NO. 35 OVER YADKIN		17330	Т		1 —					R 830			<del></del>				$\overline{}$
TABILITY .	110 07		RIVER.		17000	T		╛					555	C 5500	C 5500	C 5500				
VARIAN	00.4450	REG			751	CTDOFF		. —				D  405				<del></del>				
YADKIN	SR 1152 (NEELIE ROAD)	B-4683	REPLACE BRIDGE NO. 20 OVER SOUTH DEEP CREEK.		751	66 STPOFF STPOFF		┧┝┼			++-	R 135	C 550			++++		++	+	
	(,	DIV																		
YADKIN	SR 1710	B-4686	REPLACE BRIDGE NO. 10 OVER SOUTH DEEP CREEK.		1500	140 STPOFF					R 11							$\Box$		
	(WATKINS ROAD)	DIV	DEEP CREEK.			STPOFF						C 1250								
ALLEGHANY	VARIOUS	BD-5111	DIVISION 11 PURCHASE ORDER CONTRACT		18656	16656 STPOFF	R 200	1 [												
ASHE AVERY CALDWELL			BRIDGE REPLACEMENT PROJECTS AT SELECTED LOCATIONS.			STPOFF	C 1800													
SURRY WATAUGA WILKES																				
YADKIN		DIV																		
						DADTUMO	ED CONCEDUCTO	ON DOID	OF DUDOUAGE	- 000-0	NITDA OT (DDOG	,								
MITIG	ATION PROJECTS					PART UNDE	ER CONSTRUCTION	JN - BRID	GE PURCHASI	E ORDER CO	NTRACT (BPOC	)								
ALLEGHANY	VARIOUS	EE-4911	ECOSYSTEM ENHANCEMENT PROGRAM FOI DIVISION 11 PROJECT MITIGATION.	R	17405	17405														
ASHE AVERY			DIVISION IT PROJECT WITHGATION.																	
CALDWELL																				
SURRY WATAUGA																				
WILKES																				
YADKIN																				
						IN PROGRE	ESS													
	RD ELIMINATION PROJECTS																			
ALLEGHANY ASHE AVERY CALDWELL	VARIOUS	W-5211	DIVISION 11 RUMBLE STRIPS, GUARDRAIL, SAFETY AND LIGHTING IMPROVEMENTS AT SELECTED LOCATIONS.		450	450														
SURRY WATAUGA WILKES YADKIN																				
						DIVISION P	URCHASE ORDE	R CONTRA	ACT (DPOC) - I	N PROGRES	S									

**HIGHWAY PROGRAM** 

DIVISION 11

					TOTAL PRIOR					TIFE OF WOR	(K/ESTIWATED	JOST IN THOUSAN	D3/PROJECT E	DREAKS			
		ID			PROJ YEARS COST COST			STATE TH	RANSPORTATIO	V PROGRAM			DEVEL	LOPMENTAL PR	OGRAM		UNFUNDED
COUNTY	ROUTE/CITY	NUMBER	LOCATION / DESCRIPTION	LENGTH	COST COST (THOU) (THOU) FUNDS	FY 2015	FY 2016	FY 2017	FY 2018	FY 2019	FY 2020	FY 2021	FY 2022	FY 2023	FY 2024	FY 2025	FUTURE YEARS
ROA	DSIDE ENVIRONMENTAL P	ROJECTS (SCENIC)															
SURRY	YADKIN VALLEY		DKIN VALLEY SCENIC BYWAY		68 68												
YADKIN	SCENIC BYWAY	WA	AYFINDING PROGRAM.														
					IN PROGR	ESS - 2012 NATION	AL SCENIC BYWAY	S GRANT									



#### (1) FUNDING CATEGORY

**DIV** - Division

**HF** - State Dollars (Non-STI)

**REG** - Regional

SW - Statewide

#### (2) FUNDING SOURCES KEY

C - City L - Local CMAQ - Congestion Mitigation

**DP** - Discretionary or Demonstration FBUS - Capital Program - Bus Earmark (5309)

FED - Federal Rail Funds

FEPD - Elderly and Persons with Disablity (5310)

FF - Federal Ferry

FLAP - Federal Lands Access Program

FMOD - Fixed Guideway Modifications

FMPL - Metropolitan Planning (5303)

FNF - New Freedom Program

FNS - New Starts - Capital (5309)

FNU - Non Urbanized Area Formula Program (5311)

FSPR - State Planning and Research

FUZ - Urbanized Area Formula Program (5307)

HP - Federal-Aid High Priority

JARC - Job Assistance and Reverse Commute (3037)

O - Other

RR - Rail-Highway Safety

RTAP - Rural Transit Assistance Program

S - State

S (M) - State Match

**SMAP** - Operating Assistance and State Maintenance

SRTS - Safe Routes to School

STAT - State

STHSR - Stimulus High Speed Rail

STPDA - Surface Transportation Program - Direct Attributable

**STPE -** Surface Transportation Program, Enhancements

**STPEB -** Surface Transportation Program, Enhancements (Bike)

T - State Highway Trust Funds

T2001 - State Rail Funds

TAP - Transportation Alternatives Program

TIGER DISC - TIGER Discretionary Grants

#### (3) WORK TYPE (ACTIVITY)

A - Acquisition

AD - Administrative

C - Construction

CP - Capital

I - Impementation

O - Operations

Oc - OPS Funded Capital

PE - Preliminary Engineering

PL - Planning / Design

R - Right-of-Way

					TOTAL								STIMATED	UST IN THOUSAL	ND3 / FROJECT	DREAKS			
		ID			PROJ COST	YEARS COST			STATE	TRANSPORTA	TION PROGR	RAM			DEVI	ELOPMENTAL PR	OGRAM		UNFUNDED
COUNTY	ROUTE/CITY	NUMBER	R LOCATION / DESCRIPTION	LENGTH		(THOU) FUNDS FY 20	015	FY 2016	FY 2017	FY 201	8 FY 2	2019	FY 2020	FY 2021	FY 2022	FY 2023	FY 2024	FY 2025	FUTURE YEARS
PUBLIC	TRANSPORTATION PROJECT	TS																	
ALLEGHANY	ALLEGHANY COUNTY	TA-6169 HF	CAPITAL		220	56 FNU CP 16	64											1 1 1	
ALLEGHANY	ALLEGHANY COUNTY	TA-6527 HF	CAPITAL		9	FEPD CP L CP S CP	7 1 1												
ALLEGHANY	ALLEGHANY COUNTY	TK-6105 HF	ADMINISTRATION		2163	615 FNU O 36 FNU	808	0 155	O 155	0 155	0	155 O	155	0 155	0 155	0 155			
ALLEGHANY	ALLEGHANY COUNTY	TQ-6174 HF	OPERATING ASSISTANCE		84	FEPD 0	84												
AVIATIO	ON PROJECTS																		
ASHE	ASHE COUNTY AIRPORT (GEV)	AV-5750 DIV	ACQUIRE LAND AND EXISTING HANGARS NORTH OF RUNWAY 10 THRESHOLD AND ADJACENT TO AIRPORT PROPERTY.		350	T 0						R	315 35						
PUBLIC ASHE	TRANSPORTATION PROJECT ASHE COUNTY TRANSPORTATION	TQ-6803	OPERATING		90	FEPD 0	45 45												
ASHE	ASHE COUNTY TRANSPORTATION	HF TA-6171	CAPITAL		587	330 FNU CP 25	257												
	TRANSI ORTATION	HF																	
ASHE	ASHE COUNTY TRANSPORTATION	TK-6108 HF	ADMINISTRATION		2739	781 FNU O 34	90	O 196	0 196	0 196	0	196 0	196	O 196	0 196	0 196			
PUBLIC	TRANSPORTATION PROJECT	TS																	
AVERY	AVERY COUNTY TRANSPORTATION	TA-6161 HF	CAPITAL		87	28 FNU CP !	59												
AVERY	AVERY COUNTY TRANSPORTATION	TK-6109 HF	ADMINISTRATION		1130	678 FNU AD 49	52												
BICYCL	E AND PEDESTRIAN PROJEC	TS																	
ALEXANDER BURKE CALDWELL CATAWBA	VARIOUS	U-5546 DIV	GREATER HICKORY MPO TRANSPORTATION ALTERNATIVES (TA) PROGRAM.	N	3575	L R TAP C 60	000	R 20 R 5 C 200 C 50	R 20 R 5 C 200 C 50	R 20 R 5 C 200 C 50	R R R C C C C	20 R 5 R 200 C 50 C	20 5 200 50	R 20 R 5 C 200 C 50					
PUBLIC	TRANSPORTATION PROJECT	TS																	
CALDWELL CATAWBA LINCOLN MECKLENBURG WATAUGA	COACH AMERICA		INTERCITY BUS - BOONE TO CHARLOTTE		8823	2512 FNU 0 154	43	O 596	O 596	0 596	0	596 O	596	O 596	0 596	0 596			
ALEXANDER BURKE CALDWELL CATAWBA	WESTERN PIEDMONT REGIONAL TRANSPORTATION	TA-6501	REPLACEMENT VAN		908	402 FNU CP 4	46	CP 138		CP 92	P CP	46 CP	46	CP 46	CP 46	CP 46			

					TOTAL I							TYPE	OF WORK	/ ESTINIATED	COST IN	INOUSAN	DS / PROJECT	BKEAKS			
		ID			PROJ N COST					STATE TR	RANSPORTA	TION PROGR	RAM				DEV	ELOPMENTAL	PROGRAM		UNFUNDE
COUNTY	ROUTE/CITY	NUMBER	R LOCATION / DESCRIPTION	LENGTH	(THOU) (	THOU) FUNDS	FY 2015	FY 201	16	FY 2017	FY 2018	FY 2	2019	FY 2020	F	Y 2021	FY 2022	FY 2023	FY 202	4 FY 202	FUTURE YEA
PUBLI	C TRANSPORTATION PROJECT	<u>ΓS</u>			. , ,																
ALEXANDER BURKE CALDWELL	WESTERN PIEDMONT REGIONAL TRANSPORTATIOI	TA-6556	CAPITAL		339	L	CP 271 CP 34 CP 34														
CATAWBA		HF																			
ALEXANDER BURKE CALDWELL CATAWBA	WESTERN PIEDMONT REGIONAL TRANSPORTATION	TG-6159 HF	ROUTINE CAPITAL - BUS STOP SHELTERS, BENCHES, SHOP EQUIPMENT, SPARE PARTS, ENGINES, FAREBOX, SERVICE VEHICLES, ETC		392	192 FNU	CP 40	CP 2	0 CP	20	CP 20	СР	20	CP 20	CP	20	CP 20	CP  20			
ALEXANDER	WESTERN PIEDMONT		ROUTINE CAPITAL - BUS STOP SHELTERS,		738	238 FUZ	CP 100	CP 5	iol   CP	50	CP 50	СР	50	CP 50	СР	50	CP 50	CP 50	<del> </del>		
BURKE CALDWELL CATAWBA	REGIONAL TRANSPORTATION		BENCHES, SHOP EQUIPMENT, SPARE PARTS, ENGINES, FAREBOX, SERVICE VEHICLES, ETC		730	230   102	01 100	51 5	0 101		10.1 00	[ [6.]	50	<u> </u>	] [ <u>~.</u> ]	00	101 1 001	10.1 301			
		HF																			
ALEXANDER BURKE CALDWELL CATAWBA	WESTERN PIEDMONT REGIONAL TRANSPORTATION	TG-6142A	ROUTINE CAPITAL - SERVICE VEHICLE		121	43 FNU		CP 3	9						СР	39					
CATAWDA		HF																			
ALEXANDER BURKE CALDWELL	WESTERN PIEDMONT REGIONAL TRANSPORTATION	TG-4774A	PREVENTIVE MAINTENANCE		5925	925 FUZ	Oc 1000	Oc 50	0 Oc	500	Oc 500	Oc	500	Oc 500	Oc	500	Oc 500	Oc 500			
CATAWBA		HF																			
							ment #2 to 2012-201							_ 1		•					<u> </u>
ALEXANDER BURKE CALDWELL CATAWBA	WESTERN PIEDMONT REGIONAL TRANSPORTATION	TG-4774B	OPERATING ASSISTANCE - ADA PARATRANSIT SERVICE		1463	353 <b>FUZ</b>	Oc 222	Oc 11	1 Oc	111	Oc 111	Ос	111	Oc 111	Oc	111	Oc 111	Oc 111			
		HF																			
							ment #2 to 2012-201														
ALEXANDER BURKE CALDWELL CATAWBA	WESTERN PIEDMONT REGIONAL TRANSPORTATION	TK-5181	ADMINISTRATION		4976	1426 FNU FNU	0 710	O 35	5 0	355	O 355	0	355	O 355		355	O 355	O 355			
		HF																			
ALEXANDER BURKE CALDWELL CATAWBA	WESTERN PIEDMONT REGIONAL TRANSPORTATION	TM-6108	OPERATING ASSISTANCE - NON-URBAN		2638	798 JARC	O 368	0 18	4 O	184	0 184	0	184	O 184	0	184	0 184	O 184			
CATAWDA		HF																			
ALEXANDER BURKE CALDWELL CATAWBA	TRANSPORTATION ADMIN.	TA-6507	REPLACEMENT - LIGHT TRANSIT VEHICLE		2934	634 FNU	CP 460	CP 23	0 CP	230	CP 230	СР	230	CP 230	СР	230	CP 230	CP 230			
		HF																			
ALEXANDER BURKE CALDWELL CATAWBA	WESTERN PIEDMONT REGIONAL TRANSPORTATIOI	TA-4927	REPLACEMENT BUS		1434	157 FUZ	CP 557	CP 18	0		CP 180			CP 180			CP 180				
		HF																			
						see March 2	2012-2018 BOT app	ro <u>val</u>													

					TOTAL	PRIOR					TYPE OF V	NORK / ESTIN	MATED CO	OST IN THOUS	ANDS / PROJE	ECT BREAKS	5			
		ID			PROJ	YEARS			STATI	TRANSPORTAT	ON PROGRAM	,			D	EVELOPME	NTAL PRO	OGRAM		UNFUNDED
COUNTY	ROUTE/CITY	ID Number	LOCATION / DESCRIPTION	LENGTH	COST (THOU)	(THOU) FUNDS	FY 2015	FY 201	6 FY 2017	FY 2018	FY 2019	FY 2	020	FY 2021	FY 202	2 F\	/ 2023	FY 2024	FY 2025	FUTURE YEARS
PUBLIC ALEXANDER BURKE CALDWELL CATAWBA	CTRANSPORTATION PROJECT WESTERN PIEDMONT REGIONAL TRANSPORTATION	<del></del> '	EXPANSION BUS		1086	FUZ	CP 362			CP 362				CP 362			I			
		HF																		
ALEXANDER BURKE CALDWELL CATAWBA	WESTERN PIEDMONT REGIONAL TRANSPORTATIOI		REPLACEMENT VAN		812	164 FUZ	CP 108		CP 108			CP C	108	CP 108	CP 108	СР	108			
		HF																		
ALEXANDER BURKE CALDWELL CATAWBA	WESTERN PIEDMONT REGIONAL TRANSPORTATION	TA-4928B HF	EXPANSION - LIGHT TRANSIT VEHICLE - CMAQ APP#HU5		122	CMAQ	CP 122	J L	1 1 1							1 1 1				
ALEXANDER BURKE CALDWELL CATAWBA	WESTERN PIEDMONT REGIONAL TRANSPORTATION		OPERATING ASSISTANCE - SMALL-URBAN		390	90 FNF	O 60	O 3	0 30	O 30	O 30	0	30	0 30	0 30		30			
		HF																		
ALEXANDER BURKE CALDWELL CATAWBA	WESTERN PIEDMONT REGIONAL TRANSPORTATION	TO-4733	OPERATING ASSISTANCE		26830	6254 FUZ SMAP	O 4964 O 408	O 2796 O 206	O 2796 O 204	O 2796 O 204	O 1046 O 204		046 204	O 1046 O 204	O 1000 O 204		1046 204			
		HF																		
							dment #2 of 2012-2			1 01 40/1					1 01 404		40/			
ALEXANDER BURKE CALDWELL CATAWBA	WESTERN PIEDMONT REGIONAL TRANSPORTATIOI	TO-6109 HF	OPERATING ASSISTANCE		2586	626 FNU	0 392	0 19	6 O 196	0 196	0 196	0 2	196	O 196	0 196	0 0	196	<u> </u>		l <u>L l </u>
ALEXANDER BURKE CALDWELL CATAWBA	WESTERN PIEDMONT COUNCILOF GOVERNMENTS		PLANNING ASSISTANCE - 5303		553	157 FMPL	CP 84	CP 4:	P CP 42	CP 42	CP 42	СР	42	CP 34	CP 34	СР	34			
		HF																		
ALEXANDER BURKE CALDWELL CATAWBA	WESTERN PIEDMONT REGIONAL TRANSPORTATION	TP-4733A	PLANNING ASSISTANCE		2281	811 FUZ	CP 420	CP 210	CP 210	CP 210	CP 210	CP 2	210							
		HF																		
ALEXANDER BURKE CALDWELL CATAWBA	WESTERN PIEDMONT REGIONAL TRANSPORTATION	TP-4733B	PLANNING ASSISTANCE		681	331 <u>FUZ</u>	CP 100	CP 5	CP 50	CP 50	CP 50	СР	50							
		HF																		
ALEXANDER BURKE CALDWELL CATAWBA	WESTERN PIEDMONT REGIONAL TRANSPORTATIOI		PREVENTIVE MAINTENANCE - PARATRANSI	Т	137	33 FEPD	Oc 22	Oc 1	Oc 11	Oc 11	Oc 11	Ос	11	Oc 9	Oc 9	Oc	9			
		HF																		

					TOTAL						TYPE OF WO	ORK / ESTIMATED COS	STIN THOUSAN	NDS / PROJECT	RKFAK2			
		ID			PROJ COST	YEARS COST			STATE T	RANSPORTATIO	N PROGRAM			DEVE	ELOPMENTAL PI	ROGRAM		UNFUNDED
COUNTY	ROUTE/CITY	NUMBER	LOCATION / DESCRIPTION	LENGTH	(THOU)	(THOU) FUNDS	FY 2015	FY 2016	FY 2017	FY 2018	FY 2019	FY 2020	FY 2021	FY 2022	FY 2023	FY 2024	FY 2025	FUTURE YEARS
	TRANSPORTATION PROJECT																	
ALEXANDER BURKE CALDWELL CATAWBA	WESTERN PIEDMONT REGIONAL TRANSPORTATIOI	TQ-6507 HF	OPERATING ASSISTANCE - ELDERLY AND DISABLED PERSONS		792	207 FEPD	O 138	0 69	0 69	O 69	0 69	0 69	O 34	0 34	0 34			
ALEXANDER BURKE CALDWELL CATAWBA	WESTERN PIEDMONT REGIONAL TRANSPORTATIOI		SAFETY & SECURITY		279	107 <mark>FUZ  </mark> (	CP 54	CP 24	CP 24	CP  23	CP 23	CP  24						
AVIATIO	ON PROJECTS						_											
SURRY	ELKIN MUNICIPAL AIRPORT (ZEF)	AV-5757 DIV	RUNWAY SAFETY AREA EXTENSION FOR RUNWAY 7		2800	T 0									C 2520 C 280			
SURRY	ELKIN MUNICIPAL AIRPORT (ZEF)	AV-5759 DIV	RUNWAY 25. CONSTRUCT 500 FEET EXTENSION AND TAXIWAY TURNAROUND		2360	T 0									C 2124 C 236			
SURRY	MOUNT AIRY/SURRY COUNTY AIRPORT (MWK)	AV-5751 DIV	EXTEND RUNWAY AND PARALLEL TAXIWAY.		2400	T 0							C 2160 C 240					
SURRY	MOUNT AIRY/SURRY COUNTY AIRPORT (MWK)		RUNWAY AND TAXIWAY EXTENSION - PAVING AND LIGHTING		1400	T 0									C 1260 C 140			
BICYCI	E AND PEDESTRIAN PROJECT																	
SURRY	MOUNT AIRY	EB-5014	MOUNT AIRY GREENWAY LOOP.	2.2	2200	S(M) STPEB	R 56 R 14 C 1464 C 366											
		TRN																
SURRY	MOUNT AIRY	EB-5725 DIV	HAMBURG STREET FROM SOUTH MAIN STREET TO MOUNT AIRY MIDDLE SCHOOL. CONSTRUCT SIDEWALK. HAMBURG STREET TO MOUNT AIRY MIDDLE SCHOOL. CONSTRUCT GREENWAY.	0.5	193	TAP L TAP L							PE 46 PE 12	C 108 C 27				
DAVIE STOKES SURRY YADKIN	C TRANSPORTATION PROJECT  YADKIN VALLEY ECONOMIC  DEVELOPMENT DISTRICT	TA-6139	CAPITAL		1973	899 FNU (	CP 1074						<u> </u>					
DAVIE STOKES SURRY	YADKIN VALLEY ECONOMIC DEVELOPMENT DISTRICT	HF TK-6174	ADMINISTRATION		6002	1742 FNU FNU	O 852	O 426	0 426	O 426	0 426	0 426	O 426	0 426	O 426			
YADKIN		HF																
DAVIE STOKES SURRY YADKIN	YADKIN VALLEY ECONOMIC DEVELOPMENT DISTRICT		OPERATING		12	FNF	0 12											
		HF																
DAVIE STOKES SURRY YADKIN	YADKIN VALLEY ECONOMIC DEVELOPMENT DISTRICT	TO-6113	OPERATING ASSISTANCE		356		O 267 O 89											
		HF																

					TOTAL	PRIOR					TYI	PE OF WO	RK / ESTIMA	TED COST	IN THOUSAN	DS / PROJECT I	BREAKS			
		ID			PROJ COST	YEARS			STATE	TRANSPORTA	ATION PRO	OGRAM				DEVE	LOPMENTAL PR	OGRAM		UNFUNDED
COUNTY	ROUTE/CITY	NUMBER	R LOCATION / DESCRIPTION	LENGTH			/ 2015	FY 2016	FY 2017	FY 201	18 F	Y 2019	FY 202	0	FY 2021	FY 2022	FY 2023	FY 2024	FY 2025	FUTURE YEARS
<u>PUBLIC</u> DAVIE	TRANSPORTATION PROJECT YADKIN VALLEY ECONOMIC		CAPITAL - MOBILITY MANAGEMENT		44	FNF CP	36				1 1 1			ΠГ	1 1				<del>                                     </del>	
STOKES	DEVELOPMENT DISTRICT					L CP S CP	4 4				$\Box$			ĦF						
SURRY YADKIN						[3   OI	71				1 1 1					<u> </u>		1 1 1		
		HF																		
DAVIE STOKES	YADKIN VALLEY ECONOMIC DEVELOPMENT DISTRICT	TQ-6798	OPERATING		100	FEPD 0 L 0	50 50							₽F						
SURRY	DEVELOR MENT DISTRICT											•	•		•					
YADKIN		HF																		
BICYCL	E AND PEDESTRIAN PROJEC	CTS																		
WATAUGA	BLOWING ROCK	EB-5527 TRN	MIDDLE FORK GREENWAY, PHASE I. TWEETSIE RAILROAD TO STERLING CREEK PARK. CONSTRUCT 10 FEET WIDE MULTI- USE PATH ALONG MIDDLE FORK NEW RIVE		375	375														
MATALICA	DOONE OPERMINAY	ED E/12	SOUTH SIDE OF US 421 TO NORTH SIDE OF	0.1	/00	UNDER CONSTRU							<del> </del>					<del> </del>	<del> </del>	
WATAUGA	BOONE GREENWAY	EB-5612 TRN	SOUTH SIDE OF US 421 TO NORTH SIDE OF US 421 AT THE NEW RIVER. CONSTRUCT UNDERPASS ALONG THE WESTERN BANK OF RIVER.	0.1	600	SIPEB   C	600		1 1 1	1 1	1 1 1	1	1 1		1 1		1 1 1	1 1 1	1 1 1	
DUDUC	TRANSPORTATION PROJEC	Te				PLANNING, DESIG	GN, RIGHT OF	WAY, AND CONS	RUCTION BY T	OWN OF BOON	IE									
WATAUGA	APPALCART		CAPITAL		5015	1585 FNU CP	3430													
		HF								1 -1					.1					
WATAUGA	APPALCART		ADMINISTRATION		6558	1878 FNU O FNU	936	O 468	O 468	O 46	8 0	468	O 468	ШE	O 468	O 468	O 468			
WATAUGA	APPALCART	HF	OPERATING		/72	JARC 0	336			1 1	<del></del>		1 1		1 1		1 1 1		1 1 1	
WATAUGA	APPALCART	HF	OPERATING		672	L 0	336													
WATAUGA	APPALCART	TM-6133 HF	OPERATING ASSISTANCE		450	JARC 0	225 225													
WATAUGA	APPALCART	TO-6101 HF	OPERATING ASSISTANCE		33212	9352 FNU O	4772	O 2386	O 2386	0 238	6 0	2386	O 2386		0 2386	O 2386	0 2386			
WATAUGA	APPALCART	TO-6104 HF	OPERATING ASSISTANCE		9212	2632 SMAP O	1316	O 658	O 658	O 65	0 8	658	O 658		O 658	O 658	O 658			
FORSYTH GUILFORD WATAUGA WILKES YADKIN	COACH AMERICA	TI-6103 HF	INTERCITY BUS - GREENSBORO TO BOONE		12802	3566 FNU O	2196	O 880	O 880	O 88	0 0	880	O 880		O 880	O 880	O 880			
CALDWELL CATAWBA LINCOLN MECKLENBURG WATAUGA	COACH AMERICA	TI-6101 HF	INTERCITY BUS - BOONE TO CHARLOTTE		8823	2512 FNU 0	1543	O 596	0 596	0 59	6 O	596	O 596		0 596	O 596	O 596			
DIBLIC	TRANSPORTATION PROJECT																			
WILKES	WILKES TRANSPORTATION AUTHORITY		CAPITAL		648	207 FNU CP	441													
WILKES	WILKES TRANSPORTATION AUTHORITY	TK-6172	ADMINISTRATION		3192	912 FNU O FNU	456	0 228	0 228	0 22	8 O	228	0 228		0 228	0 228	0 228			
		HF																		

		ID			TOTAL PRIOR			TYPE OF WORK / ESTIMATED COST IN THOUSANDS / PROJECT BREAKS										
					PROJ COST	YEARS		STATE TRANSPORTATION PROGRAM					DEVELOPMENTAL PROGRAM					UNFUNDED
COUNTY	ROUTE/CITY	NUMBER	R LOCATION / DESCRIPTION	LENGTH		(THOU) FUNDS	FY 2015	FY 2016	FY 2017	FY 2018	FY 2019	FY 2020	FY 2021	FY 2022	FY 2023	FY 2024	FY 2025	FUTURE YEARS
	BLIC TRANSPORTATION PROJEC		INTERCITY DUE CREENERODO TO DOONE		12002	25// [FNII]	O 2196	O 880	O 880	O 880	0 880	O 880	O 880	O 880	O 880			
FORSYTH GUILFORD	COACH AMERICA	11-6103	INTERCITY BUS - GREENSBORO TO BOONE		12802	3566 FNU	0 2190	0 880	0 880	0 880	U 880	0 880	0 880	0 880	O 880			
WATAUGA																		
WILKES YADKIN																		
		HF																
BICY	YCLE AND PEDESTRIAN PROJEC	CTS																_
YADKIN	YADKINVILLE	EB-5529 TRN	NORTH LEE AVENUE, MAIN STREET TO US 601 IN YADKINVILLE. CONSTRUCT SIDEWALK ON NORTH SIDE OF ROAD.		495	STPEB	C 495											
PUB	BLIC TRANSPORTATION PROJEC	TS																_
FORSYTH	COACH AMERICA	TI-6103	INTERCITY BUS - GREENSBORO TO BOONE		12802	3566 FNU	0 2196	0 880	O 880	0 880	0 880	O 880	0 880	0 880	0 880			
GUILFORD WATAUGA																		
WILKES																		
YADKIN		HF																
							001 4074						· —					- <del></del>
DAVIE STOKES	YADKIN VALLEY ECONOMIC DEVELOPMENT DISTRICT	TA-6139	CAPITAL		1973	899 FNU	CP 1074											
SURRY	DEVELOT MENT DISTRICT																	
YADKIN		HF																
													· ——					<b>-</b>
DAVIE STOKES	YADKIN VALLEY ECONOMIC DEVELOPMENT DISTRICT	TK-6174	ADMINISTRATION		6002	1742 FNU FNU	O 852	0 426	O 426	0 426	O 426	O 426	O 426	0 426	0 426		+++	<del>                                     </del>
SURRY	DEVELOR MENT DISTRICT												<u> </u>					
YADKIN		ue																
		HF					-1											
DAVIE STOKES	YADKIN VALLEY ECONOMIC DEVELOPMENT DISTRICT	TN-6122	OPERATING		12	FNF	0 12	] [										
SURRY	DEVELOR WEIGH DISTRICT																	
YADKIN		ue																
		HF																<b>-</b>
DAVIE STOKES	YADKIN VALLEY ECONOMIC DEVELOPMENT DISTRICT	TO-6113	OPERATING ASSISTANCE		356	FNU L	O 267 O 89	┨┠┼┼┼┼			+		+				+++	<del>                                     </del>
SURRY	DEVELOT MENT DISTRICT												· · · · · · · · · · · · · · · · · · ·					
YADKIN		ш																
		HF				I	ol - '			<u> </u>			, <del>, , , , , , , , , , , , , , , , , , </del>				1 1	- <del></del>
DAVIE STOKES	YADKIN VALLEY ECONOMIC DEVELOPMENT DISTRICT	TQ-6798	OPERATING		100	FEPD L	O 50 O 50	┨┠┼┼┼┼		+++			┨┼	+++	+++	++-	+++	<del>                                      </del>
SURRY	DEVELOPMENT DISTRICT					<u> -</u>		· <u></u>					<u> </u>					
YADKIN																		
		HF																
DAVIE	YADKIN VALLEY ECONOMIC	TQ-8004	CAPITAL - MOBILITY MANAGEMENT		44	FNF	CP 36 CP 4	$H = \overline{A}$					$+\Box$				$\Pi$	$+\Box$
STOKES SURRY	DEVELOPMENT DISTRICT						CP 4	1 🗔										
YADKIN																		
		HF																_