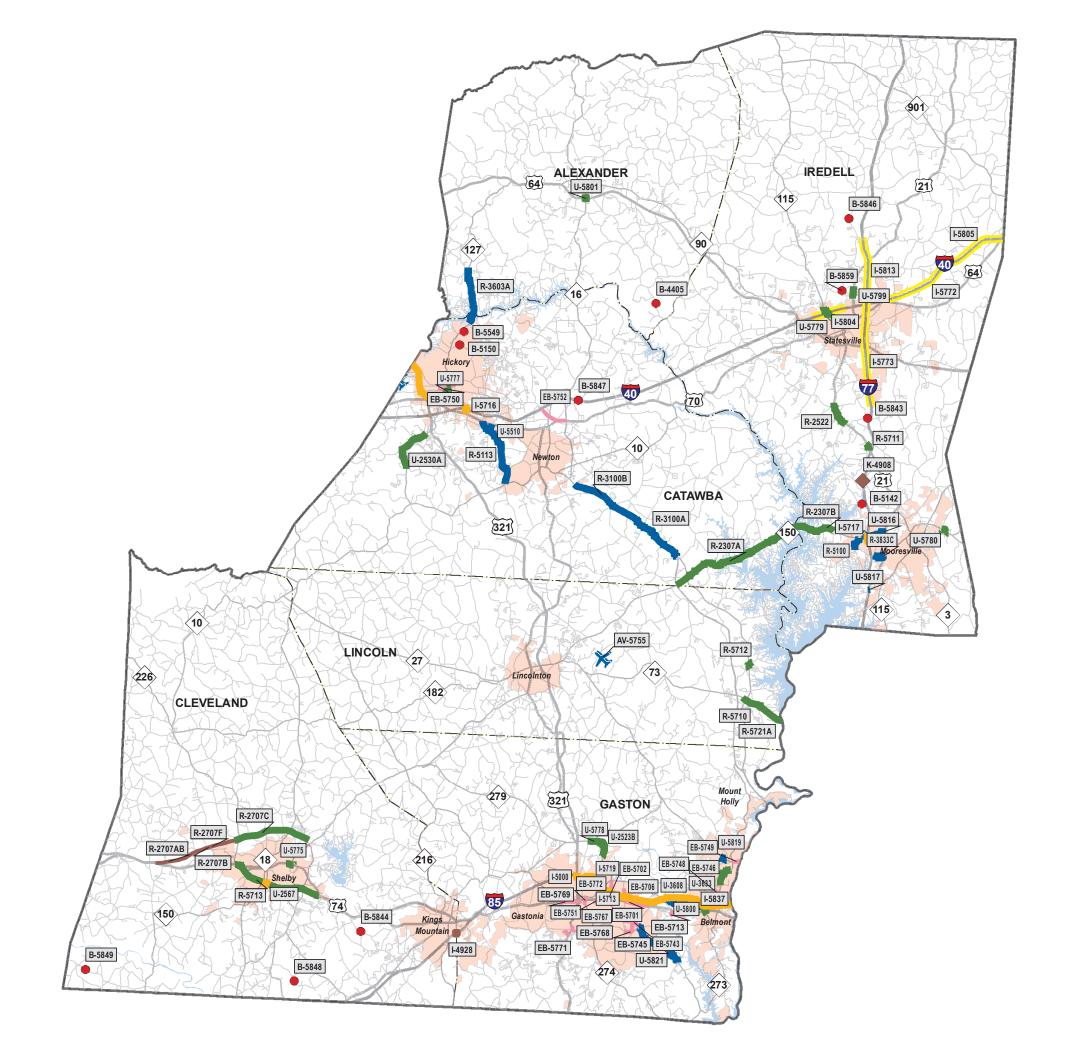


# Division 12

Alexander Catawba Cleveland Gaston Iredell Lincoln



# DRAFT STIP FY 2015-2025 STI Projects

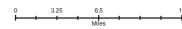
# **DIVISION 12**



\* Note: Reflects 108 of the Major Transition Projects

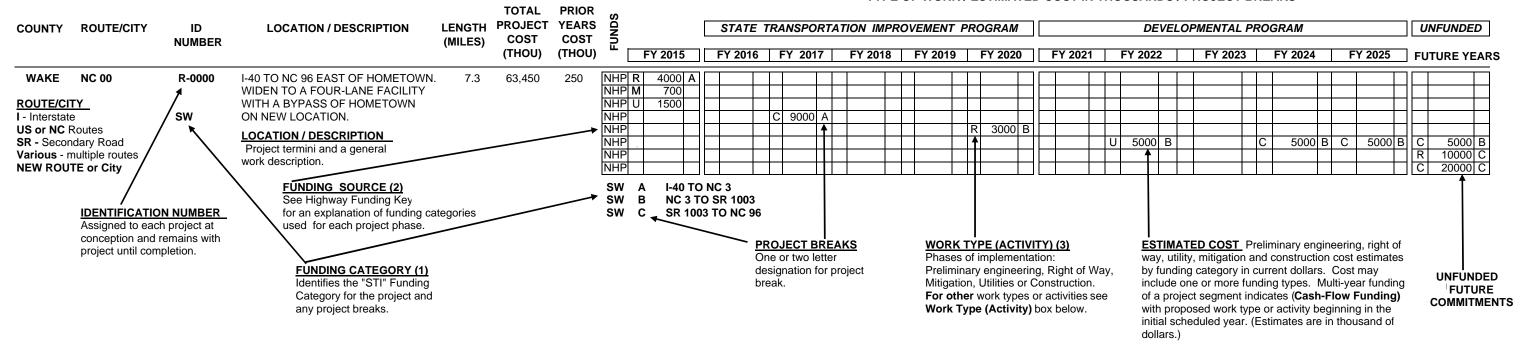
Note: FY 2015 projects represent major projects not let as of November 2014





**DIVISION 00 HIGHWAY PROGRAM** 

#### TYPE OF WORK / ESTIMATED COST IN THOUSANDS / PROJECT BREAKS



# (1) FUNDING CATEGORY

**DIV** - Division

EX - Exempt

HF - State Dollars (Non-STI)

**REG** - Regional

SW - Statewide

TRN -Transition Project FED - Federal Rail Funds FLPI - Federal Lands Program (Indian Reservation Roads)

HFB - Highway Fund Bridge Replacement Program

**DP** - Discretionary or Demonstration

**HP** - Federal-Aid High Priority

**CMAQ** - Congestion Mitigation

ER - Emergency Relief Funds

HRRR - High Risk Rural Roads

HSIP - Highway Safety Improvement Program

L - Local

NHP - National Highway Performance Program

(2) FUNDING KEY FOR HIGHWAY FUNDING SOURCES

APD - Appalachian Development **NHPB** - National Highway Performance Program (Bridge) BOND (R) - Revenue Bond

NHPIM - National Highway Performance Program (Interstate Maintenance)

O - Others

RR - Rail-Highway Safety

S (M) - State Match

SRTS - Safe Routes to School

STP - Surface Transportation Program

**STPDA** - Surface Transportation Program - Direct Attributable STPEB - Surface Transportation Program, Enhancements (Bike)

**STPON -** Surface Transportation Program Bridge (On System Bridge)

**STPOFF** -Surface Transportation Program (Off System Bridge)

**T** - State Highway Trust Funds

**TAP** - Transportation Alternatives Program

## (3) WORK TYPE (ACTIVITY)

A - Acquisition

C - Construction

CG - Construction (GARVEE)

F - Feasibility Study

**G** - Grading and Structures

I - Implementation

L - Landscaping

**M** - Mitigation

O - Operations **P** - Paving

PE - Preliminary Engineering

R - Right of Way

RG - Right of Way (GARVEE)

S - Structure **U** - Utilities

					TOTAL					TYPE OF WO	ORK / ESTIMATED	COST IN THOUS	ANDS / PROJECT	BREAKS			
		ID			PROJ COST			STATE 1	RANSPORTATIO	ON PROGRAM			DEVE	ELOPMENTAL PR	OGRAM		UNFUNDED
COUNTY	ROUTE/CITY	NUMBE	R LOCATION / DESCRIPTION	LENGTH		THOU) FUNDS FY 2015	FY 2016	FY 2017	FY 2018	FY 2019	FY 2020	FY 2021	FY 2022	FY 2023	FY 2024	FY 2025	FUTURE YEARS
RURA ALEXANDER CATAWBA	L PROJECTS NC 127	R-3603	SR 1400 (CLONINGER MILL ROAD) - SR 1351 (1ST STREET NW) IN CATAWBA COUNTY TO US 64-NC 90 IN ALEXANDER COUNTY. UPGRADE TWO LANES AND PROVIDE SOME MULTI-LANE CURB AND GUTTER.		57800	T T T T T T T T T T T T T T T T T T T			Y ROAD).			R 1000 A		C 30400 A			R 1000 B C 25400 B
						B SR 1156 (RICHEY F	ROAD) TO US 64/N	IC 90.									
<u>URBA</u> ALEXANDER	N PROJECTS NC 16	U-5801 REG	INTERSECTION OF NC 16 AND US 64. INTERSECTION IMPROVEMENTS.		190	T   PLANNING/DESIGN/LET BY DI	C 190										
ALEXANDER BURKE CALDWELL CATAWBA	VARIOUS	U-5615	STP-DA IN THE GREATER HICKORY METROPOLITAN PLANNING ORGANIZATION (MPO) AREA.		42525	STPDA   C   8100   L   C   2025	C 2700 C 675	C 2700 C 675	C 2700 C 675	C 2700 C 675	C 2700 C 675	C 2700 C 675	C 2700 C 675	C 2700 C 675	C 2700 C 675	C 1350 C 675	
		DIV															
FEDER ALEXANDER	RAL BRIDGE PROJECTS SR 1348 (OLD NC 90)	B-4980 HF	REPLACE BRIDGE NO. 291 OVER MIDDLE LITTLE RIVER.		1540	HFB HFB			R 140	C 1400							
ALEXANDER	SR 1605 (PAUL PAYNE STORE ROAD)	B-4405 DIV	REPLACE BRIDGE NO. 130 OVER ELK SHOALS CREEK.		1543	58 STPOFF STPOFF				R 135	C 1350						
ALEXANDER	SR 1609 (COUNTY HOME ROAD)	B-5391 HF	REPLACE BRIDGE NO. 139 OVER GLADE CREEK.		625	150 HFB HFB		R 50	C 425								
ALEXANDER	SR 1626 (DRUMBSTAND ROAD)	B-5110	REPLACE BRIDGE NO. 129 OVER BIG BRANCH CREEK.		727	727											
ALEXANDER CATAWBA CLEVELAND GASTON IREDELL LINCOLN	VARIOUS	BD-5112	DIVISION 12 PURCHASE ORDER CONTRACT BRIDGE REPLACEMENT PROJECTS AT SELECTED LOCATIONS.		18735	UNDER CONSTRUCTION  16735   STPOFF   R   200											
LINCOLIN		DIV															
						PART UNDER CONSTRUCTION	I - BRINGE PLIRCH	HASE ORDER COM	TRACT (RPOC)								
MITIG. ALEXANDER CATAWBA CLEVELAND GASTON IREDELL LINCOLN	ATION PROJECTS VARIOUS	EE-4912	ECOSYSTEM ENHANCEMENT PROGRAM FOI DIVISION 12 PROJECT MITIGATION.	R	14330		- BRIDGE PORCH	IASE URDER COM	TRACT (BPOC)								
						IN PROGRESS											

MARKADE PRINCETS   1977   1978   19						TOTAL	PRIOR						TYPE OF WO	DRK / ESTIMATED	COST IN THOUSE	INDS / PROJECT	BREAKS			
MARCH   MARC			ID								STATE	TRANSPORTAT	ION PROGRAM			DEVL	ELOPMENTAL PI	ROGRAM		UNFUNDED
MANUFACE	COUNTY	ROUTE/CITY		R LOCATION / DESCRIPTION	LENGTH	(THOU)	(THOU)	FUNDS	FY 2015	FY 2016	FY 2017	FY 2018	FY 2019	FY 2020	FY 2021	FY 2022	FY 2023	FY 2024	FY 2025	FUTURE YEARS
Column		-																		
MODERNICATE   PROJECTION   15 TO 1	CATAWBA CLEVELAND GASTON	VARIOUS	W-5212	SAFETY AND LIGHTING IMPROVEMENTS AT		4445	4445													
Package   Pack																				
MINISTAL   LOS							г	NIVISION DI		CONTRACT (DE	OC) - IN PPOGPES	:								
Example   1   1   1   1   1   1   1   1   1	INTER	STATE PROJECTS						DIVISION C	OKOTIASE OKDEN	CONTINUE (DI	OO) - IN T ROOKES	,								
March   Marc		I-40	FS-1512A		13															
CATAMBA   140   157							9	SCHEDULEI	D FOR FEASIBILI						_					
CATAMBA 140 1576 SENDE (LENGER BRIVE BOLLE NASS) SIN BITCH CARRY CONSTRUCT INTERCHANGE: SIN BITC	CATAWBA	1-40	I-5003	(MILE MARKER 146) IN IREDELL COUNTY.	27	38988	28178	NHP C	CG 2162	CG 2162	CG 2162	CG 2162	CG 2162							
FOR   1-978   STREET   1-978   STREET   STREET   1-978			TRN																	
FOR   1-978   STREET   1-978   STREET   STREET   1-978							(	^OMPLETE	- GARVEE BOND	FUNDING \$19.71	MILLION: CONSTR	ICTION - PAVRA	°K FV 2008 - FV 2010	)						
RURAL PROJECTS   CATAMPIA   NC 16   R.310    SP 1985 TO SP 1800 SOUTHEAST OF REWTON. WIDEN TO FOUR LAMES.   9.1   58876   58	CATAWBA	1-40		INTERCHANGE. CONSTRUCT INTERCHANGE		1160	1	NHP	- GARVEE BOND	ONDING \$17.7	WILLION, CONSTR	DCTION - TATBAC			C 1000					
CATAWBA   No.156   R. 3000   SR 189 TO SR 189 SO SR 189 TO SR 189 TO SR 189 SO SR 18			SW	IMPROVEMENTS.																
NEWTON, WIDEN TO FOUR LAMES.   STP   U 100   A 100   C 12509   A 1   D 100   C 12509   A 100   D 100	RURA	L PROJECTS													_					_
ALEXANDER NC 127 R-3603 SR 1400 (CLONINGER MILL ROAD) - SR 1351 10.8 (15 STREET MIN INCATAWAR COUNTY OUS 64-N-9 0N ALEXANDER COUNTY OUS 64-N-9 OUT ALEXANDER COUNTY OUS 64-N-9 OUT ALEXANDER COUNTY OUS 64-N-9 OUT ALEXANDER COUNTY OUT 64-N-9 OUT 64-N-	CATAWBA	NC 16	R-3100		9.1	58876		STP STP STP STP STP STP DIV A DIV B C	U 1600 A  R 4200 B U 70 B  SR 1895 (TOWER SR 1814 (CALDW SR 1801 (CLARE)	ELL ROAD) TO S IONT ROAD) TO	C 8500 E 314 (CALDWELL RC R 1801 (CLAREMOI	C 8500 I	3							
US 44N-09 IN ALEXANDER COUNTY. UPGRADE TWO LANES AND PROVIDES OME MULTI-LANE CURB AND GUTTER.  DIV A SR 1400 (CLONINGER MILL ROAD) TO SR 1156 (RICHEY ROAD).  B SR 1156 (RICHEY ROAD).  B SR 1156 (RICHEY ROAD).  STP	ALEXANDER	NC 127	R-3603	SR 1400 (CLONINGER MILL ROAD) - SR 1351	10.8	57800		T	DESIGN IN FROG						R 1000 A					
B SR 1156 (RICHEY ROAD) TO US 64INC 90.  CATAWBA IREDELL LINCOLN  R. 2307 RELOCATED NC 16 (TIP PROJECT R. 2206) TO MULTI-LANES.  13.6 204270 1920 STP   19	CATAWBA			US 64-NC 90 IN ALEXANDER COUNTY. UPGRADE TWO LANES AND PROVIDE SOME			[] [] [	T T	SR 1400 (CLONIN	GER MILL ROAF	) TO SR 1156 (RICH	FY ROAD)					C 30400 A			R 1000 B C 25400 B
F77. WIDEN TO MULTI-LANES.   STP							_					21 110712).								
PLANNING/DESIGN IN PROGRESS - COORDINATE WITH PROJECT I-5717  CATAWBA SR 1005 (STARTOWN R-5113 US 70 TO NC 10. WIDEN TO MULTI-LANES. 4.6 42900 STP	IREDELL	NC 150	R-2307	RELOCATED NC 16 (TIP PROJECT R-2206) TO 1-77. WIDEN TO MULTI-LANES.	O 13.6	204270	F	STP STP STP STP STP REG A			U 5600 F R-2206) TO SR 190	2 (HARVEL ROAD	)	C 22625 B	C 22625 B	C 22625 B			R 15300 A	R 15300 A M 650 A C 67000 A
CATAWBA SR 1005 (STARTOWN R-5113 US 70 TO NC 10. WIDEN TO MULTI-LANES. 4.6 42900 STP									·	,			JUNI Y							
STP	CATAWBA		R-5113	US 70 TO NC 10. WIDEN TO MULTI-LANES.	4.6	42900	Ç	STP STP	DESIGN IN PROG	RESS - COORDIN	ATE WITH PROJEC	T I-5717								
		•	DIV				3	STP											C 9150	C 27450

TOTAL PRIOR

DIVISION 12

		ID.			PROJ	YEARS		STATE 1	RANSPORTATION	V PROGRAM			DEVEL	OPMENTAL PR	OGRAM		UNFUNDED
COUNTY	ROUTE/CITY	ID Number	R LOCATION / DESCRIPTION	LENGTH	COST (THOU)	(THOU) FUNDS FY 2015	FY 2016	FY 2017	FY 2018	FY 2019	FY 2020	FY 2021	FY 2022	FY 2023	FY 2024	FY 2025	FUTURE YEARS
URBAI BURKE CALDWELL CATAWBA	N PROJECTS US 321	U-4700	US 70 IN HICKORY TO US 64/NC 18/NC 90 IN LENOIR. WIDEN TO SIX LANES.	17.2	440818	NHP	108 (MISSION ROAD N ROAD) TO US 64/N	NC 18/NC 90 IN LE			M 586 A	C 8350 A  C 584 CA	C 17525 A		C 17525 A		R 25400 B M 2372 B C 41800 B R 94400 C C 98400 C
CATAWBA	NC 127	U-5777	1ST AVENUE SE TO 2ND AVENUE SE. ADD		705	PLANNING/DESIGN IN PROG	RESS - INCLUDES B	3-4450	<del> </del>	R 135				1 1	<del> </del>		
CATAWBA	NC 127	REG	TURN LANES.		705	T				K 133		C 570					
CATAWBA	NC 127	U-2530	WIDEN NC 127 TO MULTI-LANES, SR 1132 TO SR 1008. UPGRADE AND EXTEND SR 1213 (CURRENTLY NC 127), PROPOSED US 321-NC 127 INTERCHANGE TO NORTH OF SR 1182.		22900	T T T REG A SR 1132 (HUFFM) B NORTH OF US 32	•	•	HURCH ROAD). DF SR 1182 - COMPI	LETE		R 6700 A U 800 A		C 15400 A			
CATAWBA	SR 1468 SWEETWATER ROAD EXTENSION	U-5510 DIV	US 70 TO SR 1148 (STARTOWN ROAD). CONSTRUCT A THREE-LANE FACILITY IN HICKORY.	0.5	5300	750 T T T	R 1200 U 150	C 3200									
						PLANNING/DESIGN BY DIVIS											
ALEXANDER BURKE CALDWELL CATAWBA	VARIOUS	U-5615 DIV	STP-DA IN THE GREATER HICKORY METROPOLITAN PLANNING ORGANIZATION (MPO) AREA.		42525	STPDA C 8100 L C 2025	C 2700 C 675	C 2700 C 675	C 2700 C 675	C 2700 C 675	C 2700 C 675	C 2700 C 675	C 2700 C 675	C 2700 C 675	C 2700 C 675	C 1350 C 675	
		DIV															
<u>FEDEF</u> CATAWBA	RAL BRIDGE PROJECTS SR 1131 (PITTSTOWN ROAD)	B-5862 HF	REPLACE BRIDGE NO. 43 OVER HOP CREEK.		495	HFB HFB							R 45	C 450			
CATAWBA	SR 1149 (CONOVER- STARTOWN ROAD)	B-5101	REPLACE BRIDGE NO. 83 OVER CLARK CREEK.		1384	1384										_	
						UNDER CONSTRUCTION											
CATAWBA	SR 1404 (29TH AVENUE NE)	B-5150 DIV	REPLACE BRIDGE NO. 34 OVER FALLING CREEK.		2242	792 NHPB C 1450		1 1 1		1 1						1 1 1	
CATAWBA	SR 1709	B-5847	REPLACE BRIDGE NO. 173 OVER I-40.		4600	RIGHT OF WAY IN PROGRES	s	<del>                                      </del>	<del>                                      </del>	<del>                                      </del>	<del>                                      </del>			B SUU	<del>                                     </del>	<del>                                     </del>	
CATAWBA	(ROCK BARN ROAD)	DIV	REFEACE DRIDGE INU. 173 UVEK 1-4U.		4000	NHPB NHPB								Ν 200	C 4400		
CATAWBA	SR 1712	B-5854	REPLACE BRIDGE NO. 7 OVER LYLE CREEK.		990	HFB HFB						R 90	C 900				
		HF															

						PRIOR						TYPE OF W	ORK / ESTI	MATED COS	ST IN THOUSA	NDS / PROJECT	BREAKS			
		ID			PROJ	YEARS COST			ST	ATE TRA	INSPORTATIO	N PROGRAM				DEVE	LOPMENTAL PR	ROGRAM		UNFUNDED
COUNTY	ROUTE/CITY	NUMBER	R LOCATION / DESCRIPTION	LENGTH		(THOU) FUNDS	FY 2015	FY 2016	FY 2	2017	FY 2018	FY 2019	FY 2	2020	FY 2021	FY 2022	FY 2023	FY 2024	FY 2025	FUTURE YEARS
	RAL BRIDGE PROJECTS	D 40/4	DEDI ACE DDIDOE NO DO OVED HACAN		4400	1120	_													_
CATAWBA	SR 1727 (BOGGS ROAD)	B-4061	REPLACE BRIDGE NO. 90 OVER HAGAN CREEK.		1128	1128														
	(BOOCO NONB)	DIV																		
						UNDER CO	NSTRUCTION													
CATAWBA	SR 1817	B-5852	REPLACE BRIDGE NO. 158 OVER NORTH		1210	HFB									R 110	0 4400				
	(JOE JOHNSON ROAD)		FORK MOUNTAIN CREEK.			HFB										C 1100				] []
	ROAD)	HF																		
CATAWBA	SR 2019	B-4458	REPLACE BRIDGE NO. 95 OVER SOUTH FORK CATAWBA RIVER.		2145	2145														
	(ROCKY FORD ROAD)	DIV	TORK CATAWDA RIVER.																	
		511				UNDER CO	INSTRUCTION													
ALEXANDER	VARIOUS	BD-5112	DIVISION 12 PURCHASE ORDER CONTRACT		18735	16735 STPOFF	R 200													
CATAWBA			BRIDGE REPLACEMENT PROJECTS AT SELECTED LOCATIONS.			STPOFF	C 1800													
CLEVELAND GASTON																				
IREDELL																				
LINCOLN		DIV																		
		DIV																		
							ER CONSTRUCTION	I - BRIDGE PU	RCHASE ORDE	R CONTRA	ACT (BPOC)	, , .				1 1 1				, <del>, , , , , , , , , , , , , , , , , , </del>
CATAWBA	CLAREMOUNT	B-5542	PRESERVATION OF BUNKER HILL COVERED BRIDGE.	D	336	40 DP	C 237 C 59	$\mathbf{H}$		$\dashv$		+	-H	++		++-+	++-+	+		┨┠┼┼┼┼┼
		DIV				<u>.=</u>	***													- <del></del>
	CIPAL BRIDGE PROJECTS	_				[										, , , , ,				
CATAWBA	HICKORY	B-5549	FALLING CREEK ROAD OVER FALLING CREEK. REPLACE BRIDGE NO. 327.		1176	176 STPOFF L	R 120 R 30	H		+		++++	+	++	$\vdash$	++-+	++++			┨┞┼┼┼┼
						STPOFF	C 680													
		DIV				L	C 170													
						DI ANNING	/DESIGN BY CITY O	E HICKUDA												
MITIG	ATION PROJECTS					LAMMING	DESIGN DI CITI O	HICKORT												_
ALEXANDER	VARIOUS	EE-4912	ECOSYSTEM ENHANCEMENT PROGRAM FO	R	14330	14330														
CATAWBA CLEVELAND			DIVISION 12 PROJECT MITIGATION.																	
GASTON																				
IREDELL																				
LINCOLN																				
						IN PROGR	ESS													
	RD ELIMINATION PROJECTS							-						<del></del> ·						
CATAWBA	NC 127	SF-5112A	NC 127, SR 1128 TO SR 1176. CONSTRUCT CONTINUOUS LEFT TURN LANE.		1047	1047														
			THE PARTY OF THE P			LINDER CO	INSTRUCTION													
ALEXANDER	VARIOUS	W-5212	DIVISION 12 RUMBLE STRIPS, GUARDRAIL,		4445	4445								<del></del> -						_
CATAWBA			SAFETY AND LIGHTING IMPROVEMENTS AT SELECTED LOCATIONS.	-																
CLEVELAND GASTON			SELECTED ECONTIONS.																	
IREDELL																				
LINCOLN																				
						DIVISION F	PURCHASE ORDER	CONTRACT (D	POC) - IN PROC	GRESS										_
CONG CATAWBA	ESTION MITIGATION PROJE VARIOUS	C-5608	PROJECTS TO IMPROVE CONGESTION AND	1	1602	CMAQ		C 801	l cl ;	801		<del>, , , ,</del>					<del>                                      </del>			,
CATAWDA	VANIOUS	C-5608 EX	AIR QUALITY IN THE HICKORY MPO AND	•	1002	CIVIAU		U 001		UU 1		1 1 1								
			UNIFOUR RPO.																	

					TOTAL	PRIOR			TYPE OF	WORK / ESTIMA	ATED CO	OST IN T	HOUSAI	NDS / PROJ	ECT BRI	EAKS				
		ID				YEARS	STATI	TRANSPORTAT	ION PROGRAN	Л					DEVELO	PMENTA.	L PROGRA	М		UNFUNDED
COUNTY	ROUTE/CITY	NUMBE	R LOCATION / DESCRIPTION	LENGTH		(THOU) FUNDS FY 2015	FY 2016 FY 2017	FY 2018	FY 201	9 FY 202	20	FY	2021	FY 20	22	FY 202	23 F	Y 2024	FY 2025	FUTURE YEARS
·	ESTION MITIGATION PROJEC																			
CATAWBA	CLAREMONT	C-5195	CONSTRUCT SIDEWALKS AT VARIOUS LOCATIONS IN CLAREMONT.		644	24 CMAQ C 496 L C 124					+			++-	+		1 1 1			<del>                                     </del>
		EX																		
CATAWBA	HICKORY	C-5196	16TH. STREET (SANDY RIDGE ROAD) AT 29 TH. AVENUE NE AND 21 ST. AVENUE NE IN		2691	CMAQ R 203 L R 51					$\blacksquare$									
			HICKORY. ADD TURN LANES AND MAKE			CMAQ C 1950														
		EX	SIGNAL IMPROVEMENTS.			L C 487														
		LX																		
CATAWBA	HICKORY	C-5131	WESTERN PIEDMONT REGIONAL TRANSIT																	
		EX	AUTHORITY (WPRTA). PURCHASE HYBRID BUSES.																	
						FUNDS FLEXED TO FTA														
CATAWBA	HICKORY	C-5129	UPGRADE TRAFFIC SIGNAL SYSTEM IN HICKORY.		2500	2500														
		EX	HICKORT.																	
ENLA	NCEMENT (CALL PROJECTS)	\				UNDER CONSTRUCTION														_
CATAWBA	NEWTON	E-4961	SOUTH OF SR 1154 (RADIO STATION ROAD)		101	101														
			TO NC 10 IN NEWTON. CONSTRUCT GREENWAY.																	
						UNDER CONSTRUCTION														
	RSTATE PROJECTS																			
CLEVELAND GASTON	I-85	I-5503	MILEPOST 8.4 IN CLEVELAND COUNTY TO MILEPOST 13.9 IN GASTON COUNTY. MILL,		3499	3499														
GASTON			PATCH AND RESURFACE.																	
						UNDER CONSTRUCTION														
	L PROJECTS								1 -1											
CLEVELAND	US 74	R-5713	US 74 BUSINESS TO NC 226. CONSTRUCT ACCESS MANAGEMENT IMPROVEMENTS.	6	3200	T			R 100		+			++-	+			-+		<del>                                     </del>
		250				Т						С	3000							
		REG																		
CLEVELAND	US 74	R-4045	SR 1167 (WEST MAIN STREET) IN MOORESBORO TO PROPOSED SHELBY	1	14682	382 NHP NHP														R 3000 C 11300
			BYPASS (R-2707) UPGRADE TO FULL			INTE								1 1					<u> </u>	C 11300
			CONTROL OF ACCESS.																	
CLEVEL AND	LIC 74 CUEL DV	D 0707*	FOUR LANE DIVIDED EDEEWAY ON NEW	10./	221001	PROGRAMMED FOR PLANNIN 116185 NHP G 16339 B	ND ENVIRONMENTAL STUDY		SS.		_			1 1		1	<del> </del>	——		1 —
CLEVELAND	US 74 SHELBY BYPASS	R-2/0/	FOUR LANE DIVIDED FREEWAY ON NEW LOCATION.	18.6	331881	T R 13000 C														
						T U 1900 C	M 7 C				+				+					1
						T		C G 19334	G 19333	3 C								二二		
						T I					+	$\vdash$		++-						R 5900 D U 650 D
						T														G 28000 D
						T					+			++-	+ +					R 8900 E C 32800 E
						T	P 15900	F												0 02000 2
						T				P 9250	0 G	Р	9250 G	++-	+ +					P 15800 H
						A WEST OF SR 1162	ACHTREE ROAD) TO EAST O	SR 1315 (PLATO L	EE ROAD). RIG	HT-OF-WAY ONLY	COMI	PLETE	1						<u> </u>	
						AA WEST OF SR 1162	ACHTREE ROAD) TO EAST O	SR 1318 (KIMBRE	LL ROAD). GRAD	DING, STRUCTURE	S, PAVII	NG - UND								
						TRN AB EAST OF SR 1318 TRN B EAST OF SR 1315	•	•	•				INSTRUC	HON						
						REG C EAST OF NC 226 T	EST OF NC 150. GRADING AI	ID STRUCTURES												
							XISTING US 74 WEST OF SR 38 TO WEST OF SR 1001 (STO	•	•											
						L US 14 WEST UF S	30 10 WEST OF SK 1001 (ST	NILI FOINT KUAD)	OKADING, STK	OCTURES, PAVING	J									

PLANNING/DESIGN IN PROGRESS

DIV - Division Category EX - Exempt Category
HF - State Dollars (Non STI)
SW - Statewide Category TRN - Transition Project

H WEST OF NC 150 TO EXISTING US 74 WEST OF SR 2238 (LONG BRANCH ROAD). PAVING

TRN F EAST OF SR 1318 (KIMBRELL ROAD) TO EAST OF NC 226. PAVING

REG G WEST OF NC 226 TO WEST OF NC 150. PAVING

					PRIOR					PKK / ESTIMATED	COSTIN THO	OUSANDS / PROJEC				
		ID			YEARS COST		STATE	TRANSPORTAT	ION PROGRAM			DE	VELOPMENTAL PI	ROGRAM		UNFUNDED
COUNTY	ROUTE/CITY	NUMBER	R LOCATION / DESCRIPTION LENGTH		(THOU) FUNDS FY 2015	FY 2016	FY 2017	FY 2018	FY 2019	FY 2020	FY 2	2021 FY 2022	FY 2023	FY 2024	FY 2025	FUTURE YEARS
	N PROJECTS				<del>-                                    </del>		1 51 2/5	1 1 1			, <del>,                                   </del>					_
CLEVELAND	US 74 BUSINESS (MARION STREET)	U-5775	INTERSECTION OF US 74 BUSINESS (MARION STREET) AND NC 150 (CHERRYVILLE ROAD).	1860	T	H	R 360		C 1200	++-+	┨┝┼	<del>                                     </del>				
	(WARION STREET)		REALIGN INTERSECTION.		L				C 300							
		REG														
					\$300,000 FROM CITY OF SHEL	В										
CLEVELAND	US 74 (DIXON BLVD)	U-2567	NC 150 (DEKALB STREET) INTERSECTION. CONSTRUCT INTERCHANGE.	13500	T	++					R 22	200	C 11300			
		SW									J <u>                                    </u>		0			
FEDE	RAL BRIDGE PROJECTS															
CLEVELAND	US 74 BUSINESS	B-5855	REPLACE BRIDGE NO. 9 OVER SEABOARD COAST LINE RALROAD.	1870	HFB HFB	H					R 1	70 C 1700				
		HF	COAST LINE RALKOAD.		пгв						J <u>                                    </u>	C  1700				
CLEVELAND	NC 150	B-5531	REPLACE BRIDGE NO. 76 OVER BUFFALO	5170	HFB				R 470							
		ш	CREEK.		HFB					C 4700						
CLEVELAND	SR 1002	HF B-5849	REPLACE BRIDGE NO. 104 OVER ASHWORTH	1010	STPOFF		<del></del>			<del> </del>	1	D  50		<del> </del>		
CLEVELAND	(NUMBER ONE SCHOOL	D-3049	CREEK.	1010	STPOFF							K 50	C 960			
	ROAD)															
		DIV														
CLEVELAND	SR 1184	B-4075	REPLACE BRIDGE NO. 129 OVER GROG	843	843											
CLEVELAND	(MCKINNEY ROAD)	D-4073	CREEK.	043	043											
		DIV														
					UNDER CONSTRUCTION - BRI	OGE PURCHASE (	ORDER CONTRAC	T (BPOC)								
CLEVELAND	SR 1207 (McGRAW ROAD)	B-5856	REPLACE BRIDGE NO. 351 OVER CREEK.	770	HFB HFB	++					+	R 70	C 700			
	(WCGRAW ROAD)	HF			111.0						J <u>                                    </u>		0 700	1 1 1		
CLEVELAND	SR 1314	B-1135	REPLACE BRIDGE NO. 139 OVER	108	108											
	(ARTEE ROAD)		BEAVERDAM CREEK.													
		DIV														
CLEVELAND	SR 1504	B-5861	REPLACE BRIDGE NO. 229 OVER GRASSY	640	DIVISION PURCHASE ORDER	CONTRACT (DPO	C) - CONSTRUCTION	ON UNDER 17BP.	12.R.33	<del>1 1 1 1</del>		R 60			<del>                                      </del>	
OLLVELAND	(SHUFORD LAKE ROAD)	D 3001	BRANCH.	040	HFB							1 1 1 3	C 580			
		HF														
CLEVELAND	SR 1607	B-5858	REPLACE BRIDGE NO. 392 OVER BUFFALO CREEK.	1210	HFB HFB							R 110	C 1100			
	(EASTRIDGE DRIVE)	HF	CREEK.		HLR								C 1100			
CLEVELAND	SR 1635	B-5863	REPLACE BRIDGE NO. 165 OVER KNOB	1210	HFB					1 1 1	1	R 110				
CLEVELAND	(CASAR-BELWOOD	D-3003	CREEK.	1210	HFB							K 110	C 1100			
	ROAD)															
		HF														
CLEVELAND	SR 1641	B-5392	REPLACE BRIDGE NO. 201 OVER KNOB	2740	100 HFB		R 240	<del>       </del>	<del></del>	<del>                                     </del>	1	<del>       </del>	<del>                                      </del>	<del>                                      </del>	<del>                                      </del>	
OLLVLLAIND	(BRACKETT ROAD)	D-3372	CREEK.	2/40	HFB		210	C 2400								
	·	HF														
CLEVELAND	SR 1662	B-5393	REPLACE BRIDGE NO. 192 OVER MAPLE	1530			R 130	0 4000								
	(WILL DIXON ROAD)	HF	CREEK.		HFB		1111	C 1300				1 1 1 1				
CLEVELAND	SR 2002	B-5390	REPLACE BRIDGE NO. 31 OVER MUDDY	2275	100 HFB		R 200		<del>                                      </del>	<u> </u>	) <del>                                     </del>	<del>, , , , ,</del>	<del>                                      </del>			
CLLVLLAND	(TOBE BRIDGE ROAD)	D-0370	FORK CREEK.	2213	HFB		1 200	C 1975				1111				
	•	HF														
CLEVELAND	SR 2033	B-5845	REPLACE BRIDGE NO. 25 OVER BUFFALO	3080	HFB					R 280						
	(OAK GROVE ROAD)	ш	CREEK.		HFB						C 28	300				
		HF			_											

					TOTAL	PRIOR	TYPE OF WORK / ESTIMATED COST IN THOUSANDS / PROJECT BREAKS	
		ID			PROJ COST	YEARS	STATE TRANSPORTATION PROGRAM  DEVELOPMENTAL PROGRAM	UNFUNDED
COUNTY	ROUTE/CITY	NUMBEI	R LOCATION / DESCRIPTION LI	LENGTH	(THOU)	(THOU) FUNDS FY 2015	FY 2016 FY 2017 FY 2018 FY 2019 FY 2020 FY 2021 FY 2022 FY 2023 FY 2024 FY 2025	FUTURE YEARS
	RAL BRIDGE PROJECTS	D 5040	DEDI ACE DDIDCE NO 70 OVED DUEEN C		2000	CTDOFF I I		
CLEVELAND	SR 2226 (LAVENDAR ROAD)	B-5848	REPLACE BRIDGE NO. 72 OVER BUFFALO CREEK.		3900	STPOFF STPOFF	R 200 C 3700	
		DIV						
CLEVELAND	SR 2245 (BETHLEHEM ROAD)	B-5844	REPLACE BRIDGE NO. 67 OVER BEASON CREEK.		950	STPOFF STPOFF	R 50   C 900	
	MARIOUR	DIV	DUIGION 40 DUDON 40 DODED CONTRACT		40705	16735 STPOFF R 200		
ALEXANDER CATAWBA CLEVELAND GASTON	VARIOUS	BD-5112	DIVISION 12 PURCHASE ORDER CONTRACT BRIDGE REPLACEMENT PROJECTS AT SELECTED LOCATIONS.		18735	16735 STPOFF R 200 STPOFF C 1800		
IREDELL LINCOLN								
		DIV						
						PART UNDER CONSTRUCTIO	BRIDGE PURCHASE ORDER CONTRACT (BPOC)	
	ATION PROJECTS		FORCEVETENTAL		4.400-	4.4000		
ALEXANDER CATAWBA CLEVELAND GASTON IREDELL LINCOLN	VARIOUS	EE-4912	ECOSYSTEM ENHANCEMENT PROGRAM FOR DIVISION 12 PROJECT MITIGATION.		14330	14330		
EINOOLIV						IN PROGRESS		
HAZAI	RD ELIMINATION PROJECTS							
CLEVELAND	US 74 BYPASS	W-5320	US 74 BYPASS AT US 74 BUSINESS (WESTERN INTERSECTION). REALIGN US 74 BUSINESS APPROACH AND IMPROVE CURVE SUPERELEVATION.		265	265		
ALEXANDER CATAWBA CLEVELAND GASTON IREDELL LINCOLN	VARIOUS	W-5212	DIVISION 12 RUMBLE STRIPS, GUARDRAIL, SAFETY AND LIGHTING IMPROVEMENTS AT SELECTED LOCATIONS.		4445	UNDER CONSTRUCTION 4445		
						DIVISION PURCHASE ORDER	NTRACT (DPOC) - IN PROGRESS	
INTER GASTON	I-85	I-5007 TRN	SOUTH FORK RIVER BRIDGE TO EXIT 27. PAVEMENT REHABILITATION.	3.1	6503	5167 NHP CG 334	CG 334 CG 334 CG 334 C	
GASTON	I-85	I-4928 TRN	CONSTRUCT NEW I-85 NBL WEIGH STATION FROM SR 1302 (CROWDERS MOUNTAIN ROAD) TO SR 1307 (EDGEWOOD ROAD).		9831	9831	BOND FUNDING \$3.05 MILLION; PAYBACK FY 2007 - FY 2018	
GASTON	I-85	I-5000 SW	I-85/US 321. GEOMETRIC SAFETY IMPROVEMENTS TO INTERCHANGE.		22100	UNDER CONSTRUCTION  1000 NHP R 4700 NHP U 2600 NHP	C 6900 C 6900	
						DI AMMINIO DEGLOS IN CO.		
CLEVELAND GASTON	I-85	I-5503	MILEPOST 8.4 IN CLEVELAND COUNTY TO MILEPOST 13.9 IN GASTON COUNTY. MILL, PATCH AND RESURFACE.		3499	PLANNING/DESIGN IN PROGI 3499	5	
						UNDER CONSTRUCTION		
_								

					TOTAL PI		TYPE OF WORK / ESTIMATED COST IN THOUSANDS / PROJECT BREAKS	
		ID			PROJ YI COST C		STATE TRANSPORTATION PROGRAM  DEVELOPMENTAL PROGRAM	UNFUNDED
COUNTY	ROUTE/CITY	NUMBE	R LOCATION / DESCRIPTION	LENGTH		HOU) FUNDS FY 2015	FY 2016 FY 2017 FY 2018 FY 2019 FY 2020 FY 2021 FY 2022 FY 2023 FY 2024 FY 2025 F	FUTURE YEARS
<u>INTERS</u> GASTON	ETATE PROJECTS I-85	I-5719 SW	US 321 TO NC 273. WIDEN TO EIGHT LANES (COORDINATE WITH I-5713)	9.8	255500	NHP NHP	R 18800 R 18800 U 2900 U 2900 C 53750	C 107500
GASTON MECKLENBURG	I-85	I-5869 SW	MAIN STREET IN LOWELL (EXIT 22) TO SAM WILSON ROAD (EXIT 29). DEPLOY INTELLIGENT TRANSPORTATION SYSTEM (ITS) IMPROVEMENTS ALONG CORRIDOR.	7.1	1700	NHP	C 1700	
GASTON	I-85	I-5713 SW	SR 2200 (COX ROAD) INTERCHANGE. CONSTRUCT INTERCHANGE IMPROVEMENTS. (COORDINATE WITH I-5719	))	1160	NHP NHP	R 160 C 1000 C 1	
URBAN	PROJECTS					PLANNING/DESIGN BY DIVISION	· ·	
GASTON	NC 7	U-3608 DIV	I-85 TO US 29/74. WIDEN TO MULTI-LANES.	0.3	4715	T T T	R 460 U 55 C 4200 C 420	
GASTON	NC 7	U-5800 REG	INTERSECTION OF NC 7/US 74 AND NC 7/US 29. CONSTRUCT NORTHBOUND THROUGH LANE AND INTERSECTION IMPROVEMENTS.		465	T T	C 375	
GASTON	NC 27 (WEST CHARLOTTE AVENUE)	U-5819 DIV	INTERSECTION OF NC 27 (WEST CHARLOTT AVENUE) AND SR 2534 (HAWTHORNE STREET). CONSTRUCT INTERSECTION IMPROVEMENTS.	E	2350	T	R 450 C 1900 C 1900 C	
GASTON	NC 273 (SOUTH MAIN STREET)	U-3633 REG	TUCKASEEGEE ROAD (AT BEATTY DRIVE) TO HIGHLAND STREET (AT A & E DRIVE) IN MOUNT HOLLY. WIDEN TO FOUR-LANES DIVIDED.	1.3	21033	983 NHP R 6300 NHP U 1350 NHP	C 6200 C 6200 D D D D D D D D D D D D D D D D D D	
						PLANNING/DESIGN IN PROGRI	SS	
GASTON	NC 279 (NEW HOPE ROAD)	U-5821 DIV	SR 2478 (TITMAN ROAD) TO SR 2435 (UNION- NEW HOPE ROAD). WIDEN TO 3-LANES.	3.8	28130	T T T	R 1100 U 130 C 13450 C 13450	
GASTON	NC 279	U-2523	NC 7 TO WEST OF NC 275 IN DALLAS. WIDE TO MULTI-LANES.	N 3.6	14740		R 3700 B U 440 B U 440 B U G 10600 B UU 500 NORTH OF SR 2275 (ROBINSON-CLEMMER ROAD) COMPLETE (ROBINSON-CLEMMER ROAD) TO WEST OF NC 275 IN DALLAS.	
GASTON	NC 279 (LOWER DALLAS HIGHWAY)	U-5778 REG	INTERSECTION OF NC 279 (LOWER DALLAS HIGHWAY) AND NC 275 (DALLAS STANLEY HIGHWAY). INTERSECTION IMPROVEMENTS		2325	T T	R 450 C 1875	
						PLANNING/ENVIRONMENTAL [	OCUMENT TO BE COMPLETED UNDER PROJECT U-2523B	
FEDER. GASTON	AL BRIDGE PROJECTS US 29 US 74	B-5857 HF	REPLACE BRIDGE NO. 82 OVER SOUTH FORK CATAWBA RIVER.		10890	HFB HFB	R 990 C 9900	
GASTON	NC 273	B-5926 HF	REPLACE BRIDGE NO. 22 OVER DUKE POWER FEEDER CANAL.		6380	HFB HFB	R 580 C 5800 C 5800 C	
GASTON	SR 1802	BK-5120	REPLACE BRIDGE NO. 170 OVER CREEK.		19	19		
		DIV				DIVISION PURCHASE ORDER (	ONTRACT (DPOC) - CONSTRUCTION UNDER 17BP.12.R.36	

PROJ YEARS ID  STATE TRANSPORTATION PROGRAM  DEVELOPMENTAL PROGRAM  UNFUNDED						TOTAL	PRIOR				TYPE	OF WORK / ES	STIMATED (	COST IN THOU	JSANDS / F	PROJECT B	REAKS			
Maria			ID			PROJ	YEARS		STATE	TRANSPORT	ATION PROGR	PAM				DEVEL	OPMENTAL P	ROGRAM		UNFUNDED
SATION   S				R LOCATION / DESCRIPTION	LENGTH			FY 2016	FY 2017	FY 20	18 FY 2	2019 F	Y 2020	FY 20	21 F	Y 2022	FY 2023	FY 2024	FY 2025	FUTURE YEARS
Mark			D 4004	DEDLACE DDIDCE NO. 472 OVED HOVE FIG.		44/7	27 UED 1				<u> </u>				<del></del>	1		<del></del>		
STORY   STOR	GASTON		B-4981			1467				K I3		300								
MICHAEL   MICH		,	HF																	
CASTON   ST 1999	GASTON		B-4118			1035	1035	-												
STATE   STAT		(BLACKSNAKE ROAD)	DIV	CREEK.																
Section   Sect			DIV				UNDER CONSTRUCTION													
15   15   15   15   15   15   15   15	GASTON		B-5535		I	1375	HFB				R									
Section   Sect		(KILLIAN ROAD)	ш	CREEK.			HFB						1250							
Carlo   Substitute   Substitu	CASTON	CD 102E		DEDI ACE PRINCE NO 202 OVER STANI EV		022	100 UED D 100		<del>                                     </del>	<del>-                                      </del>	<del>                                      </del>	<del>                                      </del>			<del>                                     </del>	<u> </u>	<del>                                     </del>	<del></del>	<del> </del>	<del></del>
Section   Sect	GASTON		D-4731	CREEK.		733		C 725												
MOCHANIAN STEET    STANSA SPEEK			HF																	
STATE   STAT	GASTON		B-4752			5672	5672													
SE 2497   CAUNCILLE MILESSON		(NORTH MAIN STREET)	DIV	CATAWDA RIVER.																
CLOWATE LETHESON   PROJECTS   PROJECTS   PROJECTS   PROJECTS   PROJECT   P			2				UNDER CONSTRUCTION													
ROAD   10   10   10   10   10   10   10   1	GASTON		B-4753			1304	1304													
SR 2317   SR 2317   SR 2317   SR 2317   SR 2317   SR 2017   SR 2		•		CREEK.																
SR 2217 GREAD-FROM HESCHIS ROOF NO. 97 OVER CATAMBA 1210 FEB   FEB		ROADJ	DIV																	
SR 2217 GREAD-FROM HESCHIS ROOF NO. 97 OVER CATAMBA 1210 FEB   FEB																				
IREADIDER PROJECTS RAND HF  ALEXANDER AUTHORITOR PROJECTS ALEXANDER AUTHORITOR PROJECTS ALEXANDER AUTHORITOR PROJECT WITHORN SOUTHERN BESEMER CITY BASEMER CITY B	CASTON	SD 2217	D 5051	DEDI ACE RRINCE NO. 10 OVER CATAWRA		1210					<del>                                      </del>			P 110	nI I I			<del> </del>		
ALEXANDER VARIOUS CATAWORA CATAWORA  MUNICIPAL BRIDGE PROJECTS ALEXANDER ROUS BESSEMER CITY DIV  MUNICIPAL BRIDGE PROJECTS D	GASTON		D-3031			1210								K IK	С	1100				
ALEXANDER VARIOUS CATAWBA CATAWBA CATAWBA CLEVELAND CATAWBA CLEVELAND GASTON REDELL LINCOLN  BUSSEMER CITY DIV  REPLACE BRIDGE NO.165 OVER MICKLEY ALEXANDER VARIOUS CATAWBA CLEVELAND CATAWBA C		ROAD)																		
CATAWRA  CLEVELAND GASTON IREDELL LINCOLN  DIV  DIV  DIV  DIV  DIV  PART UNDER CONSTRUCTION - BRIDGE PURCHASE ORDER CONTRACT (BPOC)  PART UNDER CONSTRUCTION - BRIDGE PURCHASE ORDER CONTRACT (BPOC)			HF																	
CLEVELAND GASTON RESPECT LINCOLN  DIV  PART UNDER CONSTRUCTION - BRIDGE PURCHASE ORDER CONTRACT (BPOC)  PART UNDER CONSTRUCTION - BRIDGE PURCHASE ORDER CONTRACT (BPOC)  MUNICIPAL BRIDGE PROJECTS GASTON BESSEMER CITY DIV  AVENUE OVER NORFOLK SOUTHERN RAILROAD.  UNDER CONSTRUCTION BY BESSEMER CITY - MUNICIPAL BRIDGE  UNDER CONSTRUCTION BY BESSEMER CITY - MUNICIPAL BRIDGE  LINCOLN  14330 14	ALEXANDER	VARIOUS	BD-5112			18735														
GASTON REPELL LINCOLN  REPLACE BRIDGE PROJECTS  ALEXANDER VARIOUS  LINCOLN  BESSEMER CITY  MITIGATION PROJECTS  ALEXANDER VARIOUS  LINCOLN  CASTON  ALEXANDER CASTON  RELECTION ALEXANDER CASTON  RELE				BRIDGE REPLACEMENT PROJECTS AT SELECTED LOCATIONS.			STPOFF C 1800													
IREDELL LINCOLN  DIV  TOTAL PRIDGE PROJECTS  GASTON BESSEMER CITY  BESSEMER CITY  BESSEMER CITY  BUNCIPAL BRIDGE PROJECTS  RALIROAD.  BESSEMER CITY  BUNCIPAL BRIDGE PROJECTS  RALIROAD.  BESSEMER CITY  BUNCIPAL BRIDGE PROJECTS  RALIROAD.  UNDER CONSTRUCTION BY BESSEMER CITY - MUNICIPAL BRIDGE  UNDER CONSTRUCTION BY BESSEMER CITY - MUNICIPAL BRIDGE  LEVEL AND CATAWBBA  CATAWBBA  CATAWBBA  CASTON  GASTON  GASTON  GASTON  GASTON  LEVEL AND GASTON  GASTON  GASTON  GASTON  LEVEL AND GASTON  GASTON  GASTON  CATAWBBA  LEVEL AND GASTON																				
PART UNDER CONSTRUCTION - BRIDGE PURCHASE ORDER CONTRACT (BPOC)   MUNICIPAL BRIDGE PROJECTS   B4575   REPLACE BRIDGE NO. 145 OVER MICKLEY AVENUE OVER NORFOLK SOUTHERN RAILROAD.   2667   2667   2667	IREDELL																			
MUNICIPAL BRIDGE PROJECTS GASTON BESSEMER CITY B-4575 OIV AVENUE OVER NORFOLK SOUTHERN RAILROAD.  ***BUTTIGATION PROJECTS*** ALEXANDER CATAWBA CLEVELAND GASTON GASTON 12 PROJECT MITIGATION.  ***CHEVELAND GASTON GREDUL CLEVELAND GRADE NO. 140 OVER MITIGATION.  ***PROJECT MITIGATION PROJECT MITIGATION.  ***PROJECT MITIGATION PROJECT MITIGATION.  ***PROJECT MITIGATION PROJECT MITIGATION.  ***PROJECT MEDICAL CONSTRUCTION BY BESSEMER CITY - MUNICIPAL BRIDGE  ***UNDER CONSTRUCTION BY BESSEMER CITY - MUNICIPAL BRIDGE  ***AUXILIA CLEVELAND GASTON GASTO	LINCOLN		DIV																	
MUNICIPAL BRIDGE PROJECTS GASTON BESSEMER CITY B-4575 DIV AVENUE OVER NORFOLK SOUTHERN RAILROAD.  **UNDER CONSTRUCTION BY BESSEMER CITY - MUNICIPAL BRIDGE**  **UNDER CONSTRUCTION BY BESS																				
BESSEMER CITY B - 4575 DIV REPLACE BRIDGE NO. 165 OVER MICKLEY AVENUE OVER NORFOLK SOUTHERN RAILROAD. UNDER CONSTRUCTION BY BESSEMER CITY - MUNICIPAL BRIDGE  UNDER CONSTRUCTION BY BESSEMER CITY - MUNICIPAL BRIDGE  EE-4912 CATAWBBA CATAWBBA CLEVELAND GASTON IREDELL LINCOLN  EE-4912 CATAWBBA CATAWBBA CATAWBBA CLEVELAND GASTON IREDELL LINCOLN  EE-4912 CATAWBBA CAT	MILNIC	IPAL BRINGE PPO IECTS					PART UNDER CONSTRUCTIO	I - BRIDGE PURCH	HASE ORDER CO	NTRACT (BPOC	<u>(</u> )									
RAILROAD.  WITIGATION PROJECTS  ALEXANDER VARIOUS EE-4912 ECOSYSTEM ENHANCEMENT PROGRAM FOR DIVISION 12 PROJECT MITIGATION.  CATAWBA CLEVELAND GASTON IREDELL LINCOLN			B-4575			2667	2667													
MITIGATION PROJECTS  ALEXANDER VARIOUS EE-4912 ECOSYSTEM ENHANCEMENT PROGRAM FOR CITY-MUNICIPAL BRIDGE  CATAWBA CLEVELAND GASTON IREDELL LINCOLN			DIV																	
MITIGATION PROJECTS  ALEXANDER VARIOUS EE-4912 ECOSYSTEM ENHANCEMENT PROGRAM FOR 14330 14330  CATAWBA DIVISION 12 PROJECT MITIGATION.  CLEVELAND  GASTON  IREDELL LINCOLN							UNDER CONSTRUCTION BY E	ESSEMER CITY - N	MUNICIPAL BRID	GE										
CATAWBA  CLEVELAND  GASTON IREDELL LINCOLN																				
CLEVELAND GASTON IREDELL LINCOLN		VARIOUS	EE-4912		R	14330	14330													
IREDELL LINCOLN	CLEVELAND																			
LINCOLN																				
IN PROGRESS																				
IN PROGRESS																				
							IN PROGRESS													

					TOTAL	PRIOR					TYPE OF WO	ORK / ESTIMATED	COST IN THOUSE	ANDS / PROJEC	I BREAKS			
		ID			PROJ COST				STATE	TRANSPORTATI	ON PROGRAM			DE	/ELOPMENTAL PI	ROGRAM		UNFUNDED
COUNTY	ROUTE/CITY	NUMBER	R LOCATION / DESCRIPTION	LENGTH		(THOU) FUNDS	FY 2015	FY 2016	FY 2017	FY 2018	FY 2019	FY 2020	FY 2021	FY 2022	FY 2023	FY 2024	FY 2025	FUTURE YEARS
	D ELIMINATION PROJECTS																	
GASTON	US 321	W-5311 SW	US 321 AT SR 2416 (ROBINSON ROAD), AND US 321 JUST NORTH OF SR 2416. REPLACE OVERHEAD RAILROAD BRIDGE TO ALLOW FOR CONSTRUCTION OF TWO-LANE, TWO-WAY ROAD FOR SR 2416, CONSTRUCT RIGHT TURN LANE FOR US 321 NORTHBOUND APPROACH AND CONSTRUC TWO LIMITED MOVEMENT CROSSOVERS, AND REVISE EXISTING FLASHER.		2100	200 <u> HSIP</u>	C 1900						J [	11 1				
							NAY IN PROGRES	S										
GASTON	NC 279 NC 274	SF-4912H	NC 279, SR 1602 (ASHEBROOK PARK ROAD) TO SR 1630 (DICK BEAM ROAD) AND NC 274, NORTH OF SR 1443 (DAMERON ROAD) TO SOUTH OF SR 1405 (RAMSEUR ROAD). INSTALL RUMBLE STRIPS AND PAVEMENT MARKINGS.		105	105												
ALEXANDER	VARIOUS	W-5212	DIVISION 12 RUMBLE STRIPS, GUARDRAIL,		4445		NSTRUCTION						<del>-</del>					
CATAWBA CLEVELAND GASTON IREDELL LINCOLN	VARIOUS	W-5212	SAFETY AND LIGHTING IMPROVEMENTS AT SELECTED LOCATIONS.		4445	4445												
						DIVISION P	URCHASE ORDER	R CONTRACT (DPC	C) - IN PROGRESS	<b>)</b>								
CONGE: GASTON	STION MITIGATION PROJEC NC 279 (NEW HOPE ROAD)	C-4934 EX	NC 279 (NEW HOPE ROAD), BURTONWOOD DRIVE TO SR 2466 (GARRISON BOULEVARD) IN GASTONIA. ADD TURN LANE.	0.53	4158		C 2283 C 761											
						RIGHT OF V	NAY IN PROGRES	is.										
GASTON	VARIOUS	C-5606 EX	PROJECTS TO IMPROVE CONGESTION AND AIR QUALITY IN THE GASTON MPO.		2908	CMAQ		C 1454	C 1454									
GASTON	BELMONT	C-5505 EX	RAIL TRAIL, WOODLAWN AVENUE TO BELMONT ABBEY COLLEGE AND DOWNTOWN. CONVERT ABANDONED NCDOT RAILROAD LINE TO A PEDESTRIAN TRAIL.		1300	CMAQ L	C 1040 C 260											
CABARRUS GASTON IREDELL LINCOLN MECKLENBURG ROWAN UNION	CHARLOTTE	C-5536	MECKLENBURG COUNTY AIR QUALITY - GRADE (GRANTS TO REPLACE AGING DIESEL ENGINS). REPLACE, REPOWER OR RETROFIT AGING DIESEL VEHICLES AND EQUIPMENT.		500	500												
							-00											
GASTON	CRAMERTON	C-5563 EX	FLEET VEHICLE CONVERSIONS (RETROFIT) TO LPG BI-FUEL.		150	IN PROGRE CMAQ L	1 120 1 30											
GASTON	DALLAS	C-5508 EX	DALLAS-HIGH SHOALS ROAD (OLD US 321), DALLAS CHERRYVILLE HIGHWAY TO PARK ROAD AND EAST ON PARK ROAD TO SAM RHYME COURT. CONSTRUCT SIDEWALKS.		237	CMAQ L	C 190 C 47											
GASTON	GASTON COUNTY	C-5510 EX	MECKLENBURG COUNTY AIR QUALITY - GRADE (GRANTS TO REPLACE AGING DIESEL ENGINS). REPLACE, REPOWER OR RETROFIT AGING DIESEL VEHICLES AND EQUIPMENT.		500	500												
						IN PROGRE	SS											

					TOTAL	PRIOR	TYPE OF WORK / ESTIMATED COST IN THOUSANDS / PROJECT BREAKS	
		ID			PROJ COST		STATE TRANSPORTATION PROGRAM  DEVELOPMENTAL PROGRAM	UNFUNDED
COUNTY	ROUTE/CITY	NUMBE	R LOCATION / DESCRIPTION	LENGTH		(THOU) FUNDS FY 2015	FY 2016 FY 2017 FY 2018 FY 2019 FY 2020 FY 2021 FY 2022 FY 2023 FY 2024 FY 2025	FUTURE YEARS
CON GASTON	GESTION MITIGATION PRO- GASTONIA	JECTS C-5562	BIKE AND PEDESTRIAN IMPROVEMENTS		333	50 CMAQ C 225		1 —
GASTON	GASTONIA	C-5562 EX	BETWEEN DOWNTOWN AND LINEBERGER PARK.		333	L C 58		<u> </u>
GASTON	GASTONIA	C-5186 EX	GASTONIA CCTV CAMERAS. INSTALL 6 CCTV CAMERAS TO THE EXISTING COMPURIZED TRAFFIC SIGNAL SYSTEM ON I-85 AT NC 7 (OZARK AVENUE); US 29/US 74 AT FRANKLIN SQUARE II; NC 279 (NEW HOPI ROAD) AT OZARK AVENUE; US 321 (CHESTER STREET) AT TULIP DRIVE-BULB AVENUE; NC 274 (BESSEMER CITY ROAD) AT	Ē	123	CMAQ C 98 L C 25		] ====
GASTON	GASTONIA	C-5566	NC 275 (DALLAS-BESSEMER CITY ROAD ANI US 274 (UNION ROAD) AT SR 1255 (HUDSON BOULEVARD).  GPS AUTHOMATIC VEHICLE LOCATOR PROGRAM FOR FLEET VEHICLES.	)	240	CMAQ I 128		]
		EX				_ 1		
GASTON	MOUNTAIN STREET	C-5148 EX	SIDEWALKS ALONG MOUNTAIN STREET IN CHERRYVILLE.		395	395		-
						UNDER CONSTRUCTION		
<u>INTE</u> CATAWBA IREDELL	RSTATE PROJECTS I-40	FS-1512 <i>F</i>	A NC 10 (EXIT 138) TO WEST OF US 21 (EXIT 151). WIDEN ROADWAY.	13				
						SCHEDULED FOR FEASIBILIT	TUDY	
IREDELL	1-40	I-5320 SW	MILE MARKER 146 TO MILE MARKER 151. PAVEMENT REHABILITATION.	5	2800	NHPIM C 2800		
IREDELL	I-40	I-5805 SW	SR 2167 (WARD ROAD) TO DAVIE COUNTY LINE. PAVEMENT REHABILITATION.	4	6400	NHPIM	C 6400	] [
IREDELL	I-40	I-5804 SW	SR 1639 (MEACHAM ROAD) TO 0.3 MILE EAS OF US 21. PAVEMENT REHABILITATION.	Г 3	2500	NHPIM	C 2500	)
IREDELL	1-40/1-77	I-3819	STATESVILLE, MODIFICATION OF I-40/I-77 INTERCHANGE AREA.		310936	132618 NHP CG 1097 A NHP	CG 1097 A CG 109	R 100 B M 245 B C 168100 B
						B FINAL I-40/I-77 IN	CHANGE IMPROVEMENTS	
							LION; CONSTRUCTION - PAYBACK FY 2012 - FY 2023	. ——
IREDELL	I-40	I-5772 SW	1.4 MILES EAST OF I-77 TO SR 2167 (WARD ROAD). PAVEMENT REHABILITATION.	4.6	10250	NHPIM	C 10250	] []
BURKE CATAWBA IREDELL	I-40	I-5003 TRN	EXIT 119 IN BURKE COUNTY TO SR 1753 (MILE MARKER 146) IN IREDELL COUNTY. PAVEMENT REHABILITATION.	27	38988	28178 NHP CG 2162	CG 2162 CG 2162 CG 2162 CG 2162	] [
		ITAN						
IREDELL	1-77	I-4723	MECKLENBURG COUNTY LINE TO EXIT 45.	15.1	15329	COMPLETE - GARVEE BOND           11049         NHP         CG         1070	DING \$19.71 MILLION; CONSTRUCTION - PAYBACK FY 2008 - FY 2019 CG 1070 CG 1070 CG 1070	
		TRN	MILL AND RESURFACE.			DDO IECT COMDI ETE CADA	BOND FUNDING \$9.76 MILLION; PAYBACK FY 2007 - FY 2018	
						PROJECT COMPLETE - GARV	DOIND I DINDING \$7.70 WILLION, FAIDAGN FI 2007 - FI 2010	- —

TOTAL PRIOR

DIVISION 12

		ID			PROJ COST	YEARS		STATE 1	TRANSPORTAT	ION PROGRA	M	1		DEVE	LOPMENTAL PR	POGRAM		UNFUNDED
COUNTY	ROUTE/CITY	NUMBER	R LOCATION / DESCRIPTION LI	.ENGTH		THOU) FUNDS FY 2015	FY 2016	FY 2017	FY 2018	FY 20	19 FY 2020	F	Y 2021	FY 2022	FY 2023	FY 2024	FY 2025	FUTURE YEARS
INTERS	IATE PROJECTS 1-77	1-4750	SR 5544 (WEST CATAWBA AVENUE - EXIT 28) TO I-40. WIDEN AND RECONSTRUCT ROADWAY.	23	503839	5248 NHP	ATAWBA AVENUE - O NC 115/US 21 (E)	EXIT 28) TO NC					FION.					R 10500 AB U 675 AB C 133000 AB R 11700 B M 16 B C 105200 B R 17500 C C 220000 C
IREDELL	I-77	I-5106 TRN	MILE MARKER 57.83 TO MILE POST 61.74. PAVEMENT REHABILITATION.	3.9	6476	PLANNING/DESIGN IN PROGR 3842 NHP CG 439	ESS - FUNDING FO	CG 439	UDED IN I-5405 CG 439	CG 43	9 CG 439							
IREDELL	1-77	I-5606	EXIT 45 TO EXIT 54, EXCLUDING PROJECT AREA FOR I-3819 A. PAVEMENT REHABILITATION.	9	10077		FU <u>nding</u> \$4 Millic	ON; CONSTRUCTI	ON - PAYBACK F	Y 2009-2020								
IREDELL	I-77	I-5717 SW	NC 150 INTERCHANGE. CONSTRUCT INTERCHANGE IMPROVEMENTS.		11100	UNDER CONSTRUCTION  NHP  NHP  COORDINATE WITH PROJECT	D 2207			R 90	00	C	5100	C 5100				
IREDELL	I-77	I-5773 SW	2 MILES NORTH OF SR 1001 (OSWALT AMITY ROAD) TO 0.3 MILE NORTH OF SR 2321 (EAST BROAD STREET). PAVEMENT REHABILITATION.	5.5	4100	NHPIM NHPROJECT	R-2307	C 4100										
IREDELL	I-77	I-5813 SW	0.3 MILE NORTH OF SR 2321 (EAST BROAD STREET) TO SR 1892 (JENNINGS ROAD). PAVEMENT REHABILITATION.	5.2	1900	NHPIM				C 190	00							
IREDELL MECKLENBURG	l-77	I-5405 TRN	I-277 (BROOKSHIRE FREEWAY) TO WEST CATAWBA AVENUE (EXIT 28). CONSTRUCT HIGH OCCUPANCY TOLL (HOT) LANES AND CONVERT EXISTING HIGH OCCUPANCY VEHICLE (HOV) LANES TO HIGH OCCUPANCY TOLL (HOT) LANES.	17	644656	6456 NHP R 2000 CMAQ C 13000 NHP C 73200 O C 550000												
						INCLUDES FUNDING FOR 1-33	11 C AND I-4750 AA	ı - "O" FUNDING I	S PUBLIC PRIVA	TE PARTNERSH	IIP (PPP) FUNDING CON	SISTING OF	\$216 M TIF	IA BONDS, \$100 N	I PRIVATE ACTIVIT	Y BONDS, AND \$	234 M PRIVATE EQUI	тү
RURAL I	PROJECTS US 21 - NC 115	R-2522 REG	CEDAR AVENUE IN TROUTMAN TO SR 1336 IN BARIUM SPRINGS. WIDEN TO MULTI- LANES.	1.6	15550	T T T								R 7100 U 850		C 7600		
IREDELL	US 21	R-5711 REG	INTERSECTION OF US 21 AND SR 2375 (HOUSTON ROAD)/SR 1312 (FLOWER HOUSE ROAD). REALIGN AND SIGNALIZE.		1500	T T			R 250 U 250		C 500	C	500					
CATAWBA IREDELL LINCOLN	NC 150	R-2307	RELOCATED NC 16 (TIP PROJECT R-2206) TO 1-77. WIDEN TO MULTI-LANES.	13.6	204270	PLANNING AND DESIGN BY D  1920 STP	6 (TIP PROJECT R-ROAD) IN CATAWE	BA COUNTY TO I-	(HARVEL ROAD	)	25 B C 22625 B	C 2	22625 B	C 22625 B			R 15300 A	R 15300 A M 650 A C 67000 A

					TOTAL					TYPE OF WO	ORK / ESTIMATED (	COST IN THOUSAN	IDS / PROJECT E	BREAKS			
		ID			PROJ COST			STATE T	RANSPORTATIO	ON PROGRAM			DEVE	LOPMENTAL PRO	OGRAM		UNFUNDED
COUNTY	ROUTE/CITY	NUMBER	LOCATION / DESCRIPTION	LENGTH		(THOU) FUNDS FY 2015	FY 2016	FY 2017	FY 2018	FY 2019	FY 2020	FY 2021	FY 2022	FY 2023	FY 2024	FY 2025	FUTURE YEARS
<b>RURAL</b> IREDELL	PROJECTS SR 1100 BRAWLEY SCHOOL ROAD	R-3833	SR 1177 (CHUCKWOOD ROAD) TO US 21. WIDEN TO MULTI-LANES WITH INTERCHANGE AT I-77.	5.9	126699	117652 STP	•	•	•	R 5200 C	M 147 C	C 2810 C C 890 C					
						\$890,000 CONTRIBUTION FRO	M TOWN OF MOOR	RESVILLE									
IREDELL	SR 1109 (WILLIAMSON ROAD)	R-5100 DIV	I-77 TO NC 150. WIDEN TO MULTI-LANES.	3.2	24400	T					R 3000 U 1100		C 10150	C 10150			
IREDELL	SR 1206 ALCOVE ROAD	R-4757	RELOCATION OF ROADWAY IN MOORESVILLE.		250	COORDINATE WITH U-5817 250											
							C AND ENVIRONM	ENITAL STUDY ON	LV DLANNING D	V TOWN OF MOOR	IFCVII I F						
URBAN	PROJECTS					PROGRAMMED FOR PLANNIN	G AND ENVIRONM	ENTAL STUDY ON	LY - PLANNING B	OY TOWN OF MOOR	ESVILLE						
IREDELL	US 21	U-5799 REG	SR 1933 TO FORT DOBBS ROAD. WIDEN TO MULTI-LANES AND REALIGN OFFSET INTERSECTIONS OF SR 1922 AND SR 2171.	0.8	16700	T T T						R 3200 U 400		C 13100			
IREDELL	NC 115	U-5779	SR 1645 (OLD WILKESBORO ROAD) TO HARTNESS ROAD. WIDEN TO MULTI LANES.	0.9	13700	T T					R 1250 U 150	R 1250 U 150	C 10900				
		REG															
IREDELL	NC 150	U-5780 REG	INTERSECTION OF NC 150 AND SR 2399 (WIGGINS ROAD). REALIGN INTERSECTION.		930	T T				R 180		C 750					
IREDELL	SR 1246 (FAIRVIEW ROAD)	U-5817 DIV	EXTEND SR 1246 (FAIRVIEW ROAD) OVER I- 77 TO CONNECT WITH SR 1206 (ALCOVE ROAD).	0.1	6100	T T				R 1100 U 200		C 4800					
IREDELL	SR 1305 (OATES ROAD - MIDNIGHT LANE)	U-5816 DIV	US 21 (CHARLOTTE HIGHWAY) TO SR 1474 (BLUEFIELD ROAD). WIDEN TO THREE- LANES WITH OVERPASS OVER I-77.	1.5	9600	COORDINATE WITH R-5100 T T T					R 1500 U 1000		C 7100				
IREDELL MECKLENBURG UNION	VARIOUS	U-4744 DIV	STP-DA IN MECKLENBURG-UNION METROPOLITAN PLANNING ORGANIZATION (MUMPO).		182675	STPDA C 11300 L C 2825	C 13605 C 3401	C 9235 C 2309	C 14000 C 3500	C 14000 C 3500		C 28000 C 7000	C 14000 C 3500	C 14000 C 3500	C 14000 C 3500	C 14000 C 3500	
FEDER A	L BRIDGE PROJECTS																
IREDELL	US 21/NC 115	B-4982 HF	REPLACE BRIDGE NO. 38 OVER THIRD CREEK.		3540	240 HFB HFB	R 300	C 3000									
IREDELL	NC 115	B-4766 HF	REPLACE BRIDGE NO. 69 OVER ROCKY CREEK.		2856	106 HFB HFB	R 250	C 2500									
IREDELL	SR 1302 (CORNELIUS ROAD)	B-5142 DIV	REPLACE BRIDGE NO. 57 OVER CORNELIUS CREEK.		3350	200 STPOFF R 300 STPOFF	C 2850										
												· ·					

					TOTAL P				CTAT	E TDANCDOD	TATION PROG					VELOPMENTAL PI	DOCDAM			UNFUNDED
COUNTY	ROUTE/CITY	ID Numbef	R LOCATION / DESCRIPTION	LENCTH	COST	COST	FV 201E	FY 20°					EV 2020	FY 2021	FY 2022			EV 20′	DE .	
	ERAL BRIDGE PROJECTS	NUMBER	R LOCATION / DESCRIPTION	LENGTH	(THOU) (I	THOU) FUNDS	FY 2015	F Y 20	6 FY 201	7 FY 20	UI8 FY	2019	FY 2020	F Y 2021	F Y 2022	FY 2023	FY 2024	FY 202	25	FUTURE YEARS
IREDELL	SR 1338 (WALLACE SPRINGS ROAD)	B-5860 HF	REPLACE BRIDGE NO. 77 OVER THIRD CREEK.		440	HFB HFB									R 40	C 400				
IREDELL	SR 1832 (EAGLE MILLS ROAD)	B-5394 HF	REPLACE BRIDGE NO. 279 OVER SOUTH HUNTING CREEK.		2475	HFB HFB						R	225	C 2250						
IREDELL	SR 1892 (JENNINGS ROAD)	B-5846 DIV	REPLACE BRIDGE NO. 189 OVER SOUTH YADKIN RIVER.		4300	STPOFF STPOFF								R 200	C 2050	C 2050			$\blacksquare$	
IREDELL	SR 1930 (FORT DOBBS ROAD)	B-5859 DIV	REPLACE BRIDGE NO. 179 OVER CREEK.		1160	STPOFF STPOFF											R 60	C 1100	0	
IREDELL	SR 2382 (BRAWLEY ROAD)	B-4767 HF	REPLACE BRIDGE NO. 14 OVER WEATHERS CREEK.	3	1485	HFB HFB					R	135 C	1350					#		
IREDELL	SR 2402 (HOOVER ROAD)	B-5843	REPLACE BRIDGE NO. 20 OVER CREEK.		210	STPOFF STPOFF						R	10	C 200				#	$\blacksquare$	
ALEXANDER CATAWBA CLEVELAND GASTON IREDELL LINCOLN	VARIOUS	BD-5112	DIVISION 12 PURCHASE ORDER CONTRACT BRIDGE REPLACEMENT PROJECTS AT SELECTED LOCATIONS.		18735	16735 STPOFF STPOFF	R 200 C 1800											#	Η	
		DIV																		
						PART UNDE	R CONSTRUCTION	ON - BRIDGE PI	IRCHASE ORDER (	CONTRACT (BPC	OC)									
ALEXANDER CATAWBA CLEVELAND GASTON IREDELL LINCOLN	GATION PROJECTS VARIOUS	EE-4912	ECOSYSTEM ENHANCEMENT PROGRAM FO DIVISION 12 PROJECT MITIGATION.	OR .	14330															
HA7/	ARD ELIMINATION PROJECTS					IN PROGRE	SS													
ALEXANDER CATAWBA CLEVELAND GASTON IREDELL LINCOLN	VARIOUS	W-5212	DIVISION 12 RUMBLE STRIPS, GUARDRAIL, SAFETY AND LIGHTING IMPROVEMENTS AT SELECTED LOCATIONS.		4445	4445														
_						DIVISION PL	JRCHASE ORDE	R CONTRACT (I	POC) - IN PROGRE	SS										
CON:	GESTION MITIGATION PROJE NC 115	<u>CTS</u> C-5201 EX	NC 115 IN MOORESVILLE, MECKLENBURG COUNTY LINE TO NORMAN AVENUE. CONSTRUCT FOUR FOOT BIKE LANES ALONG BOTH SIDES.		2250	CMAQ L		C 180 C 45												
IREDELL	NC 150	C-5132 EX	NC 150-TALBERT ROAD IN MOORESVILLE. INTERSECTION IMPROVEMENT.		611	611														
						UNDER CON	ISTRUCTION													

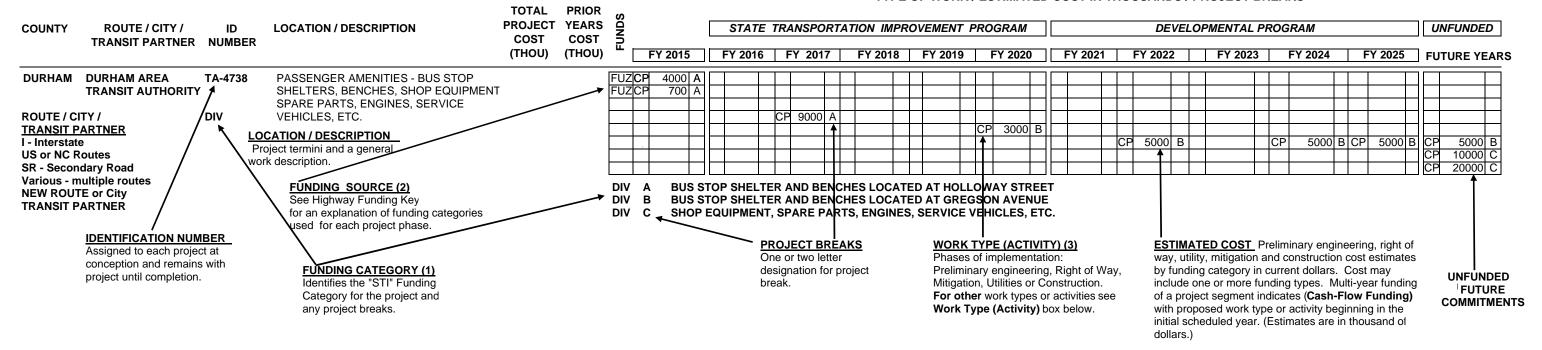
					TOTAL						TYPE OF W	ORK / ESTIMATED	COST IN THOUS	SANDS / PROJECT	BREAKS			
		ID			PROJ COST				STATE T	RANSPORTATIO	ON PROGRAM			DEV	ELOPMENTAL PI	ROGRAM		UNFUNDED
COUNTY	ROUTE/CITY	NUMBER	R LOCATION / DESCRIPTION	LENGTH		(THOU) FUNDS	FY 2015	FY 2016	FY 2017	FY 2018	FY 2019	FY 2020	FY 2021	FY 2022	FY 2023	FY 2024	FY 2025	FUTURE YEARS
CONGE CABARRUS GASTON IREDELL LINCOLN MECKLENBURG ROWAN UNION	ESTION MITIGATION PROJE CHARLOTTE	C-5536	MECKLENBURG COUNTY AIR QUALITY - GRADE (GRANTS TO REPLACE AGING DIESEL ENGINS). REPLACE, REPOWER OR RETROFIT AGING DIESEL VEHICLES AND EQUIPMENT.		500	500												
		EX																
IREDELL	IREDELL COUNTY	C-5530 EX	MECKLENBURG COUNTY AIR QUALITY - GRADE (GRANTS TO REPLACE AGING DIESEL ENGINS). REPLACE, REPOWER OR RETROFIT AGING DIESEL VEHICLES AND EQUIPMENT.		207	IN PROGR	ESS											
IREDELL	MOORESVILLE	C-5531 EX	KISTLER FARM-BRIARCLIFF-BELLINGHAM- WHITE OAK SIDEWALK NETWORK IN MOORESVILLE. CONSTRUCT SIDEWALKS II VARIOUS LOCATIONS.		429	IN PROGR CMAQ L	ESS	C 343 C 86										
IREDELL	MOORESVILLE	C-5529 EX	INTERSECTION OF NC 115 AND FAITH ROAL CAMPUS LANE IN MOORESVILLE. REALIGN FAITH ROAD TO TIE INTO EXISTING NC 115/CAMPUS LANE INTERSECTION AND CONSTRUCT DEDICATED TURN LANES ON FAITH ROAD AND CAMPUS LANE APPROACHES TO THE INTERSECTION.		1346	114 CMAQ L CMAQ L		R 32 R 11 C 892 C 297										
IREDELL	MOORESVILLE	C-5528 EX	INTERSECTION OF NC 150 AND TALBERT ROAD IN MOORESVILLE. CONSTRUCT RIGHT TURN LANE ON SOUTHBOUND APPROACH.		350	CMAQ L		C 280 C 70										
IREDELL	MOORESVILLE	C-5200 EX	NC 115 AND NC 150 IN MOORESVILLE. CONSTRUCT SOUTHBOUND NC 115 RIGHT TURN LANE AT NC 150 AND WESTBOUND N 150 SHARED THROUGH-RIGHT LANE AT NC 115.		1295	74 CMAQ L CMAQ L		R 92 R 29	C 836 C 264									
IREDELL	MOORESVILLE	C-5153 EX	MAGNOLIA AVENUE-FIELDSTONE NEIGHBORHOOD IN MOORESVILLE. CONSTRUCT SIDEWALK NETWORK.		799		METRICTION											
ROADS	SIDE ENVIRONMENTAL PRO 1-77	DJECTS (RES K-4908 TRN	IT AREA)  I-77, NEW REST AREA PAIR ON NEW LOCATION TO REPLACE TWO EXISTING PAIRS. ONE IN IREDELL COUNTY (LAKE NORMAN) AND THE OTHER AT THE IREDELL YADKIN COUNTY LINE. TO IMPROVE SPACING AND REDUCE MAINTENANCE COS		18350		ONSTRUCTION  C 8550	C 8550										
						RIGHT OF	WAY IN PROGRES	s					_					
<b>RURAL</b> LINCOLN	<u>- PROJECTS</u> NC 16 BUSINESS	R-5712 REG	INTERSECTION OF NC 16 BUSINESS AND SF 1439 (UNITY CHURCH ROAD)/SR 1387 (TRIANGLE CIRCLE). ADD TURN LANES.	₹	930	T T						R 180		C 750				
LINCOLN	NC 73	R-5710 REG	INTERSECTION OF NC 73 AND NC 16 BUSINESS. INTERSECTION IMPROVEMENTS	i.	930	T T							R 180		C 750			
						PLANNING	/ENVIRONMENTAL	DOCUMENT TO BE	COMPLETED UN	DER PROJECT R-	5721							

# TYPE OF WORK / ESTIMATED COST IN THOUSANDS / PROJECT BREAKS

					TOTAL							TYPE OF	WORK / ESTIMA	TED COST	IN THOUS	INDS / PROJEC	T BREAKS				
		ID			PROJ COST				ST	ATE TRANS	PORTATIO	ON PROGRAN	1			DE	VELOPMENTAL	PROGRAM	1		UNFUNDED
COUNTY	ROUTE/CITY	NUMBER	R LOCATION / DESCRIPTION	LENGTH		(THOU) FUNDS	FY 2015	FY 2016	6 FY 2	017	FY 2018	FY 201	9 FY 202	0 _	FY 2021	FY 2022	FY 2023	FY	2024	FY 2025	FUTURE YEAR
RURAL LINCOLN	PROJECTS NC 73	R-5721	NC 16 BUSINESS IN LINCOLN COUNTY TO SR	<b>Q</b> 1	64430	т			<del></del>	1 1		1 1			R 5500 A				1 1		1
MECKLENBURG	NC 73	K-3/21	5544 (WEST CATAWBA AVENUE) IN	7.1	04430	T								##	U 2600 A						
			MECKLENBURG COUNTY. WIDEN TO MULTI- LANES.			T T		<del>    -   -   -   -   -   -   -   -   -  </del>	+++			++		┼┤├		R 3600 E	3	C	9050 A	C 9050 A	C 18100 A
						T										U 430 E					
						T				(DEATTIES 54				┷	1 1			C 10	6100 B		1
							NC 16 BUSINESS VANCE ROAD EX					ATAWBA AVEN	UE).								
CATAWBA	NC 150	R-2307	RELOCATED NC 16 (TIP PROJECT R-2206) TO	13.6	204270	1920 STP				1 1	· 	T I	<u>,</u>	<del></del>				<del>-                                      </del>	- T	R 15300 A	R 15300 A
IREDELL		2007	I-77. WIDEN TO MULTI-LANES.	10.0	201270	STP															M 650 A
LINCOLN						STP STP			R 8	000 B		++-		╁┤┟		++-+		++		+-+	C 67000 A
						STP				600 B											
						STP	DEL OCATED NO	L (TID DDO IFO	T D 2204) TO C	D 1002 (UAD)	/FL DOAD)	C 22625	B C 22625	olb [	C 22625 B	C 22625 E	3				] [
							RELOCATED NC SR 1902 (HARVEL					JNTY									
						PLANNING/	/DESIGN IN PROGI	RESS - COORDI	NATE WITH PR	OJECT I-5717											
	AL BRIDGE PROJECTS														_1 .						- <del> </del>
LINCOLN	NC 150	B-5850	REPLACE BRIDGE NO. 44 OVER RELIEF.		1980	HFB HFB	+		<del>                                     </del>	++	$\vdash$	+ + -	<del>                                     </del>	++	R 180	C 1800	++-	+	++	+++	┨┞┼┼
		HF						1 1				•			•	•					<u> </u>
LINCOLN	NC 182	B-4571	REPLACE BRIDGE NO. 7 OVER INDIAN CREEK.		3856	6 HFB HFB						R 350	C 3500							$\blacksquare$	
		HF	CREEN.			нгв							C 3500	<u> </u>					<u> </u>		1
LINCOLN	SR 1008	B-4176	REPLACE BRIDGE NO. 118 OVER CLARK		3231	3231															_
	(NORTH GROVE STREET)		CREEK.																		
		DIV					NOTELIATION														
LINCOLN	SR 1168	B-5853	REPLACE BRIDGE NO. 71 OVER INDIAN		2420	HFB	NSTRUCTION							т	R 220			<del> </del>		$\overline{}$	1 — —
	(JOHNSTOWN ROAD)		CREEK.			HFB										C 2200					
		HF																			
LINCOLN	SR 1314	B-5155	REPLACE BRIDGE NO. 37 OVER HOYLE CREEK.		1122	1122															
	(LOW BRIDGE/WILL SCHRONCE)																				
	,	DIV																			
							NOTELIATION														
ALEXANDER	VARIOUS	BD-5112	DIVISION 12 PURCHASE ORDER CONTRACT		18735	16735 STPOFF	NSTRUCTION R 200		<del> </del>			11						<del>-                                    </del>		$\overline{}$	1 <del></del>
CATAWBA			BRIDGE REPLACEMENT PROJECTS AT SELECTED LOCATIONS.				C 1800														
CLEVELAND			SELECTED LOCATIONS.																		
GASTON IREDELL																					
LINCOLN																					
		DIV																			
						PART UNDE	ER CONSTRUCTIO	N - BRIDGE PU	RCHASE ORDE	R CONTRACT	(BPOC)										
<u>MITIGA</u> ALEXANDER	TION PROJECTS VARIOUS	FF-4012	ECOSYSTEM ENHANCEMENT PROGRAM FOR		14330	14330															
CATAWBA	VAINIOUS	LL-471Z	DIVISION 12 PROJECT MITIGATION.		17330	ITJJU															
CLEVELAND																					
GASTON IREDELL																					
LINCOLN																					
						IN DDAADE	-00														
HAZAR	D ELIMINATION PROJECTS					IN PROGRE	200														_
LINCOLN	NC 27		EAST OF NC 150 TO SR 1354. WIDEN TO		2980	2980															
			PROVIDE CONTINUOUS LEFT TURN LANE.			UNDED 001	NCTDUCTION														
						UNDER CO	NSTRUCTION														_
DIV - Division	Category FX - Fx	ampt Cata	noru/														COST AND	CCHEDIII	EC ADE D	DELIMINIADY	AND SUBJECT T

DIV - Division Category EX - Exempt Category
HF - State Dollars (Non STI) REG - Regional Category
SW - Statewide Category TRN - Transition Project

						PRIOR					THE OF WO	(IC) ESTIMATIES C	7031 IIV 111003/II	1D371 ROJEO1	DILLING			
		ID				YEARS COST			STATE TR	PANSPORTATIO	V PROGRAM			DEVE	LOPMENTAL PR	POGRAM		UNFUNDED
COUNTY	ROUTE/CITY	NUMBER	LOCATION / DESCRIPTION	LENGTH		(THOU) FUNDS	FY 2015	FY 2016	FY 2017	FY 2018	FY 2019	FY 2020	FY 2021	FY 2022	FY 2023	FY 2024	FY 2025	FUTURE YEARS
HAZAR	D ELIMINATION PROJECTS							1										
ALEXANDER CATAWBA CLEVELAND GASTON IREDELL LINCOLN	VARIOUS	W-5212	DIVISION 12 RUMBLE STRIPS, GUARDRAIL, SAFETY AND LIGHTING IMPROVEMENTS AT SELECTED LOCATIONS.		4445	4445												
						DIVISION P	URCHASE ORDER	CONTRACT (DPOC	- IN PROGRESS									
	STION MITIGATION PROJEC																	
CABARRUS GASTON IREDELL LINCOLN MECKLENBURG ROWAN UNION	CHARLOTTE	C-5536	MECKLENBURG COUNTY AIR QUALITY - GRADE (GRANTS TO REPLACE AGING DIESEL ENGINS). REPLACE, REPOWER OR RETROFIT AGING DIESEL VEHICLES AND EQUIPMENT.		500	500												
		EX																
						IN PROGRE	SS											
LINCOLN	LINCOLNTON	C-5149 EX	CLONINGER RAIL TRAIL EXTENSION IN LINCOLNTON.		287	287 UNDER CO	NSTRUCTION											
LINCOLN	LINCOLNTON	C-5532	GENERAL BOULEVARD-MAIN STREET PEDESTRIAN IMPROVEMENTS IN LINCOLNTON. CONSTRUCT HIGH VISIBILITY CROSSWALKS, PEDESTRIAN REFUGE ISLANDS AND INSTALL COUNTDOWN TIMERS.	(	582	CMAQ	PE 70 PE 18	R 20 R 5	C 375 C 94									



#### (1) FUNDING CATEGORY

**DIV** - Division

**HF** - State Dollars (Non-STI)

**REG** - Regional

SW - Statewide

# (2) FUNDING SOURCES KEY

C - City L - Local CMAQ - Congestion Mitigation

**DP** - Discretionary or Demonstration FBUS - Capital Program - Bus Earmark (5309)

FED - Federal Rail Funds

FEPD - Elderly and Persons with Disablity (5310)

FF - Federal Ferry

FLAP - Federal Lands Access Program

FMOD - Fixed Guideway Modifications

FMPL - Metropolitan Planning (5303)

FNF - New Freedom Program

FNS - New Starts - Capital (5309)

FNU - Non Urbanized Area Formula Program (5311)

FSPR - State Planning and Research

FUZ - Urbanized Area Formula Program (5307)

HP - Federal-Aid High Priority

JARC - Job Assistance and Reverse Commute (3037)

O - Other

RR - Rail-Highway Safety

RTAP - Rural Transit Assistance Program

S - State

S (M) - State Match

**SMAP** - Operating Assistance and State Maintenance

SRTS - Safe Routes to School

STAT - State

STHSR - Stimulus High Speed Rail

STPDA - Surface Transportation Program - Direct Attributable

**STPE -** Surface Transportation Program, Enhancements

**STPEB -** Surface Transportation Program, Enhancements (Bike)

T - State Highway Trust Funds

T2001 - State Rail Funds

TAP - Transportation Alternatives Program

TIGER DISC - TIGER Discretionary Grants

#### (3) WORK TYPE (ACTIVITY)

A - Acquisition

AD - Administrative

C - Construction

CP - Capital

I - Impementation

O - Operations

Oc - OPS Funded Capital

PE - Preliminary Engineering

PL - Planning / Design R - Right-of-Way

					TOTAL	PRIOR				TYPE OF WO	RK / ESTIMATED	COST IN THOUSA	NDS / PROJECT I	BREAKS			
		ID			PROJ COST	YEARS		STATE T	RANSPORTATIO	ON PROGRAM			DEVE	LOPMENTAL PR	POGRAM		UNFUNDED
COUNTY	ROUTE/CITY	NUMBER	R LOCATION / DESCRIPTION	LENGTH		(THOU) FUNDS FY 2015	FY 2016	FY 2017	FY 2018	FY 2019	FY 2020	FY 2021	FY 2022	FY 2023	FY 2024	FY 2025	FUTURE YEARS
BICYCI	LE AND PEDESTRIAN PROJEC	<u>ΓS</u>															
ALEXANDER	VARIOUS	U-5546	GREATER HICKORY MPO TRANSPORTATION ALTERNATIVES (TA) PROGRAM.	N	3575	TAP R 60 L R 15	R 20	R 20	R 20	R 20	R 20	R 20	R 20	R 20	R 20	R 20	
BURKE CALDWELL			ALTERNATIVES (TA) PROGRAW.			TAP C 600	C 200	C 200	C 200	C 200	C 200	C 200	C 200	C 200	C 200	C 200	
CATAWBA						L C 150	C 50	C 50	C 50	C 50	C 50	C 50	C 50	C 50	C 50	C 50	
		DIV															
PUBLIC	TRANSPORTATION PROJECT	s															
ALEXANDER	WESTERN PIEDMONT		CAPITAL		339	FNU CP 271											
BURKE	REGIONAL TRANSPORTATION					L CP 34 S CP 34	+	++-+				<del>│                                    </del>	++-+		++-+		<b>│                                    </b>
CALDWELL CATAWBA						3 [07] 34]	<del>                                     </del>		<del></del>			!			<del></del>		,
CATAWDA		HF															
AL EVANDED	WESTERN DIEDMONT	TA /F01	REPLACEMENT VAN		908	402 FNU CP 46	CP 138	1 1 1	CP 92	CP 46	CP 46	CP 46	CP 46	CP 46	<del>                                      </del>	1 1 1	
ALEXANDER BURKE	WESTERN PIEDMONT REGIONAL TRANSPORTATION	TA-6501	REPLACEMENT VAN		908	402 FNO   CP  40	CP 130		CP 92	CP 40	CP 40	CP 40	CP 40	CP 40			
CALDWELL	REGIONAL HUMOT ORTANIO																
CATAWBA																	
		HF															
ALEXANDER	WESTERN PIEDMONT	TG-4774			738	238 FUZ CP 100	CP 50	CP 50	CP 50	CP 50	CP 50	CP 50	CP 50	CP 50			
BURKE	REGIONAL TRANSPORTATION		BENCHES, SHOP EQUIPMENT, SPARE PARTS, ENGINES, FAREBOX, SERVICE														
CALDWELL CATAWBA			VEHICLES, ETC														
0111111211		HF															
ALEXANDER	WESTERN PIEDMONT	TG-6159			392	192 FNU CP 40	CP 20	CP 20	CP 20	CP 20	CP 20	CP 20	CP 20	CP 20			
BURKE	REGIONAL TRANSPORTATION		BENCHES, SHOP EQUIPMENT, SPARE PARTS, ENGINES, FAREBOX, SERVICE														
CALDWELL CATAWBA			VEHICLES, ETC														
CATAWDA		HF															
ALEXANDER	WESTERN PIEDMONT	TG-4774	A PREVENTIVE MAINTENANCE		5925	925 FUZ Oc 1000	Oc 500	Oc 500	Oc 500	Oc 500	Oc 500	Oc 500	Oc 500	Oc 500			
BURKE	REGIONAL TRANSPORTATION																
CALDWELL																	
CATAWBA		HF															
							10 CTID 14 b D	OT :- March 2012									
ALEXANDER	WESTERN PIEDMONT	TG-61424	A ROUTINE CAPITAL - SERVICE VEHICLE		121	see amendment #2 to 2012-20	CP 39	OT IN March 2012				CP 39	<del>                                      </del>				
BURKE	REGIONAL TRANSPORTATION	10-01427	NOOTINE OALTIAL SERVICE VEHICLE		121	45 1.110	0. 0.		1 1	1 1	1 1	9.1		1 1	1 1		J [
CALDWELL																	
CATAWBA		ш															
		HF															
ALEXANDER	WESTERN PIEDMONT	TG-4774E	OPERATING ASSISTANCE - ADA PARATRANSIT SERVICE		1463	353 FUZ Oc 222	Oc 111	Oc 111	Oc 111	Oc 111	Oc 111	Oc 111	Oc 111	Oc 111			
BURKE CALDWELL	REGIONAL TRANSPORTATION		I ARATRANSII SERVICE														
CALDWELL																	
		HF															
						see amendment #2 to 2012-20	18 STIP apv'd by B	OT in March 2012									
ALEXANDER	WESTERN PIEDMONT	TK-5181	ADMINISTRATION		4976	1426 FNU O 710	O 355	O 355	O 355	O 355	O 355	O 355	O 355	O 355			
BURKE	REGIONAL TRANSPORTATION					FNU											
CALDWELL CATAWBA																	
CATAWDA		HF															
AL EVANDED	WESTERN DISPAGNIT		ODEDATING ACCICTANCE NON-LIDGAN		2/20	798 JARC 0 368	O 184	O 184	0 184	0 184	0 184	0 184	0 184	0 184	<del></del>	<del> </del>	· ——
ALEXANDER BURKE	WESTERN PIEDMONT REGIONAL TRANSPORTATION	1 IVI-6 1U8	OPERATING ASSISTANCE - NON-URBAN		2638	1906 O 308	U 184	U 184	U 184	U 184	U 184	U 184	U 184	U 184	1 1		
CALDWELL	ALGIGINE HARIOI ON IATIOI																
CATAWBA																	
		HF															
						_											

					TOTAL						TIFE OF W	UKK / ESTIMATED	JOST IN THOUSA	ND3 / FROJECT	DILLANS			
		ID			PROJ COST	YEARS COST			STATE	TRANSPORTATIO	ON PROGRAM			DEV	ELOPMENTAL PR	ROGRAM		UNFUNDED
COUNTY	ROUTE/CITY	NUMBER	LOCATION / DESCRIPTION	LENGTH		(THOU) FUNDS	FY 2015	FY 2016	FY 2017	FY 2018	FY 2019	FY 2020	FY 2021	FY 2022	FY 2023	FY 2024	FY 2025	FUTURE YEARS
PUBLIC	TRANSPORTATION PROJECT	TS																
ALEXANDER BURKE CALDWELL CATAWBA	TRANSPORTATION ADMIN.		REPLACEMENT - LIGHT TRANSIT VEHICLE		2934	634 FNU	CP 460	CP 230	CP 230	CP 230	CP 230	CP 230	CP 230	CP 230	CP 230			
		HF																. ———
ALEXANDER BURKE CALDWELL CATAWBA	WESTERN PIEDMONT REGIONAL TRANSPORTATION	TA-4928 HF	EXPANSION BUS		1086	FUZ	CP 362			CP 362			CP 362					
ALEXANDER	WESTERN PIEDMONT		REPLACEMENT VAN		812	164 FUZ	CP 108		CP 108	<del>                                     </del>	<del></del>	CP 108	CP 108	CP 108	CP 108	<del>                                     </del>	<del></del>	
BURKE CALDWELL CATAWBA	REGIONAL TRANSPORTATION		REPLACEMENT VAN		812	164 <u>  FUZ</u>	CP 1081		[CP] 108]			[CP] 108]	[CP] 108]	[CP] 108]	[CP] 108]			
		HF																. <u></u>
ALEXANDER BURKE CALDWELL CATAWBA	WESTERN PIEDMONT REGIONAL TRANSPORTATION		REPLACEMENT BUS		1434	157 FUZ	CP 557	CP 180		CP 180		CP 180		CP 180				
		HF																
							2012-2018 BOT app	oroval										
ALEXANDER BURKE CALDWELL CATAWBA	WESTERN PIEDMONT REGIONAL TRANSPORTATION		EXPANSION - LIGHT TRANSIT VEHICLE - CMAQ APP#HU5		122	CMAQ	CP 122				1111			11 1				
		HF																
ALEXANDER BURKE CALDWELL CATAWBA	WESTERN PIEDMONT REGIONAL TRANSPORTATION	TN-6109 HF	OPERATING ASSISTANCE - SMALL-URBAN		390	90 FNF	0 60	O 30	O 30	O 30	O 30	0 30	0 30	O 30	O 30			
														1 -11				
ALEXANDER BURKE CALDWELL CATAWBA	WESTERN PIEDMONT REGIONAL TRANSPORTATION	TO-4733	OPERATING ASSISTANCE		26830		O 4964 O 408	O 2796 O 204	O 2796 O 204	O 2796 O 204	O 1046 O 204	0 1046 0 204	O 1046 O 204	O 1000 O 204	O 1046 O 204			
		•••					1 110 . 6 0040 00	40 CTID DOT	1.1. 1.0040									
ALEXANDER BURKE CALDWELL CATAWBA	WESTERN PIEDMONT REGIONAL TRANSPORTATION	TO-6109	OPERATING ASSISTANCE		2586		ment #2 of 2012-20 O 392	0 196	O 196	0 196	0 196	0 196	0 196	0 196	0 196			
		HF																
ALEXANDER BURKE CALDWELL CATAWBA	WESTERN PIEDMONT COUNCILOF GOVERNMENTS	TP-5106	PLANNING ASSISTANCE - 5303		553	157 FMPL	CP 84	CP 42	CP 42	CP 42	CP 42	CP 42	CP 34	CP 34	CP 34			
		HF																
ALEXANDER BURKE CALDWELL CATAWBA	WESTERN PIEDMONT REGIONAL TRANSPORTATION	TP-4733A HF	PLANNING ASSISTANCE		2281	811 FUZ	CP 420	CP 210	CP 210	CP 210	CP 210	CP 210						

					TOTAL							TIFLOF	WURK/ESIII	WATEDC	UST IN THOUSE	INDS / PROJEC	I DREAKS			
		ID			PROJ COST	YEARS				STATE	<i>RANSPORTA</i>	TION PROGRAI	И			DE	VELOPMENTAL P	ROGRAM		UNFUNDED
COUNTY	ROUTE/CITY	NUMBER	R LOCATION / DESCRIPTION	LENGTH		(THOU) FUNDS	FY 2015	FY	2016	FY 2017	FY 2018	FY 201	19 FY 2	2020	FY 2021	FY 2022	FY 2023	FY 2024	FY 2025	FUTURE YEARS
PUBLI	C TRANSPORTATION PROJEC	TS																		
ALEXANDER	WESTERN PIEDMONT		PLANNING ASSISTANCE		681	331 FUZ	CP 100	CP	50	CP 50	CP 50	CP 5	0 CP	50						
BURKE CALDWELL	REGIONAL TRANSPORTATION																			
CALDWELL																				
		HF																		
ALEXANDER	WESTERN PIEDMONT	TQ-6503	PREVENTIVE MAINTENANCE - PARATRANSIT	Γ	137	33 FEPD	Oc 22	Ос	11	Oc 11	Oc 11	Oc 1	1 Oc	11	Oc 9	Oc 9	Oc 9			
BURKE	REGIONAL TRANSPORTATION					<u> </u>			•											<u> </u>
CALDWELL																				
CATAWBA		HF																		
	WESTERN RIEDMONT					007 FEDD 1	0 400		(0)		1 01 70			(0)				<del></del>		· <del></del>
ALEXANDER BURKE	WESTERN PIEDMONT REGIONAL TRANSPORTATION	TQ-6507	OPERATING ASSISTANCE - ELDERLY AND DISABLED PERSONS		792	207 FEPD	0 138	0	69	O 69	0 69	0 6	9 0	69	O 34	0 34	0 34			
CALDWELL	REGIONAL TRANSFORTATION																			
CATAWBA																				
		HF																		
ALEXANDER	WESTERN PIEDMONT	TS-5128	SAFETY & SECURITY		279	107 FUZ	CP 54	CP	24	CP 24	CP 23	CP 2	3 CP	24						
BURKE CALDWELL	REGIONAL TRANSPORTATION																			
CATAWBA																				
		HF																		
AVIATI	ION PROJECTS																			
CATAWBA	HICKORY REGIONAL	AV-5752	LAND ACQUISITION AND OBSTRUCTION		600	T									R 540					
	AIRPORT (HKY)	DIV	REMOVAL.			0									R 60					
CATAWBA	HICKORY REGIONAL	AV-5741	600 FEET EXTENSION OF RUNWAY 6 - PHASI	<u> </u>	3844	т	<del></del> -	П		C 3460	<del></del>		<del></del>	_			<del></del>	<u> </u>	<del></del>	i <del></del> -
CATAWDA	AIRPORT (HKY)	AV-3/41	I AND II.	_	3044	0				C 384										
		DIV																		
	LE AND PEDESTRIAN PROJEC	CTS																		
ALEXANDER	VARIOUS	U-5546	GREATER HICKORY MPO TRANSPORTATION ALTERNATIVES (TA) PROGRAM.	I	3575	TAP	R 60 R 15	R R	20	R 20	R 20	R 2	0 R	20	R 20	R 20	R 20	R 20	R 20	
BURKE CALDWELL			ALTERIATIVES (TAY I ROOK and			TAP	C 600	С	200	C 200	C 200	C 20	·	200	C 200	C 200	C 200	C 200	C 200	
CATAWBA						L	C 150	С	50	C 50	C 50	C 5	0 C	50	C 50	C 50	C 50	C 50	C 50	
		DIV																		
CATAWBA	1ST STREET	EB-5752		5.5	1966	TAP										PE 245				
			ROADWAY FROM 4-LANES TO 2-LANES AND ADD LANDSCAPED MEDIAN AND BICYCLE			L TAP										PE 61		C 1328	++-+	
			LANES.			L												C 332		
		DIV																		
					2/22	TAB							<del></del>				0 7/00		T 1 T	
CATAWBA	MAIN AVENUE GREENWAY	EB-5750	9TH STREET NW TO 7TH AVENUE NE IN HICKORY. CONSTRUCT GREENWAY WITH	1.2	9600	TAP L	+			<del>                                     </del>							C 7680 C 1920			
	ORELIWAI	DIV	PARK NODES AND BRIDGE SPANNING NC 127.						•											<u> </u>
			141.																	
	C TRANSPORTATION PROJEC	TS																		
CATAWBA	CATAWBA COUNTY DEPT	TQ-6175	OPERATING ASSISTANCE - PURCHASE OF SERVICE		500	FEPD	CP 400 CP 50			$\Box$				+		+	$\Box$		++-	$\parallel \parallel $
	SOCIAL SERVICES		SERVICE			S	CP 50													
		HF																		
CATAWBA	CATAWBA COUNTY DEPT	TQ-6808	CAPITAL PURCHASE OF SERVICE		150	FEPD		CP	120											
	SOCIAL SERVICES					L		CP	30											
		HF																		
												<del></del>	<del></del>		<del></del>	<del></del>		<del></del>		

DIVISION 12					TOTAL	PRIOR					TYP	E OF WORK	/ ESTIMATED	COST IN THOUS	NDS / PROJECT	BREAKS				
		ID				YEARS			STATE	E TRANSPOR	TATION PRO	GRAM			DEV	ELOPMENTAL I	PROGRAM			UNFUNDED
COUNTY	ROUTE/CITY	NUMBER	R LOCATION / DESCRIPTION	LENGTH		(THOU) FUND	S FY 2015	FY 2016	FY 2017	7 FY 20	)18 F	/ 2019	FY 2020	FY 2021	FY 2022	FY 2023	FY 202	4 FY 2	2025	FUTURE YEAR
PUBLIC CALDWELL CATAWBA LINCOLN MECKLENBURG WATAUGA	COACH AMERICA		INTERCITY BUS - BOONE TO CHARLOTTE		8823	2512 FNU	O 1543	O 596	O 596	0 5	96 O	596	O 596	O 596	O 596	O 596				
WATAUGA		HF																		
ALEXANDER BURKE CALDWELL CATAWBA	WESTERN PIEDMONT REGIONAL TRANSPORTATION	TA-6501	REPLACEMENT VAN		908	402 FNU	CP 46	CP 138		СР	92 CP	46 C	P 46	CP 46	CP 46	CP 46				
		HF						. ——												
ALEXANDER BURKE CALDWELL CATAWBA	WESTERN PIEDMONT REGIONAL TRANSPORTATION	TA-6556	CAPITAL		339	L S	CP 271 CP 34 CP 34													
		HF																		
ALEXANDER BURKE CALDWELL CATAWBA	WESTERN PIEDMONT REGIONAL TRANSPORTATION	TG-4774	ROUTINE CAPITAL - BUS STOP SHELTERS, BENCHES, SHOP EQUIPMENT, SPARE PARTS, ENGINES, FAREBOX, SERVICE VEHICLES, ETC		738	238 FUZ	CP 100	CP 50	CP 50	СР	50 CP	50 C	P 50	CP 50	CP 50	CP 50				
		HF																		
ALEXANDER BURKE CALDWELL	WESTERN PIEDMONT REGIONAL TRANSPORTATION	TG-6159	ROUTINE CAPITAL - BUS STOP SHELTERS, BENCHES, SHOP EQUIPMENT, SPARE PARTS, ENGINES, FAREBOX, SERVICE VEHICLES, ETC		392	192 FNU	CP 40	CP 20	CP 20	СР	20 CP	20 C	P 20	CP 20	CP 20	CP 20				
CATAWBA		HF																		
ALEXANDER BURKE CALDWELL CATAWBA	WESTERN PIEDMONT REGIONAL TRANSPORTATION	TG-4774 <i>F</i>	A PREVENTIVE MAINTENANCE		5925	925 FUZ	Oc 1000	Oc 500	Oc 500	Oc 5	00 Oc	500 C	oc 500	Oc 500	Oc 500	Oc 500				
		HF																		
ALEXANDER	WESTERN PIEDMONT	TC 41424	A ROUTINE CAPITAL - SERVICE VEHICLE		121		endment #2 to 2012-2	018 STIP apv'd by E	3OT in March 201	12				CP 39		<u> </u>		<del> </del>		
BURKE CALDWELL CATAWBA	REGIONAL TRANSPORTATION	1G-0142 <i>F</i>	A ROUTINE CAPITAL - SERVICE VERICLE		121	45 [110		OF 37				<u> </u>	1 1	GF 37		1 1 1		1 1 1		
		HF																		
ALEXANDER BURKE CALDWELL CATAWBA	WESTERN PIEDMONT REGIONAL TRANSPORTATION	TG-4774E	OPERATING ASSISTANCE - ADA PARATRANSIT SERVICE		1463	353 FUZ	Oc 222	Oc 1111	Oc 111	Oc 1	11 Oc	111 C	Oc 111	Oc 111	Oc 1111	Oc 111				
CATAWBA		HF																		
							endment #2 to 2012-2	018 STIP apv'd by E	3OT in March 201	12										
ALEXANDER BURKE CALDWELL	WESTERN PIEDMONT REGIONAL TRANSPORTATION	TK-5181	ADMINISTRATION		4976	1426 FNU FNU	0 710	O 355	O 355	0 3	55 O	355	0 355	O 355	O 355	0 355				
CATAWBA		HF																		
ALEXANDER BURKE CALDWELL	WESTERN PIEDMONT REGIONAL TRANSPORTATION	TM-6108	OPERATING ASSISTANCE - NON-URBAN		2638	798 JARC	O 368	O 184	O 184	0 1	84 O	184	O 184	O 184	0 184	0 184				
CATAWBA		HF																		

	DIVISION 12	•				TOTAL	DDI∩D					TYPE (	OF WORK / ES	TIMATED C	OST IN THOUS	ANDS / PRO	JECT BREA	AKS			
Main			ID			PROJ	YEARS			STATE 7	RANSPORTAT	TION PROGR	AM				DEVELOP	MENTAL PR	OGRAM		UNFUNDED
March   Marc			NUMBER	R LOCATION / DESCRIPTION	LENGTH			FY 2015	FY 2016	FY 2017	FY 2018	FY 2	019 F	Y 2020	FY 2021	FY 20	022	FY 2023	FY 2024	FY 2025	FUTURE YEARS
Marke   Mark				CAPITAL - REPLACEMENT VEHICLES		162	L	CP 16													
NOTICE OF THE PROPERTY OF THE			HF																		
Martin   M	BURKE CALDWELL	TRANSPORTATION ADMIN.		REPLACEMENT - LIGHT TRANSIT VEHICLE		2934	634 <u>FNU</u>	CP 460	CP 230	CP 230	CP 230	CP :	230 CP	230	CP 230	CP 2	230 CP	230			
ACCADICATE   ACCADICATION   ACCORDANCY   A	BURKE CALDWELL		TA-4927	REPLACEMENT BUS		1434	157 FUZ	CP 557	CP 180		CP 180		CP	180		CP 1	180				
MESTHER REMONET.  ALCOMORCE CAUSHILL  MESTHER REMONET.  ALCOMORCE CAUSHILL  MESTHER REMONET.  ALCOMORCE CAUSHILL  MESTHER REMONET.  MESTHE			***				see March	2012-2018 BOT ann	roval												
ALEYMANDER BURNER  RECORDAL TRANSPORTATION  167  167  168  168	BURKE CALDWELL			EXPANSION BUS		1086					CP 362				CP 362						
ALEXANDER BURKE CALAWBIA   MESTERN REDINORT REGIONAL TRANSPORTATION   TA-4928   EXPANSION : LIGHT TRANSIT VEHICLE   122   CMAQ   CP   122	BURKE CALDWELL			REPLACEMENT VAN		812	164 <b>FUZ</b>	CP 108		CP 108			CP	108	CP 108	CP 1	108 CP	108			
BURKE CALVWELL CATAWISHA PERMONT REGIONAL TRANSPORTATION CALVWELL CALVWE																					-,
ALEXANDER BURKE CATAWBA  WESTERN PIEDMONT REGIONAL TRANSPORTATION  WESTERN PIEDMONT REGIONAL TRANSPORTATION  WESTERN PIEDMONT REGIONAL TRANSPORTATION  HF  ALEXANDER WESTERN PIEDMONT REGIONAL TRANSPORTATION  WESTERN PIEDMONT REGIONAL TRANSPORTATION  HF  ALEXANDER WESTERN PIEDMONT REGIONAL TRANSPORTATION  WESTERN PIEDMONT TO 4-933 O PERATING ASSISTANCE  2586 626 FBU O 392 O 1966	BURKE CALDWELL					122	CMAQ	CP  122		1 1 1	1 1 1									11 1	J
BURKE CALDWELL CATAWBA  REGIONAL TRANSPORTATION  HF  ALEXANDER BURKE REGIONAL TRANSPORTATION  ALEXANDER REGIONAL TRANSPORTATION  CALDWELL CATAWBA  HF  ALEXANDER REGIONAL TRANSPORTATION  ALEXANDER REGIONAL TRANSPORTATION  CALDWELL CATAWBA  ALEXANDER REGIONAL TRANSPORTATION  ALEXANDER REGIONAL TRANSPORTATION	AL EVANDED	WEGTERN RIEDMONT		ODERATING ACCIOTANCE CMALL LIDRAN		200	oo ENE	0 (0	0 20			Lol	20   0	201	0 20	Lol	201 1 0	1 201		<del></del>	- <del></del>
RETERN PLEMONT   TO 4109   OPERATING ASSISTANCE   2586   626   FNU   O 392   O 196	BURKE CALDWELL			OPERATING ASSISTANCE - SMALL-URBAN		390	90 FINF	0  60	0 30	U  3U	<u> </u>	<u> </u>	30    0	30	0 30	0	30] [ 0	30	1 1 1	1 1 1	J [
BURKE CALDWELL CATAWBA  REGIONAL TRANSPORTATIO!  CATAWBA  REGIONAL TRANSPORTATIO!  CALDWELL CATAWBA  REGIONAL TRANSPORTATIO!  See amendment #2 of 2012-2018 STIP BOT appt March 2012  See amendment #2 of 2012-2018 STIP BOT appt March 2012  REGIONAL TRANSPORTATIO!  See amendment #2 of 2012-2018 STIP BOT appt March 2012  REGIONAL TRANSPORTATIO!  SEE AMENDER  REGIONAL TRANSPORTATIO!  SMAP 0 408 0 2796 0 2796 0 1046 0 10							[5111							10/1			l l o	1 40/1			<b>-</b>
ALEXANDER WESTERN PIEDMONT TO-4733 OPERATING ASSISTANCE  BURKE REGIONAL TRANSPORTATION  CALDWELL CATAWBA  HF  ALEXANDER WESTERN PIEDMONT TO-4733 OPERATING ASSISTANCE  See amendment #2 of 2012-2018 STIP BOT apvd March 2012  ALEXANDER COUNCILOF GOVERNMENTS  CATAWBA  O 2796 O 2796 O 2796 O 1046 O 1046 O 1046 O 1046 O 204 O 20	BURKE CALDWELL			OPERATING ASSISTANCE		2586	626 <u>[FNU ]</u>	0  392	0 1961	[ O] 196]	<u>  0  196 </u>	1 01	<u> 196]   O</u>	196	0 1961	<u> </u>	<u> 196]   O</u>	196	1 1 1	1 1 1	J [
HF    See amendment #2 of 2012-2018 STIP BOT apvd March 2012	BURKE CALDWELL			OPERATING ASSISTANCE		26830															
ALEXANDER WESTERN PIEDMONT TP-5106 PLANNING ASSISTANCE - 5303 553 157 FMPL CP 84 CP 42 CP 42 CP 42 CP 42 CP 42 CP 34 CP	CATAWBA		HF																		
CATAWBA	BURKE		TP-5106	PLANNING ASSISTANCE - 5303		553					CP 42	СР	42 CP	42	CP 34	СР	34 CP	34			
			HF																		_

					TOTAL	PRIOR							TYPE OF WO	ORK / ESTIMATEI	D COST	IN THOUSA	NDS / PROJ	ECT BREA	ıKS				
		ID			PROJ COST	YEARS				STATI	E TRANSPOR	RTATION	I PROGRAM				I	DEVELOPI	MENTAL PR	OGRAM			UNFUNDED
COUNTY	ROUTE/CITY	NUMBER	LOCATION / DESCRIPTION	LENGTH		(THOU) FUND	S FY 2015		FY 2016	FY 2017	FY 2	2018	FY 2019	FY 2020		FY 2021	FY 202	22	FY 2023	FY 2024	FY	2025	FUTURE YEARS
	TRANSPORTATION PROJECT						T T																
ALEXANDER BURKE CALDWELL CATAWBA	WESTERN PIEDMONT REGIONAL TRANSPORTATION	TP-4733A HF	PLANNING ASSISTANCE		2281	811 FUZ	CP   420	CI	210	CP  210	СР	210	CP 210	CP 210	_			<u>                                     </u>					
ALEXANDER	WESTERN PIEDMONT		PLANNING ASSISTANCE		681	331 FUZ	CP 100	CI	50	CP 50	СР	50	CP 50	CP 50	¬ г		11			П	11		
BURKE CALDWELL CATAWBA	REGIONAL TRANSPORTATION	HF																					
CATAWBA	WESTERN PIEDMONT REGIONAL TRANSPORTATION	TQ-7003 HF	SECTION 5310 PROGRAM ADMINISTRATION		22	FEPD		AI	22														
ALEXANDER BURKE CALDWELL CATAWBA	WESTERN PIEDMONT REGIONAL TRANSPORTATION	TQ-6503	PREVENTIVE MAINTENANCE - PARATRANSI	T	137	33 FEPD	Oc 22	O	c <u>11</u>	Oc 11	Oc	11	Oc 11	Oc 11	Od	9	Ос	9 Oc	9				
		HF																					
ALEXANDER BURKE CALDWELL CATAWBA	WESTERN PIEDMONT REGIONAL TRANSPORTATIOI	TQ-6507	OPERATING ASSISTANCE - ELDERLY AND DISABLED PERSONS		792	207 FEPD	0 138		69	0 69	0	69	O 69	0 69		34	0 3	4 0	34				
		HF																					
ALEXANDER BURKE CALDWELL CATAWBA	WESTERN PIEDMONT REGIONAL TRANSPORTATION		SAFETY & SECURITY		279	107 FUZ	CP 54	CI	24	CP 24	СР	23	CP 23	CP 24									
		HF																					
BICYCL CLEVELAND	E AND PEDESTRIAN PROJEC CLEVELAND COUNTY	TS EB-5546 EX	CONSTRUCT SEGMENT OF GATEWAY TRAIL FROM GALILEE CHURCH ROAD TO BETHLEHEM ROAD. FEDERAL AID NUMBER NC FLAP CLVND TRL(1)		620	FLAP L	C 496 C 124																
						PROJEC	CT TO BE ADMINI	ISTERED B	Y CLEVELAN	D COUNTY - FE	DERAL LAND	S ACCES	S PROGRAM (FL	_AP) PROJECT									
<u>PUBLIC</u> CLEVELAND	TRANSPORTATION PROJECT TRANSPORTATION ADMIN.		CAPITAL		452	FNU	CP 452																
CLEVELAND	TRANSPORTATION ADMIN.	TA-6290 HF	REPLACEMENT VAN																				
CLEVELAND	TRANSPORTATION ADMIN.	TK-6166 HF	ADMINISTRATION		4165	1175 FNU FNU	0 598		299	0 299	0	299	0 299	0 299	C	299	0 29	9 0	299				
BICYCL	E AND PEDESTRIAN PROJEC	TS																					
GASTON	US 29/74 (EAST FRANKLIN BOULEVARD)	EB-5701	SR 2200 (COX ROAD) TO CITY LIMITS. CONSTRUCT MISSING SIDEWALK ON NORTH SIDE.	1.5 H	490	SRTS L SRTS	PE 45 R 145		2 300														
		DIV																					
GASTON MECKLENBURG	NC 27 (EAST CHARLOTTE AVE)	EB-5749 DIV	NC 273 (HIGHLAND STREET) TO EAST BANK OF CATAWBA RIVER. IMPLEMENT ROAD DIET TO ACCOMMODATE CONSTRUCTION OF ON-STREET BIKE FACILITIES.	1.1	200	TAP L												C	160 40				
GASTON	NC 273 (SOUTH MAIN STREET)	EB-5746 DIV	SR 2044 (TUCKASEEGE ROAD) TO ROSE STREET. CONSTRUCT SIDEWALKS ON BOT SIDES OF ROAD.	1.3 H	610	TAP L											C 48						
-																							

DIVISION	2				TOTAL PRI	OR.				TYPE OF	WORK / ESTIMATED	COST II	N THOUSANI	DS / PROJECT B	BREAKS			
		ID			PROJ YEA	ARS		STATE T	RANSPORTATIO	ON PROGRAM	1	1		DEVEL	LOPMENTAL PR	POGRAM		UNFUNDED
COUNTY	ROUTE/CITY	NUMBER	LOCATION / DESCRIPTION	LENGTH	(THOU) (THO		FY 2016	FY 2017	FY 2018	FY 2019	FY 2020		FY 2021	FY 2022	FY 2023	FY 2024	FY 2025	FUTURE YEARS
GASTON BICYC	CLE AND PEDESTRIAN PROJE NC 274/BROAD STREET		EAST 4TH AVENUE TO NC 7 (LONG AVENUE). ADD BIKE FACILITIES, IMPROVE SIDEWALKS, AND MAKE BIKE/PEDESTRIAN IMPROVEMENTS TO INTERSECTIONS.	0.6	592	TAP L TAP L								PE 62 PE 15		C 412 C 103		
GASTON	NC 279 (NORTH NEW HOPE ROAD)	EB-5702	US 29/74 (EAST FRANKLIN BOULEVARD) TO NC 7 (EAST OZARK AVENUE). CONSTRUCT MISSING SIDEWALK ON ONE SIDE OF ROAD.		458	SRTS L SRTS	PE 53 R 55	C 350										
GASTON	NC 279 (SOUTH NEW HOPE ROAD)	EB-5743	SR 2200 (ARMSTRONG PARK ROAD) TO SR 1255 (EAST HUDSON BOULEVARD). CONSTRUCT MISSING SIDEWALKS ON BOTH SIDES OF ROAD, ADDRESS ADA COMPLIANCE OF EXISTING SIDEWALK, AND MAKE PEDESTRIAN IMPROVEMENTS TO INTERSECTIONS.		475	TAP L TAP L						PE PE			C 331 C 83			
GASTON	SR 1255 (HUDSON BLVD) SR 2466 (REDBUD DR)	EB-5745 DIV	SR 1255 (HUDSON BOULEVARD) FROM SR 2200 (GASTON DAY SCHOOL ROAD) TO SR 2466 (REDBUD DRIVE). SR 2466 (REDBUD DRIVE) FROM SR 1255 (HUDSON BOULEVARD) TO NC 279 (SOUTH NEW HOPE ROAD). CONSTRUCT MISSING SIDEWALK ON ONE SIDE.	1.2	330	TAP L L TAP L						PE PE		R 12	C 221 C 55			
GASTON	SR 2200 (COX ROAD)	EB-5706	I-85 TO COURT DRIVE. CONSTRUCT MISSING SIDEWALK ON BOTH SIDES.	G 0.6	361	SRTS L SRTS	PE 38	R 73	C 250									
GASTON	VARIOUS	EB-5713 DIV	CONSTRUCT PEDESTRIAN IMPROVEMENTS AT THE INTERSECTION OF WILKINSON BOULEVARD AND LAKEWOOD ROAD, WILKINSON BOULEVARD AND MARKET STREET, AND EIGHTH AVENUE AND MARKET STREET.		160	SRTS SRTS		PE 21	C 139									
GASTON	BEATY ROAD	EB-5748 DIV	SMITH STREET TO FERSTL AVENUE. CONSTRUCT SIDEWALK ON ONE SIDE.	0.3	319	TAP L TAP L						PE PE	8		C 222 C 55			
GASTON	BESSEMER CITY		12TH STREET, CHADWICK COURT TO KAISER ROAD AND YELLOW JACKET LANE/BESS TOWN ROAD, 12TH STREET TO 14TH STREET (NC 274). CONSTRUCT SIDEWALKS.		300	STPEB C 300												
GASTON	CRAMERTON	EB-5535 TRN	LAKEWOOD PARK TRAIL, LAKEWOOD PARK TO US 29/US 74. CONSTRUCT 10 FEET WIDE TRAIL.		760	STPEB C 760												
GASTON	GASTONIA	EB-5533 TRN	POSTON PARK TO SOUTH FORK RIVER GREENWAY. CONSTRUCT TRAIL.		875	STPEB C 875												
GASTON	GASTONIA	EB-5534 TRN	CATAWBA CREEK GREENWAY EXTENSION, FERGUSON PARK TO DOWNTOWN. CONSTRUCT GREENWAY.		410	STPEB C 410												
GASTON	HENDERSON STEET; MCARVER STREET; MOUNTAIN VIEW STREET	EB-5771	MCARVER STREET; MOUNTAIN VIEW SREET; MCARVER STREET TO GAIL AVENUE; HENDERSON STREET; SOUTH YORK ROAD. CONSTRUCT SIDEWALK ON ONE SIDE.	; 0.4	394	TAP L TAP L TAP								PE 40 PE 10		R 14	C 264 C 66	
GASTON	MOUNT HOLLY	EB-5114 TRN	MOUNT HOLLY RIVERFRONT GREENWAY.	1.7	800	STPEB C 640 S(M) C 160												

				TOTAL PRI					TYPE OF WO	ORK / ESTIMATED C	FED COST IN THOUSANDS / PROJECT BREAKS								
		ID			PROJ YEA COST CO	ARS IST		STATE TH	RANSPORTATION	I PROGRAM			DEVEL	DEVELOPMENTAL PROGRAM			UNFUNDED		
COUNTY	ROUTE/CITY	NUMBER	R LOCATION / DESCRIPTION	LENGTH	(THOU) (THO		FY 2016	FY 2017	FY 2018	FY 2019	FY 2020	FY 2021	FY 2022	FY 2023	FY 2024	FY 2025	FUTURE YEARS		
BICYCL GASTON	E AND PEDESTRIAN PROJEC SECOND AVENUE		SR 2278 (SOUTH MARIETTA STREET) TO SR 1131 (LINWOOD ROAD). CONSTRUCT BIKE FACILITIES AND MISSING SIDEWALK.	1.4	420	TAP L TAP L							PE 44 PE 11		C 292 C 73				
GASTON	SECOND AVENUE		SOUTH CHESTNUT STREET TO SOUTH BELVEDERE AVENUE. CONSTRUCT BIKE FACILITIES AND MISSING SIDEWALK.	0.3	195	TAP L L TAP L							PE 20 PE 5	R 6	C 131 C 33				
GASTON	SOUTH MARIETTA STREET/ HILLTOP DRIVE; GARDNER STREET	DIV EB-5768 DIV	DIXON CIRCLE; HILLTOP DRIVE TO GARDNER STREET; HUDSON BOULEVARD. CONSTRUCT MISSING SIDEWALK ON ONE SIDE.	0.5	336	TAP L L TAP L							PE 34 PE 8	R 17	C 222 C 55				
GASTON	WEST WALNUT AVENUE	EB-5769 DIV	WEST AIRLINE AVENUE TO NORTH FIRESTONE STREET. CONSTRUCT SIDEWALK.	0.5	242	TAP L TAP L L L L							PE 25 PE 6		R 6	C 164 C 41			
PUBLIC ANSON CABARRUS GASTON IREDELL LINCOLN MECKLENBURG ROWAN STANLY UNION	TRANSPORTATION PROJECT CENTRALINA COUNCIL OF GOVERNMENTS		MOBILITY MANAGEMENT		490	FEPD CP 400 L CP 40 S CP 50													
GASTON	GASTON COUNTY ACCESS		CAPITAL		815 3	53 FNU CP 462													
GASTON	GASTON COUNTY ACCESS	HF TK-6128 HF	ADMINISTRATION		3272 9	33 FNU O 467 FNU	0 234	O 234	0 234	O 234	0 234	0 234	0 234	0 234					
GASTON	GASTONIA TRANSIT		BUS REPLACEMENT (3 BUSES)		1225	FUZ CP 980 L CP 123 S CP 122													
GASTON	GASTONIA TRANSIT	TA-5137 HF	SUPERVISOR'S VEHICLE REPLACEMENT		20	FUZ L S				CP 16 CP 2 CP 2									
GASTON	GASTONIA TRANSIT	TA-5136 HF	ADA VAN REPLACEMENT (3 VANS)		160	FUZ CP 128 L CP 16 S CP 16													
GASTON	GASTONIA TRANSIT	TA-4926 HF	EXPANSION BUS		2984 5	00 FUZ CP 1242					CP 1242								

DIVISION 12				TOT/	AL PRIOR		TYPE OF WORK / ESTIMATED COST IN THOUSANDS / PROJECT BREAKS									
		ın		PRO	J YEARS		STATE TRANSPOF	RTATION PROGRAM			DEVE	LOPMENTAL PI	ROGRAM		UNFUNDED	
COUNTY	ROUTE/CITY	ID Number	R LOCATION / DESCRIPTION L		T COST U) (THOU) FUN	IDS FY 2015	FY 2016 FY 2017 FY 2	2018 FY 2019	FY 2020	FY 2021	FY 2022	FY 2023	FY 2024	FY 2025	FUTURE YEARS	
PUBLIC GASTON	TRANSPORTATION PROJE GASTONIA TRANSIT		FACILITY - PARK & RIDE - GASTON MULTIMODAL TRANSPORTATION CENTER	750	0 CMAC	Ω CP 750										
GASTON	GASTONIA TRANSIT	TD-5254 HF	FACILITY - PARK & RIDE - GASTON EXP BETWEEN BELMONT AND CHARLOTTE	750		mendment #1 to 2012-20 2 CP 500	118 STIP			ı						
GASTON	GASTONIA TRANSIT	TD-5270 HF	GASTONIA TRANSIT	34	4 FUZ	CP 275 CP 69										
GASTON	GASTONIA TRANSIT	TG-5117 HF	ROUTINE CAPITAL - BUS STOP SHELTERS, BENCHES, SHOP EQUIPMENT, SPARE PARTS, ENGINES, FAREBOX, SERVICE VEHICLES, ETC	375	1 708 FUZ	CP 601	CP 379 CP 383 CP	386 CP 390	CP 226	CP 226	CP 226	CP 226				
GASTON	GASTONIA TRANSIT	TG-5117A HF	A PREVENTIVE MAINTENANCE	637!	5 700 <u>FUZ</u>	OC 1125	OC 505 OC 510 OC	515 OC 520	OC 625	OC 625	OC 625	OC 625				
GASTON	GASTONIA TRANSIT	TG-5117B HF	B ADA SERVICE	6530		mendment #2 2012-2018 OC 754	STIP, March 2012 BOT apvd   OC   383   OC   1084   OC	390 OC 625	OC 625	OC 625	OC 625	OC 625				
GASTON	GASTONIA TRANSIT	TO-5142 HF	OPERATING ASSISTANCE	1667		O 2078 O 2078	O 1055 O 1065 O 1	1076   1076   1076   278   O 267	0 267	0 267	0 267	O 267				
GASTON	GASTONIA TRANSIT	TP-5115 HF	PLANNING ASSISTANCE	336	6 56 <u>FMPL</u>	. CP 56	CP 28 CP 28 CP	28 CP 28	CP 28	CP 28	CP 28	CP 28				
GASTON	GASTONIA TRANSIT	TS-5110 HF	SAFETY & SECURITY - MIN. 1% SET ASIDE	24:		per FY 2011 allocation:	S   CP 25   CP 26   CP	26 CP 25	CP 25	CP 20	CP 5	CP 2				
GASTON	CHARLOTTE AREA TRANSIT SYSTEM	TD-4704C	FACILITY - PARK & RIDE - CATS X85 CITY OF BELMONT (CMAQ APP GA-11)	1000	0 CMAC	Q CP 1000				1						
PASSEN	GER RAIL PROJECTS															
GASTON MECKLENBURG	PIEDMONT AND NORTHERN RAILROAD	P-5200	RAIL CORRIDOR BETWEEN GASTONIA AND MOUNT HOLLY INCLUDING THE BELMONT SPUR. REACTIVATION OF RAIL CORRIDOR.	847	TRN	C 240 EA C 60 EA C 240 EB C 60 EB A CROSSING SIGN B CROSSING SIGN C RAIL TRACK COT D BELMONT SPUR	AL CONSTRUCTION - COMPLETE //PAVEMENT MARKING INSTALLATION - COMPLE vSTRUCTION ENGINEERING OVERSIGHT - COMF									
	AND PEDESTRIAN PROJE		QUADLOTTE DEGICNAL TRANSPORTATION	4050	. TAD		R 100 R 100 R	100 R 100	R 100	R 100	R 100	R 100		R 100	· <del></del>	
IREDELL MECKLENBURG UNION	VARIOUS	U-5544 DIV	CHARLOTTE REGIONAL TRANSPORTATION PLANNING ORGANIZATION (CRTPO) TRANSPORTATION ALTERNATIVES (TA) PROGRAM.	1950	L TAP L	R 300 R 75 C 3300 C 825	R 25 R 25 R C 1100 C 1100 C 1	100         R         100           25         R         25           1100         C         1100           275         C         275		R 25 C 1100 C 275	R 25 C 1100 C 275	R 25 C 1100 C 275	R 100 R 25 C 1100 C 275	R 25 C 1100 C 275		
IREDELL	TROUTMAN	EB-5530 TRN	OLD MOUNTAIN ROAD, NORTH MAIN STREET TO SOUTH IREDELL HIGH SCHOOL IN TROUTMAN. CONSTRUCT SIDEWALK ON SOUTH SIDE OF ROAD.	480	0 STPE	B C 480										
IREDELL	TROUTMAN	EB-5532	SR 2551 (OLD MURDOCK ROAD) TO SR 2335 (MOOSE CLUB ROAD). CONSTRUCT 10 FEET	430	0 STPEE	B C 430										

# TYPE OF WORK / ESTIMATED COST IN THOUSANDS / PROJECT BREAKS

					TOTAL			TYPE OF WORK / ESTIMATED COST IN THOUSANDS / PROJECT BREAKS										UNFUNDED		
		ID			PROJ COST	YEARS COST		STATE TRANSPORTATION PROGRAM						DEVELOPMENTAL PROGRAM						
COUNTY	ROUTE/CITY	NUMBER	LOCATION / DESCRIPTION	LENGTH	(THOU) (	(THOU) FUNDS	FY 2015	FY 2016	FY 2017	FY 2018	FY 2019	FY 2020	FY 2	021	FY 2022	FY 2023	FY 2024	FY 2025	FUTURE YEARS	
	TRANSPORTATION PROJE					[==== ]														
ANSON CABARRUS GASTON IREDELL LINCOLN	CENTRALINA COUNCIL OF GOVERNMENTS	1Q-6171	MOBILITY MANAGEMENT		490	L (	CP 400 CP 40 CP 50													
MECKLENBURG ROWAN STANLY UNION		HF																		
IREDELL	IREDELL COUNTY	TA-6528	CAPITAL		207	L (	CP 165 CP 21 CP 21													
		HF											<u> </u>							
IREDELL	IREDELL COUNTY	TA-6128 HF	CAPITAL		730	244 FNU (	CP 486													
IREDELL	IREDELL COUNTY	TK-6136 HF	ADMINISTRATION		1300	780 FNU <i>F</i>	AD 520													
IREDELL	IREDELL COUNTY	TK-6179 HF	ADMINISTRATION		3120	520 FNU	O 520	0 260	O 260	0 260	0 260	O 260	0 2	60 O	260	O 260				
IREDELL	IREDELL COUNTY	TM-6152 HF	OPERATING		200		0 100 0 100													
IREDELL	IREDELL COUNTY		OPERATING ASSISTANCE		350		0 175 0 175													
IDEDELL	IDEDELL COUNTY	HF	ODEDATING		200	FEPD	O 100			<del></del>	<u> </u>									
IREDELL	IREDELL COUNTY	HF	OPERATING		200		0 100													
IREDELL	IREDELL COUNTY	TQ-6176 HF	OPERATING ASSISTANCE		250		0 125 0 125													
AVIATIO	ON PROJECTS																			
LINCOLN	LINCOLNTON-LINCOLN COUNTY AIRPORT (IPJ)	AV-5755 DIV	LAND ACQUISITION FOR RUNWAY 5 APPROACH.		176	T 0								R						
LINCOLN	LINCOLNTON-LINCOLN COUNTY AIRPORT (IPJ)		OBSTRUCTION REMOVAL IN RUNWAY 5 APPROACH.		295	T 0								66 29						
PUBLIC	TRANSPORTATION PROJECT																			
ANSON CABARRUS GASTON IREDELL	CENTRALINA COUNCIL OF GOVERNMENTS		MOBILITY MANAGEMENT		490	L (	CP 400 CP 40 CP 50													
LINCOLN MECKLENBURG ROWAN STANLY UNION		HF																		
CALDWELL CATAWBA LINCOLN MECKLENBURG	COACH AMERICA	TI-6101	INTERCITY BUS - BOONE TO CHARLOTTE		8823	2512 FNU	O 1543	O 596	O 596	O 596	0 596	O 596	O 5	96 O	596	O 596				
WATAUGA		HF																		

DIV - Division Category EX - Exempt Category
HF - State Dollars (Non STI)
SW - Statewide Category TRN - Transition Project

# **NON HIGHWAY PROGRAM**

DIVISION 12

			TOTAL PRIOR															
		ID		PROJ YEARS COST COST				STATE	TRANSPORTA	TION PRO	GRAM			UNFUNDED				
COUNTY	ROUTE/CITY	NUMBER	LOCATION / DESCRIPTION	LENGTH			FY 2016	FY 2017	FY 201	8 F	Y 2019	FY 2020	FY 2021	FY 2022	FY 2023	FY 2024	FY 2025	FUTURE YEARS
PUBL	IC TRANSPORTATION PROJEC	TS																
LINCOLN	LINCOLN COUNTY	TA-6112	CAPITAL		658 308 FNU CP 350													
		HF																
LINCOLN	LINCOLN COUNTY	TK-6141	ADMINISTRATION		3061 876 FNU O 433	<b>-</b>   [	0 219	0 219	0 219	0	219	0 219	0 219	0 219	0 219			
		HF			rno I I				<u> </u>		I	1 1 1	1					
LINCOLN	LINCOLN SENIOR SERVICES	TQ-9004	CAPITAL - PURCHASE OF SERVICE		50 FEPD CP 40													
					L CP 5	┩┡				+++		++-+	$H \rightarrow H$		++-+		++	
		HF			3  CF 3						<u> </u>	<u> </u>	J		1 1 1			