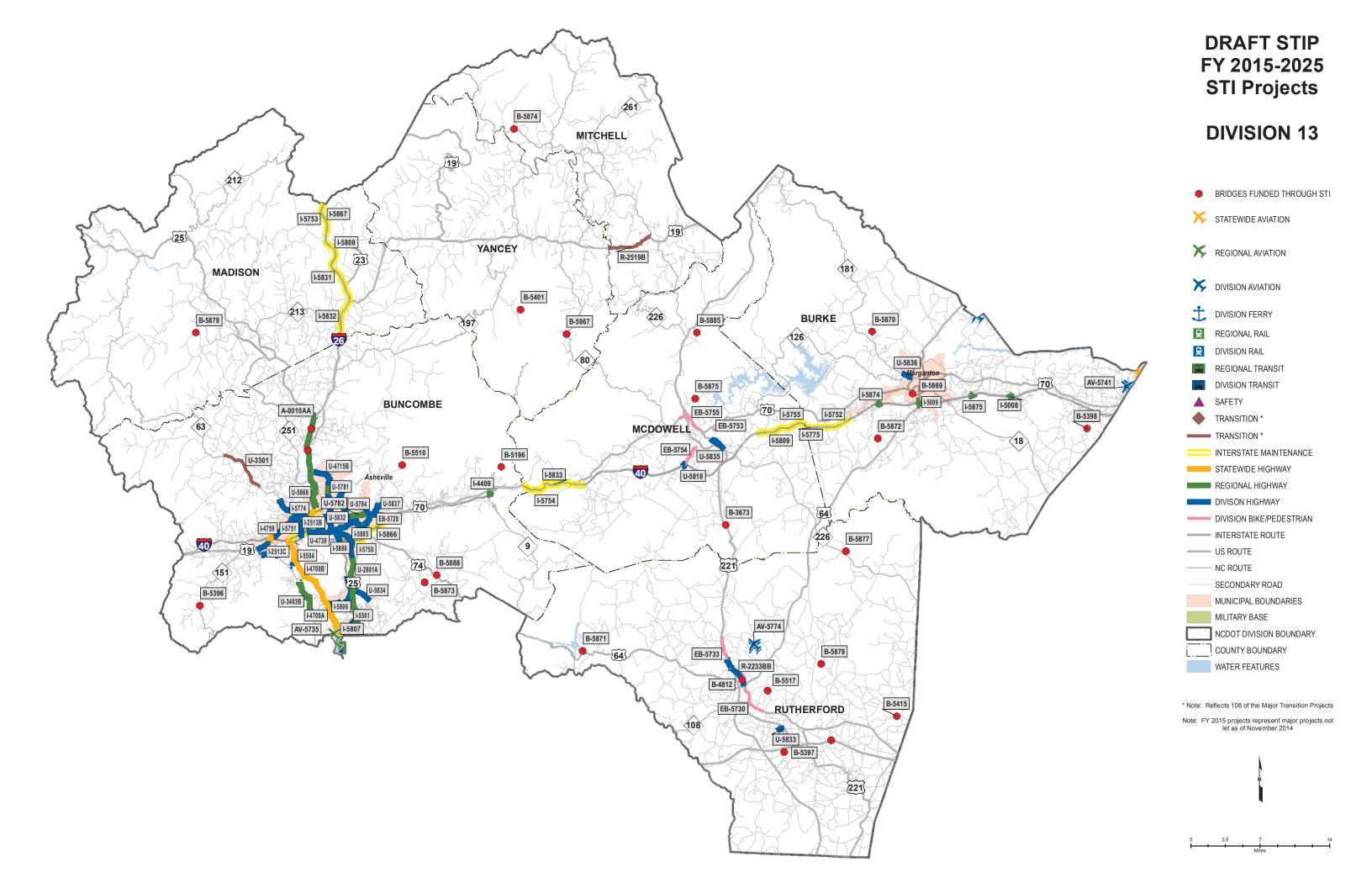


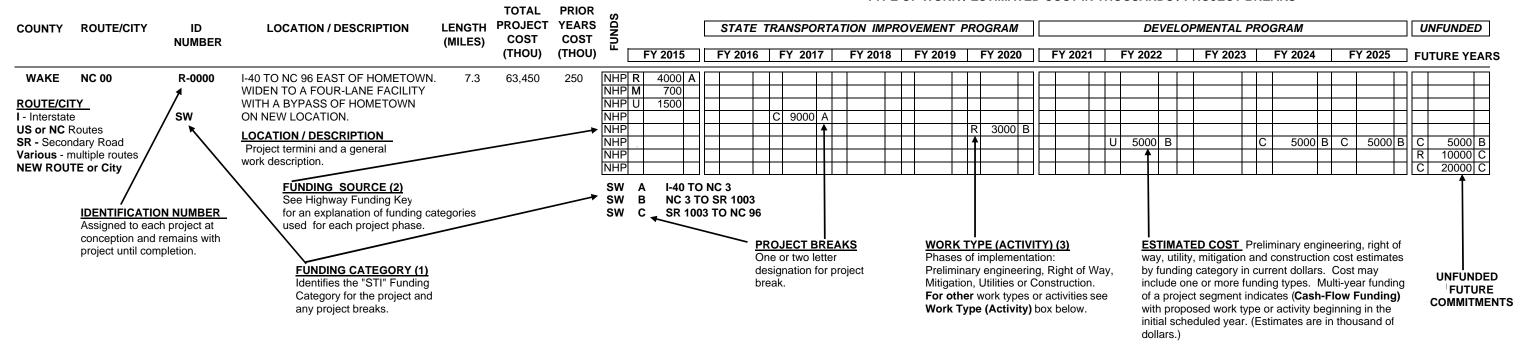
Division 13

Buncombe Burke Madison McDowell Mitchell Rutherford Yancey



DIVISION 00 HIGHWAY PROGRAM

TYPE OF WORK / ESTIMATED COST IN THOUSANDS / PROJECT BREAKS



(1) FUNDING CATEGORY

DIV - Division

EX - Exempt

HF - State Dollars (Non-STI)

REG - Regional

SW - Statewide

TRN -Transition Project FED - Federal Rail Funds FLPI - Federal Lands Program (Indian Reservation Roads)

HFB - Highway Fund Bridge Replacement Program

DP - Discretionary or Demonstration

HP - Federal-Aid High Priority

CMAQ - Congestion Mitigation

ER - Emergency Relief Funds

HRRR - High Risk Rural Roads

HSIP - Highway Safety Improvement Program

L - Local

NHP - National Highway Performance Program

(2) FUNDING KEY FOR HIGHWAY FUNDING SOURCES

APD - Appalachian Development **NHPB** - National Highway Performance Program (Bridge) BOND (R) - Revenue Bond

NHPIM - National Highway Performance Program (Interstate Maintenance)

O - Others

RR - Rail-Highway Safety

S (M) - State Match

SRTS - Safe Routes to School

STP - Surface Transportation Program

STPDA - Surface Transportation Program - Direct Attributable STPEB - Surface Transportation Program, Enhancements (Bike)

STPON - Surface Transportation Program Bridge (On System Bridge)

STPOFF -Surface Transportation Program (Off System Bridge)

T - State Highway Trust Funds

TAP - Transportation Alternatives Program

(3) WORK TYPE (ACTIVITY)

A - Acquisition

C - Construction

CG - Construction (GARVEE)

F - Feasibility Study

G - Grading and Structures

I - Implementation

L - Landscaping

M - Mitigation

O - Operations **P** - Paving

PE - Preliminary Engineering

R - Right of Way

RG - Right of Way (GARVEE)

S - Structure **U** - Utilities

					TOTAL	PRIOR				TYPE OF W	ORK / ESTIMATED CO	OST IN THOUSAN	IDS / PROJECT E	BREAKS			
		ID			PROJ COST			STATE 1	RANSPORTAT	ON PROGRAM			DEVE	LOPMENTAL PR	OGRAM		UNFUNDED
COUNTY	ROUTE/CITY	NUMBER	R LOCATION / DESCRIPTION	LENGTH		(THOU) FUNDS FY 2015	FY 2016	FY 2017	FY 2018	FY 2019	FY 2020	FY 2021	FY 2022	FY 2023	FY 2024	FY 2025	FUTURE YEARS
BUNCOMBE HENDERSON	ISTATE PROJECTS 1-26	1-4400	US 25 (EXIT 54) TO NC 280 (EXIT 40). WIDEN TO ADD ADDITIONAL LANES.	13.6	114941	2044 NHP	US 25 BUSINESS		R 1000 (C 31100 C						R 1000 A M 1260 A C 38768 A R 1000 B C 38769 B
BUNCOMBE	I-26	I-5005	MILE MARKER 37.1 IN BUNCOMBE COUNTY	16.2	205/1	PLANNING/DESIGN IN PROGR 25201 NHP CG 868 A	ESS CG 868 A	CG 868 A	ICG 84817	A CG 868 A				 		F 4 T	
HENDERSON	120	1-3003	TO SR 1783 (MILE MARKER 53.3) IN HENDERSON COUNTY. PAVEMENT REHABILITATION.	10.2	27341	TRN A MILEPOST 37.1 IN B MILEPOST 50.3 TC GARVEE BOND FUNDING \$7.9.	BUNCOMBE COUI SR 1783 (MILEPO	NTY TO MILEPOS [*] IST 53.3 - ASPHAL	T 50.3 (CONCRET) T SECTION) - CO	E SECTION) - COM MPLETE	PLETE						
BUNCOMBE HENDERSON	1-26	I-4700	NC 280 (EXIT 40) TO 1-40 AT ASHEVILLE. ADD ADDITIONAL LANES.	8.6	153570	1170 NHP NHP NHP NHP SW A NC 280 (EXIT 40) T SW B NC 146 - LONG SH	O NC 146 - LONG	SHOALS ROAD (E	R 1000 A	A	C 52600 A C 48900 B	C 48900 B					
						PLANNING/DESIGN IN PROGR	ESS										. <u></u>
BUNCOMBE	1-26	I-2513*	ASHEVILLE CONNECTOR, I-26 TO US 19/US 23/US 70. MULTI-LANE FREEWAY, PART ON NEW LOCATION.	4.7	468261	17461 NHP NHP NHP NHP NHP NHP NHP SW B NORTH OF I-26/I-40 SW C I-26/I-40/I-240 INTE	B (HAYWOOD ROA	•		R 1000 C			R 24750 B	C 26100 C	C 45125 B	C 45125 B	R 25300 A C 90100 A C 90250 B
BUNCOMBE	I-26	I-5501	I-26/NC 280 INTERCHANGE. RETROFIT		6624	PLANNING/DESIGN IN PROGR	ESS										
HENDERSON	1-20	TRN	EXISTING INTERCHANGE TO A DIVERGING DIAMOND CONFIGURATION.		0024	UNDER CONSTRUCTION											
BUNCOMBE	1-26	I-5504 SW	NC 191 (BREVARD ROAD). UPGRADE INTERCHANGE.		50872	500 NHP S(M) NHP S(M)	R 718 R 2400 C 2563 C 8600	R 718	R 718	R 718	R 718	R 718	R 718	R 718	R 718	R 718	R 1436 C 5126
BUNCOMBE	I-26	I-5807	0.3 MILE EAST OF NC 280 TO HENDERSON	0.6	800	PLANNING/DESIGN IN PROGR	ESS - DESIGN-BUI	LD PROJECT - GA	ARVEE BOND FUN	IDING: \$7 M RIGHT	OF WAY, \$25 M CONST	RUCTION; PAYBAC	CK FY 2016 - FY 202	7	 	 	
DUNCONDL	1-20	SW	COUNTY LINE. PAVEMENT REHABILITATION		000	<u> </u>		-1 1 - 1	1 000			- 1 - 1 -					· • • • • • • • • • • • • • • • • • • •
BUNCOMBE	I-26	I-5806 SW	0.2 MILE EAST OF NC 146 TO 1.2 MILES EAST OF SR 3495 (GLEEN BRIDGE DRIVE). PAVEMENT REHABILITATION.	2.9	4000	NHPIM			C 4000								
BUNCOMBE	1-40	FS-1513 <i>A</i>	NC 191 (BREVARD ROAD) - EXIT 47 TO SR 2838 (PORTERS COVE ROAD) - EXIT 55. WIDEN ROADWAY.	8.6		SCHEDULED FOR FEASIBILITY	/ STUDY										
BUNCOMBE	I-40	I-5886 DIV	US 25A (SWEETEN CREEK ROAD). CONSTRUCT INTERCHANGE IMPROVEMENTS.		15700	NHP NHP				R 2200		C 6750	C 6750				

ROUTE/CITY STATE PROJECTS 1-40	ID NUMBER		LENGTH	COST	YEARS						a= 1 = = = =											ΜΕΝΙΤΔΙ	. PROGR	PAM			UNFUNDED
I-40	NUMBER		LENGTH							3	SIAIE II	PANSPORT	ATION	PROGRAI	М					DE	VLLUF	IVILIVIAL	. i noon				ONI ONDED
1-40				(THOU)	(THOU) FU	JNDS	FY 2015		FY 2016	FY	/ 2017	FY 20)18	FY 201	19	FY 2020)	FY 2	021	FY 2022		FY 202	3	FY 2024	F	Y 2025	FUTURE YEARS
		IIC 3E (HENDEDCONVIII I E DOAD)		540	NHF	<u>ь</u> Г			1	<u> </u>		I RI A	40												1 1	ı	
I-40	DIV	US 25 (HENDERSONVILLE ROAD). CONSTRUCT INTERCHANGE IMPROVEMENTS.		540	NHF			<u> </u>				, K	40	C 50	00												
	I-5866 SW	0.2 MILE EAST OF US 25 TO 0.2 MILE EAST OF SR 2838 (PORTERS COVE RD). PAVEMENT REHABILITATION.	5	2300	NHF	PIM										C 2300											
1-40	I-4759 SW	I-40/SR 1228 (LIBERTY ROAD). CONVERT GRADE SEPARATION TO AN INTERCHANGE AND CONSTRUCT TWO LANE ROADWAY, US 19/US 23/NC 151 TO SR 1224 WITH PART ON NEW LOCATION.		41100	STP)												C 700	67	C 7066	C	7067					
					PLA	ANNING/DE	SIGN IN PRO	OGRESS																			
I-40	I-5750 SW	0.2 MILE EAST OF US 25 (HENDERSONVILLE ROAD) TO 0.2 MILE EAST OF SR 3075 (ONTEORA BOULEVARD). PAVEMENT REHABILITATION.	2	378	NHF	PIM			378																		
1-40	I-5607	MILEMARKER 50 TO MILEMARKER 55. PAVEMENT REHABILITATION.	5	9590	9590	DED GONG	TRUCTION																				
1-40	I-5109 TRN	HAYWOOD COUNTY LINE TO MILE MARKER 43 IN BUNCOMBE COUNTY. PAVEMENT REHABILITATION.	7	9658	5644 NHF	P CG	669	<u> </u>							59 C	CG 669											
1.40	I 5100	MILE MADVED 45 TO MILE DOST 50	5	7520				_							12 10	C 512			1 1			ı			- 1		
1-40	TRN	PAVEMENT REHABILITATION.	5	7339		•				, , , ,	•			•	•	56 512	<u> </u>	1 1	1 1		<u> </u>			<u> </u>	1 1		
I-240	I-5774 SW	1.5 MILES EAST OF SR 3556 (AMBOY ROAD) TO 0.1 MILE EAST OF I-26. PAVEMENT REHABILITATION.	1	4100																							
I-240	I-5608 SW	I-40/I-26 TO SR 1781 (BROADWAY STREET). PAVEMENT REHABILITATION.	5	6140																							
I-240	I-5751 SW	I-40 TO US 19 / US 23 / US 70. PAVEMENT REHABILITATION.	3	10000			TRUCTION		10000																		
SR 2500 (BLUE RIDGE ROAD)	I-4409 REG			5800				3 E															R	800			C 5000
FUTURE I-26	I-5321 SW	WEAVERVILLE CITY LIMITS TO US 23 BUSINESS. PAVEMENT REHABILITATION.	9.8	9600	200 NHF	PIM C	9400																				
PROJECTS I-26 (US 19/US 23)	A-0010*	SR 1781 (BROADWAY STREET) IN ASHEVILLE TO TENNESSEE STATE LINE AT SAMS GAP. MULTI-LANE FREEWAY, PART ON NEW LOCATION.	E 28.3	493926	NHF NHF NHF NHF	P P P P P P P P P P P P P P P P P P P	S 25 TO SR 2 R 2207 TO SC DUTH OF SR DRTH OF NC DRTH OF US	207 DUTH OF 2148 IN E 213 TO N 19 TO SE	SR 2148 BUNCOMBE NORTH OF U R 1318 (BIG	COUNTY T JS 19 - COI LAUREL R	TO NORTH MPLETE (OAD) AT L	OF NC 213 -	EEK - CO	OMPLETE	T SAMS C					C 22250	AA C	22250	AA C	22250 A	A C	22250 AA	R 500 AB C 72000 AB R 500 AC C 27000 AC
	I-40 I-40 I-40 I-40 I-240 I-240 I-240 SR 2500 (BLUE RIDGE ROAD) FUTURE I-26 PROJECTS	I-40 I-5750 SW I-40 I-5607 I-40 I-5109 TRN I-40 I-5108 TRN I-240 I-5774 SW I-240 I-5608 SW I-240 I-5751 SW SR 2500 I-4409 (BLUE RIDGE ROAD) REG FUTURE I-26 I-5321 SW PROJECTS	SW 19/US 23/NC 151 TO SR 1224 WITH PART ON NEW LOCATION.	GRADE SEPĂRATION TO AN ÎNTERCHANCE AND CONSTRUCT TWO LANE ROADWAY, US 19/US 23/NC 151 TO SR 1224 WITH PART ON NEW LOCATION. I-40	CRADE SEPÄRATION TO AN INTERCHANGE AND CONSTRUCT TWO LAND ROADWAY, US 19/US 23/NC 151 TO SR 1224 WITH PART ON NEW LOCATION.	SW 1908 SAND ON STRUCT TWO LANE ROADWAY US ST ST ST ST ST ST ST	STP STP	GRADE SEPARATION TO AN INTERCHANGE AND CONSTRUCT TWO CLARE ROADWAY, US SW 19/05/23/10/51 TO SR 1224 WITH PART ON NEW LOCATION. PLANNING/DESIGN IN PRI 140	GRADE SEPÁRATION TO AM INTERCHANCE AND CONSTRUCTIVO LANG READAWAY, US SW 199X 32MC 151 TO SR 1224 WITH PART ON NEW LOCATION. PLANNING DESIGN IN PROGRESS I-40	SN	GABAC SEPRATION TO AN INTERCHANCE AND CONTRUCT TWO LARE RODOMAYA US STP 1905 2390 15 TO SR 1224 WITH PART ON NEW UCCATTOR 1224 WITH PART ON NEW UCCATTOR 15 TO SR 1224 WITH PART ON NEW UCCATTOR	SW SW SW SW SW SW SW SW	SW MOS SEPARATION TO AN INTERCHANCE STP	GRADE SEPARATION TO AND PROCESSES STP	SAN SEPARATION TO AN INTERCHANGE SEPARATION S	GRADE SPRANTION TO AN INTERCHANGES SWITCH STOP ST	GRADE STAPAGION TO AN INTERCHANCE SITE	FOR CONTINUE TO AN INTERCRETATION OF THE PROPERTY OF THE PRO	Section Sect	Company Comp	GROUGE SEPARATION TO AN INTERCOLORED STORY STORY	Second Companies Second Comp	Solid Soli	Sept	GARDE SPRANTING DAY INTERCHOLOGY 1994	CARRES SPARATION TO A MATERIAL PROPERTY OF THE SECONDARY CONTRACTOR AND A CONTRACTOR AND	CARDIN SARABASINO SIN AMERICANICAL PROPERTY 10 SARABASINO SIN AMERIC

					TOTAL	PRIOR	TYPE OF WORK / ESTIMATED COST IN THOUSANDS / PROJECT BREAKS	
		ID				YEARS	STATE TRANSPORTATION PROGRAM DEVELOPMENTAL PROGRAM	UNFUNDED
COUNTY	ROUTE/CITY	NUMBER	R LOCATION / DESCRIPTION	LENGTH		(THOU) FUNDS FY 2015	FY 2016 FY 2017 FY 2018 FY 2019 FY 2020 FY 2021 FY 2022 FY 2023 FY 2024 FY 2025	FUTURE YEARS
RURAL BUNCOMBE HENDERSON	PROJECTS SR 2277/SR 3526 (OLD FANNING BRIDGE ROAD)	R-5524	CONSTRUCT IMPROVEMENTS TO OLD FANNING BRIDGE ROAD AND CONSTRUCT NEW ACCESS ROAD INTO FERNCLIFF INDUSTRIAL PARK.		2221	2181 T R 40 C		,
						B NC 280 TO SR 141 ¹ TRN C CONSTRUCT ROU	NAL UNDER CONSTRUCTION LD FANNING BRIDGE ROAD). RESURFACE AND ADD BIKE LANES UNDER CONSTRUCTION BOUT UNDER CONSTRUCTION CESS ROAD INTO FERNCLIFF INDUSTRIAL PARK UNDER CONSTRUCTION	
	PROJECTS							
BUNCOMBE	US 25 HENDERSONVILLE ROAD	U-5189 TRN	I-40 SOUTH TO NC 146 (LONG SHOALS ROAD). CONSTRUCT SIDEWALK AND CROSSING IMPROVEMENTS.		4125	STPDA C 3300 L C 825		, 🗔
BUNCOMBE	US 25A (SWEETEN	II 2001	US 25 (HENDERSONVILLE ROAD) TO	7.3	4002/	PLANNING, DESIGN, AND CON 21626 STP	RUCTION BY CITY OF ASHEVILLE	
BUNCOWIBE	CREEK ROAD)	U-2801	ROBERTS ROAD IN ASHEVILLE. WIDEN TO MULTI-LANES.		40920	REG A US 25 (HENDERSC	LLE ROAD) TO SR 3081 (ROCK HILL ROAD) OAD) TO SR 3079 (ROBERTS ROAD) - COMPLETE	
BUNCOMBE	US 25 (MCDOWELL STREET)	U-4014	US 25 (MCDOWELL STREET) IN ASHEVILLE. UPGRADE TUNNEL.	0.1	2535	2535		
BUNCOMBE	US 25 (MERRIMON AVENUE)	U-5782 REG	INTERSECTION OF US 25 (MERRIMON AVENUE) AND W. T. WEAVER BOULEVARD. IMPROVE INTERSECTION.		235	UNDER CONSTRUCTION T T T	R 45 C 190 C	
BUNCOMBE	US 25 (MERRIMON AVENUE)	U-5781 REG	INTERSECTION OF US 25 (MERRIMON AVENUE) AND EDGEWOOD ROAD. IMPROVI	E	930	T T	R 180 C 750	
BUNCOMBE	US 70 (TUNNEL ROAD)	U-5784 REG	I-240 TO BEVERLY ROAD. INTERSECTION IMPROVEMENTS AND ACCESS MANAGEMENT.	1.3	14220	T T T	R 1800 U 220 C 12200	
BUNCOMBE	US 70	U-5178	BLUE RIDGE ROAD TO GROVESTONE ROAD IN BLACK MOUNTAIN. CONSTRUCT SIDEWALKS.)	229	229 UNDER CONSTRUCTION		
BUNCOMBE	NC 63 (LEICESTER HIGHWAY)	U-3301 TRN	SR 1615 (GILBERT ROAD) TO WEST OF SR 1004 (NEWFOUND ROAD) IN ASHEVILLE. WIDEN TO MULTI-LANES, SOME RELOCATION.	4.3	38213	2613 STP U 3100 STP R 6500 STP C 8667	C 8666 C 8667	
						PLANNING/DESIGN IN PROGR	- DESIGN BUILD PROJECT	
BUNCOMBE	NC 81 (SWANNANOA RIVER ROAD)	U-5832 DIV	SR 3214 (BILTMORE AVENUE) TO US 74A (SOUTH TUNNEL ROAD). WIDEN EXISTING ROADWAY.	1.5	10550	T T	R 2800 U 350 C 7400 C 7400	
BUNCOMBE	SR 1477 (RIVERSIDE DRIVE)	U-5868 DIV	NC 251/SR 1781 (BROADWAY) TO I-40/SR 1231 (HILL STREET). WIDEN ROADWAY.	1.4	7770	T T	R 600 U 70 C 7100	
BUNCOMBE	SR 2002 (RICEVILLE ROAD)	U-5837 DIV	US 70 (TUNNEL ROAD) TO SR 2285 (CLEAR VISTA LANE). UPGRADE ROADWAY.	1.1	2000	T T	R 100 C 1900	
BUNCOMBE	SR 3116 (MILLS GAP ROAD)	U-5834 DIV	US 25 (HENDERSONVILLE ROAD) TO SR 315 (WESTON ROAD). UPGRADE EXISTING ROADWAY.	7 1.9	3100	T T	R 100 C 3000 D D D D D D D D D D D D D D D D D	

					TOTAL PRIC							URK / ESTIMATED (.031 IN 11100					
		ID			PROJ YEAI				STATE TI	RANSPORTATIO	N PROGRAM		<u> </u>	DEV	ELOPMENTAL PI	POGRAM		UNFUNDED
COUNTY	ROUTE/CITY	NUMBER	LOCATION / DESCRIPTION	LENGTH	(THOU) (THO		FY 2015	FY 2016	FY 2017	FY 2018	FY 2019	FY 2020	FY 20	21 FY 2022	FY 2023	FY 2024	FY 2025	FUTURE YEAR:
<u>URBA</u> BUNCOMBE	N PROJECTS SR 3556 (AMBOY ROAD/MEADOW ROAD)	U-4739 DIV	I-240 TO US 25 (BILTMORE AVENUE). WIDEN TO MULTI-LANES WITH NEW BRIDGE OVER THE FRENCH BROAD RIVER.	2.7	46600	STP STP STP								R 13200 U 1600		C 10600	C 10600	C 10600
BUNCOMBE	NEW LEICESTER HIGHWAY	U-5190 TRN	CITY LIMITS TO PATTON AVENUE IN ASHEVILLE. CONSTRUCT SIDEWALK AND CROSSING IMPROVEMENTS.		3630	STPDA L	C 2904 C 726											
BUNCOMBE HAYWOOD HENDERSON	VARIOUS	U-5100 DIV	STP-DA IN THE FRENCH BROAD RIVER METROPOLITAN PLANNING ORGANIZATION.		36950	PLANNING, STPDA L	DESIGN, AND CO	NSTRUCTION BY CITY C 500 C 125	OF ASHEVILLE C 1060 C 265	C 3500 C 875	C 3500 C 875	C 3500 C 875	C 3500 C 875		C 3500 C 875	C 3500 C 875	C 3500 C 875	
BUNCOMBE HENDERSON	ASHEVILLE	U-3403	NC 191 (BREVARD ROAD - OLD HAYWOOD ROAD), NC 280 TO NC 112 (SARDIS ROAD). WIDEN TO MULTI-LANES.	9.1	49300	REG B	NC 146 TO NORTH	ON HIGHWAY) TO NC H OF BLUE RIDGE PAI RIDGE PARKWAY TO	RYWAY.	S ROAD) - COMPL	ETE			R 5100 B		C 16900 B		R 9000 A C 17700 A
BUNCOMBE	CITYWIDE	U-4715	ASHEVILLE SIGNAL SYSTEM.		12100	AB		EMENTS - COMPLETE EMENTS - COMPLETE EMENTS										
BUNCOMBE	LYMAN STREET AND PORTIONS OF RIVERSIDE DRIVE	U-5547 DIV	HILL STREET/I-240 INTERCHANGE TO AMBOY ROAD WITH PORTIONS OF THE ROAD TO BE RE-LOCATED. CONSTRUCT ON STREET PARKING, INTERSECTION AND SIGNAL UPGRADES, RAILROAD CROSSING IMPROVEMENTS, BRIDGE RE- CONSTRUCTION, SIDEWALKS, STREETSCAPE ELEMENTS, TRANSIT AMENITIES, AND PARALLEL GREENWAY FACILITIES.	l-	6851	STPDA	R 563	R 2440 R 610	R 2440 R 610									
FEDE	RAL BRIDGE PROJECTS																	
BUNCOMBE	I-26	B-5178* SW	REPLACE BRIDGE NO. 235 AND BRIDGE NO. 238 OVER SR 3431 (POND ROAD) AND HOMINY CREEK.		14834 1483		NSTRUCTION - CO	ORDINATE WITH 1-25	13									
BUNCOMBE	US 19/US 23/US 25/ US 70	B-4444 HF	REHABILITATE DECK ON BRIDGE NO. 353 OVER SR 1882.		265 1	15 HFB						C 250						
BUNCOMBE	US 19/US 23/US 25/ US 70	B-4443 REG	REPLACE BRIDGE NO. 345 AND BRIDGE NO. 346 OVER SR 1839.		8170 25	NHPB NHPB		INATE WITH A-10 A	R 720	C 7200								
BUNCOMBE	US 19/US 23/US 25/ US 70	B-4442 SW	REHABILITATE DECK ON BRIDGE NO. 370 AND BRIDGE NO. 373 OVER REEMS CREEK.		1022 2	NHPB	TE WITH A-10 A				C 1000							
BUNCOMBE	SR 1103 (SOUTH HOMINY ROAD)	B-5396	REPLACE BRIDGE NO. 416 OVER STONY FORK CREEK.		850 15	DECK REHA 50 STPOFF STPOFF		C 600										
		DIV																

		15		PROJ	YEARS		STAT	E TRANSPOR	RTATION PRO	GRAM					DEVE	LOPMENTA	AL PROGI	RAM			UNFUNDED
COUNTY	ROUTE/CITY	ID Numbei	R LOCATION / DESCRIPTION	COST (THOU)	(THOU) FUNDS FY 2015	FY	2016 FY 201	7 FY:	2018 F	Y 2019	FY 202	0	FY 202	21 F	Y 2022	FY 20	23	FY 2024	FY	2025	FUTURE YEARS
FEDER. BUNCOMBE	AL BRIDGE PROJECTS SR 1612 (BROWN ROAD)	B-4714	REPLACE BRIDGE NO. 13 OVER TURKEY CREEK.	1585	100 HFB HFB				R	135	C 1350										
BUNCOMBE	SR 1790 (POWELL STREET)	HF B-5891	REPLACE BRIDGE NO. 715 OVER LEE CREEK.	515	HFB HFB	Ħ								R	45	C 47	0				
		HF																			
BUNCOMBE	SR 2426 (SHOPE CREEK ROAD)	B-5510	REPLACE BRIDGE NO. 307 OVER SHOPE CREEK.	440	STPOFF STPOFF				R	40	C 400										
		DIV																			
BUNCOMBE	SR 2500 (CRAIGMONT ROAD)	B-5866 HF	REPLACE BRIDGE NO. 41 OVER SWANNONOA RIVER.	616	HFB HFB	H					R 56		C 560								
BUNCOMBE	SR 2797 (NORTH CREEK ROAD)	B-4715	REPLACE BRIDGE NO. 655 OVER BROAD RIVER.	1031	1031																
		DIV																			
					UNDER CONSTRUCTION																
BUNCOMBE	SR 2806	B-5167 DIV	REPLACE BRIDGE NO. 108 OVER UPPER FLAT CREEK.	815	815 UNDER CONSTRUCTION																
BUNCOMBE	SR 2815 (VILLAGE ROAD)	B-5888 DIV	REPLACE BRIDGE NO. 100 OVER ASHWORTH CREEK.	440	STPOFF STPOFF												F	20	С	420	
BUNCOMBE	SR 2816 (FAIR VIEW BAPTIST)	B-5887	REPLACE BRIDGE NO. 99 OVER GARREN CREEK.	330	HFB HFB	\blacksquare								R	30	C 30	0				
BUNCOMBE	SR 3137 (ALEXANDER FARM)	HF B-5873	REPLACE BRIDGE NO. 88 OVER CANE CREEK.	340	STPOFF STPOFF								R 20	C	320						
BUNCOMBE	SR 3197 (MILLS GAP ROAD)	DIV B-5244	REPLACE BRIDGE NO. 363 OVER ROBINSON CREEK.	880	330 HFB R 50 HFB	С	500										H				
BUNCOMBE	SR 3439 (REEVES COVE	HF B-3619	REPLACE BRIDGE NO. 56 OVER BILL MOORE CREEK.	1470	1470																
	ROAD)	DIV																			
DIMOGNADE	CD 24//	D 5400	DEDLAGE DRIPGE NO ASSOCIATION	040	UNDER CONSTRUCTION		1 1 51 77										1 1		1 1		
BUNCOMBE	SR 3466 (MCFEE ROAD)	B-5400 HF	REPLACE BRIDGE NO. 259 OVER SOUTH HOMINY CREEK.	810	HFB HFB		K 00	С	600												
BUNCOMBE BURKE MADISON McDOWELL	VARIOUS	BD-5113	DIVISION 13 PURCHASE ORDER CONTRACT BRIDGE REPLACEMENT PROJECTS AT SELECTED LOCATIONS.	19909	17909 STPOFF R 200 STPOFF C 1800																
MITCHELL RUTHERFORD YANCEY																					
		DIV																			
					PART UNDER CONSTRUCTION	I - BRIDG	F PURCHASE ORDER (ONTRACT (BP	POC)												

						PRIOR					TYP	E OF WC	ORK / ESTI	MATED CO	ST IN THO	USAND	S / PROJECT	BREAKS			
		ID			PROJ	YEARS COST			STATE T	RANSPORTAT	ION PRO	GRAM					DEVI	LOPMENTAL P	ROGRAM		UNFUNDED
COUNTY	ROUTE/CITY	NUMBER	R LOCATION / DESCRIPTION	LENGTH		(THOU) FUNDS	FY 2015	FY 2016	FY 2017	FY 2018	F	Y 2019	FY 2	2020	FY 2	021	FY 2022	FY 2023	FY 2024	FY 2025	FUTURE YEARS
MUNIC BUNCOMBE	IPAL BRIDGE PROJECTS MONTREAT (TEXAS ROAD)	B-5196 DIV	REPLACE BRIDGE NO. 528 OVER FLAT CREEK.		870	245 STPOFF STPOFF															
						MUNICIPAL	BRIDGE														
MITIGA BUNCOMBE BURKE MADISON McDOWELL MITCHELL RUTHERFORD YANCEY	TION PROJECTS VARIOUS	EE-4913	ECOSYSTEM ENHANCEMENT PROGRAM FOR DIVISION 13 PROJECT MITIGATION.	₹	28123	28123															
HAZAR BUNCOMBE BURKE MADISON McDOWELL MITCHELL RUTHERFORD YANCEY	D ELIMINATION PROJECTS VARIOUS	W-5213	DIVISION 13 RUMBLE STRIPS, GUARDRAIL, SAFETY AND LIGHTING IMPROVEMENTS AT SELECTED LOCATIONS.		2690	IN PROGRE	SS														
CONGE	STION MITIGATION PROJECT	:TS				DIVISION P	URCHASE ORDER	CONTRACT (DPOC) - IN PROGRESS												
BUNCOMBE HAYWOOD MADISON TRANSYLVANIA	VARIOUS	C-5564 EX	LAND OF SKY RPO TO WORK WITH REGIONAL CLEAN AIR CAMPAIGN AND CLEAN VEHICLE COALITION TO IMPLEMENT AN EDUCATIONAL AND OUTREACH PROGRAM IN COMMUNITIES ADJACENT TO GREAT SMOKY MOUNTAINS NATIONAL PARK.		172	52 CMAQ L	l 65 l 17	30 8													
						IN PROGRE	SS														
<u>ENHAN</u> BUNCOMBE	SR 3548 (HAYWOOD ROAD)	E-4966	SR 3548 (HAYWOOD ROAD), ROBERTS STREET TO THE WESTERN END OF WEST ASHEVILLE RIVERLINK BRIDGE OVER THE FRENCH BROAD RIVER. STREETSCAPING.		237																
ALAMANCE BEAUFORT BRUNSWICK BUNCOMBE CAMDEN CHOWAN CRAVEN DARE DURHAM EDGECOMBE GUILFORD HALIFAX LENOIR PASQUOTANK WASHINGTON WAYNE	VARIOUS	E-5501	FREEDOM ROADS. INSTALL INTERACTIVE WAYSIDE SIGNAGE FOR DESIGNATED SITES	i	224	STPE	NSTRUCTION C														

ID COST COST						TOTAL						TYPE OF WO	KK/ESIIMATED	COST IN THOUSAN	NDS / PROJECT	RKFAKZ			
Part			ın			PROJ	YEARS			STATE TI	RANSPORTATIO	N PROGRAM			DEVE	LOPMENTAL PR	ROGRAM		UNFUNDED
Marie Mari	COUNTY	ROUTE/CITY		R LOCATION / DESCRIPTION	LENGTH			FY 2015	FY 2016	FY 2017	FY 2018	FY 2019	FY 2020	FY 2021	FY 2022	FY 2023	FY 2024	FY 2025	FUTURE YEARS
MICHAEL MICH														_					
MARCH MICHAEL CAUTH MICHAEL CA		VARIOUS	E-4975		S.	576	576												
DIRECT	AVERY																		
CAUSTIC CAUS																			
CANS CONTROL 1																			
Company Comp																			
MANUSCON MICRORIA MANUSCON MIC																			
MICRO MODEL MICRO																			
MAGINE MAGINE MAGINE MAGINE MAGINE MATURIANA MATURI MATURIANA MATURI MAT																			
MACROPHIC POLIC STRUCTURE PROJECT STRUCTURE FOR AMERICAN STRUCTURE F																			
PICE OF STATE PROJECTS BIRNCOMBE STATE PROJECTS																			
PULK SURREY SURAN																			
SIMPLY TOWARD A STATE OF THE PROJECTS OF THE PROJECT STATE OF THE PROJEC	POLK																		
SAME																			
WATERS VARIETY SURF March March																			
NUMER CONSTRUCTION BY VANCE E-9504 ZEBULION BL VANCE BIRTHPLACE STATE HISTORIC SITE TO NULLUC UPPALE DAMBITS TO NULLU																			
SUNCOMBE ZEBILLON B VANCE E-5504 ZEBILLON B VANCE BIRTHPLACE STATE BIRTHPLACE S																			
BURKE 140 15752 0.8 MILE EAST OF SR 1129 (DYSARTVILLE 2 450 1819 1818 1818 1817 1818 1817 1818																			
BURKE 140 15752 0.5 MILE EAST OF SR 1129 (DYSARTSVILLE 7.5 MILE PARTICIAN 1.5700								NOTELIATION											
BIRTHELACE STATE HISTORIC STIE. REMOVATION OF WISTOR CENTER FOR INCLIDE UPPARTED FROM LICE AND MINE AND THE PROVIDED HEATER SPACE, EXPANDED OF STRUCTION BY DEPARTMENT OF CULTURAL RESOURCES. INTERSTATE PROJECTS	BUNCOMBE	ZEBULON B. VANCE	E-5504	ZEBULON B. VANCE BIRTHPLACE STATE		75								1					1
MIRCOVED THATER SPACE, EXPANDED MIRCOVED THATER SPACE, EXPANDED MIRCOVED AND RELATED FOR AND RELATED FOR AND RELATED FOR STRUCTION BY DEPARTMENT OF CULTURAL RESOURCES		BIRTHPLACE STATE		HISTORIC SITE. RENOVATION OF VISITOR			STP	C 60											
EXHIBITS FOCUSION ON TRANSPORTATION SSUES IN THE 19TH CENTURY. PLANNING / DESIGN / CONSTRUCTION BY DEPARTMENT OF CULTURAL RESOURCES		HISTORIC SITE	TDN	IMPROVED THEATER SPACE, EXPANDED															
INTERSTATE PROJECTS 1-975 MCDOWELL COUNTY LINE TO 0.8 MILE EAST 2 800 NHPIM			IKN	EXHIBITS FOCUSING ON TRANSPORTATION															
NTERSTATE PROJECTS 1-5775 MCDOWELL COUNTY LINE TO 0.8 MILE EAST 2 800 NHPIM C 800				ISSUES IN THE 19TH CENTURY.								_							
BURKE	INTERS	TATE PROJECTS					PLANNING	/ DESIGN / CONST	RUCTION BY DEPA	ARTMENT OF CULT	URAL RESOURCES	S		_					_
PAVEMENT REHABILITATION.			I-5775		T 2	800	NHPIM				C 800								
BURKE			SW																
REG	BURKE	I-40	I-5009			1160	NHP					R 160		1 					1
BURKE I-40			DEC	INTERCHANGE.			NHP							C 1000					
SW ROAD) TO 1 MILE EAST OF SR 1138 (KATHY ROAD). PAVEMENT REHABILITATION. SR 1142 (JAMESTOWN ROAD) - EXIT 100. 2 2175 NHP	DUDVE	140		0.0 MILE EAST OF SD 1120 (DVSADTSVILLE	2	450	NILDIM		C 450		1 1 1	 	 	· — —		 	1 1 1	 	,
BURKE I-40	DURKE	1-40		ROAD) TO 1 MILE EAST OF SR 1138 (KATHY		430	INTIFIINI		C 430			1 1 1		J [<u> </u>	1 1		J
NHP						0475	NUD					D 200		. —		1 1		 	,
BURKE I-40 I-5875 SR 1712 (DREXEL ROAD). UPGRADE INTERCHANGE. REG BURKE I-40 I-5008 SR 1734 (CAROLINA STREET SE)/SR 1826 - SUIT 111. REVISE INTERCHANGE. NHP	BURKE	1-40	I-58/4		2	21/5		+				R 300		C 1875					1
INTERCHANGE.			REG																
REG BURKE I-40 I-5008 SR 1734 (CAROLINA STREET SE)/SR 1826 - 3360 NHP R 460 C 2900 C	BURKE	I-40	I-5875	SR 1712 (DREXEL ROAD). UPGRADE		15700						R 2200	C 13500	+					1
EXIT 111. REVISE INTERCHANGE. NHP NHP C 2900 C 2900			REG	INTERODANCE.			IVIII					1 1 1	C 13300	J [<u> </u>	<u> </u>	<u> </u>	_	J
	BURKE	I-40	I-5008	SR 1734 (CAROLINA STREET SE)/SR 1826 -		3360						R 460							
neo .			REG	EXIT 111. REVISE INTERCHANGE.			NHP							C 2900	\Box				1
BURKE I-40 I-5003 EXIT 119 IN BURKE COUNTY TO SR 1753 27 38988 28178 NHP CG 2162 CG 2162 CG 2162 CG 2162 CG 2162	BURKE	I-40		FXIT 119 IN BURKE COUNTY TO SR 1753	27	38988	28178 NHP	CG 2162	CG 2162	CG 2162	CG 2162	CG 2162) 	 		 	 	1
CATAWBA (MILE MARKER 146) IN IREDELL COUNTY.	CATAWBA	. 10	1 0000	(MILE MARKER 146) IN IREDELL COUNTY.	21	50700	23170 []			11 2.021			<u> </u>						
IREDELL	IREDELL		TDN	PAVENIENI KEHABILITATION.															
TRN			I KIN																
COMPLETE - GARVEE BOND FUNDING \$19.71 MILLION; CONSTRUCTION - PAYBACK FY 2008 - FY 2019							COMPLETE	- Garvee Bond I	FUNDING \$19.71 M	ILLION; CONSTRU	CTION - PAYBACK	FY 2008 - FY 2019							

DIVIDION	•				ΤΩΤΔΙ	. PRIOR					TYPE OF WO	RK / ESTIMATED (OST IN THOUSA	NDS / PROJECT	BREAKS			
		ID			PROJ	YEARS COST			STATE TI	RANSPORTATIOI	N PROGRAM			DEVE	LOPMENTAL PR	ROGRAM		UNFUNDED
COUNTY	ROUTE/CITY	NUMBER	R LOCATION / DESCRIPTION	LENGTH		(THOU) FUNDS	FY 2015	FY 2016	FY 2017	FY 2018	FY 2019	FY 2020	FY 2021	FY 2022	FY 2023	FY 2024	FY 2025	FUTURE YEA
RURA BURKE	AL PROJECTS SR 1546 (LOVELADY ROAD)	R-2824	SR 1545 (LAUREL STREET) TO SR 1001 (MALCOLM BOULEVARD). UPGRADE EXISTING ROADWAY.	1.9	10571	10571												
						UNDER CO	ONSTRUCTION											_
URBA BURKE CALDWELL CATAWBA	AN PROJECTS US 321	U-4700	US 70 IN HICKORY TO US 64/NC 18/NC 90 IN LENOIR. WIDEN TO SIX LANES.	17.2	440818	NHP	US 70 IN HICKOR' US 321A TO SR 11)	R 50750 A	R 50750 A	M 586 A C 583 CA	C 9175 A C 8350 A C 584 CA		C 17525 A	C 17525 A		R 25400 B M 2372 B C 41800 B R 94400 C C 98400 C
							SR 1108 (MISSION SR 1160 (MOUNT	•			STREET DESIGN.	- WITHIN THE LIMITS	OF U-4700 C.					
						PLANNING	G/DESIGN IN PROG	RESS - INCLUDES B	-4450									
BURKE	NC 181	U-5836 DIV	SR 1414 (ST MARY'S CHURCH ROAD) TO MORGANTON ETJ. WIDEN EXISTING ROADWAY.	0.9	10700	T T T						R 900 U 100		C 9700				
BURKE	SR 1922 (ENOLA ROAD)-SR 1924 (OLD NC 18)	U-2551	SR 2026 (ARNOLD DRIVE) TO NC 18 (SOUTH STERLING STREET) IN MORGANTON. WIDE TO MULTI-LANES AND UPGRADE INTERCHANGE.	2 N	35611	35611												
ALEXANDER BURKE CALDWELL CATAWBA	VARIOUS		STP-DA IN THE GREATER HICKORY METROPOLITAN PLANNING ORGANIZATION (MPO) AREA.	ı	42525		ONSTRUCTION C 8100 C 2025	C 2700 C 675	C 2700 C 675	C 2700 C 675	C 2700 C 675	C 2700 C 675	C 2700 C 675	C 2700 C 675	C 2700 C 675	C 2700 C 675	C 1350 C 675	
		DIV																_
FEDE BURKE	RAL BRIDGE PROJECTS I-40	B-4448 HF	REHABILITATE BRIDGE NO. 149 OVER SR 1744.		2875	150 HFB				C 2725								
BURKE	1-40	B-4447 HF	REHABILITATE BRIDGE NO. 160 OVER SR 1758.		3300	250 HFB HFB		R 50	C 3000									
BURKE	US 64 US 70	B-5869 REG	REPLACE BRIDGE NO. 99 OVER SOUTHERN RAILROAD.		7000	NHPB NHPB						R 300	C 3350	C 3350				
BURKE	SR 1115 (DENTON CHAPEL)	B-5872 DIV	REPLACE BRIDGE NO. 126 OVER DOUBLE BRANCH CREEK.		360	STPOFF STPOFF						R 20	C 340					
BURKE	SR 1410 (GOODMAN LAKE ROAD)	B-5870 DIV	REPLACE BRIDGE NO. 155 OVER CREEK.		950	STPOFF STPOFF						R 50	C 900					
BURKE	SR 1512 (AMHERST ROAD)	B-5135	REPLACE BRIDGE NO. 1 OVER HUNTING CREEK.		1727	1727												-
		DIV				UNDER CO	ONSTRUCTION											
																		_

					TOTAL	PRIOR							TYPE U	F WORK	K / ESTIM	ATED CO	ST IN THOU	JSAND2	/ PROJEC	I BKEA	.5				
		ID				YEARS				STATI	TRANSPO	RTATION	I PROGRA	AM					DE	VELOPM	ENTAL PR	OGRAM			UNFUNDED
COUNTY	ROUTE/CITY	NUMBER	LOCATION / DESCRIPTION	LENGTH	(THOU)	(THOU) F	FUNDS	FY 2015	FY 2016	FY 2017	FY	2018	FY 20)19	FY 20	20	FY 20	21	FY 2022	İ	Y 2023	FY 2024	FY 2	025	FUTURE YEARS
FEDERA	AL BRIDGE PROJECTS																								
BURKE	SR 1618 (ICARD SCHOOL ROAD)	B-4983	REPLACE BRIDGE NO. 313 OVER SOUTHERN RAILROAD.		2207	2207																			
		DIV																							
						UI	NDER CONS	STRUCTION																	
BURKE	SR 1803 (JOHNSON BRIDGE ROAD)	B-5398	REPLACE BRIDGE NO. 21 OVER HENRY FORK RIVER.		1650	200 S			R 300	C 1150				\blacksquare										\blacksquare	
	o.,	DIV																							
BURKE	SR 1901 (WARDS GAP ROAD)	B-4046 DIV	REPLACE BRIDGE NO. 175 OVER WHITE OAK CREEK AND BRIDGE NO. 38 OVER JACOB FORK	ζ	1495	1495																			
						U	NDER CONS	STRUCTION																	
BUNCOMBE BURKE MADISON McDOWELL MITCHELL RUTHERFORD	VARIOUS	BD-5113	DIVISION 13 PURCHASE ORDER CONTRACT BRIDGE REPLACEMENT PROJECTS AT SELECTED LOCATIONS.		19909	17909 S		R 200 C 1800																	
YANCEY																									
		DIV																							
						P/	ART UNDER	R CONSTRUCT	ION - BRIDGE PUR	CHASE ORDER C	ONTRACT (B	POC)													
MITIGATE BUNCOMBE BURKE	VARIOUS	EE-4913	ECOSYSTEM ENHANCEMENT PROGRAM FOR DIVISION 13 PROJECT MITIGATION.	?	28123	28123																			
MADISON McDOWELL MITCHELL RUTHERFORD YANCEY																									
						IN	I PROGRES	ec.																	
HAZARI	D ELIMINATION PROJECTS					IIV	I ROOKES		_																
BUNCOMBE BURKE MADISON McDOWELL MITCHELL RUTHERFORD YANCEY	VARIOUS		DIVISION 13 RUMBLE STRIPS, GUARDRAIL, SAFETY AND LIGHTING IMPROVEMENTS AT SELECTED LOCATIONS.		2690	2690																			
						DI	IVISION PUI	IRCHASE ORDE	R CONTRACT (DPC	OC) - IN PROGRE	SS														

					TOTAL	PRIOR					TYPE OF WO	RK/ESTIMATED	COST IN THOUSA	NDS / PROJECT	BREAKS			
		ID			PROJ COST				STATE	TRANSPORTATIO	ON PROGRAM			DEVE	ELOPMENTAL PR	ROGRAM		UNFUNDED
COUNTY	ROUTE/CITY	NUMBE	R LOCATION / DESCRIPTION	LENGTH		(THOU) FUNDS	FY 2015	FY 2016	FY 2017	FY 2018	FY 2019	FY 2020	FY 2021	FY 2022	FY 2023	FY 2024	FY 2025	FUTURE YEARS
	CEMENT (CALL PROJECTS)																	
ALLEGHANY ASHE	VARIOUS	E-4975	BLUE RIDGE NATIONAL HERITAGE SITES. INTERPRETATIVE AND GATEWAY MARKERS.		576	576												
AVERY																		
BUNCOMBE																		
BURKE CALDWELL																		
CHEROKEE																		
CLAY																		
GRAHAM HAYWOOD																		
HENDERSON																		
JACKSON																		
MACON MADISON																		
McDOWELL																		
MITCHELL																		
POLK																		
RUTHERFORD SURRY																		
SWAIN																		
TRANSYLVANIA																		
WATAUGA WILKES																		
YANCEY																		
INTERS	STATE PROJECTS					UNDER CO	NSTRUCTION	•										
MADISON	1-26	I-5867	TENNESSEE STATE LINE TO 0.2 MILE EAST	3	3600	NHPIM						C 3600						
		SW	OF SR 1318 (BIG LAUREL RD). PAVEMENT REHABILITATION.															
MADISON	I-26	I-5832	SR 1352 (HIGGINS BRANCH ROAD) TO	4.2	1550	NHPIM		1 —		 	C 1550	 	1					-
NIJADIOON	120	SW	BUNCOMBE COUNTY LINE. PAVEMENT	1.2	1000			J <u> </u>			0 .000							
MARICON	10/	1.5004	REHABILITATION.	4.0	2400	NHPIM		. —			C 3100		· —				 	· —
MADISON	I-26	I-5831 SW	0.3 MILE EAST OF US 23 / SR 1346 (BEAR BRANCH ROAD) TO SR 1352 (HIGGINS	4.8	3100	NHPIM					C 3100		1					
		SW	BRANCH ROAD). PAVEMENT REHABILITATION.															
MADISON	I-26	I-5808	0.2 MILE EAST OF SR 1318 (BIG LAUREL	2.7	3100	NHPIM				C 3100		 	1					,
WADISON	1-20	SW	ROAD) TO 2.2 MILES EAST OF US 23	2.7	3100	INTO INTO	1	J <u>L L L</u>	1 1 1	0 3100			J	1 1		1 1		
			ALTERNATE. PAVEMENT REHABILITATION.										. ——		1 1	1 1		· ——
MADISON	I-26	I-5753	TENNESSEE STATE LINE TO TRIBUTARY OF LITTLE CREEK. PAVEMENT REHABILITATION.	1	340	NHPIM		C 340					J					
MARICON	10/	SW	MILE MADIZED A TO DUNGOMBE COUNTY	0.7	4000	OOO MILIDIM	C. 4000		1 1 1	 	1 1 1		,	 		1 1 1		· —
MADISON	I-26	I-5372 SW	MILE MARKER 9 TO BUNCOMBE COUNTY LINE. PAVEMENT REHABILITATION.	3.7	4200	200 NHPIM	C 4000] [1 1 1					
DIIDAI	PROJECTS	300																
BUNCOMBE	I-26 (US 19/US 23)	A-0010*	SR 1781 (BROADWAY STREET) IN ASHEVILLE	28.3	493926	303926 NHP						R 1000 AA						
MADISON			TO TENNESSEE STATE LINE AT SAMS GAP. MULTI-LANE FREEWAY, PART ON NEW			NHP NHP								C 22250 AA	C 22250 AA	C 22250 AA	C 22250 AA	
			LOCATION.			NHP							1					R 500 AB C 72000 AB
						NHP NHP												R 500 AC
						LL	SR 1781 (RR∩AF	J L L J WAY STREET) - F	XIT 25 IN ASHEVIL	F TO US 25	1 1 1	1 1 1		1 1 1	1 1 1	1 1 1	1 1 1	C 27000 AC
							US 25 TO SR 220		ALL ZU IN MULLVIL	-L 10 03 20								
							SR 2207 TO SOU											
									ECOUNTY TO NOR US 19 - COMPLETE	TH OF NC 213 - CO	MPLETE							
										LAUREL CREEK -	COMPLETE							
												IS GAP - COMPLET	E					
						PLANNING/	DESIGN IN PROG	RESS - COORDIN	ATE WITH B-4442,	3-4443. B-4444								

						PRIOR							JRK / ESTIMATED						_
		ID			PROJ	YEARS COST			ST	ATE TRAI	<i>NSPORTATIOI</i>	V PROGRAM			DEVL	LOPMENTAL PI	ROGRAM		UNFUNDED
COUNTY	ROUTE/CITY	NUMBER	R LOCATION / DESCRIPTION	LENGTH		(THOU) FUNDS	FY 2015	FY 20	016 FY 2	2017	FY 2018	FY 2019	FY 2020	FY 2021	FY 2022	FY 2023	FY 2024	FY 2025	FUTURE YEARS
	L PROJECTS													_					_
MADISON YANCEY	US 19	R-2518*	I-26 (US 23) TO SR 1336 (JACK'S CREEK ROAD). WIDEN ROADWAY TO MULTI-LANES	13.8 S.	147947	147947													
TANCLI			,			Λ	L26 TO EAST OF	THE VANCEY	COUNTY LINE -	LINDED CO	NSTRUCTION								
									LINE TO SR 1336 (NDER CONSTRUC	CTION						
EEDE	RAL BRIDGE PROJECTS													_					_
MADISON	US 25	B-5895	REPLACE BRIDGE NO. 67 OVER FRENCH		8691	HFB								1	R 790				1
	US 70		BROAD RIVER.			HFB									M 1				
		HF				HFB] [C 7900			1
														_					
MADISON	NC 251	B-4777	REPLACE BRIDGE NO. 8 AND BRIDGE NO.9 OVER IVY RIVER.		5161	101 HFB HFB			R	460	C 4600			\downarrow	+				
		HF	OVER IV I RIVER.			пгв					C 4000			J					J
MADISON	SR 1151	B-5882	REPLACE BRIDGE NO. 145 OVER BIG PINE		430	100 HFB			R	30				1	11 1				1 —
	(BIG PINE ROAD)	3 0002	CREEK.		.50	HFB					C 300								
		HF																	
MADISON	SR 1151	B-5883	REPLACE BRIDGE NO. 144 OVER BIG PINE		340	HFB								R 30					
	(BIG PINE ROAD)		CREEK.			HFB] [C 310				
		HF												_					_
MADISON	SR 1151	B-4984	REPLACE BRIDGE NO. 138 OVER BIG PINE CREEK.		1514	1514													
	(BIG PINE ROAD)	DIV	5.122.11																
						UNDER COL	NSTRUCTION												
MADISON	SR 1155	B-5878	REPLACE BRIDGE NO. 353 OVER PAW PAW		260	STPOFF								R 10					
	(UPPER PAW PAW)		CREEK.			STPOFF]	C 250				
		DIV																	
MADISON	SR 1503	B-4182	LAUREL CREEK. REPLACE BRIDGE NO. 246	5	145	145													
	(LAUREL VALLEY)	DIV																	
		DIV				CONSTRUC	TION FUNDED W	ΤΗ SΤΔΤΕ Ι Ε	EGISLATIVE BRID	GE PROGR	ΔM FUNDS (17P	RP 13 R 105)							
BUNCOMBE	VARIOUS	BD-5113	DIVISION 13 PURCHASE ORDER CONTRACT		19909	17909 STPOFF		III SIAIL LL	OISEATIVE BRIDE	OL I ROOK	AWT ONDS (17E	1 . 13.10.103)							
BURKE			BRIDGE REPLACEMENT PROJECTS AT SELECTED LOCATIONS.			STPOFF	C 1800												
MADISON			SELECTED ECCATIONS.																
McDOWELL MITCHELL																			
RUTHERFORD																			
YANCEY																			
		DIV																	
						PART UNDE	ER CONSTRUCTIO	N - BRIDGE F	PURCHASE ORDE	R CONTRA	CT (BPOC)								
	ATION PROJECTS							-						-					_
BUNCOMBE	VARIOUS	EE-4913	ECOSYSTEM ENHANCEMENT PROGRAM FO DIVISION 13 PROJECT MITIGATION.	R	28123	28123													
BURKE MADISON			DIVISION IS PROJECT WITHGATION.																
McDOWELL																			
MITCHELL																			
RUTHERFORD																			
YANCEY																			
						IN PROGRE	SS												
						ATT ROOKE		-											_

				TOTAL	PRIOR				TYPE OF WO	RK / ESTIMATED (COST IN THOUSAI	NDS / PROJECT	BREAKS			
		ID		PROJ	YEARS COST		STATE TR	ANSPORTATIO	N PROGRAM			DEV	ELOPMENTAL PI	ROGRAM		UNFUNDED
COUNTY	ROUTE/CITY	NUMBE	R LOCATION / DESCRIPTION LENGTH		(THOU) FUNDS FY 2015	FY 2016	FY 2017	FY 2018	FY 2019	FY 2020	FY 2021	FY 2022	FY 2023	FY 2024	FY 2025	FUTURE YEARS
HAZAR	D ELIMINATION PROJECTS															
BUNCOMBE BURKE MADISON McDOWELL MITCHELL RUTHERFORD YANCEY	VARIOUS	W-5213	DIVISION 13 RUMBLE STRIPS, GUARDRAIL, SAFETY AND LIGHTING IMPROVEMENTS AT SELECTED LOCATIONS.	2690	2690											
					DIVISION PURCHASE ORDER	CONTRACT (DPOC)	- IN PROGRESS									
	ESTION MITIGATION PROJE															
BUNCOMBE	VARIOUS	C-5564	LAND OF SKY RPO TO WORK WITH REGIONAL CLEAN AIR CAMPAIGN AND	172	52 CMAQ I 65 L I 17	1 30				++-+						
HAYWOOD MADISON			CLEAN VEHICLE COALITION TO IMPLEMENT		<u> - 1 </u>	<u> </u>	1-11	- 				-!!	_!!_	-!!-		- I - I
TRANSYLVANIA			AN EDUCATIONAL AND OUTREACH PROGRAM IN COMMUNITIES ADJACENT TO													
		EX	GREAT SMOKY MOUNTAINS NATIONAL													
			PARK.		W. BB 0 0 B 5 0 0											
ENHAN	ICEMENT (CALL PROJECTS	5)			IN PROGRESS											
ALLEGHANY	VARIOUS	E-4975	BLUE RIDGE NATIONAL HERITAGE SITES.	576	576											
ASHE			INTERPRETATIVE AND GATEWAY MARKERS.													
AVERY BUNCOMBE																
BURKE																
CALDWELL																
CHEROKEE																
CLAY GRAHAM																
HAYWOOD																
HENDERSON																
JACKSON																
MACON																
MADISON McDOWELL																
MITCHELL																
POLK																
RUTHERFORD																
SURRY SWAIN																
TRANSYLVANIA																
WATAUGA																
WILKES																
YANCEY																
					UNDER CONSTRUCTION											_
MADISON	MARS HILL	E-4818	MARS HILL. RELOCATE VISITORS CENTER TO THE MONTAGUE BUILDING.	99	99											
					UNDER CONSTRUCTION											
	STATE PROJECTS															
McDOWELL	I-40	I-5833	BUNCOMBE COUNTY LINE TO SR 1103 5.6 (SOUTH CATAWBA AVENUE / BAT CAVE	6000	NHPIM				C 6000							
		SW	ROAD). PAVEMENT REHABILITATION.													
McDOWELL	I-40	I-5809	SR 1741 (FAIRVIEW ROAD) TO BURKE 4.2	1700	NHPIM			C 1700								
		SW	COUNTY LINE. PAVEMENT REHABILITATION.			·	<u> </u>	·	<u> </u>	<u> </u>		·		·	<u> </u>	
McDOWELL	I-40	I-5755	0.9 MILE EAST OF SR 1760 (HARMONY 2.2	600	NHPIM	C 600										
		SW	GROVE ROAD) TO BURKE COUNTY LINE. PAVEMENT REHABILITATION.						<u>-</u>					· -	• -	
MaDOWELL	1.40 / 110 70	1 5754		1000	NHPIM	C 1000	 	 	 	 		 	 	 	 	7 [
McDOWELL	I-40 / US 70	I-5754 SW	BUNCOMBE COUNTY LINE TO 4 MILES EAST 4 OF BUNCOMBE COUNTY LINE. PAVEMENT	1000	INT II IIVI	C 1000	<u> </u>	<u> </u>	1 1 1	<u> </u>		1 1 1	1 1 1	1 1 1	1 1 1	
		344	REHABILITATION.													

DIV - Division Category EX - Exempt Category
HF - State Dollars (Non STI) REG - Regional Category
SW - Statewide Category TRN - Transition Project

Maje						TOTAL PRIOR							RK / ESTIMATED C	UST IN THOUSA					
Marie Mari			ID			PROJ YEARS COST COST				STATE	TRANSPORTATIO	ON PROGRAM			DEVE	ELOPMENTAL PR	POGRAM		UNFUNDED
March 140	COUNTY			R LOCATION / DESCRIPTION	LENGTH	(THOU) (THOU)	FUNDS	FY 2015	FY 2016	FY 2017	FY 2018	FY 2019	FY 2020	FY 2021	FY 2022	FY 2023	FY 2024	FY 2025	FUTURE YEARS
MODELL 10.20 HIGHEST CONTROL AND TO THE PROPERTY OF THE PROPER	INTERS McDOWELL				20		A BA	BUNCOMBE COUN MILEPOST 72.8 (SF	TY LINE TO EX	IT 73 - COMPLETE EPOST 74.4 - COMP		3 CG 1108 BE							
March 15.79 March 15.70 March 15.7							GARVEE BO	OND FUNDING \$10.	MILLION; CO	ISTRUCTION - PAY	ACK FY 2008-2019								
Hall Bodg 10 - 10 - 10 - 10 - 10 - 10 - 10 - 1	<u>URBAN</u> McDOWELL				N 1.5	9170	T T							C 7600					
MCONGELL SATUR SATUR SATUR STREAM FROM TO VICTOR SECOND AND 79 SATUR	McDOWELL			OF I-40 EASTBOUND RAMPS. WIDEN	0.3	3835	T T							C 3800					
March Marc	FEDER	AL BRIDGE PROJECTS																	
MACRONICAL St 1191	MCDOWELL	US 221				•			COORDINATI	- WITH D 2507									
Column C	McDOWELL					1870	HFB	WAY IN PROGRESS	- COORDINATI	E WITH R-2597			R 170	C 1700					
MARION ROAD SEFEX CENTROLES TO NO OVER HORTH 1990	McDOWELL												R 110	C 1100					
MEDICOMEL SR 1566 POSSET SR 1566 POSSET POSSE	McDOWELL					735								R 35	C 700				
BURKE SRIGE REPLACEMENT PROJECTS AT SELECTED LOCATIONS MADDOWNELL MICHELL MIC	McDOWELL		B-5885												R 90	C 1900			
DIV ***PART UNDER CONSTRUCTION - BRIDGE PURCHASE ORDER CONTRACT (BPOC) ***PART UNDER CONSTRUCTION - BRIDGE PURCHASE ORDER CONTRACT (BPOC) ***BURCOMBE*** VARIOUS*** E4-913*** ECOSYSTEM ENHANCEMENT PROGRAM FOR MADISON ***MEDOWFLL*** MICHEL RUTHERFORD YANCEY ***PART UNDER CONSTRUCTION - BRIDGE PURCHASE ORDER CONTRACT (BPOC) ***PART UNDER CONSTRUCTION - BRIDGE PURCHASE ORDER CONTRACT (BPOC) ***PART UNDER CONTRACT (BPOC) ***PART UNDER CONSTRUCTION - BRIDGE PURCHASE ORDER CONTRACT (BPOC) ***PART UNDER CONTRACT (BPOC) ***PART UNDER CONSTRUCTION - BRIDGE PURCHASE ORDER CONTRACT (BPOC) ***PART UNDER CONTRACT (BUNCOMBE BURKE MADISON McDOWELL MITCHELL RUTHERFORD	VARIOUS	BD-5113	BRIDGE REPLACEMENT PROJECTS AT															
MITIGATION PROJECTS BUNCOMBE VARIOUS EE-4913 ECOSYSTEM ENHANCEMENT PROGRAM FOR 28123 28123 BURKE MADISON McDOWELL MITCHERFORD YANCEY IN PROGRESS McDOWELL MCS 21 W-521 US 70 TO NC 226. INSTALL CONCRETE 5.1 2286 2286 MEDIAN BARRIER.	TANCLI		DIV																
MITIGATION PROJECTS BUNCOMBE VARIOUS EE-4913 ECOSYSTEM ENHANCEMENT PROGRAM FOR 28123 28123 BURKE MADISON McDOWELL MITCHERFORD YANCEY IN PROGRESS McDOWELL MCS 21 W-521 US 70 TO NC 226. INSTALL CONCRETE 5.1 2286 2286 MEDIAN BARRIER.							PART HINDE	FR CONSTRUCTION	L BRIDGE DUE	CHASE OPDER CO	ITRACT (RPOC)								
BURCOMBE BURKE BURKE BURKE BURKE BURKE MCDIVISION 13 PROJECT MITIGATION. MCDOWELL MICHEL RUTHERFORD YANCEY MCDIVISION 13 PROJECT MITIGATION. MCDAWAGE MCDIVISION 13 PROJECT MITIGATION. MCDIVISION 14 PROJECT MITIGATION. MCDIVISION 14 PROJECT MITIGATION. MCDIVISION 14 PROJECT MITIGATION. MC	MITIGA	ATION PROJECTS					. Aux ONDL	001101110011011	. DANDOL I OF	O. WIGE ONDER GO									
HAZARD ELIMINATION PROJECTS McDOWELL US 221 W-5321 US 70 TO NC 226. INSTALL CONCRETE 5.1 2286 2286 MARION BYPASS MEDIAN BARRIER.	BUNCOMBE BURKE MADISON McDOWELL MITCHELL RUTHERFORD YANCEY		EE-4913		R	28123 28123													
McDOWELL US 221 W-5321 US 70 TO NC 226. INSTALL CONCRETE 5.1 2286 2286 MARION BYPASS MEDIAN BARRIER.							IN PROGRE	ESS											
UNDER CONSTRUCTION	HAZAR McDOWELL	US 221			5.1	2286 2286													
							UNDER CO	NSTRUCTION											

				TOTA	L PRI	OR					TYPE OF WO	ORK / ESTIMATED (COST IN THOUSAN	IDS / PROJECT	BREAKS			
		ID		PROJ	J YEA	.RS			STATE TI	RANSPORTATIO	N PROGRAM			DEVE	LOPMENTAL PR	ROGRAM		UNFUNDED
COUNTY	ROUTE/CITY	NUMBE	R LOCATION / DESCRIPTION LENGTH			OU) FUNDS	FY 2015	FY 2016	FY 2017	FY 2018	FY 2019	FY 2020	FY 2021	FY 2022	FY 2023	FY 2024	FY 2025	FUTURE YEARS
	RD ELIMINATION PROJECTS																	
BUNCOMBE BURKE	VARIOUS	W-5213	DIVISION 13 RUMBLE STRIPS, GUARDRAIL, SAFETY AND LIGHTING IMPROVEMENTS AT	2690) 26	90												
MADISON			SELECTED LOCATIONS.															
McDOWELL																		
MITCHELL																		
RUTHERFORD YANCEY																		
						DIVISION F	PURCHASE ORDE	R CONTRACT (DPOC	c) - IN PROGRESS									
	NCEMENT (CALL PROJECTS)								,				· '					
ALLEGHANY ASHE	VARIOUS	E-4975	BLUE RIDGE NATIONAL HERITAGE SITES. INTERPRETATIVE AND GATEWAY MARKERS.	576	5 5	76												
AVERY																		
BUNCOMBE																		
BURKE CALDWELL																		
CHEROKEE																		
CLAY																		
GRAHAM																		
HAYWOOD HENDERSON																		
JACKSON																		
MACON																		
MADISON McDOWELL																		
MITCHELL																		
POLK																		
RUTHERFORD SURRY																		
SWAIN																		
TRANSYLVANIA																		
WATAUGA WILKES																		
YANCEY																		
						LINDED CO	INSTRUCTION											
	_ PROJECTS																	
MITCHELL YANCEY	US 19E	R-2519*	SR 1336 (JACK'S CREEK ROAD) TO MULTI- 15.5 LANE SECTION WEST OF SPRUCE PINE.	172399	9 1065	99 T	C 32900 B	C 32900 B										
TANCLI			WIDEN TO MULTI-LANES. (INCLUDES B-3268).			۸	EAST OF SD 123	36 (JACKS CREEK RO	JAD) IN VANCEV C		IN VANCEV COLIN	ITV - LINDED CONST	DUCTION					
								EY COUNTY TO MULT	•									
						PI ANNING	/DESIGN IN PROC	GRESS										
MITCHELL	NEW ROUTE	R-5528	CONSTRUCT ACCESS ROAD OFF SR 1129 0.26	245	5 2		DEGICIT IIT I KO	<u> </u>										
		EX	(HENREDON ROAD).															
						UNDER CO	NSTRUCTION	_										
FEDER MITCHELL	RAL BRIDGE PROJECTS US 19E	DV E120	PRESERVATION OF BRIDGE NO. 16 OVER	2012	3 20	10												
WIITCHELL	U3 19E	REG	CLINCHFIELD RAILROAD AND NORTH TOE	2013	5 20	13												
		0	RIVER.			LINDES C	MCTDUOTICS											
MITCHELL	NC 226	B-5170	REPLACE BRIDGE NO. 29 OVER ROCK	1220) 1	UNDER CO 20 HFB	NSTRUCTION	1 	R 100	 	<u> </u>	 	۰			 		<u> </u>
WILLOUILLE	INO ZZU		CREEK.	1220	, I.	HFB		<u> </u>	1. 100	C 1000								
		HF																
MITCHELL	NC 226	B-5893	REPLACE BRIDGE NO. 19 OVER CUB CREEK.	245	5	HFB HFB		1						R 25	C 220			
		HF				пгв	1 1		1 1 1	1 1 1	1 1 1			1 1 1	C 220	1 1 1		

										TYPE (JF WORK /	DEVELOPMENTAL PROGRAM						
		ID			PROJ	YEARS		STATE	TRANSPORTA	TION PROGR	PAM			DEVE	LOPMENTAL PI	2023 FY 2024 FY 2		UNFUNDED
COUNTY	ROUTE/CITY		R LOCATION / DESCRIPTION	TOTAL PRICE PRICE	FUTURE YEARS													
FEDER	NO. IN. NO.																	
MITCHELL																		
MITCHELL		i 																
MITOTIELE																		
MITCHELL		B-5892			285									R 25	C 260			
BUNCOMBE BURKE MADISON McDOWELL MITCHELL	VARIOUS		BRIDGE REPLACEMENT PROJECTS AT		19909													
FOUR																		
MITIGA	FIRE FRANCE FRA																	
BUNCOMBE BURKE MADISON McDOWELL MITCHELL RUTHERFORD																		
						IN PROGRES	SS											
HAZAR	Temper Mile <u> </u>																	
BUNCOMBE BURKE MADISON McDOWELL MITCHELL RUTHERFORD		Page Page Page Page Page Page Page Pa																
	10 10 10 10 10 10 10 10																	
COLONY NOME NOME																		

DIVISION 13					TOTAL P	PRIOR					TYPE OF WO	RK / ESTIMATED	COST IN THOUSAN	DS / PROJECT I	BREAKS			
		ID			PROJ Y	'EARS			STATE TR	PANSPORTATIO	N PROGRAM		1	DEVE	LOPMENTAL PR	ROGRAM		UNFUNDED
COUNTY	ROUTE/CITY	NUMBER	LOCATION / DESCRIPTION	LENGTH		THOU) FUNDS	FY 2015	FY 2016	FY 2017	FY 2018	FY 2019	FY 2020	FY 2021	FY 2022	FY 2023	FY 2024	FY 2025	FUTURE YEAR
	CEMENT (CALL PROJECTS)																	
ALLEGHANY ASHE	VARIOUS	E-4975	BLUE RIDGE NATIONAL HERITAGE SITES. INTERPRETATIVE AND GATEWAY MARKERS.		576	5/6												
AVERY																		
BUNCOMBE																		
BURKE CALDWELL																		
CHEROKEE																		
CLAY																		
GRAHAM HAYWOOD																		
HENDERSON																		
JACKSON																		
MACON MADISON																		
McDOWELL																		
MITCHELL																		
POLK																		
RUTHERFORD SURRY																		
SWAIN																		
TRANSYLVANIA																		
WATAUGA WILKES																		
YANCEY																		
RURAI	PROJECTS					UNDER COI	NSTRUCTION						_					_
RUTHERFORD	US 221	R-2233*	SOUTH CAROLINA STATE LINE TO NORTH	18.2	310596 1°	15196 T												R 24500 B
			OF SR 1366 (ROPER LOOP ROAD). WIDEN TO MULTI-LANES WITH BYPASS OF)		T T		l					 					U 1700 BA
			RUTHERFORDTON ON NEW LOCATION.			T			R 19900 BB									C 73000 BA
						T			U 3000 BB			C 13325 BB	C 13325 BB	C 12225 DD	C 13325 BB			
						ΔΔ	SOUTH CAROLIN	NA STATE LINE TO S	OUTH OF FLOYD'S	CREEK - LINDER	CONSTRUCTION	C 13323 DD	_ C 13323 BB	C 13323 BB	C 13323 DD		<u> </u>	<u> </u>
								D'S CREEK TO NOR										
								4 BYPASS TO NORTH										
						DIV BB	NORTH OF US 74	4 BUSINESS TO NOR	TH OF SR 1366 (RC	PER LOOP ROAD)							
	DDO IDOTO					PLANNING/	DESIGN IN PROG	RESS					_					
URBAN RUTHERFORD	PROJECTS SR 2241 (OAK	U-5833	SR 2159 (PINE RIDGE ROAD) TO US 74.	0.6	3750	Т		1			R 400		1					
	STREET)		WIDEN EXISTING ROADWAY.			T					U 50							
		DIV				Τ]					C 3300] [
													_					_
FEDER RUTHERFORD	AL BRIDGE PROJECTS US 64	D 4011	REPLACE BRIDGE NO. 87 OVER BROAD		5570	400 HFB	R 470	1										1
KUTHEKFUKD	03 04	D-4011	RIVER.		5570	HFB	K 470	C 4700										
		HF																
RUTHERFORD	US 74 BYPASS	B-5876	REPLACE BRIDGE NO. 83 AND BRIDGE NO.		9240	NHPB							R 440	0 4400	0 4400			
		SW	84 OVER SECOND BROAD RIVER.			NHPB] [] [] [C 4400	C 4400			J
RUTHERFORD	SR 1007	B-5879	REPLACE BRIDGE NO. 167 OVER		1260	STPOFF							1			R 60		
	(PINE MOUNTAIN ROAD)	_ 5577	HEAVENERS CREEK.		.250	STPOFF											C 1200	
		DIV																
RUTHERFORD	SR 1178	B-5886	REPLACE BRIDGE NO. 58 OVER MOUNTAIN		1100	HFB								R 100				
	(MAPLE CREEK		CREEK.			HFB									C 1000			
	ROAD)	HF																
		111																
													_					

					TOTAL								TYPE OF V	WORK / E	ESTIMATED (COST IN T	HOUSAN	DS / PROJE	CI BRE	AKS					
		ID			PROJ COST					STATE	TRANSPOR	RTATION	PROGRAM	1				L	PEVELOP	MENTAL	PROGRA	М			UNFUNDED
COUNTY	ROUTE/CITY	NUMBE	R LOCATION / DESCRIPTION	LENGTH		(THOU) FUNDS	FY 2015	FY 2	2016	FY 2017	FY	2018	FY 2019)	FY 2020	F\	2021	FY 202	2	FY 2023	F'	Y 2024	FY 20	25	FUTURE YEARS
<u>FEDER A</u> RUTHERFORD	AL BRIDGE PROJECTS SR 1194 (APPLE STREET)	B-5889 HF	REPLACE BRIDGE NO. 265 OVER MAPLE CREEK.		330	HFB HFB												R 30) C	300					
RUTHERFORD	SR 1306 (BILLS CREEK ROAD)	B-5871 DIV	REPLACE BRIDGE NO. 628 OVER LAKE LUR DAM AND BROAD RIVER.	E	5250	STPOFF STPOFF										R	250	C 2500) C	2500					
RUTHERFORD	SR 1520 (ROCK ROAD)	B-4812 DIV	REPLACE BRIDGE NO. 35 OVER HOLLAND'S CREEK.		496	1 STPOFF STPOFF							R 45	С	450						П				
RUTHERFORD	SR 1538 (GREEN STREET)	B-5395 HF	REPLACE BRIDGE NO. 577 OVER HUNTING CREEK.		1150	200 HFB HFB	R 150	С	800																
RUTHERFORD	SR 1547 (STONECUTTER STREET)	B-5517 DIV	REPLACE BRIDGE NO. 293 OVER HOLLANDS CREEK.	5	1235	STPOFF STPOFF							R 110	С	1125						H				
RUTHERFORD	SR 1576 (EAST HIGH ROAD)	B-4632 DIV	REPLACE BRIDGE NO. 69 OVER CLINCHFIELD RAILROAD.		1683	1683																			
DUTUEDEADA	CD 457/	D 400/	DEDI AGE DDIDGE NO. 77 OVED DUZZUE		2000		NSTRUCTION	· 			l Rl	100	1	<u> </u>		ı 	-	<u> </u>	1 1		1 1				
RUTHERFORD	SR 1576 (EAST HIGH ROAD)	B-4986	REPLACE BRIDGE NO. 76 OVER PUZZLE CREEK.		2080	100 HFB HFB					ĸ	180	C 1800												
	00.4700	HF	DEDI 4 OF DDID OF NO. 500 OVED 114 DD		2.15	CTDOFF		. —			1	1 1		г					1 1		l bl	451			
RUTHERFORD	SR 1729 (BOLDEN GAP ROAD)	B-5877 DIV	REPLACE BRIDGE NO. 590 OVER HARD BARGAIN BRANCH.		945	STPOFF STPOFF															R	45	C 90	00	
RUTHERFORD	SR 1793 (MCKINNEY MILL)	B-5415 DIV	REPLACE BRIDGE NO. 88 OVER BRANCH OF SANDY RUN CREEK.		1485	STPOFF STPOFF													R	135	С	1350			
RUTHERFORD	SR 1907	BK-5123 DIV	REPLACE BRIDGE NO. 192 OVER SECOND BROAD RIVER.		635	635																			
RUTHERFORD	SR 1983 (HARMON ROAD)	B-5880 HF	REPLACE BRIDGE NO. 29 OVER WEBBS CREEK.		960	HFB HFB	NSTRUCTION - B	RIDGE PURC	CHASE ORD	ER CONTRAC	T (BPOC)					R	90	C 870							
RUTHERFORD	SR 2213 (CHURCH STREET)	B-5397 DIV	REPLACE BRIDGE NO. 51 OVER FLOYDS CREEK.		1360	150 STPOFF STPOFF		R	110	C 1100															
BUNCOMBE BURKE MADISON McDOWELL MITCHELL RUTHERFORD YANCEY	VARIOUS	BD-5113	DIVISION 13 PURCHASE ORDER CONTRACT BRIDGE REPLACEMENT PROJECTS AT SELECTED LOCATIONS.		19909	17909 STPOFF STPOFF																			
		DIV																							
						PART UNDE	R CONSTRUCTION	ON - BRIDGE	PURCHAS	E ORDER CO	ITRACT (BP	POC)													

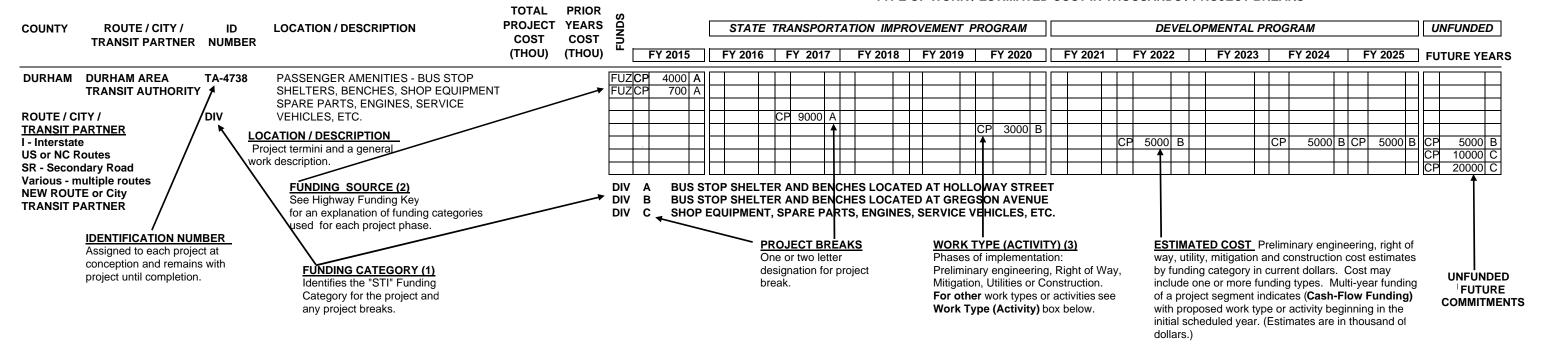
Total Final Fina	FUTURE YEARS
MINICAND RESIDENT MINICAND RES	FUTURE YEARS
BINDER WHOLE SHOULD EAST WORD US AND STORE STATE ALL MANDELS PROJECT MITACATON. 2012 2012 2013 2013 2013 2013 2013 2013	
MINGS MASON	
MODERS	
MICHEN CORD MITHER FORD MATCHEN PROJECTS MATC	
######################################	
M PROCESS N PROCESS	
### PROCRES ### P	
MAZARD ELIMINATION PROJECTS RUTHERFORD SR 1018 W-5310 US-64US 74 TO SR 1001 INSTALL CIGARRINAL AT SELECTED LOCATIONS.	
### REPORT REPORT	
SUBSCRIPE VARIOUS VASIOUS VA	
BUBICOMIE BUBICOM BUBI	
BURCOMBE VARIOUS W-5213 DIVISION 13 RURBE STRIPS GUARDRAIL 2400 2490 MAISSON MCCOWFELL MITCHELL RUTCHELL RUTCH	
MAISSON MADSON MADSON MADONEL MICHEL RUTHERFORD VANCEY DIVISION PURCHASE ORDER CONTRACT (IDPOC) - IN PROGRESS DIVISION PURCHASE ORDER CONTRA	
MAUSUN MICHER CONTRACT (OPOC) - IN PROGRESS ENHANCEMENT (CALL PROJECTS) ASSIE RURGEN VARIOUS BURGE BURGE CALDWELL CHEROKEE CALDWELL CHEROKEE CALAW ANNOOO HEAMINGSON MACON MA	
MICHEL ROUTH SPRORD YANCEY ***PANCEMENT CALL PROJECTS** ALLEAMY VARIOUS E-4975 BLUE RIDGE NATIONAL HERITAGE SITES. NOTE ASSIE BUCKOMBE BUNCOMBE BUNCOMBE BUNCOMBE CALIDWELL CALIDWELL CALIDWELL CALIDWELL CALIDWELL CALIDWELL CALIDWELL CALIDWELL CALIDWELL CLAY GRAHAM HAVWOOD HENDERSON JACKSON MACON MACION MACION MACION MACION MACION MACION MCOWELL MITCHELL L HENDERSON MCOWELL MITCHELL HENDERSON MCOWEN MCOWELL MITCHELL HENDERSON MCOWEN MCOWELL MITCHELL HENDERSON MCOWEN MCOW	
RUTHERFORD VANICEY DIVISION PURCHASE ORDER CONTRACT (DPOC) - IN PROGRESS DIVISION PURCHASE ORDER CONTRACT (DPOC) - IN PROGRESS DIVISION PURCHASE ORDER CONTRACT (DPOC) - IN PROGRESS ALECHANY VARIOUS E-4975 BLUE RIDGE NATIONAL HERITAGE SITES 576 76 ASHE AVERY SURVIVED NATIONAL HERITAGE SITES 10 10 10 10 10 10 10 1	
ENHANCEMENT (CALL PROJECTS) ALLECHANY VARIOUS E-497s BLUE RIDGE NATIONAL HERITAGE SITES. INTERPRETATIVE AND GATEWAY MARKERS. ASHE BURKC CALDWELL CHEROKEE CLAY GRAHAM HAWROOD HENDERSON JACKSON MACON MADISON MEDOWELL MITCHELL MITC	
ENHANCEMENT (CALL PROJECTS) ALLEGHANY VARIOUS E-4975 ASHE AVERY BUINCOMBE BURKE CALOWELL CHEROKEE CLAV GRAHAM HAYWOOD HENDERSON JACKSON MACON MADION MADION MADIONELL MCDWELL	
ENHANCEMENT (CALL PROJECTS) ALLEGHANY VARIOUS E-4975 ASHE AVERY BUNCOMBE BURKE CALOWELL CHEROKEE CLLAY GRAHAM HAYWOOD HENDERSON JACKSON MACON MACON MACON MADDOWELL MITCHELL BUR RIGGE NATIONAL HERITAGE SITES. 576 576 576 576 576 576 576 576 576 576	
ALLEGHANY VARIOUS E-4975 BLUE RIDGE NATIONAL HERITAGE SITES. 576 576 ASHE ASHE BUNCOMBE BURKE CALDWELL CHEROKEE CLAY GRAHAM HAYWOOD HENDERSON JACKSON MACON MACON MACON MACDOWELL MADDOWELL MCDOWELL MCDOWEL	
ASHE INTERPRETATIVE AND GATEWAY MARKERS. AVERY BUNCOMBE BURKE CALDWELL CHEROKEE CLAY GRAHAM HAYWOOD HENDERSON JACKSON MACON MACON MACON MADISON MCDOWELL MITCHELL MI	
AVERY BUNCOMBE BURKE CALDWELL CHEROKEE CLAY GRAHAM HAYWOOD HENDERSON JACKSON MACON MAISON MACON MAIDON MCDOWELL MITCHELL MITCHELL	
BURKE CALDWELL CHEROKEE CLAY GRAHAM HAYWOOD HENDERSON JACKSON MACON MADISON MEDOWELL MITCHELL	
CALDWELL CHEROKEE CLAY GRAHAM HAYWOOD HENDERSON JACKSON MACON MACON MADISON MEDOWELL MITCHELL	
CHEROKEE CLAY GRAHAM HAYWOOD HENDERSON JACKSON MACON MADISON McDOWELL MITCHELL	
CLAY GRAHAM HAYWOOD HENDERSON JACKSON MACON MADISON McDOWELL MITCHELL	
HAYWOOD HENDERSON JACKSON MACON MADISON McDOWELL MITCHELL	
HENDERSON JACKSON MACON MADISON McDOWELL MITCHELL	
JACKSON MACON MADISON McDOWELL MITCHELL	
MADISON McDOWELL MITCHELL	
McDOWELL MITCHELL	
MITCHELL	
TOLK	
RUTHERFORD	
SURRY SWAIN	
TRANSYLVANIA	
WATAUGA	
WILKES YANCEY	
TANCLI	
UNDER CONSTRUCTION	
RURAL PROJECTS MITCHELL US 19E R-2519* SR 1336 (JACK'S CREEK ROAD) TO MULTI- 15.5 172399 106599 T C 32900 B D C 32900 B D D D D D D D D D D	$\neg \vdash \vdash$
YANCFY LANE SECTION WEST OF SPRUCE PINE.	
WIDEN TO MULTI-LANES. (INCLUDES B-3268). A EAST OF SR 1336 (JACKS CREEK ROAD) IN YANCEY COUNTY. TO NO. 80 IN YANCEY COUNTY - UNDER CONSTRUCTION	
TRN B NC 80 IN YANCEY COUNTY TO MULTI-LANES WEST OF SPRUCE PINE IN MITCHELL COUNTY - RIGHT OF WAY IN PROGRESS	
PLANNING/DESIGN IN PROGRESS	

					TOTAL							URK / ESTIMATED		ND3/FROJECT	DREAKS			
		ID			PROJ COST	YEARS COST			STATE TI	RANSPORTATIO	N PROGRAM			DEVL	ELOPMENTAL PR	ROGRAM		UNFUNDED
COUNTY	ROUTE/CITY	NUMBER	R LOCATION / DESCRIPTION	LENGTH		(THOU) FUNDS	FY 2015	FY 2016	FY 2017	FY 2018	FY 2019	FY 2020	FY 2021	FY 2022	FY 2023	FY 2024	FY 2025	FUTURE YEARS
	AL PROJECTS																	
MADISON YANCEY	US 19	R-2518*	I-26 (US 23) TO SR 1336 (JACK'S CREEK ROAD). WIDEN ROADWAY TO MULTI-LANES	13.8 S.	147947	147947												
TANGET			,			Α	I-26 TO FAST OF	THE YANCEY COUN	NTY LINF - LINDER	CONSTRUCTION								
								ON COUNTY LINE TO			NDER CONSTRU	JCTION						
FED	ERAL BRIDGE PROJECTS																	·
YANCEY	NC 80	B-5864	REPLACE BRIDGE NO. 49 OVER BROWNS		620	100 HFB			R 50									
		HF	CREEK.			HFB				C 470								
YANCEY	SR 1102	B-5401	REPLACE BRIDGE NO. 184 OVER CREEK.		1420	100 STPOFF			R 120			 	1					
TANGLI	(CAT TAIL CREEK)	D-3401	REI EAGE BRIDGE NO. 104 OVER CREEK.		1420	STPOFF			120	C 1200								
		DIV																
YANCEY	SR 1128	B-4848	REPLACE BRIDGE NO. 3 OVER POSSUM		1010	160 HFB			R 75	0 775								
	(POSSOM TROT		TROT CREEK.			HFB				C 775								
	ROAD)	HF																
YANCEY	SR 1134	B-5894	REPLACE BRIDGE NO. 2 OVER BALD CREEK	(.	1210	HFB								R 110				
	(OSSIE GOUGE ROAD)	ПЕ				HFB							J		C 1100			
VANCEV	CD 11F0	HF	REPLACE BRIDGE NO. 156 OVER COLBERT		2/0	STPOFF						D 20	1				 	
YANCEY	SR 1158 (COLBERTS CREEK)	B-5867	CREEK.		360	STPOFF						R 20	C 340					
	,	DIV																
YANCEY	SR 1308	B-4851	REPLACE BRIDGE NO. 31 OVER LITTLE		131	131												
	(DOUBLE ISLAND ROAD)	DIV	BRUSH CREEK.															
		DIV				CONSTRUC	TION ELIMPED WI	TH STATE LEGISLA	ATIVE DDINGE DDG	CDAM ELINDS (17)	DD 12 D 104\							
YANCEY	SR 1395	B-5881	REPLACE BRIDGE NO. 120 OVER JIM CREEK	(.	275	HFB	SHOW I GNDED WI	III STATE ELOISEA	ATIVE BRIDGET RO	OKAWI ONDS (17)	51 .13.18.100)		R 25				T	
	(BALD MOUNTAIN ROAD)					HFB								C 250				
		HF																· .
YANCEY	SR 1395	BK-5126	REPLACE BRIDGE NO. 119 OVER BALD MOUNTAIN CREEK.		1014	1014												
		DIV																
BUNCOMBE	VARIOUS	BD-5113	DIVISION 13 PURCHASE ORDER CONTRACT		19909		R 200	IDGE PURCHASE C	ORDER CONTRACT	(BPOC)	1 	- 	1	\top			 	
BURKE	7.11.000	55 01.10	BRIDGE REPLACEMENT PROJECTS AT			STPOFF	C 1800											
MADISON			SELECTED LOCATIONS.															
McDOWELL MITCHELL																		
RUTHERFORD																		
YANCEY		DIV																
		DIV																
						PART UND	ER CONSTRUCTIO	N - BRIDGE PURCH	HASE ORDER CON	TRACT (BPOC)								
<u>miti</u> Buncombe	GATION PROJECTS VARIOUS	EF 4012	ECOSYSTEM ENHANCEMENT PROGRAM FO	D	20122	20122												
BURKE	CUUIAAV	EE-4913	DIVISION 13 PROJECT MITIGATION.	T.	28123	20123												
MADISON																		
McDOWELL MITCHELL																		
RUTHERFORD																		
YANCEY																		
						IN DDGGG	-00											
						IN PROGRE	-55											

HIGHWAY PROGRAM

DIVISION 13

					TOTAL	PRIOR					TYPE OF WOR	RK / ESTIMATED C	COST IN THOUSAN	DS / PROJECT E	BREAKS			
		ID			PROJ	YEARS			STATE TR	PANSPORTATIOI	I PROGRAM			DEVE	LOPMENTAL PR	OGRAM		UNFUNDED
COUNTY	ROUTE/CITY	ID Number	R LOCATION / DESCRIPTION	LENGTH	(THOU)	COST (THOU) FUNDS	FY 2015	FY 2016	FY 2017	FY 2018	FY 2019	FY 2020	FY 2021	FY 2022	FY 2023	FY 2024	FY 2025	FUTURE YEARS
HAZARI	D ELIMINATION PROJECTS																	
BUNCOMBE BURKE MADISON McDOWELL MITCHELL RUTHERFORD YANCEY	VARIOUS	W-5213	DIVISION 13 RUMBLE STRIPS, GUARDRAIL, SAFETY AND LIGHTING IMPROVEMENTS AT SELECTED LOCATIONS.		2690	2690												
YANCEY																		
-						DIVISION P	PURCHASE ORDER	CONTRACT (DPOC)) - IN PROGRESS									
	CEMENT (CALL PROJECTS)																	
ALLEGHANY ASHE	VARIOUS	E-4975	BLUE RIDGE NATIONAL HERITAGE SITES. INTERPRETATIVE AND GATEWAY MARKERS	i.	576	576												
AVERY				•														
BUNCOMBE																		
BURKE																		
CALDWELL																		
CHEROKEE																		
CLAY																		
GRAHAM																		
HAYWOOD																		
HENDERSON JACKSON																		
MACON																		
MADISON																		
McDOWELL																		
MITCHELL																		
POLK																		
RUTHERFORD																		
SURRY																		
SWAIN TRANSYLVANIA																		
WATAUGA																		
WILKES																		
YANCEY																		
						UNDER CO	INSTRUCTION											



(1) FUNDING CATEGORY

DIV - Division

HF - State Dollars (Non-STI)

REG - Regional

SW - Statewide

(2) FUNDING SOURCES KEY

C - City L - Local CMAQ - Congestion Mitigation

DP - Discretionary or Demonstration FBUS - Capital Program - Bus Earmark (5309)

FED - Federal Rail Funds

FEPD - Elderly and Persons with Disablity (5310)

FF - Federal Ferry

FLAP - Federal Lands Access Program

FMOD - Fixed Guideway Modifications

FMPL - Metropolitan Planning (5303)

FNF - New Freedom Program

FNS - New Starts - Capital (5309)

FNU - Non Urbanized Area Formula Program (5311)

FSPR - State Planning and Research

FUZ - Urbanized Area Formula Program (5307)

HP - Federal-Aid High Priority

JARC - Job Assistance and Reverse Commute (3037)

O - Other

RR - Rail-Highway Safety

RTAP - Rural Transit Assistance Program

S - State

S (M) - State Match

SMAP - Operating Assistance and State Maintenance

SRTS - Safe Routes to School

STAT - State

STHSR - Stimulus High Speed Rail

STPDA - Surface Transportation Program - Direct Attributable

STPE - Surface Transportation Program, Enhancements

STPEB - Surface Transportation Program, Enhancements (Bike)

T - State Highway Trust Funds

T2001 - State Rail Funds

TAP - Transportation Alternatives Program

TIGER DISC - TIGER Discretionary Grants

(3) WORK TYPE (ACTIVITY)

A - Acquisition

AD - Administrative

C - Construction

CP - Capital

I - Impementation

O - Operations

Oc - OPS Funded Capital

PE - Preliminary Engineering

PL - Planning / Design

R - Right-of-Way

					TOTAL	PRIOR							Т	TYPE OF	WORK	/ ESTIMA	TED COS	ST IN TI	HOUSANI	OS / PROJE	CT BREA	KS				
		ID			PROJ COST	YEARS				STA	ATE TRA	INSPORTA	ATION PI	ROGRAI	М					Di	EVELOPN	IENTAL PRO	OGRAM		L	UNFUNDED
COUNTY	ROUTE/CITY	NUMBER	R LOCATION / DESCRIPTION	LENGTH		(THOU) FUNDS	FY 2015		FY 2016	FY 20	017	FY 201	18	FY 201	19	FY 202	0	FY	2021	FY 2022	!	FY 2023	FY 2024	FY 2025	FU	TURE YEARS
AVIATIO	ON PROJECTS							_								_										
BUNCOMBE	ASHEVILLE REGIONAL AIRPORT (AVL)	AV-5775 REG	WRIGHT BROTHERS WAY ROAD EXTENSION		3000	T 0		E															C 300 C 2700			
DUMOONDE	ACUEVILLE DECIONAL		AUDELE D IMPROVEMENTS DROOPAN		07450	Т	<u> </u>	: -	 			C 30	ol I				_					<u> </u>		 	— —	
BUNCOMBE	ASHEVILLE REGIONAL AIRPORT (AVL)	AV-5735 REG	AIRFIELD IMPROVEMENTS PROGRAM - RUNWAY CONSTRUCTION		37452	0						C 3715														
BICYCL	E AND PEDESTRIAN PROJE	CTS																								
BUNCOMBE	SR 2002 (RICEVILLE ROAD)		US 70 (TUNNEL ROAD) TO BULL MOUNTAIN ROAD. CONSTRUCT SIDEWALK.	0.4	600	TAP L L TAP L												PE PE	72 18	R 60	C	360 90				
		DIV																								
BUNCOMBE	NEW ROUTE	EB-5547 DIV	CONSTRUCT NEW MULTI-USE PATH FROM EXISTING FLAT CREEK GREENWAY TRAILHEAD NEAR STATE STREET AND CHARLOTTE STREET TO EXISTING RIVERSIDE GREENWAY NEAR RIVERSIDE PARK AND EXTENSION WEST OF NC 9 NEAR EXISTING CULVERT.		150	STPDA L STPDA L		PE PE R	80																	
BUNCOMBE HAYWOOD HENDERSON MADISON TRANSYLVANIA	VARIOUS	U-5535	FRENCH BROAD RIVER MPO TRANSPORTATION ALTERNATIVES (TA) PROGRAM.		4013	TAP L		C		C 2	73	C 29	-	C 290 C 73	3	C 290 C 73		C	73	C 290 C 73	C	290 73	C 290 C 73	C 290 C 73	3 E	
TRANSTEVANIA		DIV																								
BUNCOMBE	ASHEVILLE	EB-5629 TRN	CLINGMAN FOREST GREENWAY AND TOWN BRANCH GREENWAY CONSTRUCTION, PHASE I. EAST OF THE RIVERWAY AREA, SOUTHSIDE, WECAN, AND SOUTH FRENCH BROAD NEIGHBORHOODS.		200	L	C 200												1			l				
			BROND NEIGHBORNOODS.			PI ANNING.	, DESIGN, RIGHT	OF WAY	Y. CONSTRU	CTION, AND	FUNDING	BY CITY (OF ASHEV	/II I F												
PUBLIC	TRANSPORTATION PROJE	CTS				. 2	, 220.0.1, 11.0.11	· · · · · · ·	.,	0.110.11,7.112		33. 0														
BUNCOMBE	ASHEVILLE REDEFINES TRANSIT	TM-6144 HF	FTA 5307 ASHEVILLE URBANIZED AREA ALLOCATION SET ASIDE FOR JOB ACCESS REVERSE COMMUTE PROJECTS		1106		O 553 O 553																			
BUNCOMBE	ASHEVILLE REDEFINES TRANSIT	TN-5007 HF	OPERATING ASSISTANCE - NEW FREEDOM - URBAN		2718	778 <u>FNF</u>	O 388	0	194	0 1	94	0 19	4 (0 19	14	O 194		0	194	O 194	0	194				
BUNCOMBE	ASHEVILLE REDEFINES TRANSIT	TO-4705 HF	OPERATING ASSISTANCE		44578		O 4168 O 1864	0		0 20	984	O 208-		O 208- O 93:		O 2084 O 932			932	O 3016 O 932	0	3016 932				
BUNCOMBE	ASHEVILLE REDEFINES TRANSIT	TP-5113	PLANNING ASSISTANCE		780	130 FMPL		СР	65	СР	65	CP 6	5 CI	P 6	5 C	CP 65		СР	65	CP 65	СР	65				
BUNCOMBE	ASHEVILLE REDEFINES TRANSIT	TS-5102 HF	SAFETY & SECURITY - MIN. 1% SET ASIDE		95	25 FUZ	FY 2011 allocation CP 14	CP	7	СР	7	СР	7 CI	Р	7 C	CP 7		СР	7	CP 7	СР	7				
BUNCOMBE	MOUNTAIN MOBILITY - BUNCOMBE		CAPITAL		732	211 FNU	CP 521) [
BUNCOMBE	MOUNTAIN MOBILITY - BUNCOMBE		ADMINISTRATION		6254	1764 FNU FNU	O 858	0	454	0 4	154	0 45	4 (0 45	4	O 454		0	454	O 454	0	454			$\exists E$	
		ПГ																								

					TOTAL							TYPEC	JF WURK/I	ESTIMATED		HOUSANDS	S/PROJECT	DKEAKS			
		ID			PROJ COST	YEARS COST				STATE T	RANSPORTA	TION PROGRA	AM				DEVE	LOPMENTAL PR	ROGRAM		UNFUNDED
COUNTY	ROUTE/CITY	NUMBER	LOCATION / DESCRIPTION	LENGTH		(THOU) FUNDS	FY 2015	FY	2016	FY 2017	FY 2018	FY 2	019	FY 2020	FY	2021	FY 2022	FY 2023	FY 2024	FY 2025	FUTURE YEARS
PUBLI	C TRANSPORTATION PROJEC	TS					_														
BUNCOMBE	ASHEVILLE REDEFINES TRANSIT	TA-5164 HF	REPLACEMENT BUSES		450	L STPDA			C	P 90 P 360											
BUNCOMBE	ASHEVILLE REDEFINES TRANSIT	TG-4704 HF	ROUTINE CAPITAL - BUS STOP SHELTERS, BENCHES, SHOP EQUIPMENT, SPARE PARTS, ENGINES, FAREBOX, SERVICE VEHICLES, ETC		1350	350 FUZ (CP 200	СР	100 C	P 100	CP 100	CP	100 CP	100	СР	100 C	CP 100	CP 100			
BUNCOMBE HENDERSON	ASHEVILLE REDEFINES TRANSIT	TM-5138 HF	BUNCOMBE COUNTY - BLACK MOUNTAIN TRAILBLAZER SERVICE JOB ACCESS REVERSE COMMUTE OPERATING ASSISTANCE		434	201 01	0 115 0 115														
BUNCOMBE	ASHEVILLE REDEFINES TRANSIT	TM-5163 HF	CITY OF ASHEVILLE ADMINISTRATIVE OVERSIGHT OF 5316 JARC PROJECTS IN ASHEVILLE URBANIZED AREA FROM FY 201 2016	3-	44	23 JARC A	AD 21														
BUNCOMBE	ASHEVILLE REDEFINES TRANSIT	TM-5315 HF	ASHEVILLE TRANSIT - LIMITED SUNDAY SERVICE ON Nine ROUTES - OPERATING FUNDING		160	571110	O 80 CP 80														
BUNCOMBE HAYWOOD	ASHEVILLE REDEFINES TRANSIT	TM-5320 HF	FY 2011 FTA SECTION 5316 JARC (STATEWIDE ALLOCATION) OPERATING ASSISTANCE FOR JARC PROJECTS IN ASHEVILLE URBANIZED AREA INCLUDING MOUNTAIN MOBILITY (BUNCOMBE), MOUNTAIN PROJECTS (HAYWOOD AND ASHEVILLE TRANSIT)		534		O 267 O 267														
BUNCOMBE	ASHEVILLE REDEFINES TRANSIT	TM-5006 HF	OPERATING ASSISTANCE		4290	1230 JARC	0 612	0	306	O 306	O 306	0 3	306 O	306	0	306	O 306	0 306			
AVIAT	ION PROJECTS																				
BURKE	FOOTHILLS REGIONAL AIRPORT (MORGANTON- LENOIR AIRPORT-MRN)	AV-5765 DIV	PARTIAL PARALLEL TAXIWAY - RUNWAY 3 END (DESIGN/CONSTRUCTION)		9531	T 0												C 4288 C 477	C 4289 C 477		
BURKE	FOOTHILLS REGIONAL AIRPORT (MORGANTON- LENOIR AIRPORT-MRN)	AV-5766 DIV	LAND ACQUISITION - RUNWAY 3 APPROACH/NEW APPROACH LIGHTS		942	T O													R 848 R 94		
BICYC	LE AND PEDESTRIAN PROJEC	TS.																			
ALEXANDER BURKE CALDWELL CATAWBA	VARIOUS	U-5546 DIV	GREATER HICKORY MPO TRANSPORTATION ALTERNATIVES (TA) PROGRAM.	V	3575	L TAP	R 60 R 15 C 600 C 150	R R C	20 5 200 50	R 20 R 5 C 200 C 50	R 20 R 5 C 200 C 50	R C 2	20 R 5 R 200 C	20 5 200 50	R R C	20 5 200 50	R 20 R 5 C 200 C 50				
PUBLI	C TRANSPORTATION PROJEC	TS													-						
ALEXANDER BURKE CALDWELL CATAWBA	WESTERN PIEDMONT REGIONAL TRANSPORTATIOI	TA-6556	CAPITAL		339	L (CP 271 CP 34 CP 34														
ALEXANDER BURKE CALDWELL CATAWBA	WESTERN PIEDMONT REGIONAL TRANSPORTATION	TA-6501	REPLACEMENT VAN		908	402 FNU (CP 46	СР	138	T	CP 92	CP	46 CP	46	СР	46 C	CP 46	CP 46			
		HF																			

PRINCE P						TOTAL						11FE OF WC	JRK / ESTIMATED		INDO / FRUJEUI	DIVEW/2			
Column C			ID						_	STATE	TRANSPORTATIO	ON PROGRAM			DEV	ELOPMENTAL PR	ROGRAM		UNFUNDED
MEMORY RECORDS ON THE PROPERTY OF THE PROPERTY RECORDS ON THE PROPERTY RECORDS	COUNTY	ROUTE/CITY		LOCATION / DESCRIPTION	LENGTH			FY 2015	FY 2016	FY 2017	FY 2018	FY 2019	FY 2020	FY 2021	FY 2022	FY 2023	FY 2024	FY 2025	FUTURE YEARS
MICHAEL MICHAEL STREET STR																			
NAME OF COLUMN SANDON AND COLU	BURKE CALDWELL			BENCHES, SHOP EQUIPMENT, SPARE PARTS, ENGINES, FAREBOX, SERVICE		392	192 <u>FNU</u>	CP 40	CP 20	CP 20	CP 20	CP 20	CP 20	CP 20	CP 20	CP 20			
NAME OF COLUMN SANDON AND COLU																			
MANADAM M MOSTERMEMBER 1 MASS SAMPLE MATERIAL MASS SAMPLE MASS	BURKE CALDWELL			BENCHES, SHOP EQUIPMENT, SPARE PARTS, ENGINES, FAREBOX, SERVICE		738	238 FUZ	CP 100	CP 50	CP 50	CP 50	CP 50	CP 50	CP 50	CP 50	CP 50			
MARKER MEDICAN TRANSPORTATION PROPERTIES MARKET MARKET 1975 19			ПГ																
ALEXANDER MUST TREATMENT TO ATTAIN PREVENTIVE MORTEDANCE 9925 025 027 028 029 02 020 02 000 02 02	BURKE CALDWELL		TG-6142A	ROUTINE CAPITAL - SERVICE VEHICLE		121	43 FNU		CP 39					CP 39					
Survey California Califor			HF																
Section Figure Section Figure Section Figure Section Figure Section	BURKE CALDWELL			PREVENTIVE MAINTENANCE		5925	925 FUZ	Oc 1000	Oc 500	Oc 500	Oc 500	Oc 500	Oc 500	Oc 500	Oc 500	Oc 500			
MESTAR PIETMANT RECOMAL TRANSPORTATION FERDINAL RECOMAL TRANSPORTATION ADMINIT TRACES TO SHEWILLE SECTION STILE FERDINAL RECOMAL TRANSPORTATION ADMINIT TRACES TO RECOMAL TRANSPORTATION ADMINIT TRACES TO RECOMAL TRANSPORTATION FERDINAL RECOMAL TRANSPORTATION FERDINAL RECOMAL TRANSPORTATION ADMINIT TRACES TO RECOMAL TRANSPORTATION FERDINAL RECOMAL TRANSPORTA			HF																
BURKE CALIVANELA RECORDAL TRANSPORTATION FINANCIA RECORDAL TRANSPORTATION ADMINI TRANSIT VEHICLE FINANCIA RECORDAL TRANSPORTATION ADMINI TRANSIT VEHICLE FINANCIA RECORDAL TRANSPORTATION FINANCIA RECORDAL TRANSPORTATION FINANCIA RECORDAL TRANSPORTATION ADMINI TRANSIT VEHICLE FINANCIA RECORDAL TRANSPORTATION ADMINI TRANSPORTATION	AL EVANDED	WESTERN DIFFMONT	TC 4774D	ODEDATING ACCISTANCE ADA		14/2					Oc. 111	Oc. 111	Oc. 111	Oc. 111	Oc. 111	Oc. 111		 	·
ALEXANDER REGIONAL RANSPORTATION TRANSPORTATION T	BURKE CALDWELL					1403	353 102	00 222	00 111	1001 1111	1001 1111	100 1111		<u> </u>	1001 1111				
ALEXANDER MESTERN PIEDMONT TK-5181 ADMINISTRATION 4976 1426 FNU 0 710			HF																
ALEXANDER REGIONAL TRANSPORTATION METEROPETON THAT THAT THAT TRANSPORTATION ALEXANDER REGIONAL TRANSPORTATION METEROPETON TRANSPORTATION ADMIN. TRANSPORTATION ADMIN. TRANSPORTATION ADMIN. TRANSPORTATION ADMIN. METEROPETON TRANSPORTATION METEROPET	BURKE		TK-5181	ADMINISTRATION		4976	1426 FNU				0 355	O 355	O 355	O 355	O 355	O 355			
ALEXANDER WESTERN PIEDMONT TM-6108 OPERATING ASSISTANCE - NON-URBAN 2638 798 LARC O 368 O 184 O																			
BURKE CALDWELL CATAWBA REGIONAL TRANSPORTATION CATAWBA HF BURKE ASHEVILLE REDEFINES TRANSIT TRANSIT TRANSIT TRANSIT TRANSOPRIATION ADMIN. HF CALLOCATION of \$316 FUNDS TRANSPORTATION ADMIN. HF TRANSPORTATION ADMIN. TA-6507 TRANSPORTATION ADMIN. HF HF HF ALEXANDER CALDWELL CATAWBA HF REGIONAL TRANSPORTATION TABLES HF TRANSPORTATION ADMIN. TA-6507 TRANSPORTATION ADMIN. HF CALDWELL CATAWBA HF REGIONAL TRANSPORTATION ADMIN. TA-6507 TRANSPORTATION ADMIN. HF CP 362 CP 362 CP 362 CP 362 CP 362			HF																
HF BURKE ASHEVILLE REDEFINES TRANSIT	BURKE CALDWELL		TM-6108	OPERATING ASSISTANCE - NON-URBAN		2638	798 JARC	O 368	O 184	0 184	0 184	0 184	0 184	0 184	O 184	0 184			
TRANSIT PROGRAM ADMINISTRATION of STATEWIDE ALLOCATION of 5316 FUNDS	CATAWBA		HF																
BURKE CALDWELL CATAWBA HF ALEXANDER WESTERN PIEDMONT TA-4928 EXPANSION BUS 1086 FUZ CP 362 BURKE REGIONAL TRANSPORTATION	BURKE			PROGRAM ADMINISTRATION of STATEWIDE	:	21	JARC	AD 21											
HF ALEXANDER WESTERN PIEDMONT TA-4928 EXPANSION BUS 1086 FUZ CP 362 CP	BURKE CALDWELL	TRANSPORTATION ADMIN.	TA-6507	REPLACEMENT - LIGHT TRANSIT VEHICLE		2934	634 <u>FNU</u>	CP 460	CP 230	CP 230	CP 230	CP 230	CP 230	CP 230	CP 230	CP 230			
ALEXANDER WESTERN PIEDMONT TA-4928 EXPANSION BUS 1086 FUZ CP 362	CATAWBA		HF																
	BURKE CALDWELL			EXPANSION BUS		1086	FUZ	CP 362			CP 362			CP 362					
CATAWBA HF	CATAWBA		HF																
														_					

					TOTAL						I TPE OF W	URK / ESTIMATED	COST IN THOUSAL	ND3 / PROJECT	DKEAKS			
		ID			PROJ COST				STATE	TRANSPORTATIO	N PROGRAM			DEV	ELOPMENTAL PR	OGRAM		UNFUNDED
COUNTY	ROUTE/CITY	NUMBER	LOCATION / DESCRIPTION	LENGTH	(THOU)	(THOU) FUNDS	FY 2015	FY 2016	FY 2017	FY 2018	FY 2019	FY 2020	FY 2021	FY 2022	FY 2023	FY 2024	FY 2025	FUTURE YEARS
PUBLIC	C TRANSPORTATION PROJECT																	
ALEXANDER BURKE CALDWELL CATAWBA	WESTERN PIEDMONT REGIONAL TRANSPORTATION	TA-4929	REPLACEMENT VAN		812	164 FUZ	CP 108		CP 108			CP 108	CP 108	CP 108	CP 108		11 1	
		HF																
ALEXANDER BURKE CALDWELL CATAWBA	WESTERN PIEDMONT REGIONAL TRANSPORTATIOI		REPLACEMENT BUS		1434	157 FUZ	CP 557	CP 180		CP 180		CP 180		CP 180				
		HF																
							2012-2018 BOT appı	roval										·
ALEXANDER BURKE CALDWELL CATAWBA	WESTERN PIEDMONT REGIONAL TRANSPORTATION	TA-4928B HF	EXPANSION - LIGHT TRANSIT VEHICLE - CMAQ APP#HU5		122	CMAQ	CP 122		11 1		111				11 1	11 1		
							-1 -1		I al ad		1 -11							
ALEXANDER BURKE CALDWELL CATAWBA	WESTERN PIEDMONT REGIONAL TRANSPORTATION		OPERATING ASSISTANCE - SMALL-URBAN		390	90 <u>FNF</u>	O 60	O 30	O 30	O 30	O 30	0 30	0 30	0 30	O 30	 	11 1	
		HF																
ALEXANDER BURKE CALDWELL CATAWBA	WESTERN PIEDMONT REGIONAL TRANSPORTATION	TO-4733	OPERATING ASSISTANCE		26830		O 4964 O 408	O 2796 O 204	O 2796 O 204	O 2796 O 204	O 1046 O 204	O 1046 O 204	O 1046 O 204	O 1000 O 204	O 1046 O 204			
CATAWDA		HF																
						see amendr	ment #2 of 2012-201	8 STIP BOT apvd	March 2012									
ALEXANDER BURKE CALDWELL CATAWBA	WESTERN PIEDMONT REGIONAL TRANSPORTATION	TO-6109	OPERATING ASSISTANCE		2586		O 392	O 196	0 196	0 196	0 196	0 196	0 196	O 196	O 196			
		HF																
ALEXANDER BURKE CALDWELL CATAWBA	WESTERN PIEDMONT COUNCILOF GOVERNMENTS	TP-5106	PLANNING ASSISTANCE - 5303		553	157 <u>FMPL</u>	CP 84	CP 42	CP 34	CP 34	CP 34							
		HF																
ALEXANDER BURKE CALDWELL CATAWBA	WESTERN PIEDMONT REGIONAL TRANSPORTATIOI	TP-4733A	PLANNING ASSISTANCE		2281	811 FUZ	CP 420	CP 210										
		HF																
ALEXANDER BURKE CALDWELL CATAWBA	WESTERN PIEDMONT REGIONAL TRANSPORTATIOI	TP-4733B	PLANNING ASSISTANCE		681	331 FUZ	CP 100	CP 50										
5		HF																
ALEXANDER BURKE CALDWELL CATAWBA	WESTERN PIEDMONT REGIONAL TRANSPORTATIOI	TQ-6503	PREVENTIVE MAINTENANCE - PARATRANSI	Г	137	33 FEPD	Oc 22	Oc 11	Oc 9	Oc 9	Oc 9							
		HF																
													· -					

DIVISION 13		ID			TOTAL	TOTAL PRIOR			TYPE OF WORK / ESTIMATED COST IN THOUSANDS / PROJECT BREAKS											
					PROJ	YEARS		STATE TRANSPORTATION PROGRAM DEVELOPMENTAL PROGRAM									UNFUNDED			
COUNTY	ROUTE/CITY	ID NUMBER	LOCATION / DESCRIPTION	LENGTH	COST (THOU)		FY 2015	FY 201	FY 2017	FY 2018	FY 2019	FY 2020	FY 202	1 FY 202	2 FY 202	23 FY 2024	FY 2025	FUTURE YEAR		
PUBLIC ALEXANDER BURKE CALDWELL CATAWBA	TRANSPORTATION PROJECT WESTERN PIEDMONT REGIONAL TRANSPORTATION	TQ-6507	OPERATING ASSISTANCE - ELDERLY AND DISABLED PERSONS		792	207 FEPD 0	138	O 69	0 69	O 69	0 69	O 69	0 34	0 34	0 34					
		HF																		
ALEXANDER BURKE CALDWELL CATAWBA	WESTERN PIEDMONT REGIONAL TRANSPORTATION		SAFETY & SECURITY		279	107 FUZ CP	54	CP 24	CP 24	CP 23	CP 23	CP 24								
		HF											_							
BICYCL BUNCOMBE HAYWOOD HENDERSON MADISON TRANSYLVANIA	E AND PEDESTRIAN PROJEC [®] VARIOUS	U-5535 DIV	FRENCH BROAD RIVER MPO TRANSPORTATION ALTERNATIVES (TA) PROGRAM.		4013	TAP L		C 597 C 149	C 290 C 73	C 290 C 73	C 290 C 73	C 290 C 73	C 290 C 73		C 290	C 290 C 73	C 290 C 73			
MADICON	MADCIIIII		CARRIEL CREEK CREENWAY LIICKORY		/00	00 CTDED C	(00						-	 				. —		
MADISON	MARS HILL	EB-5536 TRN	GABRIEL CREEK GREENWAY, HICKORY DRIVE TO BAILEY STREET IN MARS HILL. CONSTRUCT 8 FEET WIDE GREENWAY.		690	90 STPEB C	600								1 1 1	1 1 1 1				
PUBLIC	TRANSPORTATION PROJECT	TS .											_					•		
MADISON	MADISON COUNTY TRANSPORTATION	TA-6199 HF	CAPITAL		239	128 FNU CP	111													
MADISON	MADISON COUNTY TRANSPORTATION		ADMINISTRATION		1911	545 FNU O	270	0 137	0 137	0 137	0 137	0 137	0 137	0 137	0 137					
BICYCL	E AND PEDESTRIAN PROJEC																			
McDOWELL	US 70/US 221 B		LOGAN STREET TO WEST MCDOWELL JUNIOR HIGH SCHOOL ROAD. CONSTRUCT SIDEWALK.	2.5	3750	TAP L L TAP L								PE 400		R 250	C 2400 C 600			
McDOWELL	SR 1001 (SUGAR HILL ROAD)	EB-5754	REID STREET TO 1-40. CONSTRUCT SIDEWALKS.	1.8	1420	TAP L L TAP L								PE 96		C 640 C 160				
		DIV							•											
McDOWELL	SR 1703 (BALDWIN AVENUE)	EB-5753	PERRY STREET TO WAYNE STREET. CONSTRUCT CURB, GUTTER, AND SIDEWALK ALONG EAST SIDE AND INSTALL CROSSWALKS.	0.3	285	TAP L L TAP							PE 20 PE 5		C 128					
		DIV				<u> -</u>	1 1		<u> </u>	<u> </u>	<u> </u>			<u> </u>	<u> </u>	1 1 1		. <u> </u>		
PUBLIC	TRANSPORTATION PROJECT	TS																<u> </u>		
MITCHELL	MITCHELL COUNTY TRANSPORTATION	TA-6201 HF	CAPITAL		462	77 FNU CP	385													
MITCHELL	MITCHELL COUNTY TRANSPORTATION		ADMINISTRATION		2546	728 FNU O	362	0 182	0 182	0 182	0 182	0 182	0 182	0 182	0 182					
		HF																		

					TOTAL P	PRIOR	TYPE OF WORK / ESTIMATED COST IN THOUSANDS / PROJECT BREAKS												
		15			PROJ	YEARS	STATE TRANSPORTATION PROGRAM					DEVELOPMENTAL PROGRAM					UNFUNDED		
COUNTY	ROUTE/CITY	ID Numbef	R LOCATION / DESCRIPTION	LENGTH	COST (THOU)	(THOU) FUNDS FY 2015	FY 2016	FY 2017	FY 2018	FY 20)19 F	Y 2020	FY 202	1 FY 20)22	FY 2023	FY 2024	FY 2025	FUTURE YEARS
AVIATIO	ON PROJECTS																		
RUTHERFORD	RUTHERFORD COUNTY (MARCHMAN FIELD-FQD)		RUNWAY EXTENSION.		4000	T 0											C 3600 C 400		
		DIV																	. ——
RUTHERFORD	RUTHERFORD COUNTY - MARCHMAN FIELD (FQD)	AV-5767 DIV	LAND ACQUISITION - RUNWAY 19 END		500	o l									50				
BICYCI	LE AND PEDESTRIAN PROJE																		<u> </u>
RUTHERFORD	THERMAL BELT RAIL TRAIL 2	EB-5730	US 64 TO SR 2169 (OAKLAND ROAD). GRADI AND PAVE EXISTING THERMAL BELT RAIL TRAIL.	2.9	1520	TAP L TAP L							PE 160 PE 40		156				
		DIV																	
RUTHERFORD	THERMAL BELT RAIL TRAIL 1	EB-5733	SR 1531 TO US 64. WIDEN AND RESURFACE EXISTING TRAIL.	4.8	2300	TAP L TAP									60 C	1600			
		DIV				L									С	400			
PUBLIC	TRANSPORTATION PROJE	CTS																	
RUTHERFORD	RUTHERFORD COUNTY	TA-6215 HF	CAPITAL		373	123 FNU CP 250													
RUTHERFORD	RUTHERFORD COUNTY	TK-6161	ADMINISTRATION		2754	786 FNU O 392 FNU	0 197	0 197	0 197	0 1	97 0	197	0 197	0 1	97 O	197			
		HF																	
PUBLIC YANCEY	C TRANSPORTATION PROJECT YANCEY COUNTY TRANSPORTATION AUTHORITY		CAPITAL		165	76 FNU CP 89													
		HF																	
YANCEY	YANCEY COUNTY TRANSPORTATION	TK-6175	ADMINISTRATION		2030	580 FNU 0 290 FNU	0 145	O 145	O 145	0 1	45 O	145	O 145	0 1	45 O	145			
	AUTHORITY	HF																	
YANCEY	YANCEY COUNTY TRANSPORTION AUTHORITY	TQ-6177	OPERATING ASSISTANCE		80	FEPD 0 40 L 0 40													
		HF																	