



















# N.C. Strategic Transportation Corridors Master Plans

Corridor U Spring & Summer 2018

#### Welcome and Introductions

- STC Master Plans Overview
- Study Area Description
- Public Outreach
- Plan Deliverable
- Next Steps

#### Goals

System Connectivity: Provide essential connections to national transportation networks critical to interstate commerce and national defense:

Mobility: Facilitate significant high-volume, inter-regional movements of people and goods across the state; and

**Economic Prosperity: Support** 

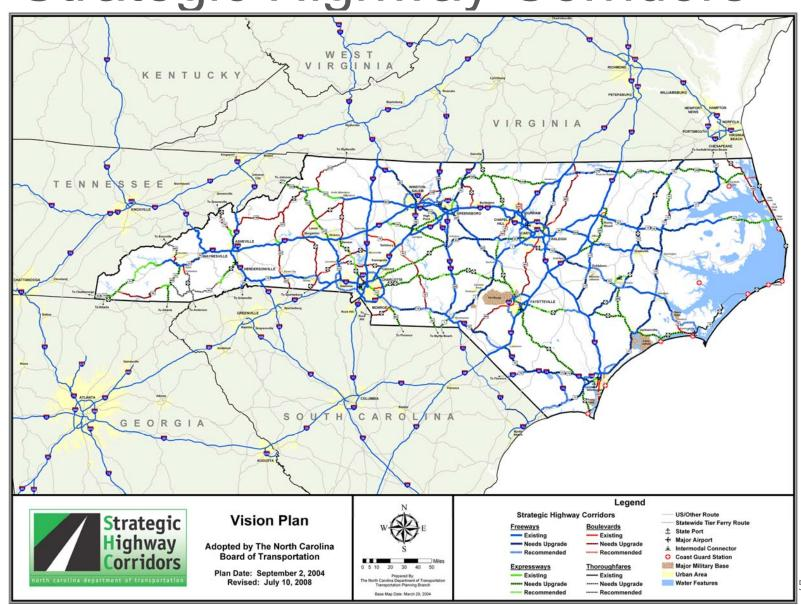
## Strategic **Transportation** Corridors



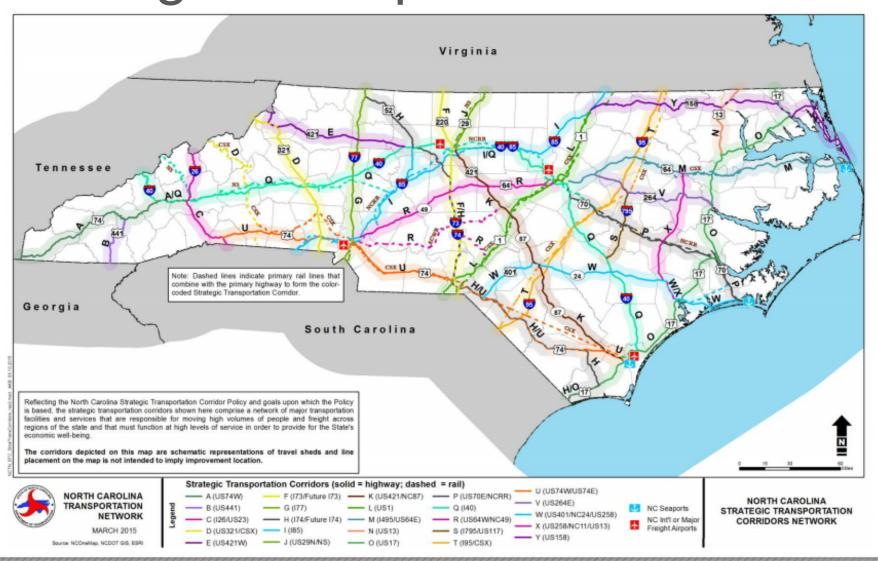
## Strategic Highway Corridors vs. Strategic Transportation Corridors

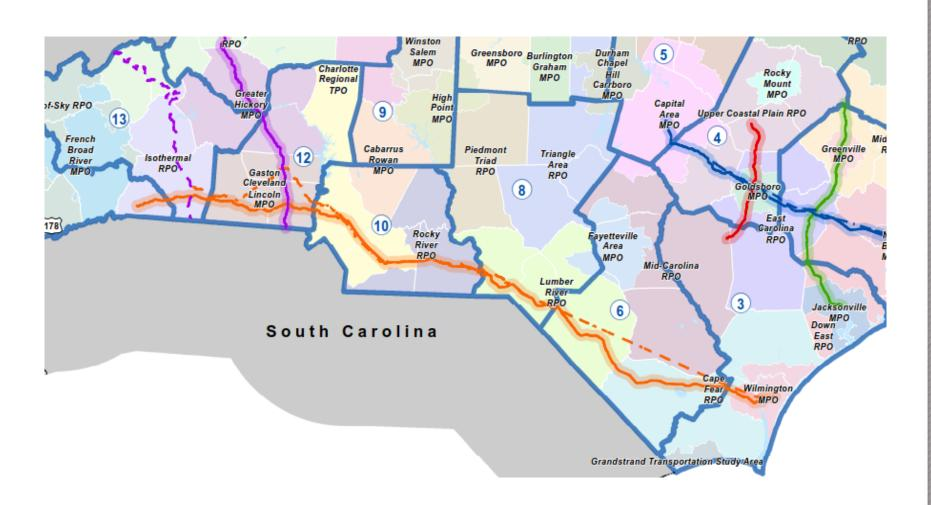
SHC	STC
Identified vision	Collaborative vision
55 corridors	25 corridors
Vehicle-focused	Multimodal

## Strategic Highway Corridors



#### Strategic Transportation Corridors





#### US 74 (Corridor U)

From I-26 to Wilmington

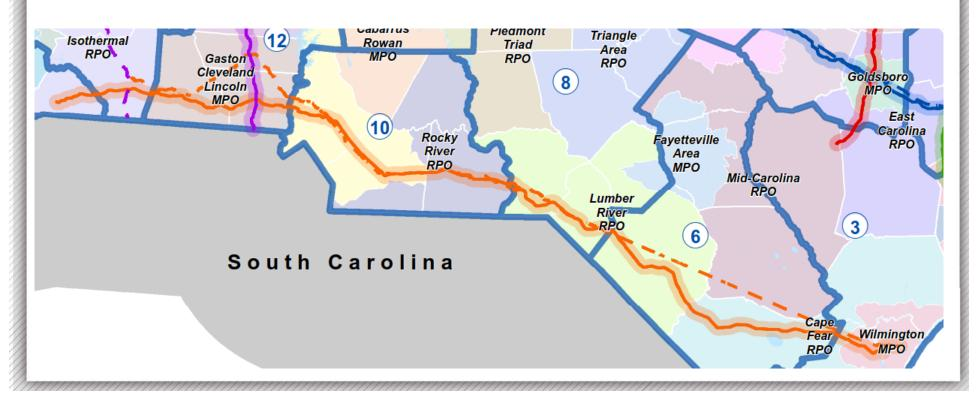
#### **Corridor Inspections**

- Inspection Dates: March 5-7
- Areas of Focus
  - Travel experience
  - Major connections
  - Wayfinding
  - Major land uses
  - Physical/environmental (human and natural) constraints
  - Highlighted issues

### U.S. 74/CSX (Corridor U)

From I-26 to Wilmington

- Freight route from Wilmington to Charlotte
- Major connections to I-74, I-95, I-85, I-77, I-40
- · Interstate, freeway, expressway, and boulevard



## U.S. 74 (Corridor U)

- Provides direct freight movement from the Port of Wilmington to Charlotte Inland Terminal
- Major International Airports
- Urban Centers versus Rural Areas
- Variety of land uses along the corridor
- Like-minded long-term vision for the corridor

#### **Data Collection**

- Previous studies and STIP projects
- Environmental GIS layers
- Local transportation and land use plans
- Travel demand models
- Ports, airports, and transit inventory
- Bicycle inventory / Bike & ped plans
- Performance measures
- Travel markets and freight flows

## Agency Engagement

- Corridor Steering Committee
  - MPO/RPO staff
  - NCDOT disciplines and Divisions
  - FHWA
  - USMC, Ports, Global TransPark
- Meetings with MPO/RPO Staff, TAC, TCC

### Stakeholder Engagement

- Lumberton Municipal Airport
- Schools: Richmond CC, UNC Pembroke
- Public Transit: Scotland County Area Transit
- Municipal and County Managers
- Chamber of Commerce
- Southeastern Regional Medical Center
- Health Services, Emergency Management
- Walmart, other large businesses

### Public Engagement

- Via MPO/RPO and Stakeholders:
  - PublicInput.com
  - MetroQuest
  - Stakeholder Workshop
  - One on One interviews

#### Plan Deliverable:

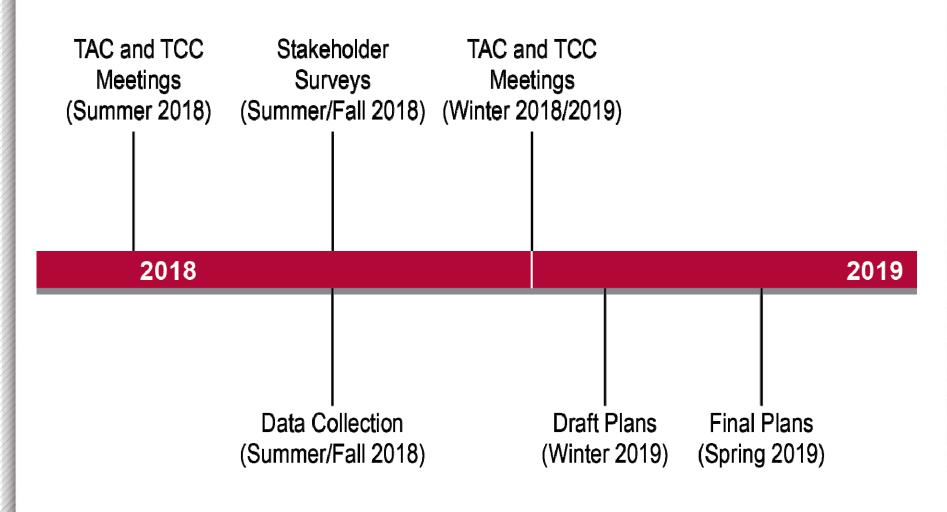
#### Unified Statewide Vision per Corridor

- Corridor Map
- Corridor Profile
- Problem Statement for Sub-Corridors
- Corridor Access Management Recommendations
- Strategic Corridor Conditions Report
- Developing Strategies and Identifying Recommendations Report

### Elements Potentially Included

- Facility type
- Multimodal accommodations
- Access management / UDO change
- Sub-corridors
  - Sequencing of potential projects
  - Purpose and need statements
  - Timeframe
- Interim strategies

#### Master Plan Next Steps



#### **Questions?**