

# Transportation Planning for Topsail Island



NCDOT - Transportation Planning Branch
March 2008

## Topsail Island Area Transportation Plans



- Area Thoroughfare plans:
  - Pender County (1997)
- Areas without Thoroughfare plans:
  - Holly Ridge
  - North Topsail Beach
  - Topsail Beach
  - Surf City
  - Onslow County

Thoroughfare Plan

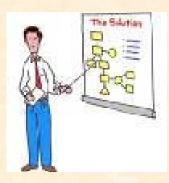


Comprehensive Transportation Plan



# What is Long Range Transportation Planning?

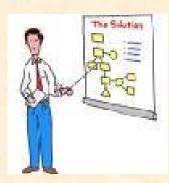
- Purpose:
  - To generate information decision-makers can use to guide future transportation decisions
- Product: Comprehensive Transportation Plan



# What is Long Range Transportation Planning?

#### · Process:

- Where are we now?
  - Identify existing and future roadway deficiencies
  - Identify multi-modal elements
- Where do we want to go?
  - Reduce traffic congestion
  - Improve safety
  - What are the local community's goals?
- How will we get there?
  - Develop feasible solutions to address problems and meet goals



# What is Long Range Transportation Planning?

#### Benefits:

- Integration with land use planning and the development process
- Minimum disruption for citizens
- Cost savings

## Transportation Planning Process

Conduct Goals & **Hold Initial Meetings Objectives Survey** Establish Plan Schedule Establish Tools & **Establish Public Data Needs** Involvement Plan Establish Assign Responsibilities Community Vision

## Transportation Planning Process

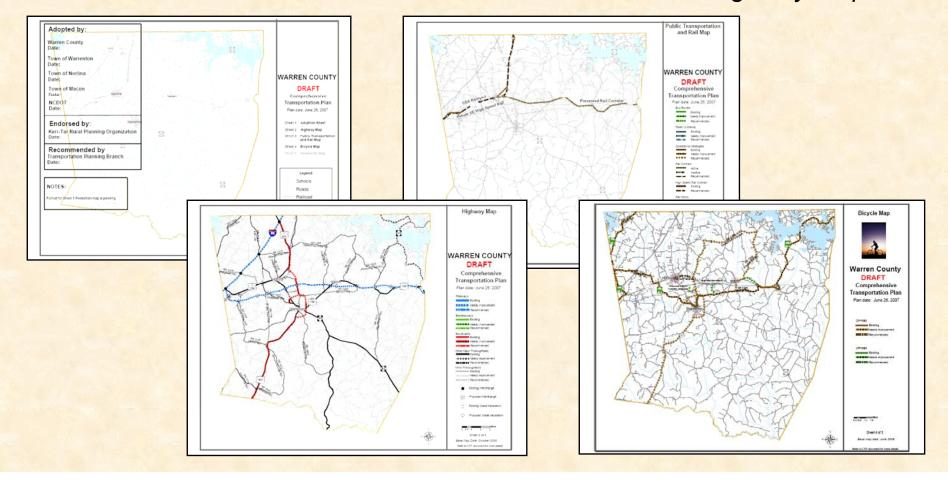
**Collect Data Endorse Data Project Data Endorse Projections Analyze Deficiencies Develop Alternatives** 

Recommend Plan Adopt Plan **Technical Report Corridor Protection Programming** 

## A Brief Refresher... What does the CTP look like?

#### The CTP contains 3 multi-modal maps and a cover sheet.

Note: This CTP also contains a Sanford Inset of the Highway Map



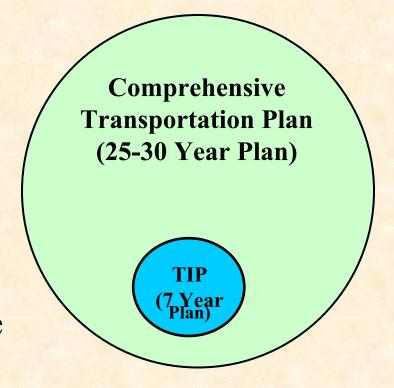
### Where does a CTP Fit in the Big Picture?

Projects would be selected from a CTP for inclusion in the Transportation Improvement Program (TIP)



TIP is a 7-year planning document and funding schedule.

The CTP has a 25-30 year time span and is not fiscally constrained



## Comprehensive Transportation Plan

#### Multimodal

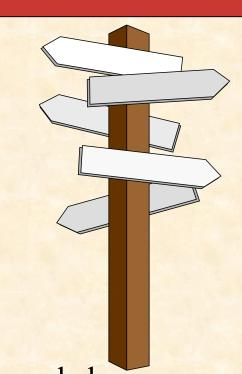
- Highway
- Public Transportation and Rail
- Bicycle
- Pedestrian (future)

#### Recommendations


• Existing, Needs Improvement, Recommended

### Highway Categories

 Freeways, Expressways, Boulevards, Other Major Thoroughfares and Minor Thoroughfares



### What can be done?



Develop a Comprehensive Transportation Plan that addresses the current and future needs of the Topsail Island Area

### Contacts

Tyler Bray, Triangle Planning Group

733-4705 ext. 58


tbray@dot.state.nc.us

James Upchurch, Southeast Planning Group Supervisor

733-4705 ext. 31

jupchurch@dot.state.nc.us

http://www.ncdot.org/doh/preconstruct/tpb/



## Freeway Facility



**US 74 Near Waynesville** 



**US 264 East of I-95** 

- High mobility, low access
- 55 mph or greater
- Cross-section: Minimum 4 lanes with a median
- Connections provided only at interchanges; all cross streets are grade-separated
- Driveways not allowed
- Traffic signals not allowed
- Examples: I-40, I-95, US 64 between Rocky Mount & Williamston, US 1 between Raleigh and Sanford

## **Expressway Facility**



**US 221 (Marion Bypass)** 

**US 220 in Rockingham County** 

- High mobility, low access
- 45 to 60 mph
- Cross-section: Minimum 4 lanes with a median
- Connections: Interchanges (major cross streets) and at-grade intersections (minor cross streets)
- Driveways are limited in location and number; right-in/right-out only
- Traffic signals not allowed
- Examples: US 117 north of I-40, US
   74 in Columbus County

## **Boulevard Facility**



**US 70 East of Goldsboro** 



**Cary Parkway** 

- Moderate mobility, moderate access
- 30 to 55 mph
- Cross-section: Minimum 2 lanes with a median
- Connections: At-grade intersections for most major and minor cross streets
- Driveways allowed primarily right-in/right-out; encourage consolidation and/or sharing of access
- <u>Examples</u>: US 1 in Raleigh, NC 55 (Holly Springs Bypass), US 70 between Clayton and Garner

## Major/Minor Thoroughfares

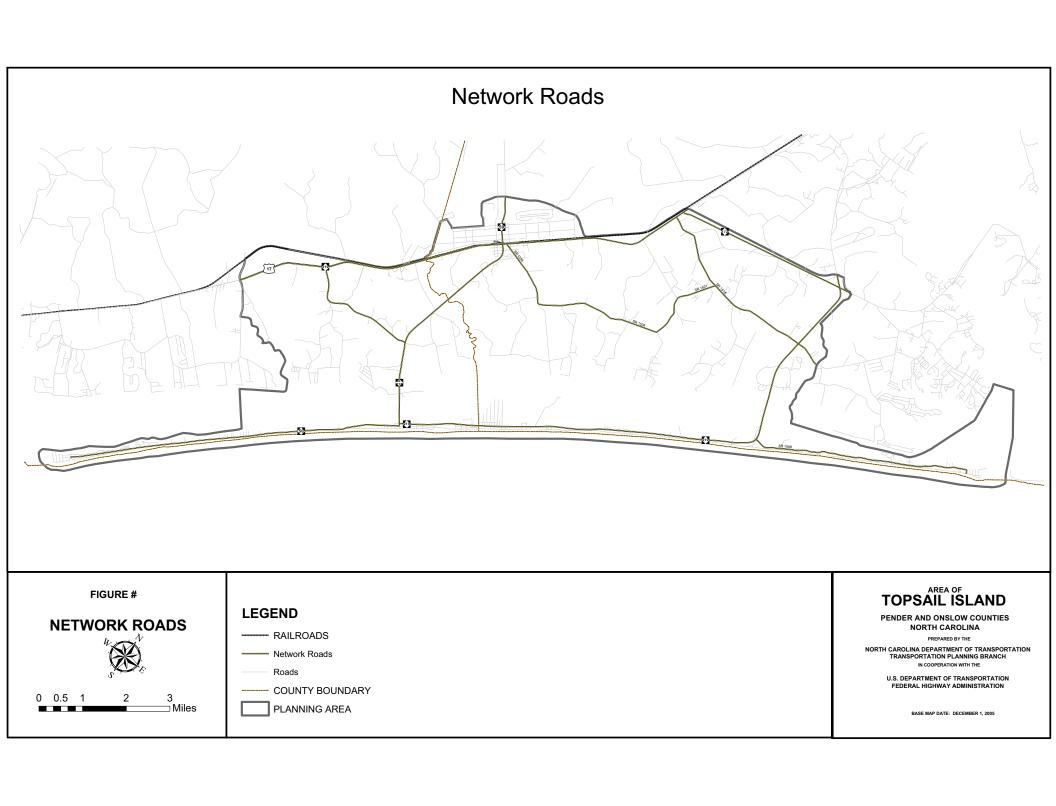


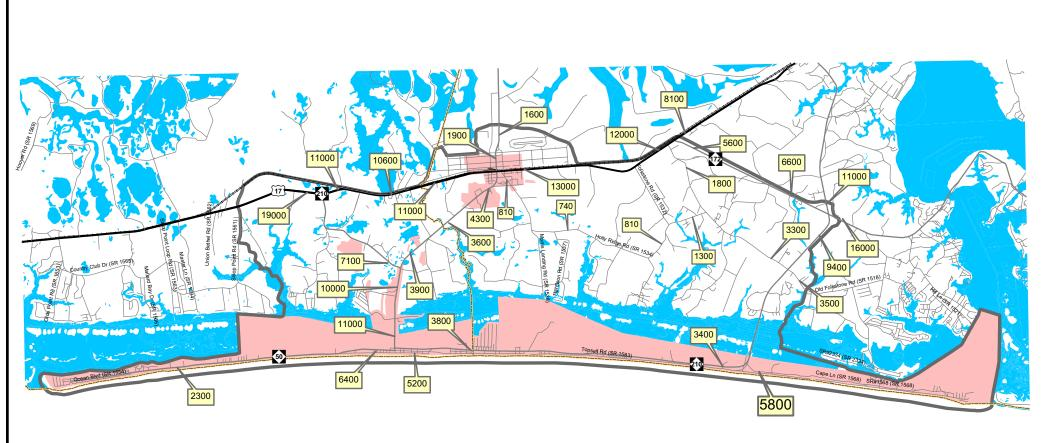
**US 441 South of Dillsboro** 

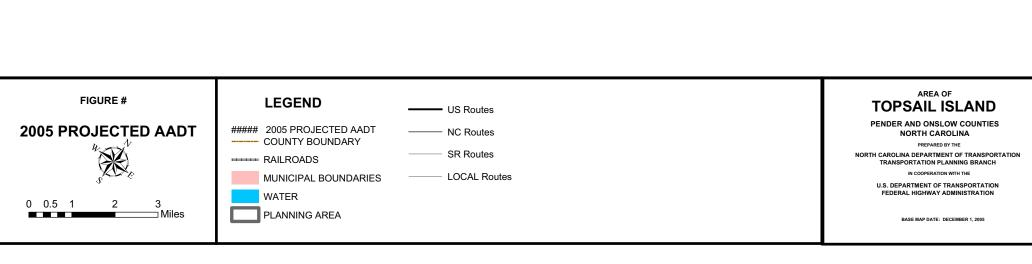


**US 13 North of Ahoskie** 

- Balanced mobility and access
- 25 to 55 mph
- Cross-section: Minimum 2 lanes, no median; includes facilities with a continuous left turn lane
- Connections: At-grade intersections
- Driveways allowed with full movements; consolidate or share connections if possible
  - Examples: NC 86 north of Hillsborough, US 64 in Siler City, US 70 through Kinston, NC 168 in Currituck County







#### CTP Map Examples

