

ro	je	ct	:
	ro	roje	roject

Project Development &

Environmental Anlaysis Branch

Proposed widening of US 220 South of the Haw River to the Intersection of US 220 & existing NC 68

County: ROCKINGHAM

& GUILFORD





Figure 1 atch to

m

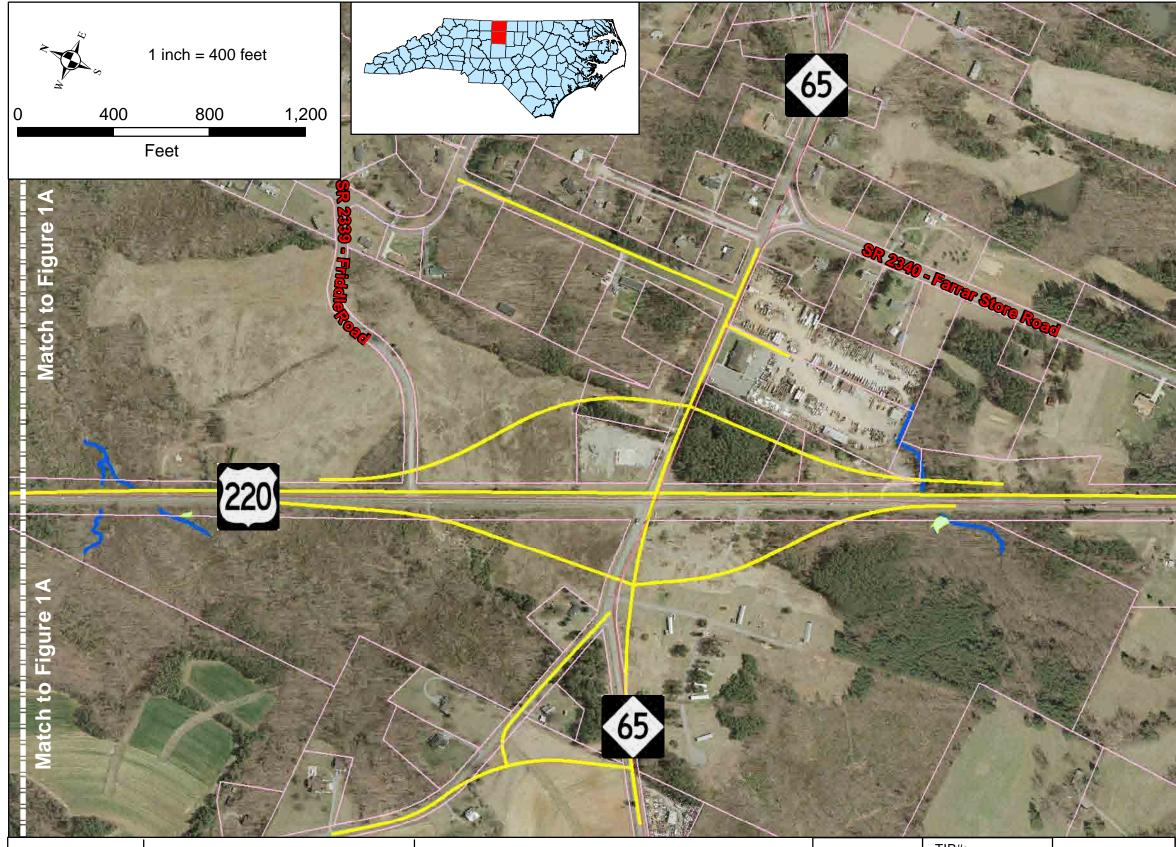
LEGEND

DOT Primary Roads Project Center Line

Rockingham County Parcels

Streams

Wetland Polyons





North Carolina Department of Transportation Division of Highways Project Development & Environmental Anlaysis Branch

Title:

JURISDICTIONAL FEATUERES AND PROPERTY OWNER BOUNDARIES

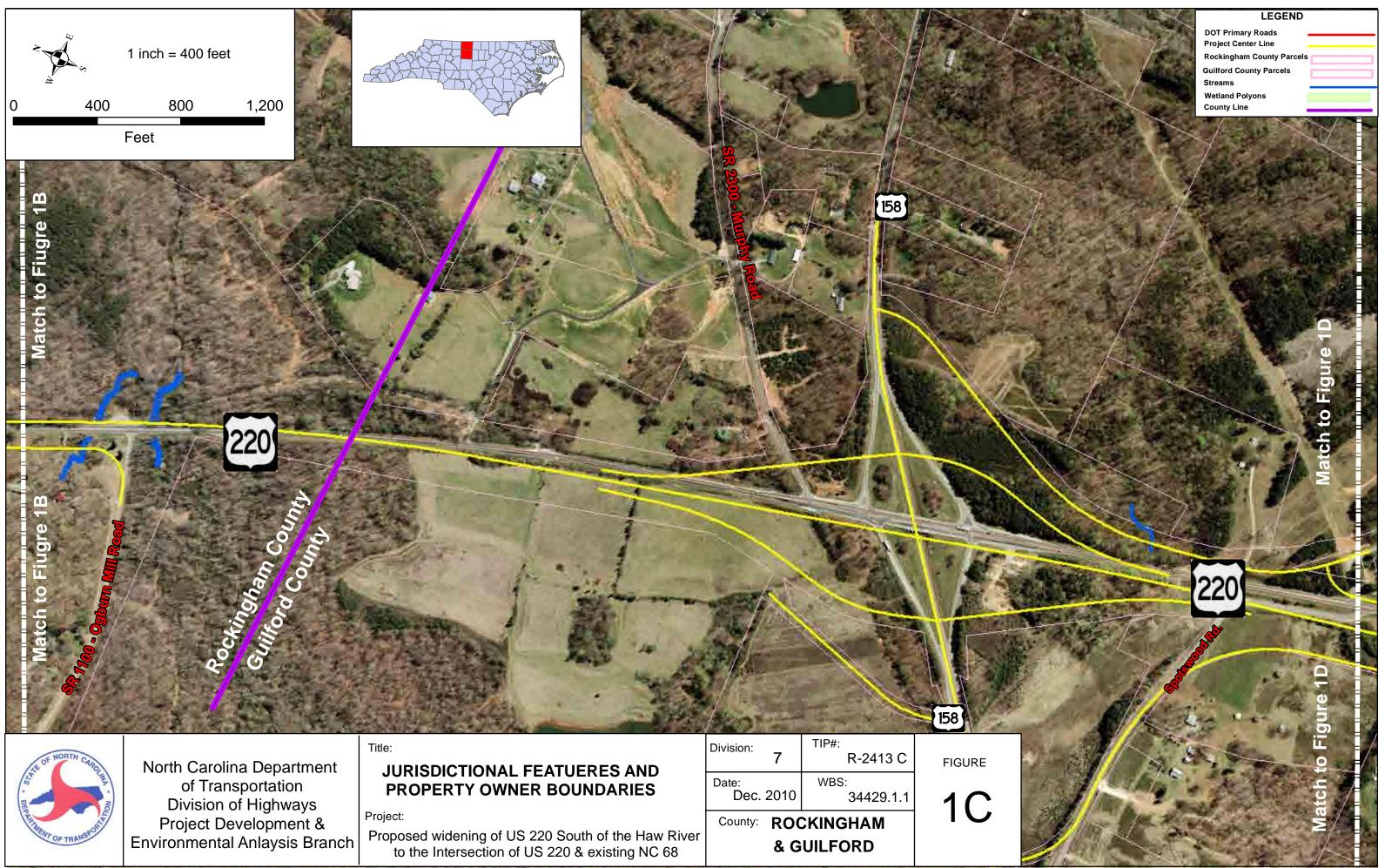
Project:

Proposed widening of US 220 South of the Haw River to the Intersection of US 220 & existing NC 68

County: ROCKINGHAM & GUILFORD			
Date: Dec.	2010	WBS: 34429.1.1	1R
Division:	7	TIP#: R-2413 C	FIGURE

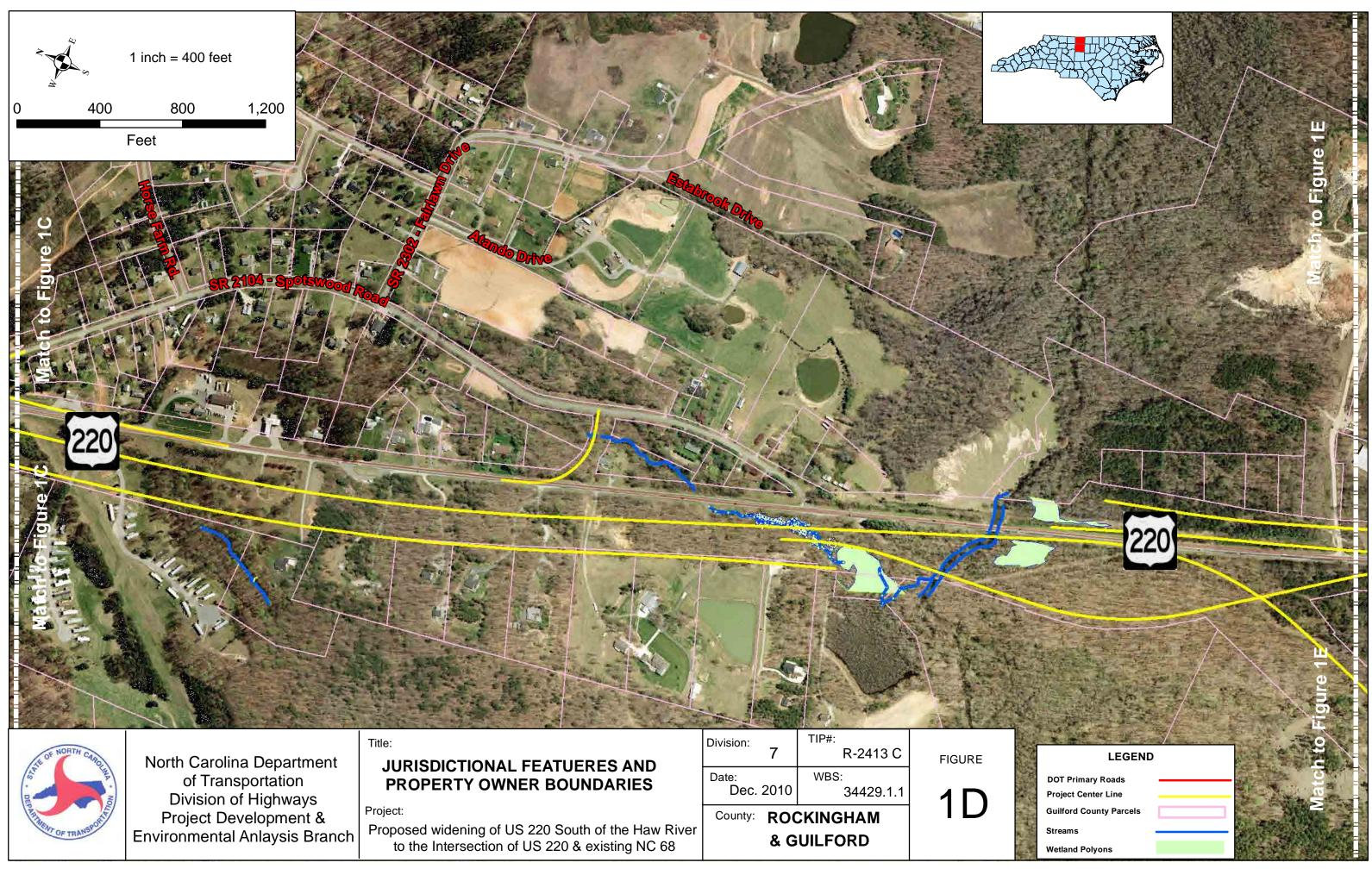
LEGEND

DOT Primary Roads Project Center Line Rockingham County Parcels Streams Wetland Polyons



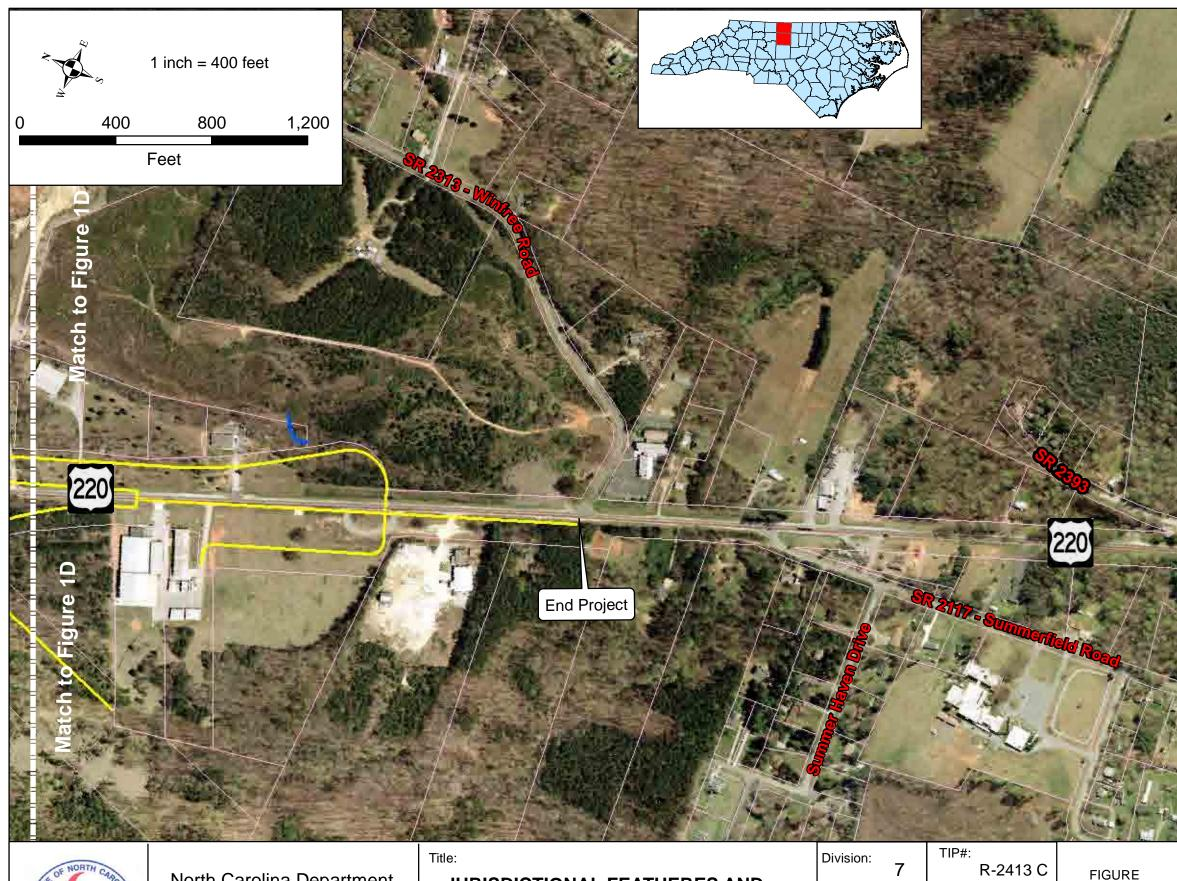


ounty: ROC & G		
nte: Dec. 2010	WBS: 34429.1.1	10
^{ision:} 7	R-2413 C	FIGURE





County: ROCKINGHAM & GUILFORD			16
Date: Dec.	2010	WBS: 34429.1.1	1 Г
Division:	7	TIP#: R-2413 C	FIGUR





North Carolina Department of Transportation Division of Highways Project Development & Environmental Anlaysis Branch

JURISDICTIONAL FEATUERES AND PROPERTY OWNER BOUNDARIES

Project:

Proposed widening of US 220 South of the Haw River to the Intersection of US 220 & existing NC 68

County: ROCKINGHAM & GUILFORD			1 6
Date: Dec.	2010	WBS: 34429.1.1	1
Division.	7	R-2413 C	FIGU

LEGEND

DOT Primary Roads Project Center Line Guilford County Parcels

Streams

Wetland Polyons