# 2014

# NORTH CAROLINA HIGHWAY SAFETY IMPROVEMENT PROGRAM



TRAFFIC SAFETY SYSTEMS SECTION

NORTH CAROLINA DEPARTMENT OF TRANSPORTATION





# 2014

# NORTH CAROLINA HIGHWAY SAFETY IMPROVEMENT PROGRAM

## **Prepared for:**

Regional Traffic Engineers Division Traffic Engineers Division Engineers

North Carolina Department of Transportation

# Prepared and Updated by:

Stephen Lowry, PE Tony Ku, PE

Highway Safety Improvement Group
Traffic Safety Systems Section
Transportation Mobility and Safety Division

Address: Phone:

750 Greenfield Parkway Main: 919 773-2800 Garner, NC 27529 Fax: 919 771-2745

### Web Site:

https://connect.ncdot.gov/resources/safety/Pages/ NC-Highway-Safety-Program-and-Projects.aspx May 2014

#### 2014 INTRODUCTION

The purpose of the North Carolina Highway Safety Improvement Program (HSIP) is to provide a continuous and systematic procedure that identifies and reviews specific traffic safety concerns throughout the state. Within these areas are determined the potentially hazardous (PH) locations that are possibly deficient. The ultimate goal of the HSIP process is to reduce the number of traffic crashes, injuries, and fatalities by reducing the potential for these incidents on public roadways. The Traffic Safety Unit continuously strives to improve the identification of relevant traffic safety issues, minimum warranting criteria, and the location selection process.

The 2014 HSIP is a preliminary list of PH locations intended to be primarily utilized by engineers within the Transportation Mobility and Safety Division as well as NCDOT Division Operations personnel. However, other interested parties may also use the information presented here. These locations are divided into three categories: intersections, sections, and bicycle/pedestrian intersections. We encourage anyone using this information to contact us with any questions about the safety program.

It is important to understand what this preliminary list of statewide locations signifies. The following are a few key points regarding the 2014 HSIP that may help non-primary users:

- Each location listed has been flagged as potentially exceeding at least one safety warrant. This list is not based on frequency alone and this program is not an effort to list locations around the state that experience the highest number of crashes. Basically, each location listed has a targeted pattern of crashes that can be identified, analyzed, investigated, and recommended for appropriate countermeasures where applicable.
- Locations are weighted and prioritized using many factors. These factors are used to rank locations for analysis and investigation in a particular category.
- This list is not an effective "Top Ten Most Dangerous Locations in the State" type of list. Any effort to measure "danger" is subjective and the HSIP is an effort to remove subjectivity from the selection of locations that may need to be analyzed and investigated.

#### **2014 HSIP OVERVIEW**

Only a few changes have been made to the intersection and section safety warrants for the 2014 cycle of the HSIP.

#### **Intersection Warrants:**

• I-1, the Frontal Impact Warrant, part (b) of the warrant has been modified to include locations with 35 % frontal impact crashes and a frontal impact severity index of 6.0.

#### Total potentially hazardous locations identified:

- 1834 potentially hazardous intersection locations were identified.
- 636 potentially hazardous section locations were identified.
- 100 potentially hazardous bicycle/pedestrian intersection locations were identified.

This publication consists of only the top 400 and 200 potentially hazardous locations in the intersection and section categories, respectively. It contains all the bicycle/pedestrian intersection locations. The entire PH location listing by county and type can be found on our web page.

#### SAFETY ANALYSES

Detailed crash analyses based on the most recent crash data are completed for locations prior to field investigation by the Regional Traffic Engineer's office. The analyses will be conducted using the following guidelines below.

If a Regional Traffic Engineering office decides to initiate an investigation of a listed PH location before receiving an HSIP package, they should notify the HSIP Engineer of this activity and the results of the investigation.

#### All Analyses

- The analyst should contact the appropriate Regional Traffic Engineering Office prior to conducting a crash analysis to determine if there is any recent or current project near the PH location.
- The analysis period will be the most recent five or ten years of available data based on the warrant criteria.
- Collision diagrams, response form and available signal plans will be sent electronically.
- Copies of all crashes will be sent electronically with each analysis.
- Regional staff will be notified electronically of locations that do not have a significant, correctable crash pattern.
- Analysis of locations maintained by municipalities will be sent directly to the municipality and the package will only include the crash analysis and a code index.

#### **Intersection Analyses**

- The Y-line will be 150 feet.
- All loop situations will be separated and analyzed on an individual basis.
- Interchanges will be broken out with each intersection of the interchange being analyzed separately. However, if the situation necessitates that the location be treated as one spot (i.e. night crashes spread throughout the interchange) then it will be analyzed as a whole.

### Section Analyses

- The Y-line will be 0 feet.
- The endpoints of the locations will be adjusted to the most precise section possible. However, separate locations within close proximity to each other may be incorporated into a single location.
- Animal crashes will be deleted from the analysis. In most cases, there are no effective and feasible countermeasures to reduce this crash type.

### Bicycle/Pedestrian Analyses

- The Y-line will be 50 feet for all non-motorist locations
- Only bicycle and pedestrian crashes will be analyzed and included in the final analysis statistics (unless otherwise requested).
- Collision diagrams will only be completed for locations that have a definitive non-motorist pattern.

#### FIELD RECOMMENDATIONS

The TSSS is required to regularly evaluate the HSIP with regards to the development and evaluation of warrant criteria, the PH location selection process, and the development and effectiveness of treatments. This evaluation will provide a gauge for overall program effectiveness and also provide insight to any necessary modifications. The Safety Evaluation Group will evaluate the effectiveness of treatments in order to develop crash modification factors. In order to accomplish this, the Regional Traffic Engineer should return the following information to the HSIPG for every PH location that is investigated (even if a project is not developed for spot safety or hazard elimination funding). A response form will be supplied to assist with this process:

- Location information (county, city and description) including precise endpoints for section locations.
- PH number and HSIPG analysis work order number. Include TEB File Number on all correspondence.
- Overview narrative of the location (i.e. traffic control, configuration, immediate land use, etc.). A condition diagram can be substituted in lieu of a narrative.
- Historical narrative and other pertinent information related to the location (i.e. recent improvements, zoning changes, crash patterns, collision diagram, complaints, etc.). We need the dates the project was started and completed, what was involved, and the type of project (i.e., spot safety, maintenance, etc.).
- Signal phasing (protected only, protected-permitted, etc.).
- Photographs (if possible).
- Description of any recommended treatment(s). Keep in mind that recommendations for bicycle and pedestrian locations or for older and teen driver-involved locations may not necessarily conform to traditional traffic engineering improvements and that a wider perspective of treatments may be necessary.
- Date construction began (or let date) and end date of construction.
- Completed field investigation worksheets (if a bicycle and/or pedestrian location).
- Documentation for no recommendations.

#### SAFETY WARRANTS

The updated safety warrant criteria for the 2014 HSIP is based on non-PVA reportable crashes occurring between 2009 and 2013 (2004 through 2013 for warrants requiring 10 years of data). The following warrants are intended to identify a specific crash type, pattern, or condition and the warrant name is typically used as the identifying moniker. All safety warrants are based on five years of crash data (unless specifically noted otherwise).

#### Intersection Warrants

#### Warrant I-1: Frontal Impact

Locations with a minimum of 25 total crashes AND 25% of the total crashes occurred in the last 2 years AND at least one of the following conditions:

(a) A minimum of 50% of all crashes were frontal impact crashes.

-OR-

(b) A minimum of 35% of all crashes were frontal impact crashes AND a minimum severity index of 6.0 for the frontal impact crashes.

For the purposes of this warrant, a frontal impact crash is considered to be one of the following crash types:

- Angle
- Left Turn (same or different roads)
- Right Turn (same or different roads)
- Head On

#### Warrant I-2: Last Year Increase

Locations with a minimum of 25 total crashes AND a minimum of 35% of the total crashes occurred in the last year.

#### Warrant I-3: Frequency with a Severity Index Minimum

Locations with a minimum of 25 total crashes AND a minimum severity index of 6.0 AND a minimum of 40% of the total crashes occurred in the last 2 years.

#### Warrant I-4: Night Location

Locations with a minimum of 25% of the total crashes occurring in the last 2 years AND a minimum of 12 crashes occurring at night AND a minimum of 38% of the total crashes occurred at night.

#### Warrant I-5: Chronic Crossing Pattern

(NOTE – this warrant is only used if none of warrants I-1 through I-4 are met)

(NOTE – this warrant is based on ten years of data)

Locations with a minimum of 20 crashes, 15% of the total crashes occurring in the last 3 years AND a minimum of 80% of the total crashes were crossing pattern crashes. For the purposes of this warrant, a crossing pattern crash is considered to be on the following crash types:

- All Left Turn
- Angle
- Head On

#### **Section Warrants**

For each valid warrant location, it is required that for the analysis period of 5 years, a minimum number of crashes and crashes/per mile rates are met. These minimum required values were defined by facility type as follows:

	Minimum	Minimum
Facility Type	Total	Crashes/
	Crashes	Mile Rate
All Freeway Sections	30	60
US Non-Freeway Route	20	40
NC Non-Freeway Route	15	30
SR Non-Freeway Route	15	30
City Non-Freeway Street	20	40

For the purposes of warrants F-1, F-2, N-1 and N-2, a run off road (ROR) type crash is considered to be one of the following crash types:

- Run Off Road (right, left or straight)
- Fixed Object
- Overturn/Rollover

In addition, the following crash types are reviewed and may be considered as run off road crashes during the analysis.

- Sideswipe Opposite Direction
- Parked Motor Vehicle
- Head On

Currently, the animal crash type has been removed from the section warrant analysis to assist in identifying target crash locations. This is done because animal crashes, predominately deer crashes on rural routes, are not applicable to the current warrants. Eliminating these crashes helps to focus the attention on to crash locations that counter measures can be applied based upon the current warrants.

#### Warrant F-1: Run Off Road during Wet Road Conditions (Freeway)

Freeway locations that met the minimum total crash and crash rate for freeways AND a minimum of 50% of the total crashes were run off road crashes occurring during wet road conditions.

#### Warrant F-2: Run Off Road (Freeway)

Freeway locations that met the minimum total crash and crash rate for freeways AND a minimum of 75% of the total crashes were run off road crashes.

#### Warrant F-3: Wet Road Condition (Freeway)

Freeway locations that met the minimum total crash and crash rate for freeways AND a minimum of 60% of the total crashes occurred during wet road conditions.

#### Warrant F-4: Night Location (Freeway)

Freeway locations that met the minimum total crash and crash rate for freeways AND a minimum of 45% of the total crashes occurred during dark lighting conditions.

#### Warrant N-1: Run Off Road during Wet Road Conditions (Non-Freeway)

Non-freeway locations that met the minimum total crash and crash rate for the respective facility type AND a minimum of 35% of the total crashes were run off road crashes occurring during wet road conditions.

#### Warrant N-2: Run Off Road (Non-Freeway)

Non-freeway locations that met the minimum total crash and crash rate for the respective facility type AND a minimum of 60% of the total crashes were run off road crashes.

#### Warrant N-3: Wet Road Condition (Non-Freeway)

Non-freeway locations that met the minimum total crash and crash rate for the respective facility type AND a minimum of 45% of the total crashes occurred during wet road conditions.

#### Warrant N-4: Non-Intersection Night Location (Non-Freeway)


Non-freeway locations that met the minimum total crash and crash rate for the respective facility type AND a minimum of 40% of the total non-intersection crashes occurred during dark lighting conditions.

### Bicycle / Pedestrian Intersection Warrant

#### Warrant BP-1: Chronic Location

Locations with a minimum of 5 crashes involving pedestrians or bicyclists reported in the last 10 years AND a minimum of 50% of all crashes involving pedestrians or bicyclists must have occurred in the last 5 years.

# Intersection Listing Top 400 Statewide Locations



State Total	Divison HP Troop	Region	Location	Overall Crashes Severity Index	
91100959 1 7.89 Excluded: Comments.	5 C	CAPITAL	WAKE (RALEIGH) SR 2026 (MP 0.85) AT SR 2684 (MP 0.75)	59 6.23	WARRANT INFORMATION           Warrant         Crashes         Percent         Severity         Weight           I-1         24         40.70%         12.33         2.24           I-2         21         35.60%         10.33         3.90           I-3         35         59.30%         6.23         1.75
59I01780  2 5.79  Excluded: Comments.	10 H :	METROLINA	MECKLENBURG (CHARLOTTE) SR 3998 (MP 4.73) AT GROVE	69 8.05	WARRANT INFORMATION           Warrant         Crashes         Percent         Severity         Weight           I-1         51         73.90%         9.81         3.79           I-3         31         44.90%         8.05         2.00
78100087 3 5.32 Excluded: Comments.	7 D	TRIAD	ROCKINGHAM (EDEN) US 311 (MP 25.53) AT NC 14 (MP 12.51) * POSSIBLE LOOP *	59 5.95	WARRANT INFORMATION           Warrant         Crashes         Percent         Severity         Weight           I-1         22         37.30%         10.92         1.82           I-2         21         35.60%         9.28         3.50
82100039 4 5.3 Excluded: Comments	8 H :	CAPITAL	SCOTLAND (RURAL) US 15 (MP 11.74) AT NC 144 (MP 5.83)	60 7.97	WARRANT INFORMATION           Warrant         Crashes         Percent         Severity         Weight           I-1         48         80.00%         8.78         3.20           I-3         33         55.00%         7.97         2.10
91I01548 5 5.27 Excluded: Comments.	5 C	CAPITAL	WAKE (RALEIGH) SR 2542 (MP 4.67) AT SR 2697 (MP 4.30)	46 5.9	WARRANT INFORMATION           Warrant         Crashes         Percent         Severity         Weight           I-2         18         39.10%         11.48         3.71           I-4         18         39.10%         7.27         1.56
59I01411 6 4.79 Excluded: ☐ Comments.	10 H	METROLINA	MECKLENBURG (CHARLOTTE) US 29 (MP 15.55) AT ARROWHEAD	34 9.81	WARRANT INFORMATION           Warrant         Crashes         Percent         Severity         Weight           I-1         17         50.00%         14.27         1.84           I-3         15         44.10%         9.81         1.18           I-4         13         38.20%         11.38         1.77
89100181 7 4.64 Excluded: Comments.	10 H	METROLINA	UNION (MONROE) SR 2188 (MP 0.68) AT WINDSOR	28 10.4	WARRANT INFORMATION Warrant Crashes Percent Severity Weight  I-1 19 67.90% 9.27 1.34 I-2 10 35.70% 18.38 3.30
11100093 8 4.47 Excluded: Comments.	13 F :	BLUE RIDGE	BURKE (MORGANTON) US 70 (MP 9.09) AT SR 1142 (MP 7.70)	35 7.45	WARRANT INFORMATION           Warrant         Crashes         Percent         Severity         Weight           I-1         16         45.70%         9.44         1.14           I-2         14         40.00%         8.53         2.14           I-3         20         57.10%         7.45         1.19

PH Number State Total Rank Weight S	Divison HP Troop	Region	Location	Overall Crashes Severity Index	
73I00311 9 4.46 Excluded: Comments	2 A ::	EASTERN	PITT (GREENVILLE) NC 43 (MP 14.22) AT SIGNATURE	29 7.7	WARRANT INFORMATION           Warrant         Crashes         Percent         Severity         Weight           I-1         26         89.70%         5.27         1.04           I-2         12         41.40%         11.02         2.37           I-3         17         58.60%         7.7         1.05
<b>42100088</b> 10 4.42 Excluded: ☐ Comments	6 В	SANDHILLS	HARNETT (RURAL) NC 87 (MP 13.91) AT SR 1222 (MP 4.60)	28 9.06	WARRANT INFORMATION           Warrant         Crashes         Percent         Severity         Weight           I-1         15         53.60%         14.56         1.66           I-2         11         39.30%         9.24         1.82           I-3         13         46.40%         9.06         0.94
30100028  11 4.16  Excluded: Comments	3 B	CAPE FEAR	DUPLIN (RURAL) I 40 (MP 12.97) AT NC 24 (MP 9.61) * POSSIBLE LOOP *	113 6.84	WARRANT INFORMATION Warrant Crashes Percent Severity Weight  I-1 53 46.90% 10.35 4.16
30100039 12 4.15 Excluded: Comments	3 B	CAPE FEAR	DUPLIN (RURAL) I 40 AT NC 903 * POSSIBLE LOOP *	38 9.71	WARRANT INFORMATION Warrant Crashes Percent Severity Weight  I-1 28 73.70% 12.56 2.67 I-3 19 50.00% 9.71 1.48
30100050 13 4.15 Excluded: ☐ Comments	3 B ::	CAPE FEAR	DUPLIN (RURAL) NC 24 AT NC 903 * POSSIBLE LOOP *	38 9.71	WARRANT INFORMATION           Warrant         Crashes         Percent         Severity         Weight           I-1         28         73.70%         12.56         2.67           I-3         19         50.00%         9.71         1.48
30l00051 14 4.11 Excluded: Comments	3 B ::	CAPE FEAR	DUPLIN (RURAL) NC 24 AT NC 24BUS * POSSIBLE LOOP *	39 9.49	WARRANT INFORMATION           Warrant         Crashes         Percent         Severity         Weight           I-1         28         71.80%         12.56         2.67           I-3         19         48.70%         9.49         1.44
<b>59I01208</b> 15 4.11 Excluded: ☐ Comments	10 H ::	METROLINA	MECKLENBURG (CHARLOTTE) COLLEGE (MP 11.14) AT ELEVENTH (MP 0.18)	64 5.16	WARRANT INFORMATION           Warrant         Crashes         Percent         Severity         Weight           I-1         37         57.80%         5         1.40           I-2         25         39.10%         6.03         2.71
64I00394  16 4.02  Excluded: Comments	3 B	CAPE FEAR	NEW HANOVER (WILMINGTON) US 76 (MP 2.01) AT US 76 WB COUPLET (MP 10.81) * POSSIBLE LOOP *	69 7.3	WARRANT INFORMATION           Warrant         Crashes         Percent         Severity         Weight           I-1         37         53.60%         8.3         2.33           I-3         29         42.00%         7.3         1.69

PH Number State Total Rank Weight S	Divison SHP Troop	Region	Location	Overall Crashes Severity Index	
64I00566 17 3.94 Excluded: ☐ Comments	3 B	CAPE FEAR	NEW HANOVER (WILMINGTON) US 74 (MP 5.39) AT SR 1175 (MP 2.95)	72 7.14	WARRANT INFORMATION           Warrant         Crashes         Percent         Severity         Weight           I-1         31         43.10%         9.71         2.28           I-3         29         40.30%         7.14         1.66
<b>78100077</b> 18 3.93 Excluded: ☐ Comments	7 D	TRIAD	ROCKINGHAM (RURAL) US 158 (MP 17.90) AT US 29BUS (MP 9.82)	59 6.83	WARRANT INFORMATION           Warrant         Crashes         Percent         Severity         Weight           I-1         31         52.50%         10.43         2.45           I-3         27         45.80%         6.83         1.48
<b>59I01577</b> 19 3.88 <i>Excluded:</i> ☐ Comments	10 H ::	METROLINA	MECKLENBURG (CHARLOTTE) ATANDO AT STATESVILLE	76 6.38	WARRANT INFORMATION           Warrant         Crashes         Percent         Severity         Weight           I-1         36         47.40%         6.55         1.79           I-3         41         53.90%         6.38         2.09
66100216 20 3.84 Excluded: Comments	3 B	CAPE FEAR	ONSLOW (JACKSONVILLE) NC 53 (MP 0.00) AT SR 1308 (MP 10.20)	116 5.64	WARRANT INFORMATION Warrant Crashes Percent Severity Weight  I-1 65 56.00% 7.8 3.84
59l01951 21 3.83 Excluded: ☐ Comments	10 H ::	METROLINA	MECKLENBURG (CHARLOTTE) NC 27 (MP 7.23) AT BROWN	26 7.05	WARRANT INFORMATION           Warrant         Crashes         Percent         Severity         Weight           I-1         15         57.70%         8.52         0.97           I-2         11         42.30%         9.91         1.96           I-3         16         61.50%         7.05         0.90
40101262 22 3.75  Excluded: Comments	7 D	TRIAD	GUILFORD (RURAL) SR 1009 (MP 3.49) AT SR 1113 (MP 0.00) * POSSIBLE LOOP *	43 8.14	WARRANT INFORMATION           Warrant         Crashes         Percent         Severity         Weight           I-1         29         67.40%         10.82         2.38           I-3         21         48.80%         8.14         1.37
<b>59I01729</b> 23 3.72 Excluded: ☐ Comments	10 H ::	METROLINA	MECKLENBURG (CHARLOTTE) NC 27 (MP 12.37) AT SIXTH (MP 1.14)	53 5.19	WARRANT INFORMATION           Warrant         Crashes         Percent         Severity         Weight           I-1         46         86.80%         5.5         1.92           I-2         19         35.80%         5.28         1.80
<b>12I00252</b> 24 3.7 Excluded: ☐ Comments	10 E ::	METROLINA	CABARRUS (KANNAPOLIS) NC 73 (MP 4.84) AT SR 1430 (MP 4.16)	65 6.89	WARRANT INFORMATION           Warrant         Crashes         Percent         Severity         Weight           I-1         23         35.40%         10.17         1.77           I-3         35         53.80%         6.89         1.93
<b>69100081</b> 25 3.68 Excluded: ☐ Comments	1 A ::	EASTERN	PASQUOTANK (RURAL) NC 344 (MP 20.49) AT SR 1398	74 4.7	WARRANT INFORMATION           Warrant         Crashes         Percent         Severity         Weight           I-1         47         63.50%         5.25         1.87           I-4         33         44.60%         4.59         1.81

PH Number State Total Rank Weight	Divison SHP Troop	Region	Location	Overall Crashes Severity Index	
12100232 26 3.6 Excluded: Comment	10 E ts:	METROLINA	CABARRUS (CONCORD) NC 49 (MP 6.05) AT SR 1139 (MP 8.62) * POSSIBLE LOOP *	57 6.42	WARRANT INFORMATION           Warrant         Crashes         Percent         Severity         Weight           I-1         21         36.80%         13.59         2.16           I-3         28         49.10%         6.42         1.44
12I00231 27 3.54 Excluded: Comment	10 E ts:	METROLINA	CABARRUS (RURAL) NC 49 AT SR 1157 * POSSIBLE LOOP *	55 6.61	WARRANT INFORMATION           Warrant         Crashes         Percent         Severity         Weight           I-1         21         38.20%         13.59         2.16           I-3         26         47.30%         6.61         1.38
70100010 28 3.51 Excluded: Comment	3 B ts:	CAPE FEAR	PENDER (RURAL) US 17 AT NC 210 * POSSIBLE LOOP *	64 6.87	WARRANT INFORMATION           Warrant         Crashes         Percent         Severity         Weight           I-1         27         42.20%         9.9         2.03           I-3         27         42.20%         6.87         1.48
70100033 29 3.51 Excluded: Comment	3 B ts:	CAPE FEAR	PENDER (RURAL) US 17 AT US 17 SB COUPLET * POSSIBLE LOOP *	64 6.87	WARRANT INFORMATION           Warrant         Crashes         Percent         Severity         Weight           I-1         27         42.20%         9.9         2.03           I-3         27         42.20%         6.87         1.48
64I00488 30 3.43 Excluded: Comment	3 B	CAPE FEAR	NEW HANOVER (WILMINGTON) SR 2816 (MP 0.53) AT CASTLE (MP 1.43)	41 12.6	WARRANT INFORMATION Warrant Crashes Percent Severity Weight  I-1 31 75.60% 14.6 3.43
64l00491 31 3.41 Excluded: ☐ Comment	3 B	CAPE FEAR	NEW HANOVER (WILMINGTON) US 17BUS (MP 4.88) AT SR 1175 (MP 2.18)	159 4.04	WARRANT INFORMATION Warrant Crashes Percent Severity Weight I-1 107 67.30% 4.2 3.41
31100749 32 3.34 Excluded: Comment	5 C ts:	CAPITAL	DURHAM (DURHAM) HORTON (MP 1.07) AT STADIUM (MP 0.98)	50 6.4	WARRANT INFORMATION           Warrant         Crashes         Percent         Severity         Weight           I-1         36         72.00%         8.09         2.21           I-3         22         44.00%         6.4         1.13
17I00228  33 3.32  Excluded: Comment	12 F ts:	SHELBY	CATAWBA (RURAL) NC 127 AT SR 1314 * POSSIBLE LOOP *	167 4.53	WARRANT INFORMATION Warrant Crashes Percent Severity Weight  I-1 86 51.50% 5.09 3.32
17100240 34 3.32 Excluded: Comment	12 F ts:	SHELBY	CATAWBA (RURAL) NC 127 AT THIRD * POSSIBLE LOOP *	167 4.53	WARRANT INFORMATION Warrant Crashes Percent Severity Weight  I-1 86 51.50% 5.09 3.32

PH Number State Total Rank Weight	Divison SHP Troop	Region	Location	Overall Crashes Severity Index	
59I01274 35 3.32 Excluded: ☐ Comment	10 H ts:	METROLINA	MECKLENBURG (CHARLOTTE) DAVIDSON (MP 0.34) AT FIFTH (MP 1.78)	25 7.58	WARRANT INFORMATION           Warrant         Crashes         Percent         Severity         Weight           I-1         24         96.00%         7.55         1.37           I-2         9         36.00%         7.58         1.22           I-3         12         48.00%         7.58         0.73
64I00487 36 3.31 Excluded: Comment	3 B	CAPE FEAR	NEW HANOVER (WILMINGTON) US 421 (MP 20.66) AT US 76 WB COUPLET (MP 12.02)	104 5.22	WARRANT INFORMATION Warrant Crashes Percent Severity Weight  I-1 80 76.90% 5.46 3.31
41100056 37 3.3 Excluded: Comment	4 C	EASTERN	HALIFAX (ROANOKE RAPIDS) NC 125 (MP 37.38) AT PARK	40 9.46	WARRANT INFORMATION           Warrant         Crashes         Percent         Severity         Weight           I-1         23         57.50%         11.13         1.94           I-3         18         45.00%         9.46         1.36
<b>59I01949</b> 38 3.28 Excluded: ☐ Comment	10 H ts:	METROLINA	MECKLENBURG (CHARLOTTE) NC 27 (MP 10.88) AT NC 49 (MP 15.14)	70 4.83	WARRANT INFORMATION           Warrant         Crashes         Percent         Severity         Weight           I-1         36         51.40%         4.29         1.17           I-4         27         38.60%         6.55         2.11
<b>76100062</b> 39 3.22 Excluded: Comment	8 H ts:	CAPITAL	RICHMOND (ROCKINGHAM) US 74 AT CLEMMER	31 12.9	WARRANT INFORMATION           Warrant         Crashes         Percent         Severity         Weight           I-1         20         64.50%         10.34         1.57           I-3         16         51.60%         12.87         1.65
59I01901 40 3.2 Excluded: Comment	10 H ts:	METROLINA	MECKLENBURG (CHARLOTTE) NC 51 (MP 5.20) AT BAYBROOK	37 6.45	WARRANT INFORMATION           Warrant         Crashes         Percent         Severity         Weight           I-1         15         40.50%         10         1.14           I-2         13         35.10%         4.42         1.03           I-3         20         54.10%         6.45         1.03
64I00524 41 3.18 Excluded: Comment	3 B ts:	CAPE FEAR	NEW HANOVER (RURAL) US 17BUS (MP 8.35) AT SR 1365	42 5.8	WARRANT INFORMATION           Warrant         Crashes         Percent         Severity         Weight           I-1         32         76.20%         6.38         1.55           I-2         17         40.50%         5.35         1.63
25100470 42 3.15 Excluded: Comment	6 B	SANDHILLS	CUMBERLAND (FAYETTEVILLE) US 401 (MP 6.02) AT SR 1256 (MP 0.00)	108 5.06	WARRANT INFORMATION Warrant Crashes Percent Severity Weight  I-1 58 53.70% 7.16 3.15
59I01620 43 3.15 Excluded: ☐ Comment	10 H ts:	METROLINA	MECKLENBURG (RURAL) SR 2805 (MP 0.73) AT SR 5047 (MP 0.00)	78 6.15	WARRANT INFORMATION Warrant Crashes Percent Severity Weight  I-1 66 84.60% 6.3 3.15

PH Number				Overall	
State Total	Divison			Crashes	
Rank Weight S	HP Troop	Region	Location	Severity Index	
80100032	13	BLUE RIDGE	RUTHERFORD (RURAL)	46	WARRANT INFORMATION Warrant Crashes Percent Severity Weight
44 3.15	G		US 221 (MP 9.47) AT SR 1148 (MP 0.00)	11.8	I-5 46 CROSSING 13.07 3.15
Excluded: Comments.	•				1-3 40 CROSSING 13.07 3.13
59101261	10	METROLINA	MECKLENBURG (CHARLOTTE)	56	WARRANT INFORMATION
45 3.14	Н		CALDWELL (MP 0.82) AT TRADE (MP 0.53)	6.45	Warrant Crashes Percent Severity Weight
Excluded: Comments	<u>.</u>				I-1 38 67.90% 5.67 1.64 I-3 29 51.80% 6.45 1.50
76100060	8	CAPITAL	RICHMOND (ROCKINGHAM)	45	WARRANT INFORMATION
46 3.12	Н	CAPITAL	US 1 (MP 10.82) AT US 220 (MP 0.00)	11.9	Warrant Crashes Percent Severity Weight
Excluded: Comments.					I-5 45 CROSSING 13.39 3.12
17100307	12	CHELDY	CATAWBA (RURAL)	150	WARRANT INFORMATION
47 3.05	F	SHELBY	NC 127 (MP 13.82) AT SR 1400 (MP 3.21)	5.13	Warrant Crashes Percent Severity Weight
Excluded: Comments.			( ( 6.2.)	00	I-1 75 50.00% 5.37 3.05
50100114	4 EASTERN JOHNSTON (RURAL)		33	WARRANT INFORMATION	
48 3.05	C	EASTERN	NC 96 (MP 38.42) AT NC 231 (MP 3.93)	14.7	Warrant Crashes Percent Severity Weight
Excluded: Comments.	_		,		I-5 33 CROSSING 15.1 3.05
03100015	10	METROLINA	ANSON (POLKTON)	35	WARRANT INFORMATION
49 3.03	Н	METROLINA	US 74 (MP 5.69) AT NC 218 (MP 7.75)	8.5	Warrant Crashes Percent Severity Weight
Excluded: Comments					I-1 24 68.60% 11.02 2.01
					I-3 15 42.90% 8.5 1.02
40101237	7	TRIAD	GUILFORD (HIGH POINT)	25	WARRANT INFORMATION Warrant Crashes Percent Severity Weight
50 2.99	D		NC 68 (MP 4.86) AT KIRKWOOD	6.99	I-1 15 60.00% 3.96 0.45
Excluded: Comments	•				I-2 10 40.00% 10.06 1.81
					I-3 13 52.00% 6.99 0.73
66100223	3	CAPE FEAR	ONSLOW (JACKSONVILLE)	49	WARRANT INFORMATION
51 2.99	В	0. 11 E 1 E 1 11 11 11 11 11 11 11 11 11 1	NC 53 (MP 1.27) AT CAROLINA FOREST	6.36	Warrant Crashes Percent Severity Weight
Excluded: Comments.	<u>.</u>				I-1 22 44.90% 10.58 1.77 I-3 24 49.00% 6.36 1.22
64100573	3	0.155.55.5	NEW HANOVER (WILMINGTON)	26	WARRANT INFORMATION
52 2.97	B	CAPE FEAR	JOHN BARRY AT SEVENTEENTH (MP 0.38)	7.05	Warrant Crashes Percent Severity Weight
Excluded: Comments.	_		521 ( 6.00)		I-1 15 57.70% 9.51 1.08
Exolution. — Confillents.					I-2 11 42.30% 5.04 0.99
					I-3 16 61.50% 7.05 0.90

PH Number				<u>Overall</u>	
State Total	Divison			Crashes	
Rank Weight S	HP Troop	Region	Location	Severity Index	
59101307	10	METROLINA	MECKLENBURG (CHARLOTTE)	55	WARRANT INFORMATION
53 2.96	Н	WETROLINA	COLLEGE (MP 10.28) AT STONEWALL	4.67	Warrant Crashes Percent Severity Weight
Excluded: Comments.	-				I-1 28 50.90% 3.64 0.77 I-2 20 36.40% 2.85 1.02
					1-4 24 43.60% 4.08 1.17
59101426	10	METROLINA	MECKLENBURG (CHARLOTTE)	48	WARRANT INFORMATION
54 2.95	Н	WETROLINA	US 29 (MP 10.13) AT FIFTH (MP 1.06)	5.51	Warrant Crashes Percent Severity Weight
Excluded: Comments					I-1 28 58.30% 6.09 1.29 I-4 19 39.60% 7.33 1.66
15100030	2		CARTERET (RURAL)	35	WARRANT INFORMATION
55 2.93	A	EASTERN	US 70 (MP 2.92) AT SR 1127 (MP 1.53)	13.9	Warrant Crashes Percent Severity Weight
Excluded: Comments.					I-5 35 CROSSING 16.59 2.93
59101202	10		MECKLENBURG (CHARLOTTE)	178	WARRANT INFORMATION
56 2.93	H	METROLINA	FOURTH (MP 2.23) AT KING (MP 1.52)	4.18	Warrant Crashes Percent Severity Weight
Excluded: Comments.			1 301(111 (iiii 2:23) / 11 (iii 1:32)	0	I-1 96 53.90% 4.03 2.93
91101389	5	CAPITAL	WAKE (RALEIGH)	100	WARRANT INFORMATION
57 2.92	C	CAPITAL	SR 1007 (MP 12.05) AT SR 2697 (MP 2.40)	5.11	Warrant Crashes Percent Severity Weight
Excluded: Comments	;				I-1 56 56.00% 6.88 2.92
59101609	10	METROLINA	MECKLENBURG (CHARLOTTE)	52	WARRANT INFORMATION
58 2.89	Н	WETROLINA	SR 2935 (MP 0.57) AT PLAZA WALK	6.44	Warrant Crashes Percent Severity Weight
Excluded: Comments					I-1 36 69.20% 4.91 1.34 I-3 30 57.70% 6.44 1.55
59101891	10		MECKLENBURG (RURAL)	57	WARRANT INFORMATION
59 2.88	Н	METROLINA	I 485 CLOCKWISE (MP 59.84) AT NC 115 (MP 4.13)	4.67	Warrant Crashes Percent Severity Weight
Excluded: Comments					I-1 24 42.10% 7.55 1.37
10100293			PUNCOMPE (PURM)	50	I-2 25 43.90% 3.37 1.51 WARRANT INFORMATION
	13	BLUE RIDGE	BUNCOMBE (RURAL)	50	Warrant Crashes Percent Severity Weight
60 2.86  Excluded: Comments.	G		US 25 (MP 12.00) AT CHESTNUT	8.36	I-2 18 36.00% 3.88 1.25
					I-3 24 48.00% 8.36 1.61
40101179	7	TRIAD	GUILFORD (HIGH POINT)	48	WARRANT INFORMATION Warrant Crashes Percent Severity Weight
61 2.86	D		SR 1300 (MP 5.05) AT SR 4053 (MP 1.08)	6.78	I-1 24 50.00% 9.48 1.72
Excluded: Comments.					I-3 21 43.80% 6.78 1.14

PH Number State Total Rank Weight	Divison SHP Troop	Region	Location	Overall Crashes Severity Index	
64100419 62 2.86 Excluded: Commen	3 B hts:	CAPE FEAR	NEW HANOVER (RURAL) US 421 (MP 14.77) AT SR 1197 (MP 0.00)	46 6.19	WARRANT INFORMATION           Warrant         Crashes         Percent         Severity         Weight           I-1         31         67.40%         7.74         1.82           I-3         21         45.70%         6.19         1.04
27100013 63 2.83 Excluded: Commen	1 A ots:	EASTERN	DARE (KILL DEVIL HILLS) US 158 (MP 8.11) AT THIRD	44 6.13	WARRANT INFORMATION           Warrant         Crashes         Percent         Severity         Weight           I-1         21         47.70%         10.69         1.70           I-3         23         52.30%         6.13         1.13
89I00160 64 2.83 Excluded: Commen	10 H nts:	METROLINA	UNION (RURAL) SR 1162 (MP 5.25) AT SR 1349 (MP 1.42)	55 8.77	WARRANT INFORMATION Warrant Crashes Percent Severity Weight  I-5 55 CROSSING 10.2 2.83
59I01358 65 2.82 Excluded: Commen	10 H ats:	METROLINA	MECKLENBURG (CHARLOTTE) DAVIDSON (MP 0.76) AT ELEVENTH (MP 0.42)	47 5.25	WARRANT INFORMATION           Warrant         Crashes         Percent         Severity         Weight           I-1         33         70.20%         6.16         1.54           I-4         18         38.30%         5.93         1.28
53100086 66 2.81 Excluded: Commen	2 A nts:	EASTERN	LENOIR (RURAL) NC 11 (MP 13.38) AT SR 1341 (MP 1.66) * POSSIBLE LOOP *	44 8.52	WARRANT INFORMATION           Warrant         Crashes         Percent         Severity         Weight           I-1         18         40.90%         8.09         1.10           I-3         25         56.80%         8.52         1.71
64100571 67 2.74 Excluded: Commen	3 B ets:	CAPE FEAR	NEW HANOVER (RURAL) NC 132 (MP 2.57) AT SEVENTEENTH (MP 0.00)	62 6.19	WARRANT INFORMATION           Warrant         Crashes         Percent         Severity         Weight           I-1         22         35.50%         7.47         1.25           I-3         30         48.40%         6.19         1.49
<b>40I01149</b> 68 2.72 Excluded: ☐ Commen	7 D hts:	TRIAD	GUILFORD (GREENSBORO) EDGEWORTH (MP 0.42) AT FRIENDLY (MP 8.18)	74 5.42	WARRANT INFORMATION Warrant Crashes Percent Severity Weight I-1 61 82.40% 5.88 2.72
59I01468 69 2.68 Excluded: Commen	10 H hts:	METROLINA	MECKLENBURG (RURAL) NC 24 (MP 22.24) AT NC 51 (MP 22.20)	80 5.65	WARRANT INFORMATION Warrant Crashes Percent Severity Weight I-1 55 68.80% 6.41 2.68
64100490 70 2.68 Excluded: Commen	3 B ots:	CAPE FEAR	NEW HANOVER (WILMINGTON) US 117 (MP 6.25) AT SR 1272 (MP 0.70)	139 5.07	WARRANT INFORMATION Warrant Crashes Percent Severity Weight I-1 70 50.40% 5.04 2.68

PH Number	Divison			<u>Overall</u> Crashes	
State Total Rank Weight	SHP Troop	Region	Location	Severity Index	
<b>91I01453</b> 71 2.68	5 C	CAPITAL	WAKE (RURAL) I 40 (MP 23.01) AT US 70BUS (MP 0.00) * POSSIBLE LOOP *	53 5.95	WARRANT INFORMATION Warrant Crashes Percent Severity Weight  I-4 21 39.60% 10.69 2.68
Excluded: Comm	nents:				
98I00028  72 2.67  Excluded: Comm	11 E nents:	SHELBY	YADKIN (RURAL) US 21 (MP 4.88) AT SR 1150 (MP 0.00)	29 15.3	WARRANT INFORMATION Warrant Crashes Percent Severity Weight  I-5 29 CROSSING 16.98 2.67
<b>40100926</b> 73 2.66 Excluded: ☐ Comm	7 D nents:	TRIAD	GUILFORD (RURAL) SR 1008 (MP 2.40) AT MUIRS CHAPEL (MP 0.00)	82 6.1	WARRANT INFORMATION Warrant Crashes Percent Severity Weight  I-1 51 62.20% 6.87 2.66
<b>40101252</b> 74 2.65 Excluded: ☐ Comm	7 D nents:	TRIAD	GUILFORD (RURAL) SR 1486 (MP 3.71) AT SR 1536 (MP 3.44)	32 6.38	WARRANT INFORMATION Warrant Crashes Percent Severity Weight    I-1
95100190 75 2.65 Excluded: Comm	4 C nents:	EASTERN	WAYNE (RURAL) NC 111 (MP 11.95) AT SR 1727 (MP 3.71)	27 7.64	WARRANT INFORMATION           Warrant         Crashes         Percent         Severity         Weight           I-1         15         55.60%         5.93         0.68           I-2         11         40.70%         5.04         0.99           I-3         16         59.30%         7.64         0.98
70100014  76 2.63  Excluded: Comm	3 B nents:	CAPE FEAR	PENDER (RURAL) US 421 (MP 14.61) AT NC 11 (MP 10.04)	28 12.8	WARRANT INFORMATION Warrant Crashes Percent Severity Weight  I-1 24 85.70% 14.48 2.63
91I01501 77 2.63 Excluded: Comm	5 C nents:	CAPITAL	WAKE (RALEIGH) SR 2697 (MP 2.07) AT ROGER	47 6.39	WARRANT INFORMATION           Warrant         Crashes         Percent         Severity         Weight           I-1         25         53.20%         8.77         1.66           I-3         19         40.40%         6.39         0.97
<b>00100140</b> 78 2.62 Excluded: ☐ Comm	7 D nents:	TRIAD	ALAMANCE (ALAMANCE) US 70 (MP 6.05) AT NC 87 (MP 21.15)	48 5.35	WARRANT INFORMATION           Warrant         Crashes         Percent         Severity         Weight           I-1         29         60.40%         6.93         1.52           I-2         17         35.40%         3.61         1.10
<b>40100968</b> 79 2.62 Excluded: Comm	7 D nents:	TRIAD	GUILFORD (GREENSBORO) EUGENE (MP 1.24) AT WASHINGTON (MP 10.19)	45 6.26	WARRANT INFORMATION           Warrant         Crashes         Percent         Severity         Weight           I-1         30         66.70%         6.67         1.52           I-3         22         48.90%         6.26         1.10

PH Number State Total	Divison SHP Troop	Pagion	Location	Overall Crashes Severity Index	
Rank Weight  66100204  80 2.62  Excluded: Comm	3 B	Region  CAPE FEAR	ONSLOW (RURAL) SR 1406 (MP 6.53) AT SR 1452 (MP 0.00)	69 5.88	WARRANT INFORMATION Warrant Crashes Percent Severity Weight I-1 53 76.80% 6.51 2.62
91I01150 81 2.62 Excluded: Comm	5 C ments:	CAPITAL	WAKE (RURAL) SR 1728 (MP 4.56) AT SR 3009 (MP 3.44)	109 3.44	WARRANT INFORMATION Warrant Crashes Percent Severity Weight I-4 56 51.40% 3.91 2.62
<b>40100878</b> 82 2.59 Excluded: ☐ Comm	7 D ments:	TRIAD	GUILFORD (GREENSBORO) HOLDEN (MP 2.53) AT VANDALIA (MP 4.04)	36 4.29	WARRANT INFORMATION Warrant Crashes Percent Severity Weight  I-1 20 55.60% 4.7 0.71 I-2 14 38.90% 4.7 1.18 I-4 14 38.90% 4.17 0.70
53l00090 83 2.59 Excluded: Comm	2 A ments:	EASTERN	LENOIR (KINSTON) US 70 (MP 11.19) AT SR 1548 (MP 0.00)	48 7.36	WARRANT INFORMATION Warrant Crashes Percent Severity Weight  I-1 30 62.50% 5.69 1.29 I-3 22 45.80% 7.36 1.30
<b>46100009</b> 84 2.57 Excluded: ☐ Comm	8 H ments:	CAPITAL	HOKE (RURAL) NC 211 (MP 3.57) AT SR 1105 (MP 6.66)	29 8.21	WARRANT INFORMATION Warrant Crashes Percent Severity Weight  I-1 26 89.70% 9.04 1.78 I-3 12 41.40% 8.21 0.79
59I01602 85 2.55 Excluded: ☐ Comm	10 H ments:	METROLINA	MECKLENBURG (CHARLOTTE) DAVIDSON (MP 1.39) AT PARKWOOD (MP 0.52)	35 5.7	WARRANT INFORMATION Warrant Crashes Percent Severity Weight  I-1 13 37.10% 10.25 1.01 I-4 16 45.70% 8.05 1.54
59I01937 86 2.55 Excluded: ☐ Comm	10 H ments:	METROLINA	MECKLENBURG (CHARLOTTE) US 29 (MP 15.16) AT ORR (MP 0.00)	46 6.03	WARRANT INFORMATION Warrant Crashes Percent Severity Weight  I-1 19 41.30% 9.66 1.39 I-3 24 52.20% 6.03 1.16
70100024 87 2.55 Excluded: Comm	3 B ments:	CAPE FEAR	PENDER (RURAL) NC 210 (MP 42.78) AT SR 1120 (MP 0.00)	25 17.3	WARRANT INFORMATION Warrant Crashes Percent Severity Weight  I-5 25 CROSSING 20.23 2.55
12l00259 88 2.54 Excluded: Comm	10 E nents:	METROLINA	CABARRUS (CONCORD) US 29 (MP 8.63) AT NC 73 * POSSIBLE LOOP *	131 3.84	WARRANT INFORMATION Warrant Crashes Percent Severity Weight I-1 67 51.10% 5 2.54

PH Number State Total	Divison			<u>Overall</u> Crashes	
Rank Weight	SHP Troop	Region	Location	Severity Index	
<b>31100534</b> 89 2.54	5 C	CAPITAL	DURHAM (DURHAM) US 15BUS SB COUPLET (MP 3.89) AT SR 1365 (MP 0.35)	103 3.87	WARRANT INFORMATION Warrant Crashes Percent Severity Weight I-1 83 80.60% 4.03 2.54
Excluded: Commer	nts:				
<b>40I01256</b> 90 2.54 Excluded: ☐ Commen	7 D nts:	TRIAD	GUILFORD (RURAL) SR 4121 (MP 6.04) AT OAKWOOD	36 7.22	WARRANT INFORMATION           Warrant         Crashes         Percent         Severity         Weight           I-1         18         50.00%         9.73         1.33           I-3         21         58.30%         7.22         1.21
59I01820 91 2.54 Excluded: ☐ Comment	10 H nts:	METROLINA	MECKLENBURG (CHARLOTTE) US 74 (MP 10.86) AT NC 27 (MP 12.88)	111 4.6	WARRANT INFORMATION Warrant Crashes Percent Severity Weight  I-1 68 61.30% 4.92 2.54
64I00473 92 2.52 Excluded: Commen	3 B nts:	CAPE FEAR	NEW HANOVER (WILMINGTON) US 117 (MP 4.81) AT SR 2313 (MP 0.00)	60 4.08	WARRANT INFORMATION           Warrant         Crashes         Percent         Severity         Weight           I-1         38         63.30%         4.31         1.24           I-4         26         43.30%         4.13         1.28
33100593 93 2.48 Excluded: Commen	9 E nts:	TRIAD	FORSYTH (RURAL) NC 150 AT PARK * POSSIBLE LOOP *	50 6.4	WARRANT INFORMATION           Warrant         Crashes         Percent         Severity         Weight           I-1         22         44.00%         7.81         1.30           I-3         23         46.00%         6.4         1.18
33100592 94 2.48 Excluded: ☐ Comment	9 E nts:	TRIAD	FORSYTH (RURAL) PARK AT PETERS CREEK * POSSIBLE LOOP *	50 6.4	WARRANT INFORMATION           Warrant         Crashes         Percent         Severity         Weight           I-1         22         44.00%         7.81         1.30           I-3         23         46.00%         6.4         1.18
12I00191 95 2.45 Excluded: Commen	10 E nts:	METROLINA	CABARRUS (RURAL) SR 1305 (MP 0.00) AT SR 1394 (MP 4.98)	50 5.62	WARRANT INFORMATION Warrant Crashes Percent Severity Weight I-4 26 52.00% 7.9 2.45
59I01907 96 2.45 Excluded: Commen	10 H nts:	METROLINA	MECKLENBURG (CHARLOTTE) SR 1816 (MP 1.39) AT SR 1818 (MP 0.00)	94 4.09	WARRANT INFORMATION Warrant Crashes Percent Severity Weight  I-4 40 42.60% 5.12 2.45
59I01913 97 2.44 Excluded: Commel	10 H nts:	METROLINA	MECKLENBURG (CHARLOTTE) SR 3649 (MP 2.34) AT COMMUNITY HOUSE (MP 0.00)	42 6.15	WARRANT INFORMATION           Warrant         Crashes         Percent         Severity         Weight           I-1         21         50.00%         8.84         1.41           I-3         21         50.00%         6.15         1.03

PH Number				<u>Overall</u>	
State Total	Divison	Danis	Lauren	Crashes	
Rank Weight	SHP Troop	Region	Location	Severity Index	
59101488	10	METROLINA	MECKLENBURG (MATTHEWS)	65	WARRANT INFORMATION Warrant Crashes Percent Severity Weight
98 2.44	Н		NC 51 (MP 13.69) AT SR 5215 (MP 0.01)	3.28	I-1 37 56.90% 4.4 1.23
Excluded: Comme	ents:				I-2 23 35.40% 2.93 1.21
64100368	3	CAPE FEAR	NEW HANOVER (WILMINGTON)	52	WARRANT INFORMATION Warrant Crashes Percent Severity Weight
99 2.44	В		SR 1175 (MP 1.43) AT RANDALL (MP 1.09)	4.56	I-1 31 59.60% 4.82 1.13
Excluded: Comme	ents:				I-4 21 40.40% 5.23 1.31
10100312	13	BLUE RIDGE	BUNCOMBE (ASHEVILLE)	30	WARRANT INFORMATION
100 2.43	G	BLUE RIDGE	US 70 (MP 18.54) AT SR 2006 (MP 0.00) *	8.27	Warrant Crashes Percent Severity Weight
			POSSIBLE LOOP *		I-1 18 60.00% 11.48 1.57 I-3 13 43.30% 8.27 0.86
Excluded: Comme	ents:				
73100272	2	EASTERN	PITT (GREENVILLE)	111	WARRANT INFORMATION Warrant Crashes Percent Severity Weight
101 2.43	Α		ARLINGTON (MP 1.29) AT RED BANKS (MP 0.91)	3.62	Warrant Crashes   Percent   Severity   Weight
Excluded: Comme	ents:				1-1 /3 07.00% 4.20 2.43
25100522	6	SANDHILLS	CUMBERLAND (FAYETTEVILLE)	28	WARRANT INFORMATION
102 2.41	В	SANDITILLS	SR 1007 (MP 2.32) AT DALLAS	6.09	Warrant Crashes Percent Severity Weight
Excluded: Comme	ents:				I-1 15 53.60% 8.03 0.91 I-4 13 46.40% 9.68 1.50
12100236	10	METROLINIA	CABARRUS (CONCORD)	94	WARRANT INFORMATION
103 2.4	E	METROLINA	US 29 (MP 5.91) AT SR 1002 (MP 9.55)	3.68	Warrant Crashes Percent Severity Weight
Excluded: Comme	ents:		, , , , , , , , , , , , , , , , , , , ,		I-4 38 40.40% 5.28 2.40
59101892	10		MECKLENBURG (CHARLOTTE)	58	WARRANT INFORMATION
104 2.4	H	METROLINA	US 29 (MP 10.56) AT TENTH (MP 1.37)	4.83	Warrant Crashes Percent Severity Weight
Excluded: Comme			20 20 ( 10100) 111 ( 1101)		I-1 22 37.90% 6.38 1.06
40100941			OUII FORD (RUDAL)		I-4 23 39.70% 4.86 1.34 WARRANT INFORMATION
	7	TRIAD	GUILFORD (RURAL) SR 1278 (MP 1.97) AT SR 1471 (MP 1.37)	32 7.76	Warrant Crashes Percent Severity Weight
105 2.38 Excluded: Comme	D D		3K 1210 (MP 1.91) AT 3K 1411 (MP 1.31)	1.10	I-1 19 59.40% 10.05 1.45
	วเหง.				I-3 15 46.90% 7.76 0.93
59101618	10	METROLINA	MECKLENBURG (CHARLOTTE)	36	WARRANT INFORMATION Warrant Crashes Percent Severity Weight
106 2.38	Н		SR 1126 (MP 1.03) AT SR 1128 (MP 0.59)	7.22	1-1 20 55.60% 9.6 1.46
Excluded: Comme	ents:				I-3 16 44.40% 7.22 0.92

PH Number				<u>Overall</u>	
State Total Rank Weight	Divison SHP Troop	Region	Location	Crashes Severity Index	
64I00389 107 2.38 Excluded: ☐ Comment	3 B s:	CAPE FEAR	NEW HANOVER (RURAL) US 117 (MP 9.11) AT SR 2048 (MP 0.87)	108 4.75	WARRANT INFORMATION Warrant Crashes Percent Severity Weight I-1 44 40.70% 7.14 2.38
<b>67100137</b> 108 2.38 Excluded: ☐ Comment	7 D s:	TRIAD	ORANGE (RURAL) NC 57 (MP 8.65) AT NC 157 (MP 4.36)	37 10.8	WARRANT INFORMATION Warrant Crashes Percent Severity Weight  I-5 37 CROSSING 12.15 2.38
<b>03100019</b> 109 2.37 Excluded: ☐ Comment	10 H s:	METROLINA	ANSON (WADESBORO) US 52 (MP 14.64) AT US 74 * POSSIBLE LOOP *	100 4.35	WARRANT INFORMATION Warrant Crashes Percent Severity Weight  I-1 52 52.00% 6.02 2.37
<b>17I00325</b> 110 2.37 Excluded: ☐ Comment	12 F s:	SHELBY	CATAWBA (RURAL) SR 1306 AT SR 1355 * POSSIBLE LOOP *	154 3.13	WARRANT INFORMATION Warrant Crashes Percent Severity Weight I-1 82 53.20% 3.82 2.37
<b>59I01947</b> 111 2.37 Excluded: ☐ Comment	10 H s:	METROLINA	MECKLENBURG (CHARLOTTE) NC 24 (MP 13.88) AT HICKORY GROVE (MP 1.43)	109 4.39	WARRANT INFORMATION Warrant Crashes Percent Severity Weight  I-4 43 39.40% 4.61 2.37
23100050 112 2.36 Excluded: Comment	6 B s:	SANDHILLS	COLUMBUS (RURAL) US 74 (MP 6.68) AT SR 1574 (MP 6.62)	40 9.6	WARRANT INFORMATION Warrant Crashes Percent Severity Weight  I-5 40 CROSSING 9.86 2.36
64I00501 113 2.36 Excluded: ☐ Comment	3 B s:	CAPE FEAR	NEW HANOVER (WILMINGTON) US 17BUS (MP 4.05) AT COVIL	77 5.54	WARRANT INFORMATION Warrant Crashes Percent Severity Weight I-1 50 64.90% 6.22 2.36
73I00283  114	2 A s:	EASTERN	PITT (GREENVILLE) SR 1700 (MP 1.82) AT SR 1708 (MP 1.23)	112 4.19	WARRANT INFORMATION Warrant Crashes Percent Severity Weight I-1 51 45.50% 6.11 2.36
77100098  115	6 B s:	SANDHILLS	ROBESON (RURAL) SR 1003 (MP 11.73) AT SR 1339 (MP 6.29)	30 7.72	WARRANT INFORMATION           Warrant         Crashes         Percent         Severity         Weight           I-1         27         90.00%         7.92         1.62           I-3         12         40.00%         7.72         0.74

PH Number State Total Rank Weight	Divison SHP Troop	Region	Location	Overall Crashes Severity Index	
<b>59I01397</b> 116 2.33 <i>Excluded:</i> ☐ <i>Comments</i>	10 H s:	METROLINA	MECKLENBURG (RURAL) US 74 AT SR 3154 * POSSIBLE LOOP *	92 4.94	WARRANT INFORMATION Warrant Crashes Percent Severity Weight  I-1 56 60.90% 5.49 2.33
<b>59I01398</b> 117	10 H s:	METROLINA	MECKLENBURG (RURAL) US 74 AT SR 3333 * POSSIBLE LOOP *	92 4.94	WARRANT INFORMATION Warrant Crashes Percent Severity Weight I-1 56 60.90% 5.49 2.33
73I00175  118 2.32  Excluded: Comments	2 A s:	EASTERN	PITT (GREENVILLE) US 13 (MP 11.25) AT CHESTNUT (MP 0.00)	62 3.39	WARRANT INFORMATION           Warrant         Crashes         Percent         Severity         Weight           I-1         32         51.60%         4.47         1.08           I-2         25         40.30%         2.78         1.24
95I00123 119 2.32 Excluded: ☐ Comments	4 C	EASTERN	WAYNE (RURAL) US 117 (MP 4.85) AT SR 1135 (MP 0.11)	47 8	WARRANT INFORMATION Warrant Crashes Percent Severity Weight  I-5 47 CROSSING 9.44 2.32
59I01452 120 2.31 Excluded: ☐ Comments	10 H s:	METROLINA	MECKLENBURG (CHARLOTTE) SR 2935 (MP 0.00) AT SR 2974 (MP 0.55)	89 5.95	WARRANT INFORMATION Warrant Crashes Percent Severity Weight I-1 35 39.30% 8.71 2.31
91I01586 121 2.31 Excluded: Comments	5 C s:	CAPITAL	WAKE (GARNER) SR 2547 (MP 2.74) AT SR 2812 (MP 5.21)	48 4.08	WARRANT INFORMATION           Warrant         Crashes         Percent         Severity         Weight           I-1         25         52.10%         4.26         0.81           I-2         17         35.40%         4.92         1.50
12100224 122 2.3 Excluded: Comments	10 E s:	METROLINA	CABARRUS (KANNAPOLIS) SR 2000 (MP 0.86) AT SR 2154 (MP 0.00)	26 7.9	WARRANT INFORMATION           Warrant         Crashes         Percent         Severity         Weight           I-1         23         88.50%         8.48         1.48           I-3         13         50.00%         7.9         0.82
25100417  123 2.3  Excluded: Comments	6 B	SANDHILLS	CUMBERLAND (RURAL) NC 24 AT ROWAN * POSSIBLE LOOP *	125 4.15	WARRANT INFORMATION Warrant Crashes Percent Severity Weight  I-1 50 40.00% 6.07 2.30
25100471  124 2.3  Excluded: Comments	6 B	SANDHILLS	CUMBERLAND (RURAL) NC 24 AT SR 3147 * POSSIBLE LOOP *	125 4.15	WARRANT INFORMATION Warrant Crashes Percent Severity Weight I-1 50 40.00% 6.07 2.30

PH Number State Total Rank Weight	Divison SHP Troop	Region	Location	Overall Crashes Severity Index	
25100469 125 2.3 Excluded: Comments	6 B	SANDHILLS	CUMBERLAND (RURAL) NC 24 AT SR 3828 * POSSIBLE LOOP *	125 4.15	WARRANT INFORMATION Warrant Crashes Percent Severity Weight  I-1 50 40.00% 6.07 2.30
57100015 126 2.3 Excluded: Comments	1 A s:	EASTERN	MARTIN (RURAL) NC 11 (MP 12.76) AT NC 903 (MP 19.16)	32 11.8	WARRANT INFORMATION Warrant Crashes Percent Severity Weight  I-5 32 CROSSING 13.53 2.30
03100021 127 2.29 Excluded: ☐ Comments	10 H s:	METROLINA	ANSON (WADESBORO) US 52 (MP 12.56) AT WADE (MP 1.22)	40 6.04	WARRANT INFORMATION           Warrant         Crashes         Percent         Severity         Weight           I-1         23         57.50%         8.16         1.42           I-3         18         45.00%         6.04         0.87
27I00021 128 2.29 Excluded: Comments	1 A s:	EASTERN	DARE (KILL DEVIL HILLS) US 158 (MP 8.50) AT FIRST	48 6.78	WARRANT INFORMATION           Warrant         Crashes         Percent         Severity         Weight           I-1         17         35.40%         8.94         1.15           I-3         21         43.80%         6.78         1.14
40100592 129 2.29 Excluded: ☐ Comments	7 D s:	TRIAD	GUILFORD (RURAL) CONE (MP 0.22) AT ORANGE	28 7.41	WARRANT INFORMATION           Warrant         Crashes         Percent         Severity         Weight           I-3         13         46.40%         7.41         0.77           I-4         14         50.00%         9.06         1.52
<b>59I01497</b> 130 2.29 <i>Excluded:</i> ☐ <i>Comments</i>	10 H	METROLINA	MECKLENBURG (CHARLOTTE) US 29 (MP 15.71) AT HEATHWAY	33 7.11	WARRANT INFORMATION           Warrant         Crashes         Percent         Severity         Weight           I-1         18         54.50%         9.32         1.27           I-3         18         54.50%         7.11         1.02
<b>09100072</b> 131 2.27 Excluded: ☐ Comments	3 B s:	CAPE FEAR	BRUNSWICK (RURAL) US 74 (MP 3.56) AT NC 87 (MP 27.85)	33 7.84	WARRANT INFORMATION           Warrant         Crashes         Percent         Severity         Weight           I-1         18         54.50%         9.32         1.27           I-3         16         48.50%         7.84         1.00
79I00204  132	9 E s:	TRIAD	ROWAN (SALISBURY) NC 150 (MP 15.26) AT LINCOLNTON (MP 1.33)	59 5.95	WARRANT INFORMATION Warrant Crashes Percent Severity Weight  I-1 30 50.80% 10 2.27
53100074 133 2.26 Excluded: Comments	2 A S:	EASTERN	LENOIR (KINSTON) NC 11 (MP 18.88) AT SR 1810 (MP 4.23)	25 6.03	WARRANT INFORMATION           Warrant         Crashes         Percent         Severity         Weight           I-1         17         68.00%         5.79         0.75           I-2         9         36.00%         5.11         0.83           I-3         14         56.00%         6.03         0.68

PH Number State Total Rank Weight	Divison SHP Troop	Region	Location	Overall Crashes Severity Index	
<b>73100298</b> 134 2.26	2 A	EASTERN	PITT (RURAL) US 13 (MP 8.39) AT US 264ALT (MP 14.01) * POSSIBLE LOOP *	74 5.55	WARRANT INFORMATION Warrant Crashes Percent Severity Weight  I-1 36 48.60% 8.29 2.26
40101241 135 2.25  Excluded: ☐ Comme	7 D	TRIAD	GUILFORD (HIGH POINT) SR 1009 (MP 3.44) AT SR 1113 (MP 0.00) * POSSIBLE LOOP *	58 6.01	WARRANT INFORMATION Warrant Crashes Percent Severity Weight I-1 43 74.10% 6.89 2.25
40100737 136 2.21 Excluded: ☐ Comme	7 D	TRIAD	GUILFORD (HIGH POINT) ELM (MP 0.49) AT GATEWOOD	28 5.49	WARRANT INFORMATION Warrant Crashes Percent Severity Weight  I-1 24 85.70% 5.93 1.08 I-2 11 39.30% 5.71 1.13
76I00061 137 2.21 Excluded: ☐ Comme	8 H ents:	CAPITAL	RICHMOND (ROCKINGHAM) US 74 AT US 220	33 6.44	WARRANT INFORMATION Warrant Crashes Percent Severity Weight  I-1 25 75.80% 7.88 1.49 I-3 14 42.40% 6.44 0.72
<b>42100068</b> 138 2.2 Excluded: ☐ Comme	6 B ents:	SANDHILLS	HARNETT (RURAL) SR 1703 (MP 5.32) AT SR 1725 (MP 1.94)	40 9.79	WARRANT INFORMATION Warrant Crashes Percent Severity Weight  I-5 40 CROSSING 10.25 2.20
46l00013 139 2.2 Excluded: ☐ Comme	8 H ents:	CAPITAL	HOKE (RURAL) US 401 (MP 13.09) AT SR 1408 (MP 0.01)	68 6.74	WARRANT INFORMATION Warrant Crashes Percent Severity Weight I-1 28 41.20% 10.38 2.20
59I01979 140 2.2 Excluded: ☐ Comme	10 H ents:	METROLINA	MECKLENBURG (CHARLOTTE) LAWYERS AT W T HARRIS	38 4.7	WARRANT INFORMATION Warrant Crashes Percent Severity Weight  1-2 14 36.80% 5.23 1.31 1-4 15 39.50% 4.95 0.89
31100591 141 2.18 Excluded: Comme	5 C ents:	CAPITAL	DURHAM (DURHAM) US 501BUS (MP 8.08) AT OLYMPIC	27 5.73	WARRANT INFORMATION Warrant Crashes Percent Severity Weight    1-1
35I00213 142 2.18 Excluded: Comme	12 H ents:	SHELBY	GASTON (RURAL) US 321 (MP 7.27) AT SR 2466 (MP 1.67)	27 7.92	WARRANT INFORMATION           Warrant         Crashes         Percent         Severity         Weight           I-1         23         85.20%         8.48         1.48           I-3         11         40.70%         7.92         0.70

PH Number State Total Rank Weight S	Divison HP Troop	Region	Location	Overall Crashes Severity Index	
<b>89I00177</b> 143 2.17 Excluded: ☐ Comments	10 H :	METROLINA	UNION (MONROE) US 74 (MP 14.34) AT SR 1941 (MP 9.17)	33 8.51	WARRANT INFORMATION           Warrant         Crashes         Percent         Severity         Weight           I-1         17         51.50%         8.94         1.15           I-3         15         45.50%         8.51         1.02
12I00251 144 2.16 Excluded: Comments	10 E	METROLINA	CABARRUS (RURAL) US 29 (MP 7.30) AT SR 1394 (MP 0.00)	99 6.14	WARRANT INFORMATION Warrant Crashes Percent Severity Weight  I-3 44 44.40% 6.14 2.16
<b>59I01393</b> 145 2.15 Excluded: ☐ Comments	10 H :	METROLINA	MECKLENBURG (CHARLOTTE) BARRINGTON (MP 23.94) AT MILTON (MP 1.01)	35 5.44	WARRANT INFORMATION           Warrant         Crashes         Percent         Severity         Weight           I-1         26         74.30%         5.55         1.09           I-4         15         42.90%         5.93         1.06
89100087  146 2.15  Excluded: Comments	10 H :	METROLINA	UNION (RURAL) NC 200 (MP 3.45) AT SR 1117 (MP 2.95)	50 7.29	WARRANT INFORMATION Warrant Crashes Percent Severity Weight  I-5 50 CROSSING 8.31 2.15
<b>00100187</b> 147 2.14 Excluded: ☐ Comments	7 D	TRIAD	ALAMANCE (ALAMANCE) NC 62 (MP 7.40) AT SR 1306 (MP 0.00)	38 5.33	WARRANT INFORMATION Warrant Crashes Percent Severity Weight  I-2 14 36.80% 8.53 2.14
<b>40I01205</b> 148 2.14  Excluded: ☐ Comments	7 D	TRIAD	GUILFORD (GREENSBORO) SR 1007 (MP 9.10) AT SR 1007 SB COUPLET (MP 0.88)	49 6.62	WARRANT INFORMATION           Warrant         Crashes         Percent         Severity         Weight           I-1         25         51.00%         4.26         0.81           I-3         25         51.00%         6.62         1.33
80100050 149 2.14 Excluded: Comments	13 G	BLUE RIDGE	RUTHERFORD (FOREST CITY) SR 2179 (MP 0.53) AT SR 2213 (MP 0.19)	25 7.58	WARRANT INFORMATION           Warrant         Crashes         Percent         Severity         Weight           I-1         21         84.00%         8.49         1.35           I-3         13         52.00%         7.58         0.79
91I01293 150 2.14 Excluded: Comments	5 C	CAPITAL	WAKE (RALEIGH) SR 2018 (MP 0.00) AT SR 2030 (MP 0.72)	66 4.98	WARRANT INFORMATION Warrant Crashes Percent Severity Weight  I-1 34 51.50% 8.29 2.14
<b>08I00039</b> 151 2.13 Excluded: ☐ Comments	6 B	SANDHILLS	BLADEN (RURAL) NC 41 (MP 4.97) AT NC 410 (MP 14.17)	25 7.88	WARRANT INFORMATION           Warrant         Crashes         Percent         Severity         Weight           I-1         15         60.00%         10.99         1.25           I-3         14         56.00%         7.88         0.88

PH Numbe					<u>Overall</u>	
State Tot Rank Wei	lai	oivison P Troop	Region	Location	Crashes Severity Index	
<b>59101888</b> 152 2	2.12	10 H	METROLINA	MECKLENBURG (CHARLOTTE) I 277 (MP 1.17) AT SR 4798 SB COUPLET (MP 0.03) * POSSIBLE LOOP *	96 4.39	WARRANT INFORMATION Warrant Crashes Percent Severity Weight I-1 57 59.40% 4.89 2.12
Excluded:	Comments:					
89I00123 153 2 Excluded:	2.12 Comments:	10 H	METROLINA	UNION (RURAL) SR 1367 (MP 6.58) AT SR 1514 (MP 2.96)	76 5.02	WARRANT INFORMATION Warrant Crashes Percent Severity Weight  I-5 76 CROSSING 5.52 2.12
25100497 154 2 Excluded:	2.11 Comments:	6 B	SANDHILLS	CUMBERLAND (FAYETTEVILLE) US 401BUS (MP 2.97) AT PURDUE (MP 1.22)	53 7.66	WARRANT INFORMATION Warrant Crashes Percent Severity Weight I-1 21 39.60% 13.24 2.11
33I00604 155 Excluded:	2.1  Comments:	9 E	TRIAD	FORSYTH (WINSTON-SALEM) NC 67 (MP 7.49) AT WINONA	26 13.5	WARRANT INFORMATION Warrant Crashes Percent Severity Weight  I-5 26 CROSSING 15.04 2.10
<b>59I01272</b> 156 <i>Excluded:</i>	2.1  Comments:	10 H	METROLINA	MECKLENBURG (CHARLOTTE) CALDWELL (MP 0.75) AT FOURTH (MP 1.57)	73 4.75	WARRANT INFORMATION Warrant Crashes Percent Severity Weight  I-1 55 75.30% 5.04 2.10
17100447 157 2 Excluded:	2.07 Comments:	12 F	SHELBY	CATAWBA (RURAL) SR 1005 (MP 14.11) AT SR 1441 (MP 2.49)	28 7.14	WARRANT INFORMATION Warrant Crashes Percent Severity Weight  I-1 17 60.70% 9.38 1.21 I-3 15 53.60% 7.14 0.86
35I00264 158 2 Excluded:	2.07 Comments:	12 H	SHELBY	GASTON (DALLAS) US 321BUS (MP 0.15) AT NC 275 (MP 3.74)	78 4.15	WARRANT INFORMATION Warrant Crashes Percent Severity Weight I-1 49 62.80% 5.57 2.07
<b>40100907</b> 159 2 <i>Excluded:</i>	2.07 Comments:	7 D	TRIAD	GUILFORD (GREENSBORO) SR 4121 (MP 5.66) AT MERRITT (MP 2.15)	100 4.87	WARRANT INFORMATION Warrant Crashes Percent Severity Weight I-1 42 42.00% 6.5 2.07
50I00153 160 2 Excluded:	2.07 Comments:	4 C	EASTERN	JOHNSTON (RURAL) SR 1701 (MP 2.91) AT SR 1716 (MP 3.22)	22 15.4	WARRANT INFORMATION Warrant Crashes Percent Severity Weight  I-5 22 CROSSING 15.7 2.07

PH Number State Total Rank Weight	Divison SHP Troop	Region	Location	Overall Crashes Severity Index	
73I00158  161 2.07  Excluded: ☐ Comments	2 A	EASTERN	PITT (RURAL) NC 43 (MP 14.61) AT SR 1708 (MP 3.48)	133 3.23	WARRANT INFORMATION Warrant Crashes Percent Severity Weight I-1 73 54.90% 3.74 2.07
<b>40I01210</b> 162 2.06 Excluded: ☐ Comments	7 D	TRIAD	GUILFORD (HIGH POINT) SR 1541 (MP 5.40) AT PREMIER	32 6.61	WARRANT INFORMATION           Warrant         Crashes         Percent         Severity         Weight           I-1         12         37.50%         12.25         1.11           I-3         18         56.30%         6.61         0.95
50100069 163 2.06 Excluded: ☐ Comments	4 C	EASTERN	JOHNSTON (RURAL) US 70 (MP 22.29) AT SR 2310 (MP 3.82)	29 11.9	WARRANT INFORMATION Warrant Crashes Percent Severity Weight  I-5 29 CROSSING 13.56 2.06
91100903 164 2.06 Excluded: ☐ Comments	5 C	CAPITAL	WAKE (RALEIGH) SR 2041 (MP 2.24) AT SR 2042 (MP 0.00)	32 6.14	WARRANT INFORMATION Warrant Crashes Percent Severity Weight  I-1 24 75.00% 7.24 1.32 I-3 15 46.90% 6.14 0.74
91I01413 165 2.06 Excluded: ☐ Comments	5 C	CAPITAL	WAKE (RURAL) US 401 (MP 9.91) AT SR 2811 (MP 0.01)	44 4.4	WARRANT INFORMATION Warrant Crashes Percent Severity Weight  I-2 17 38.60% 6.76 2.06
89100134 166 2.05 Excluded: Comments	10 H s:	METROLINA	UNION (RURAL) NC 218 (MP 1.32) AT SR 1525 (MP 5.43)	25 10.9	WARRANT INFORMATION Warrant Crashes Percent Severity Weight I-1 23 92.00% 11.77 2.05
25100452 167 2.03 Excluded: Comments	6 B	SANDHILLS	CUMBERLAND (RURAL) NC 87 (MP 6.17) AT SR 2238 (MP 3.68)	60 5.22	WARRANT INFORMATION Warrant Crashes Percent Severity Weight I-1 37 61.70% 7.25 2.03
35100329 168 2.03 Excluded: Comments	12 H s:	SHELBY	GASTON (GASTONIA) COX AT GASTON MALL	32 4.24	WARRANT INFORMATION           Warrant         Crashes         Percent         Severity         Weight           I-1         17         53.10%         4.92         0.63           I-2         19         59.40%         4.12         1.40
<b>40100805</b> 169 2.03 Excluded: ☐ Comments	7 D s:	TRIAD	GUILFORD (GREENSBORO) GILLESPIE (MP 0.51) AT MCCONNELL (MP 10.85)	25 5.74	WARRANT INFORMATION           Warrant         Crashes         Percent         Severity         Weight           I-1         22         88.00%         5.37         0.90           I-2         11         44.00%         5.71         1.13

PH Number State Total Rank Weight S	Divison HP Troop	Region	Location	Overall Crashes Severity Index	
<b>40I01203</b> 170 2.03 Excluded: ☐ Comments	7 D :	TRIAD	GUILFORD (GREENSBORO) SR 1001 (MP 3.33) AT LEES CHAPEL (MP 0.00)	89 5.51	WARRANT INFORMATION Warrant Crashes Percent Severity Weight  I-1 53 59.60% 5.05 2.03
28I00191 171 2.02 Excluded: Comments	9 E :	TRIAD	DAVIDSON (RURAL) NC 109 (MP 32.15) AT SR 1756 (MP 0.00)	30 6.98	WARRANT INFORMATION           Warrant         Crashes         Percent         Severity         Weight           I-1         20         66.70%         8.49         1.29           I-3         13         43.30%         6.98         0.73
40101026 172 2.02 Excluded: ☐ Comments	7 D	TRIAD	GUILFORD (GREENSBORO) SR 1129 (MP 8.46) AT SR 1424 (MP 0.00)	126 4	WARRANT INFORMATION Warrant Crashes Percent Severity Weight I-1 66 52.40% 4.03 2.02
64100495 173 2.02 Excluded: Comments	3 B	CAPE FEAR	NEW HANOVER (WILMINGTON) US 76 (MP 1.81) AT SR 1218 (MP 0.09)	73 4.75	WARRANT INFORMATION Warrant Crashes Percent Severity Weight  I-1 52 71.20% 5.13 2.02
85100098 174 2.02 Excluded: Comments	11 E	SHELBY	SURRY (MOUNT AIRY) US 52BUS (MP 2.21) AT SR 2111 (MP 0.00)	59 5.42	WARRANT INFORMATION Warrant Crashes Percent Severity Weight  I-1 43 72.90% 6.2 2.02
25100585 175 2.01 Excluded: Comments	6 B	SANDHILLS	CUMBERLAND (RURAL) US 401BUS (MP 7.23) AT SR 2311 (MP 1.39)	104 4.36	WARRANT INFORMATION Warrant Crashes Percent Severity Weight  I-1 41 39.40% 6.46 2.01
<b>48100105</b> 176 2 Excluded: ☐ Comments	12 F :	SHELBY	IREDELL (STATESVILLE) US 70 (MP 13.78) AT SR 2735 (MP 0.33)	27 9.63	WARRANT INFORMATION Warrant Crashes Percent Severity Weight    I-1
50100133 177 2 Excluded: Comments	4 C	EASTERN	JOHNSTON (RURAL) NC 39 (MP 11.86) AT NC 42 (MP 21.99)	25 7.29	WARRANT INFORMATION           Warrant         Crashes         Percent         Severity         Weight           I-1         22         88.00%         8.15         1.36           I-3         11         44.00%         7.29         0.64
<b>50100099</b> 178 2 Excluded: ☐ Comments	4 C	EASTERN	JOHNSTON (RURAL) US 70 AT US 301 * POSSIBLE LOOP *	87 5.29	WARRANT INFORMATION Warrant Crashes Percent Severity Weight  I-1 31 35.60% 8.52 2.00

PH Numb State To Rank We	tal [	Divison P Troop	Region	Location	Overall Crashes Severity Index	
<b>64I00510</b> 179	2	3 B	CAPE FEAR	NEW HANOVER (WILMINGTON) US 76 WB COUPLET (MP 10.97) AT SR 2817 (MP 0.09)	75 4.55	WARRANT INFORMATION Warrant Crashes Percent Severity Weight  I-1 56 74.70% 4.7 2.00
91100933 180 Excluded:	1.99  Comments:	5 C	CAPITAL	WAKE (RALEIGH) SR 2542 (MP 7.89) AT MARTIN LUTHER KING (MP 1.58)	81 5.98	WARRANT INFORMATION Warrant Crashes Percent Severity Weight  I-1 39 48.10% 6.74 1.99
<b>42100090</b> 181 <i>Excluded:</i>	1.98  Comments:	6 B	SANDHILLS	HARNETT (RURAL) NC 210 (MP 26.72) AT SR 1006 (MP 7.75)	25 5.44	WARRANT INFORMATION           Warrant         Crashes         Percent         Severity         Weight           I-1         23         92.00%         5.83         1.02           I-2         9         36.00%         5.93         0.96
<b>59I01507</b> 182 <i>Excluded:</i>	1.98  Comments:	10 H	METROLINA	MECKLENBURG (CHARLOTTE) ABBEY AT PARK (MP 7.97)	33 5.54	WARRANT INFORMATION Warrant Crashes Percent Severity Weight  I-1 12 36.40% 10.4 0.95 I-2 13 39.40% 4.42 1.03
<b>59I01679</b> 183 <i>Excluded:</i>	1.98  Comments:	10 H	METROLINA	MECKLENBURG (CHARLOTTE) NC 49 (MP 14.35) AT NC 160 (MP 14.97)	81 3.83	WARRANT INFORMATION           Warrant Crashes         Percent         Severity         Weight           I-2         29         35.80%         3.81         1.98
<b>91I01478</b> 184 <i>Excluded:</i>	1.98  Comments:	5 C	CAPITAL	WAKE (RURAL) DAVIE (MP 0.46) AT WILMINGTON (MP 0.86)	40 6.64	WARRANT INFORMATION Warrant Crashes Percent Severity Weight  I-1 15 37.50% 9.51 1.08 I-3 17 42.50% 6.64 0.90
<b>64100541</b> 185 <i>Excluded:</i>	1.97  Comments:	3 B	CAPE FEAR	NEW HANOVER (WILMINGTON) US 17BUS (MP 5.93) AT GINGER WOOD	79 4.84	WARRANT INFORMATION Warrant Crashes Percent Severity Weight  I-1 53 67.10% 4.91 1.97
91I01170 186 Excluded:	1.97 Comments:	5 C	CAPITAL	WAKE (RALEIGH) SR 2000 (MP 2.87) AT OLLIE	78 4.37	WARRANT INFORMATION Warrant Crashes Percent Severity Weight  I-1 41 52.60% 6.32 1.97
<b>69100077</b> 187 <i>Excluded:</i>	1.96  Comments:	1 A	EASTERN	PASQUOTANK (RURAL) SR 1101 (MP 3.64) AT SR 1169 (MP 2.11)	38 8.69	WARRANT INFORMATION Warrant Crashes Percent Severity Weight  I-5 38 CROSSING 9.95 1.96

PH Number State Total Rank Weight	Divison SHP Troop	Region	Location	Overall Crashes Severity Index	
17100483 188 1.95 Excluded: Comment	12 F s:	SHELBY	CATAWBA (RURAL) SR 1358 AT SR 2231 * POSSIBLE LOOP *	173 2.63	WARRANT INFORMATION Warrant Crashes Percent Severity Weight  I-1 95 54.90% 2.71 1.95
29100015 189 1.95 Excluded: Comment	9 E s:	TRIAD	DAVIE (RURAL) NC 801 (MP 25.56) AT SR 1410 (MP 2.16)	26 12.6	WARRANT INFORMATION Warrant Crashes Percent Severity Weight  I-5 26 CROSSING 14.65 1.95
<b>59I01625</b> 190 1.94 Excluded: ☐ Comment	10 H s:	METROLINA	MECKLENBURG (CHARLOTTE) IDAHO AT ROZZELLS FERRY (MP 1.31)	29 7.7	WARRANT INFORMATION           Warrant         Crashes         Percent         Severity         Weight           I-1         15         51.70%         10         1.14           I-3         13         44.80%         7.7         0.80
87100006 191 1.94 Excluded: Comment	14 G s:	BLUE RIDGE	TRANSYLVANIA (RURAL) US 64 (MP 25.29) AT SR 1518 (MP 1.32)	23 13.5	WARRANT INFORMATION Warrant Crashes Percent Severity Weight  I-5 23 CROSSING 16.08 1.94
25100513 192 1.93 Excluded: Comment	6 B	SANDHILLS	CUMBERLAND (HOPE MILLS) NC 59 (MP 3.65) AT DOVE	81 4.95	WARRANT INFORMATION Warrant Crashes Percent Severity Weight  I-1 54 66.70% 4.7 1.93
33I00634 193 1.93 Excluded: Comment	9 E s:	TRIAD	FORSYTH (WINSTON-SALEM) FIFTH (MP 0.92) AT MAIN (MP 10.31)	51 6.26	WARRANT INFORMATION Warrant Crashes Percent Severity Weight  I-5 51 CROSSING 6.67 1.93
<b>40101098</b> 194 1.93 Excluded: Comment	7 D	TRIAD	GUILFORD (GREENSBORO) US 220 (MP 18.38) AT MARKLAND	39 4.23	WARRANT INFORMATION Warrant Crashes Percent Severity Weight  I-1 20 51.30% 3.96 0.60 I-2 15 38.50% 4.95 1.33
<b>46100021</b> 195 1.93 Excluded: Comment	8 H s:	CAPITAL	HOKE (RURAL) US 15 (MP 1.87) AT SR 1225 (MP 1.37)	27 7.64	WARRANT INFORMATION           Warrant         Crashes         Percent         Severity         Weight           I-1         16         59.30%         10.36         1.26           I-3         11         40.70%         7.64         0.67
53l00001 196 1.93 Excluded: ☐ Comment	2 A	EASTERN	LENOIR (KINSTON) US 70 (MP 15.23) AT US 258 (MP 14.56) * POSSIBLE LOOP *	102 5.15	WARRANT INFORMATION Warrant Crashes Percent Severity Weight  I-1 39 38.20% 6.55 1.93

PH Number State Total Rank Weight S	Divison HP Troop	Region	Location	Overall Crashes Severity Index	
<b>59I01927</b> 197 1.92 Excluded: ☐ Comments	10 H	METROLINA	MECKLENBURG (CHARLOTTE) STONEWALL AT CHARLOTTETOWNE	31 5.06	WARRANT INFORMATION           Warrant         Crashes         Percent         Severity         Weight           I-1         18         58.10%         4.7         0.64           I-2         12         38.70%         5.93         1.28
80100041 198 1.91 Excluded: Comments	13 G	BLUE RIDGE	RUTHERFORD (RURAL) SR 1510 (MP 8.90) AT SR 1538 (MP 3.34)	38 8.88	WARRANT INFORMATION Warrant Crashes Percent Severity Weight  I-5 38 CROSSING 8.94 1.91
91I01438 199 1.91 Excluded: Comments	5 C	CAPITAL	WAKE (RALEIGH) SR 2298 (MP 1.08) AT WILMINGTON (MP 0.48)	53 5.08	WARRANT INFORMATION Warrant Crashes Percent Severity Weight  I-1 43 81.10% 5.86 1.91
91I01425 200 1.91 Excluded: ☐ Comments	5 C	CAPITAL	WAKE (RURAL) SR 1624 (MP 0.00) AT SR 3014 (MP 2.80)	37 6.5	WARRANT INFORMATION           Warrant         Crashes         Percent         Severity         Weight           I-1         23         62.20%         5.9         1.03           I-3         17         45.90%         6.5         0.88
50100073  201 1.9  Excluded: Comments	4 C	EASTERN	JOHNSTON (RURAL) NC 96 (MP 25.79) AT SR 1934 (MP 12.81)	47 6.71	WARRANT INFORMATION Warrant Crashes Percent Severity Weight  I-5 47 CROSSING 7.21 1.90
59I01253 202 1.9 Excluded: ☐ Comments	10 H	METROLINA	MECKLENBURG (CHARLOTTE) BEATTIES FORD (MP 1.46) AT CUMMING (MP 0.00)	42 6.86	WARRANT INFORMATION Warrant Crashes Percent Severity Weight  I-1 24 57.10% 5.32 0.97 I-3 17 40.50% 6.86 0.93
10100240 203 1.89 Excluded: Comments	13 G	BLUE RIDGE	BUNCOMBE (RURAL) I 240 (MP 8.53) AT US 74ALT (MP 10.54)	98 4.94	WARRANT INFORMATION Warrant Crashes Percent Severity Weight I-1 41 41.80% 6.1 1.89
63I00159 204 1.89 Excluded: Comments	4 C	EASTERN	NASH (RURAL) NC 48 (MP 0.19) AT NC 43BUS (MP 0.25)	59 6.71	WARRANT INFORMATION Warrant Crashes Percent Severity Weight  I-1 33 55.90% 7.56 1.89
25100484  205 1.88  Excluded: Comments	6 B	SANDHILLS	CUMBERLAND (FAYETTEVILLE) US 401BUS (MP 1.10) AT BRIGHTEN (MP 0.00)	84 5.36	WARRANT INFORMATION Warrant Crashes Percent Severity Weight I-1 39 46.40% 6.36 1.88

PH Number State Total Rank Weight	Divison SHP Troop	Region	Location	Overall Crashes Severity Index	
<b>40100933</b> 206 1.88  Excluded: ☐ Comment	7 D	TRIAD	GUILFORD (GREENSBORO) SR 1008 (MP 1.74) AT GREEN * POSSIBLE LOOP *	65 5.21	WARRANT INFORMATION Warrant Crashes Percent Severity Weight  I-1 41 63.10% 6.05 1.88
73100288 207 1.88 Excluded: Commen	2 A hts:	EASTERN	PITT (RURAL) US 264ALT AT RED BANKS * POSSIBLE LOOP *	44 3.52	WARRANT INFORMATION           Warrant         Crashes         Percent         Severity         Weight           I-1         28         63.60%         4.17         0.89           I-2         18         40.90%         3.06         0.99
59I01814 208 1.87 Excluded: ☐ Commen	10 H ats:	METROLINA	MECKLENBURG (CHARLOTTE) I 77 (MP 10.35) AT TRADE (MP 1.83)	91 4.76	WARRANT INFORMATION Warrant Crashes Percent Severity Weight I-1 37 40.70% 6.65 1.87
59101980 209 1.87 Excluded: ☐ Commen	10 H ots:	METROLINA	MECKLENBURG (CHARLOTTE) MILTON (MP 1.35) AT SHARON AMITY (MP 0.09)	82 5.35	WARRANT INFORMATION Warrant Crashes Percent Severity Weight  I-1 38 46.30% 6.5 1.87
59I01775 210 1.85 Excluded: ☐ Commen	10 H ots:	METROLINA	MECKLENBURG (CHARLOTTE) SR 1142 (MP 0.19) AT SR 1143 (MP 0.97)	38 8.06	WARRANT INFORMATION Warrant Crashes Percent Severity Weight  I-1 28 73.70% 8.73 1.85
64100506 211 1.85 Excluded: ☐ Commen	3 B	CAPE FEAR	NEW HANOVER (WILMINGTON) US 17BUS (MP 2.69) AT SR 1301 (MP 0.00) * POSSIBLE LOOP *	82 5.74	WARRANT INFORMATION Warrant Crashes Percent Severity Weight  I-1 42 51.20% 5.8 1.85
73100239  212  1.84  Excluded: Comment	2 A	EASTERN	PITT (RURAL) US 13 (MP 10.49) AT ARLINGTON (MP 3.67)	88 3.86	WARRANT INFORMATION Warrant Crashes Percent Severity Weight  I-1 50 56.80% 4.85 1.84
<b>40I01120</b> 213 1.83 Excluded: ☐ Commen	7 D	TRIAD	GUILFORD (RURAL) SR 2526 (MP 9.92) AT TEXTILE (MP 0.44)	37 6.45	WARRANT INFORMATION           Warrant         Crashes         Percent         Severity         Weight           I-1         22         59.50%         5.71         0.95           I-3         17         45.90%         6.45         0.88
73I00211 214 1.83 Excluded: Commen	2 A hts:	EASTERN	PITT (RURAL) US 264ALT (MP 14.58) AT SR 1135 (MP 0.47)	30 4.95	WARRANT INFORMATION           Warrant         Crashes         Percent         Severity         Weight           I-1         24         80.00%         5.32         0.97           I-2         11         36.70%         4.36         0.86

PH Number State Total Rank Weight S	Divison HP Troop	Region	Location	Overall Crashes Severity Index	
64I00527  215	3 B	CAPE FEAR	NEW HANOVER (WILMINGTON) MEDICAL CENTER (MP 0.26) AT SILVER STREAM	36 8.24	WARRANT INFORMATION Warrant Crashes Percent Severity Weight  I-5 36 CROSSING 8.24 1.82
17I00482 216 1.81 Excluded: Comments	12 F	SHELBY	CATAWBA (HICKORY) SR 1314 (MP 0.90) AT CLEMENT	85 4.61	WARRANT INFORMATION Warrant Crashes Percent Severity Weight  I-1 45 52.90% 5.32 1.81
17I00260 217 1.81 Excluded: Comments	12 F	SHELBY	CATAWBA (RURAL) NC 127 AT FIRST * POSSIBLE LOOP *	102 4.57	WARRANT INFORMATION Warrant Crashes Percent Severity Weight  I-1 54 52.90% 4.43 1.81
<b>40I01236</b> 218 1.81 Excluded: ☐ Comments	7 D	TRIAD	GUILFORD (RURAL) NC 68 (MP 5.82) AT SR 1278 (MP 3.30)	52 7.05	WARRANT INFORMATION Warrant Crashes Percent Severity Weight  I-1 20 38.50% 11.91 1.81
59I01954 219 1.81 Excluded: ☐ Comments	10 H	METROLINA	MECKLENBURG (HUNTERSVILLE) NC 73 (MP 4.32) AT GLENFURNESS	30 6.73	WARRANT INFORMATION           Warrant         Crashes         Percent         Severity         Weight           I-1         12         40.00%         11.02         1.00           I-3         15         50.00%         6.73         0.81
10100276 220 1.8 Excluded: Comments	13 G	BLUE RIDGE	BUNCOMBE (ASHEVILLE) US 25 (MP 11.03) AT HILLARD	25 6.4	WARRANT INFORMATION           Warrant         Crashes         Percent         Severity         Weight           I-1         17         68.00%         7.64         0.98           I-3         16         64.00%         6.4         0.82
<b>40100731</b> 221 1.8 Excluded: ☐ Comments	7 D	TRIAD	GUILFORD (RURAL) CORNWALLIS (MP 1.53) AT LAWNDALE (MP 0.22)	72 4.29	WARRANT INFORMATION Warrant Crashes Percent Severity Weight  I-1 53 73.60% 4.49 1.80
10100316  222 1.79  Excluded: Comments	13 G	BLUE RIDGE	BUNCOMBE (RURAL) NC 146 (MP 1.82) AT SCHENCK	65 5.01	WARRANT INFORMATION Warrant Crashes Percent Severity Weight  I-1 34 52.30% 6.93 1.79
25100398  223 1.79  Excluded: Comments	6 B	SANDHILLS	CUMBERLAND (FAYETTEVILLE) SR 1007 (MP 2.71) AT SR 1132 (MP 0.35)	70 4.83	WARRANT INFORMATION Warrant Crashes Percent Severity Weight I-1 35 50.00% 6.76 1.79

PH Number State Total Rank Weight	Divison SHP Troop	Region	Location	Overall Crashes Severity Index	
<b>40101050</b> 224 1.79 Excluded: ☐ Commen	7 D ts:	TRIAD	GUILFORD (GREENSBORO) SR 1007 (MP 8.48) AT CREEK RIDGE (MP 2.39)	84 5.23	WARRANT INFORMATION Warrant Crashes Percent Severity Weight  I-1 43 51.20% 5.47 1.79
52100111 225 1.79 Excluded: Commen	8 D ts:	CAPITAL	LEE (RURAL) US 421 (MP 0.81) AT SR 1531 (MP 1.10)	27 6.76	WARRANT INFORMATION           Warrant         Crashes         Percent         Severity         Weight           I-1         18         66.70%         7.17         0.98           I-3         15         55.60%         6.76         0.81
59I01573 226 1.79  Excluded: Commen	10 H <i>ts:</i>	METROLINA	MECKLENBURG (CHARLOTTE) DURANT AT BALLANTINE COMMONS (MP 0.89) * POSSIBLE LOOP *	63 5.37	WARRANT INFORMATION Warrant Crashes Percent Severity Weight  I-1 34 54.00% 6.93 1.79
08l00037  227 1.78  Excluded: Commen	6 B	SANDHILLS	BLADEN (RURAL) NC 41 AT NC 41 SB COUPLET * POSSIBLE LOOP *	29 9.8	WARRANT INFORMATION Warrant Crashes Percent Severity Weight I-1 17 58.60% 13.84 1.78
24100096  228 1.78  Excluded: Commen	2 A	EASTERN	CRAVEN (NEW BERN) SR 1309 (MP 2.18) AT BRUNS	36 7.01	WARRANT INFORMATION Warrant Crashes Percent Severity Weight  I-1 20 55.60% 5.81 0.88 I-3 16 44.40% 7.01 0.90
64I00559  229 1.78  Excluded: Commen	3 B	CAPE FEAR	NEW HANOVER (RURAL) US 76 (MP 1.89) AT SR 2817 (MP 0.00)	52 6.16	WARRANT INFORMATION Warrant Crashes Percent Severity Weight  I-1 26 50.00% 3.28 0.65 I-3 23 44.20% 6.16 1.13
91I01507 230 1.78 Excluded: ☐ Commen	5 C ts:	CAPITAL	WAKE (RALEIGH) SR 5809 (MP 0.50) AT WILMINGTON (MP 0.59)	65 4.33	WARRANT INFORMATION Warrant Crashes Percent Severity Weight I-1 41 63.10% 5.74 1.78
64I00433  231 1.77  Excluded: Commen	3 B ts:	CAPE FEAR	NEW HANOVER (RURAL) US 117 (MP 5.10) AT HOGGARD	95 5.3	WARRANT INFORMATION Warrant Crashes Percent Severity Weight I-1 48 50.50% 4.85 1.77
64I00396  232 1.77  Excluded: Commen	3 B ts:	CAPE FEAR	NEW HANOVER (RURAL) US 421 (MP 15.49) AT SAINT ANDREW	43 6.2	WARRANT INFORMATION Warrant Crashes Percent Severity Weight I-1 32 74.40% 7.3 1.77

PH Number				<u>Overall</u>	
State Total Rank Weight	Divison SHP Troop	Region	Location	Crashes Severity Index	
40100917 233 1.76 Excluded: Commen	7 D ts:	TRIAD	GUILFORD (GREENSBORO) US 220 (MP 17.46) AT GREENVALLEY (MP 1.77)	84 4.35	WARRANT INFORMATION Warrant Crashes Percent Severity Weight I-1 47 56.00% 4.94 1.76
50l00131 234 1.76 Excluded: ☐ Commen	4 C	EASTERN	JOHNSTON (RURAL) SR 1525 AT SR 1526 * POSSIBLE LOOP *	26 10.8	WARRANT INFORMATION Warrant Crashes Percent Severity Weight  I-5 26 CROSSING 12.6 1.76
59I01962 235 1.76 Excluded: ☐ Commen	10 H ts:	METROLINA	MECKLENBURG (CHARLOTTE) SR 1656 (MP 0.32) AT SR 5901 (MP 4.42)	71 4.88	WARRANT INFORMATION Warrant Crashes Percent Severity Weight  I-4 27 38.00% 5.45 1.76
<b>59I01932</b> 236 1.76 Excluded: ☐ Commen	10 H ts:	METROLINA	MECKLENBURG (CHARLOTTE) US 29 (MP 9.38) AT NC 27 (MP 10.63)	64 3.66	WARRANT INFORMATION Warrant Crashes Percent Severity Weight  I-2 24 37.50% 4.08 1.76
<b>09100039</b> 237 1.75 Excluded: ☐ Commen	3 B	CAPE FEAR	BRUNSWICK (RURAL) SR 1163 (MP 0.00) AT SR 1184 (MP 1.81)	33 5.76	WARRANT INFORMATION Warrant Crashes Percent Severity Weight  I-4 19 57.60% 7.72 1.75
22l00139  238 1.75  Excluded: Commen	12 H ts:	SHELBY	CLEVELAND (RURAL) SR 2263 (MP 1.68) AT SR 2487 (MP 1.87)	30 7.72	WARRANT INFORMATION Warrant Crashes Percent Severity Weight I-1 29 96.70% 7.95 1.75
<b>40I01249</b> 239 1.75 Excluded: ☐ Commen	7 D ts:	TRIAD	GUILFORD (HIGH POINT) SR 1009 (MP 4.23) AT PARKWAY	31 6.55	WARRANT INFORMATION           Warrant         Crashes         Percent         Severity         Weight           I-1         14         45.20%         9.06         0.96           I-3         15         48.40%         6.55         0.79
73I00166 240 1.75 Excluded: ☐ Commen	2 A ts:	EASTERN	PITT (GREENVILLE) BANCROFT (MP 0.34) AT FARMVILLE (MP 0.20)	55 4.9	WARRANT INFORMATION Warrant Crashes Percent Severity Weight I-1 46 83.60% 5.02 1.75
00100169 241 1.74 Excluded: Commen	7 D	TRIAD	ALAMANCE (MEBANE) US 70 (MP 15.93) AT NC 119 (MP 7.16) * POSSIBLE LOOP *	48 3.47	WARRANT INFORMATION Warrant Crashes Percent Severity Weight  I-2 23 47.90% 4.22 1.74

State Potal	Divison HP Troop	Region	Location	Overall Crashes Severity Index	
17I00227  242 1.74  Excluded: Comments.	12 F	SHELBY	CATAWBA (RURAL) SECOND AT THIRD * POSSIBLE LOOP *	114 3.09	WARRANT INFORMATION Warrant Crashes Percent Severity Weight  I-1 58 50.90% 3.97 1.74
17I00479  243 1.74  Excluded: Comments.	12 F	SHELBY	CATAWBA (RURAL) SR 1004 AT SR 1827 * POSSIBLE LOOP *	114 3.09	WARRANT INFORMATION Warrant Crashes Percent Severity Weight  I-1 58 50.90% 3.97 1.74
17100438  244 1.74  Excluded: Comments.	12 F	SHELBY	CATAWBA (RURAL) SR 1306 AT SR 1354 * POSSIBLE LOOP *	114 3.09	WARRANT INFORMATION Warrant Crashes Percent Severity Weight  I-1 58 50.90% 3.97 1.74
17100309  245 1.74  Excluded: Comments.	12 F	SHELBY	CATAWBA (RURAL) SR 1306 AT THIRD * POSSIBLE LOOP *	114 3.09	WARRANT INFORMATION Warrant Crashes Percent Severity Weight  I-1 58 50.90% 3.97 1.74
17100310 246 1.74 Excluded: Comments.	12 F	SHELBY	CATAWBA (RURAL) SR 1314 AT SECOND * POSSIBLE LOOP *	114 3.09	WARRANT INFORMATION Warrant Crashes Percent Severity Weight  I-1 58 50.90% 3.97 1.74
17100308  247 1.74  Excluded: Comments.	12 F	SHELBY	CATAWBA (RURAL) SR 2231 AT THIRD * POSSIBLE LOOP *	114 3.09	WARRANT INFORMATION Warrant Crashes Percent Severity Weight  I-1 58 50.90% 3.97 1.74
59I01234  248 1.74  Excluded: ☐ Comments.	10 H	METROLINA	MECKLENBURG (CHARLOTTE) SR 2074 (MP 1.24) AT SR 2108 (MP 2.83)	81 5.96	WARRANT INFORMATION Warrant Crashes Percent Severity Weight  I-1 44 54.30% 5.2 1.74
91101422 249 1.74 Excluded: Comments.	5 C	CAPITAL	WAKE (WAKE FOREST) US 1ALT (MP 0.21) AT FOREST	63 4.08	WARRANT INFORMATION Warrant Crashes Percent Severity Weight I-1 50 79.40% 4.59 1.74
97100108  250 1.74  Excluded: Comments.	4 C	EASTERN	WILSON (RURAL) US 301 (MP 1.64) AT NC 581 (MP 2.30)	23 12.1	WARRANT INFORMATION Warrant Crashes Percent Severity Weight  I-5 23 CROSSING 13.15 1.74

PH Number State Total Rank Weight	Divison SHP Troop	Region	Location	Overall Crashes Severity Index	
40100914 251 1.73 Excluded: ☐ Comment	7 D	TRIAD	GUILFORD (GREENSBORO) SR 1007 (MP 7.44) AT VANDALIA (MP 1.61)	77 5.61	WARRANT INFORMATION Warrant Crashes Percent Severity Weight I-1 44 57.10% 5.2 1.73
48I00134  252 1.73  Excluded: ☐ Comment	12 F ts:	SHELBY	IREDELL (RURAL) SR 1302 (MP 3.85) AT SR 1303 (MP 5.47)	32 8.74	WARRANT INFORMATION Warrant Crashes Percent Severity Weight  I-5 32 CROSSING 10.18 1.73
73I00194 253 1.73 Excluded: Comment	2 A	EASTERN	PITT (GREENVILLE) SR 1708 (MP 3.17) AT SR 1725 (MP 0.00)	129 2.84	WARRANT INFORMATION Warrant Crashes Percent Severity Weight I-1 65 50.40% 3.5 1.73
00100237 254 1.72 Excluded: Comment	7 D	TRIAD	ALAMANCE (MEBANE) US 70 (MP 16.20) AT NC 119 (MP 6.89) * POSSIBLE LOOP *	50 3.52	WARRANT INFORMATION Warrant Crashes Percent Severity Weight I-2 22 44.00% 4.36 1.72
Comment  03100023  255 1.72  Excluded: Comment	10 H	METROLINA	ANSON (RURAL) US 52 AT US 52 SB COUPLET * POSSIBLE LOOP *	66 4.5	WARRANT INFORMATION Warrant Crashes Percent Severity Weight I-1 32 48.50% 7.07 1.72
91I01208 256 1.72 Excluded: ☐ Comment	5 C ts:	CAPITAL	WAKE (RALEIGH) SR 3007 (MP 1.97) AT PULLEN (MP 0.54)	167 2.25	WARRANT INFORMATION Warrant Crashes Percent Severity Weight I-1 99 59.30% 2.29 1.72
00100225 257 1.71 Excluded: Comment	7 D 's:	TRIAD	ALAMANCE (BURLINGTON) US 70 (MP 6.81) AT FULTON	30 9.51	WARRANT INFORMATION           Warrant         Crashes         Percent         Severity         Weight           I-1         18         60.00%         4.7         0.64           I-3         14         46.70%         9.51         1.07
40I01038  258 1.71  Excluded: ☐ Comment	7 D	TRIAD	GUILFORD (GREENSBORO) SR 2254 (MP 3.74) AT WESTOVER (MP 1.02)	98 3.64	WARRANT INFORMATION Warrant Crashes Percent Severity Weight I-1 56 57.10% 4.04 1.71
<b>59I01832</b> 259 1.71 Excluded: ☐ Comment	10 H 's:	METROLINA	MECKLENBURG (CHARLOTTE) I 485 CLOCKWISE (MP 39.83) AT SR 1143 (MP 1.33)	55 7.39	WARRANT INFORMATION Warrant Crashes Percent Severity Weight I-3 29 52.70% 7.39 1.71

PH Number				<u>Overall</u>	
State Total	Divison			Crashes	
Rank Weight	SHP Troop	Region	Location	Severity Index	
59101574	10	METROLINIA	MECKLENBURG (RURAL)	57	WARRANT INFORMATION
260 1.71	Н	METROLINA	JOHN DELANEY AT BALLANTINE COMMONS * POSSIBLE LOOP *	5.45	Warrant Crashes Percent Severity Weight I-1 31 54.40% 7.26 1.71
Excluded: Com	nments:				
59100707	10	METROLINA	MECKLENBURG (CHARLOTTE)	27	WARRANT INFORMATION
261 1.7	Н	WETROLINA	MORRISON (MP 0.61) AT ROXBORO	7.64	Warrant Crashes Percent Severity Weight
Excluded: Com	nments:				I-1 16 59.30% 8.51 1.03 I-3 11 40.70% 7.64 0.67
72100037	5	CAPITAL	PERSON (ROXBORO)	71	WARRANT INFORMATION
262 1.7	D	OALITAL	US 501 (MP 13.02) AT NC 49 (MP 15.06) * POSSIBLE LOOP *	2.67	Warrant Crashes Percent Severity Weight  I-2 28 39.40% 3.38 1.70
Excluded: Com	nments:		1 000,022 200,		
40101152	7	TOUAD	GUILFORD (RURAL)	36	WARRANT INFORMATION
263 1.69	, D	TRIAD	SIXTEENTH (MP 0.33) AT YANCEYVILLE (MP 2.47)	7.42	Warrant Crashes Percent Severity Weight
	nments:		, , ,		I-1 28 77.80% 7.94 1.69
59101513	10	METROLINA	MECKLENBURG (CHARLOTTE)	86	WARRANT INFORMATION
264 1.69	Н	WETROLINA	SR 3300 (MP 0.30) AT HAWTHORN (MP 0.35)	4.01	Warrant Crashes Percent Severity Weight
Excluded: Com	nments:				I-1 53 61.60% 4.21 1.69
66100220	3	CAPE FEAR	ONSLOW (RURAL)	96	WARRANT INFORMATION
265 1.69	В	OALLILAN	NC 53 (MP 5.84) AT CENTER	2.93	Warrant Crashes Percent Severity Weight
Excluded: Com	nments:				I-1 60 62.50% 3.71 1.69
73100264	2	EASTERN	PITT (GREENVILLE)	96	WARRANT INFORMATION
266 1.69	A	EASTERN	NC 43 (MP 16.05) AT RED BANKS (MP 1.18) * POSSIBLE LOOP *	3.31	Warrant Crashes Percent Severity Weight  I-1 52 54.20% 4.27 1.69
Excluded: Com	nments:				
12100248	10	METROLINA	CABARRUS (RURAL)	26	WARRANT INFORMATION
267 1.68	E	WIL I NOLINA	US 29 (MP 3.18) AT SR 1432 (MP 0.00)	6.48	Warrant Crashes Percent Severity Weight
Excluded: Com	nments:				I-1 12 46.20% 10.4 0.95 I-3 14 53.80% 6.48 0.73
22100149	12	CHELDY	CLEVELAND (RURAL)	25	WARRANT INFORMATION
268 1.68	H	SHELBY	US 74 (MP 17.34) AT SR 2245 (MP 0.01)	7.29	Warrant Crashes Percent Severity Weight
	nments:		,,,,,	-	I-1 9 36.00% 13.53 0.92
					I-3 13 52.00% 7.29 0.76

PH Number State Total Rank Weight S	Divison HP Troop	Region	Location	Overall Crashes Severity Index	
31I00742 269 1.68 Excluded: Comments	5 C	CAPITAL	DURHAM (DURHAM) NC 55 (MP 8.86) AT LIBERTY (MP 0.93)	52 4.45	WARRANT INFORMATION Warrant Crashes Percent Severity Weight I-4 20 38.50% 7.01 1.68
<b>44I00106</b> 270 1.68 Excluded: ☐ Comments	14 G :	BLUE RIDGE	HENDERSON (RURAL) US 64 (MP 10.61) AT US 25BUS (MP 5.55)	48 3.62	WARRANT INFORMATION           Warrant         Crashes         Percent         Severity         Weight           I-1         31         64.60%         4.1         0.96           I-2         18         37.50%         2.23         0.72
53l00110 271 1.68 Excluded: Comments	2 A :	EASTERN	LENOIR (RURAL) US 258 (MP 20.36) AT SR 2029 (MP 0.31)	40 6.97	WARRANT INFORMATION Warrant Crashes Percent Severity Weight  I-5 40 CROSSING 8.01 1.68
64I00437  272 1.68  Excluded: Comments	3 B	CAPE FEAR	NEW HANOVER (RURAL) US 117 (MP 14.55) AT NC 133 (MP 9.90)	34 6.71	WARRANT INFORMATION           Warrant         Crashes         Percent         Severity         Weight           I-1         26         76.50%         4.42         0.87           I-3         15         44.10%         6.71         0.81
73100212 273 1.68 Excluded: Comments	2 A :	EASTERN	PITT (GREENVILLE) SR 1703 (MP 0.00) AT SR 1707 (MP 0.35)	77 3.69	WARRANT INFORMATION Warrant Crashes Percent Severity Weight  I-1 52 67.50% 4.27 1.68
91101283  274	5 C	CAPITAL	WAKE (RALEIGH) SR 1645 (MP 0.00) AT SR 3109 (MP 0.90)	105 3.11	WARRANT INFORMATION Warrant Crashes Percent Severity Weight  I-1 59 56.20% 3.76 1.68
91I01410 275 1.68 Excluded: Comments	5 C	CAPITAL	WAKE (WAKE FOREST) US 1ALT (MP 1.97) AT NC 98 (MP 11.30)	53 5.5	WARRANT INFORMATION Warrant Crashes Percent Severity Weight I-1 28 52.80% 7.94 1.68
25100465  276 1.67  Excluded: Comments	6 B	SANDHILLS	CUMBERLAND (RURAL) US 401 (MP 17.60) AT SR 1611 (MP 2.90)	48 5.35	WARRANT INFORMATION Warrant Crashes Percent Severity Weight I-1 33 68.80% 6.66 1.67
<b>59I01580</b> 277 1.67  Excluded: ☐ Comments	10 H :	METROLINA	MECKLENBURG (CHARLOTTE) SR 1124 (MP 0.00) AT SR 1441 (MP 1.36)	57 4.93	WARRANT INFORMATION Warrant Crashes Percent Severity Weight I-1 33 57.90% 6.66 1.67

PH Number				Overall	
State Total Rank Weight S	Divison SHP Troop	Region	Location	Crashes Severity Index	
64I00528  278 1.67  Excluded: ☐ Comments	3 B	CAPE FEAR	NEW HANOVER (WILMINGTON) US 76 (MP 0.83) AT US 421 (MP 20.58)	86 3.84	WARRANT INFORMATION Warrant Crashes Percent Severity Weight  I-1 50 58.10% 4.4 1.67
<b>66I00217</b> 279 1.67 Excluded: ☐ Comments	3 B s:	CAPE FEAR	ONSLOW (RURAL) NC 53 (MP 1.69) AT SR 1336 (MP 0.01)	85 3.98	WARRANT INFORMATION Warrant Crashes Percent Severity Weight  I-1 34 40.00% 6.49 1.67
73100245 280 1.67 Excluded: Comments	2 A S:	EASTERN	PITT (RURAL) SR 1125 (MP 4.60) AT SR 1127 (MP 5.58)	42 8.66	WARRANT INFORMATION Warrant Crashes Percent Severity Weight  I-5 42 CROSSING 7.8 1.67
25100464  281 1.66  Excluded: Comments	6 B	SANDHILLS	CUMBERLAND (FAYETTEVILLE) US 401BUS (MP 0.69) AT SR 1187 (MP 1.02)	58 5.37	WARRANT INFORMATION Warrant Crashes Percent Severity Weight I-1 32 55.20% 6.84 1.66
25100436 282 1.66 Excluded: Comments	6 B s:	SANDHILLS	CUMBERLAND (RURAL) NC 59 (MP 4.29) AT SR 1003 (MP 4.23)	91 3.6	WARRANT INFORMATION Warrant Crashes Percent Severity Weight I-1 49 53.80% 4.47 1.66
89100082 283 1.66 Excluded: Comments	10 H s:	METROLINA	UNION (RURAL) SR 1007 (MP 7.27) AT SR 1149 (MP 2.24)	24 11.0	WARRANT INFORMATION Warrant Crashes Percent Severity Weight  I-5 24 CROSSING 12.45 1.66
17I00267  284 1.65  Excluded: Comments	12 F s:	SHELBY	CATAWBA (RURAL) NC 127 AT SECOND * POSSIBLE LOOP *	69 4.57	WARRANT INFORMATION Warrant Crashes Percent Severity Weight I-1 31 44.90% 7.03 1.65
17I00465  285 1.65  Excluded: Comments	12 F s:	SHELBY	CATAWBA (RURAL) NC 127 AT SR 1182 * POSSIBLE LOOP *	69 4.57	WARRANT INFORMATION Warrant Crashes Percent Severity Weight I-1 31 44.90% 7.03 1.65
17I00329 286 1.65 Excluded: Comments	12 F s:	SHELBY	CATAWBA (RURAL) NC 127 AT SR 1306 * POSSIBLE LOOP *	69 4.57	WARRANT INFORMATION Warrant Crashes Percent Severity Weight I-1 31 44.90% 7.03 1.65

PH Number State Total Rank Weight	Divison SHP Troop	Region	Location	<u>Overall</u> Crashes Severity Index	
25100407 287 1.65 Excluded: Commen	6 B ts:	SANDHILLS	CUMBERLAND (RURAL) SR 1242 (MP 2.44) AT ANGEL	30 4.7	WARRANT INFORMATION           Warrant         Crashes         Percent         Severity         Weight           I-1         23         76.70%         4.54         0.79           I-2         11         36.70%         4.36         0.86
50100149 288 1.65 Excluded: Commen	4 C ts:	EASTERN	JOHNSTON (BENSON) US 301 (MP 1.45) AT NC 27 (MP 1.61)	30 5.01	WARRANT INFORMATION           Warrant         Crashes         Percent         Severity         Weight           I-1         16         53.30%         7.59         0.92           I-2         11         36.70%         3.69         0.73
<b>09100076</b> 289 1.64 Excluded: ☐ Commen	3 B ts:	CAPE FEAR	BRUNSWICK (RURAL) US 17 (MP 14.41) AT SR 1357 (MP 0.96)	27 7.92	WARRANT INFORMATION           Warrant         Crashes         Percent         Severity         Weight           I-1         18         66.70%         5.52         0.75           I-3         14         51.90%         7.92         0.89
30100056 290 1.64 Excluded: Commen	3 B ts:	CAPE FEAR	DUPLIN (RURAL) US 117 (MP 32.57) AT US 117SPC (MP 4.00)	25 13.7	WARRANT INFORMATION Warrant Crashes Percent Severity Weight  I-5 25 CROSSING 13.02 1.64
59I01346  291 1.64  Excluded: ☐ Commen	10 H ts:	METROLINA	MECKLENBURG (CHARLOTTE) BREVARD (MP 0.20) AT THIRD (MP 0.57)	25 6.7	WARRANT INFORMATION Warrant Crashes Percent Severity Weight  I-1 17 68.00% 8.51 1.10 I-3 10 40.00% 6.7 0.54
<b>64I00574</b> 292 1.64 <i>Excluded:</i> Commen	3 B	CAPE FEAR	NEW HANOVER (WILMINGTON) US 17BUS (MP 4.79) AT SR 1301 (MP 2.40) * POSSIBLE LOOP *	64 4.96	WARRANT INFORMATION Warrant Crashes Percent Severity Weight  I-1 37 57.80% 5.85 1.64
64I00567  293 1.64  Excluded: Commen	3 B	CAPE FEAR	NEW HANOVER (WILMINGTON) US 74 (MP 1.74) AT SR 1627 (MP 0.16)	25 7.29	WARRANT INFORMATION Warrant Crashes Percent Severity Weight  I-1 12 48.00% 11.02 1.00 I-3 11 44.00% 7.29 0.64
67I00114  294 1.64  Excluded: Commen	7 D ts:	TRIAD	ORANGE (RURAL) US 15 (MP 6.43) AT WILLOW (MP 0.42)	67 4.89	WARRANT INFORMATION Warrant Crashes Percent Severity Weight  I-1 29 43.30% 7.44 1.64
91I01614 295 1.64 Excluded: Commen	5 C ts:	CAPITAL	WAKE (RURAL) SR 1009 (MP 3.32) AT SR 1427 (MP 0.17)	28 3.38	WARRANT INFORMATION           Warrant         Crashes         Percent         Severity         Weight           I-1         17         60.70%         4.92         0.63           I-2         12         42.90%         4.7         1.01

PH Numbe	er				<u>Overall</u>	
State Tot	lai -	Divison			Crashes	
Rank Wei	ight SH	IP Troop	Region	Location	Severity Index	
40101053		7	TRIAD	GUILFORD (RURAL)	47	WARRANT INFORMATION
296 1	1.63	D	INAD	ELM EUGENE (MP 4.76) AT FLORIDA (MP 2.87)	6.39	Warrant Crashes Percent Severity Weight
Excluded:	Comments:					I-1 28 59.60% 7.67 1.63
59101399		10	METROLINA	MECKLENBURG (CHARLOTTE)	84	WARRANT INFORMATION
297 1	1.63	Н	WEIROLINA	NC 16 (MP 11.64) AT CHEROKEE	5.54	Warrant Crashes Percent Severity Weight
Excluded:	Comments:					I-1 43 51.20% 5 1.63
81100039		3	0.155.55.15	SAMPSON (CLINTON)	65	WARRANT INFORMATION
298 1	1.63	В	CAPE FEAR	US 701BUS (MP 3.03) AT NC 403 (MP 0.00)	3.99	Warrant Crashes Percent Severity Weight
Excluded:	Comments:	_				I-1 36 55.40% 5.98 1.63
91101568		5	0.4.5.17.4.1	WAKE (RURAL)	25	WARRANT INFORMATION
299 1	1.63	C	CAPITAL	US 401 (MP 8.94) AT SR 2724 (MP 2.48)	7.29	Warrant Crashes Percent Severity Weight
Excluded:	Comments:	Ü		33 13 1 ( 313 1) 11 31 21 21 ( 21 13)	0	I-1 10 40.00% 13.02 0.99
						I-3 11 44.00% 7.29 0.64 WARRANT INFORMATION
31100759		5	CAPITAL	DURHAM (DURHAM)	26	Warrant Crashes Percent Severity Weight
300 1	1.62	С		US 15BUS SB COUPLET (MP 3.95) AT SR 1364 (MP 0.38)	4.13	I-1 15 57.70% 4.45 0.51
Excluded:	Comments:			0.007		I-2 10 38.50% 6.18 1.11
48100118		12		IREDELL (MOORESVILLE)	73	WARRANT INFORMATION
301 1	1.62	F	SHELBY	US 21 (MP 4.97) AT SR 1100 (MP 10.13)	3.86	Warrant Crashes Percent Severity Weight
Excluded:	_	•		30 2 · ( 167, 7.1 6.1 · 1.30 ( 16.16)	0.00	I-1 34 46.60% 6.28 1.62
59101414		10		MECKLENBURG (CHARLOTTE)	101	WARRANT INFORMATION
302 1	1.62	Н	METROLINA	ARROW WOOD (MP 5.05) AT NATIONS FORD (MP	4.66	Warrant Crashes Percent Severity Weight
		••		3.72)		I-1 51 50.50% 4.19 1.62
Excluded:	Comments:					
28100151		9	TRIAD	DAVIDSON (LEXINGTON)	30	WARRANT INFORMATION
303 1	1.61	E		NC 8 (MP 26.63) AT SR 1254 (MP 0.00)	8.03	Warrant Crashes Percent Severity Weight
Excluded:	Comments:					I-1 16 53.30% 13.25 1.61
50100134		4	EASTERN	JOHNSTON (SMITHFIELD)	31	WARRANT INFORMATION
304 1	1.61	C	EASTERN	US 70BUS (MP 14.17) AT SR 1913 (MP 9.01)	6.07	Warrant Crashes Percent Severity Weight
Excluded:	Comments:					I-4 14 45.20% 9.59 1.61

PH Number State Total Rank Weight S	Divison HP Troop	Region	Location	Overall Crashes Severity Index	
62100007 305 1.61 Excluded: Comments	8 H :	CAPITAL	MOORE (RURAL) NC 24 (MP 25.33) AT SR 1809 (MP 1.45)	26 10.3	WARRANT INFORMATION Warrant Crashes Percent Severity Weight  I-5 26 CROSSING 12.1 1.61
66100234 306 1.61 Excluded: ☐ Comments	3 B	CAPE FEAR	ONSLOW (RURAL) US 258 (MP 1.50) AT SR 1135 (MP 0.18)	26 9.96	WARRANT INFORMATION Warrant Crashes Percent Severity Weight  I-1 16 61.50% 13.25 1.61
307 1.6  Excluded: Comments	1 A :	EASTERN	HERTFORD (RURAL) NC 11 (MP 7.61) AT SR 1130 (MP 1.33)	23 11.1	WARRANT INFORMATION Warrant Crashes Percent Severity Weight  I-5 23 CROSSING 13.26 1.60
<b>01100015</b> 308 1.59 Excluded: ☐ Comments	12 F	SHELBY	ALEXANDER (RURAL) US 64 (MP 15.77) AT SR 1632 (MP 0.38)	21 12.5	WARRANT INFORMATION Warrant Crashes Percent Severity Weight  I-5 21 CROSSING 13.94 1.59
<b>40I01239</b> 309 1.59 Excluded: ☐ Comments	7 D	TRIAD	GUILFORD (GREENSBORO) SR 1008 (MP 1.12) AT HOLDEN (MP 6.02)	29 4.83	WARRANT INFORMATION           Warrant         Crashes         Percent         Severity         Weight           I-1         15         51.70%         4.95         0.56           I-2         13         44.80%         4.42         1.03
<b>40I01040</b> 310 1.59 Excluded: ☐ Comments	7 D	TRIAD	GUILFORD (RURAL) SR 3841 (MP 0.00) AT EDGEWORTH (MP 0.49)	54 5.97	WARRANT INFORMATION Warrant Crashes Percent Severity Weight  I-1 40 74.10% 5.26 1.59
59I01413 311 1.59 Excluded: Comments	10 H :	METROLINA	MECKLENBURG (CHARLOTTE) NC 16 SB COUPLET (MP 13.48) AT KING (MP 1.46)	61 5.37	WARRANT INFORMATION Warrant Crashes Percent Severity Weight  I-1 40 65.60% 5.26 1.59
59I01756 312 1.59 Excluded: ☐ Comments	10 H :	METROLINA	MECKLENBURG (CHARLOTTE) US 74 (MP 16.98) AT SR 3207	34 4.92	WARRANT INFORMATION           Warrant         Crashes         Percent         Severity         Weight           I-1         20         58.80%         4.7         0.71           I-2         12         35.30%         4.08         0.88
64I00435 313 1.59 Excluded: ☐ Comments	3 B :	CAPE FEAR	NEW HANOVER (WILMINGTON) US 117 (MP 2.31) AT SR 1209 (MP 0.00)	56 7.54	WARRANT INFORMATION Warrant Crashes Percent Severity Weight I-1 23 41.10% 9.12 1.59

PH Number State Total Rank Weight	Divison SHP Troop	Region	Location	Overall Crashes Severity Index	
66100233 314 1.59 Excluded: Commen	3 B	CAPE FEAR	ONSLOW (RURAL) US 17 AT NC 53 * POSSIBLE LOOP *	107 2.04	WARRANT INFORMATION Warrant Crashes Percent Severity Weight  I-2 44 41.10% 2.01 1.59
73I00159 315 1.59 Excluded: Commercia	2 A ots:	EASTERN	PITT (RURAL) NC 903 (MP 1.70) AT SR 1114 (MP 0.60)	34 8.02	WARRANT INFORMATION Warrant Crashes Percent Severity Weight  I-5 34 CROSSING 8.72 1.59
79I00143  316	9 E nts:	TRIAD	ROWAN (RURAL) US 601 (MP 17.78) AT SR 2200 (MP 4.34)	28 9.06	WARRANT INFORMATION Warrant Crashes Percent Severity Weight  I-1 14 50.00% 15 1.59
91I01179 317 1.59  Excluded: Comment	5 C	CAPITAL	WAKE (RALEIGH) SR 3009 (MP 0.20) AT CRABTREE VALLEY (MP 0.30)	78 3.28	WARRANT INFORMATION Warrant Crashes Percent Severity Weight  I-1 55 70.50% 3.83 1.59
91101606  318 1.59  Excluded: ☐ Comment	5 C	CAPITAL	WAKE (RURAL) NC 50 (MP 28.32) AT SR 1844 (MP 0.97)	28 6.35	WARRANT INFORMATION Warrant Crashes Percent Severity Weight  I-1 10 35.70% 12.28 0.93 I-3 13 46.40% 6.35 0.66
91I01505 319 1.59 Excluded: Commen	5 C	CAPITAL	WAKE (RURAL) NC 54 AT SR 1415 * POSSIBLE LOOP *	105 2.97	WARRANT INFORMATION Warrant Crashes Percent Severity Weight I-2 37 35.20% 2.4 1.59
91I01288 320 1.59 Excluded: ☐ Commercia	5 C	CAPITAL	WAKE (RURAL) NC 54 AT SR 3073 * POSSIBLE LOOP *	105 2.97	WARRANT INFORMATION Warrant Crashes Percent Severity Weight  I-2 37 35.20% 2.4 1.59
<b>40100724</b> 321 1.58 Excluded: ☐ Commercian	7 D	TRIAD	GUILFORD (GREENSBORO) EUGENE (MP 1.49) AT FRIENDLY (MP 8.30)	53 5.33	WARRANT INFORMATION Warrant Crashes Percent Severity Weight  I-1 38 71.70% 5.48 1.58
53100069 322 1.58 Excluded: Commen	2 A nts:	EASTERN	LENOIR (RURAL) US 70 (MP 0.43) AT SR 1323 (MP 0.65)	27 9.36	WARRANT INFORMATION Warrant Crashes Percent Severity Weight  I-5 27 CROSSING 10.4 1.58

State Total	Divison HP Troop	Region	Location	Overall Crashes Severity Index	
75100073  323 1.58  Excluded: Comments:	8 D	CAPITAL	RANDOLPH (RURAL) NC 62 (MP 0.74) AT SR 1547 (MP 10.42)	41 5.92	WARRANT INFORMATION Warrant Crashes Percent Severity Weight  I-1 29 70.70% 7.19 1.58
77100077 324 1.58 Excluded: Comments:	6 B	SANDHILLS	ROBESON (RURAL) SR 2204 (MP 2.77) AT SR 2207 (MP 3.12)	30 8.71	WARRANT INFORMATION Warrant Crashes Percent Severity Weight  I-5 30 CROSSING 8.99 1.58
12I00262 325 1.57 Excluded: Comments:	10 E	METROLINA	CABARRUS (RURAL) US 29 (MP 4.16) AT CONCORD COMMONS	57 5.06	WARRANT INFORMATION Warrant Crashes Percent Severity Weight  I-1 28 49.10% 7.41 1.57
17100456  326 1.57  Excluded: Comments:	12 F	SHELBY	CATAWBA (RURAL) NC 127 AT SR 1184 * POSSIBLE LOOP *	53 7.63	WARRANT INFORMATION Warrant Crashes Percent Severity Weight  I-1 28 52.80% 7.41 1.57
59I01895  327 1.57  Excluded: Comments:	10 H	METROLINA	MECKLENBURG (CHARLOTTE) NC 16 (MP 12.60) AT CIRCLE	27 6.27	WARRANT INFORMATION Warrant Crashes Percent Severity Weight    1-1
25l00510  328 1.56  Excluded: Comments:	6 B	SANDHILLS	CUMBERLAND (FAYETTEVILLE) SR 1103 (MP 0.47) AT SR 1112 (MP 7.35)	29 7.44	WARRANT INFORMATION Warrant Crashes Percent Severity Weight  I-1 26 89.70% 7.9 1.56
25100589  329 1.56  Excluded: Comments:	6 B	SANDHILLS	CUMBERLAND (RURAL) COOL SPRING AT PERSON (MP 0.21)	33 5.09	WARRANT INFORMATION Warrant Crashes Percent Severity Weight  I-4 18 54.50% 7.27 1.56
66l00142 330 1.56 Excluded: Comments:	3 B	CAPE FEAR	ONSLOW (JACKSONVILLE) LIBERTY AT PINEVALLEY (MP 0.09)	46 4.9	WARRANT INFORMATION Warrant Crashes Percent Severity Weight  I-1 41 89.10% 5.01 1.56
<b>12I00217</b> 331 1.55 Excluded: ☐ Comments:	10 E	METROLINA	CABARRUS (KANNAPOLIS) US 29 (MP 10.65) AT SR 2080	56 5.13	WARRANT INFORMATION Warrant Crashes Percent Severity Weight I-1 32 57.10% 6.38 1.55

PH Number				<u>Overall</u>	
State Total Rank Weight S	Divison SHP Troop	Region	Location	Crashes Severity Index	
25I00413  332	6 B ::	SANDHILLS	CUMBERLAND (FAYETTEVILLE) SR 1400 (MP 8.45) AT MCPHERSON CH (MP 1.35)	66 3.69	WARRANT INFORMATION Warrant Crashes Percent Severity Weight  I-4 26 39.40% 4.98 1.55
30100044 333 1.54 Excluded: ☐ Comments	3 B	CAPE FEAR	DUPLIN (RURAL) SR 1102 (MP 1.80) AT SR 1162 (MP 4.42)	21 11.7	WARRANT INFORMATION Warrant Crashes Percent Severity Weight  I-5 21 CROSSING 13.53 1.54
<b>40100949</b> 334 1.54 Excluded: ☐ Comments	7 D	TRIAD	GUILFORD (RURAL) GREEN AT MARKET * POSSIBLE LOOP *	46 5.18	WARRANT INFORMATION Warrant Crashes Percent Severity Weight I-1 33 71.70% 6.16 1.54
59I01826 335 1.54 Excluded: ☐ Comments	10 H ::	METROLINA	MECKLENBURG (CHARLOTTE) NC 49 (MP 6.04) AT GENERAL	51 5.39	WARRANT INFORMATION Warrant Crashes Percent Severity Weight I-1 24 47.10% 8.48 1.54
59I01546 336 1.54 Excluded: ☐ Comments	10 H	METROLINA	MECKLENBURG (CHARLOTTE) SR 2467 (MP 6.91) AT OLD MALLARD CREEK	46 4.22	WARRANT INFORMATION Warrant Crashes Percent Severity Weight  I-2 19 41.30% 4.51 1.54
00100164 337 1.53 Excluded: ☐ Comments	7 D	TRIAD	ALAMANCE (RURAL) NC 49 AT NC 54 * POSSIBLE LOOP *	108 3.33	WARRANT INFORMATION Warrant Crashes Percent Severity Weight  I-1 54 50.00% 3.74 1.53
31I00650 338 1.53 Excluded: Comments	5 C	CAPITAL	DURHAM (DURHAM) US 15BUS (MP 4.46) AT SR 1365 (MP 0.25)	55 3.96	WARRANT INFORMATION Warrant Crashes Percent Severity Weight I-1 46 83.60% 4.38 1.53
34I00039 339 1.53 Excluded: Comments	5 C	CAPITAL	FRANKLIN (RURAL) NC 96 (MP 9.72) AT SR 1127 (MP 4.88)	30 11.1	WARRANT INFORMATION Warrant Crashes Percent Severity Weight  I-5 30 CROSSING 10.09 1.53
75100129  340	8 D	CAPITAL	RANDOLPH (ASHEBORO) SR 1707 (MP 0.10) AT TAFT	36 7.01	WARRANT INFORMATION Warrant Crashes Percent Severity Weight  I-5 36 CROSSING 7.15 1.53

PH Number State Total Rank Weight	Divison SHP Troop	Region	Location	Overall Crashes Severity Index	
<b>79100169</b> 341 1.53  Excluded: ☐ Comment	9 E ts:	TRIAD	ROWAN (SALISBURY) US 52 (MP 13.87) AT SR 1007 (MP 1.61)	25 9.43	WARRANT INFORMATION Warrant Crashes Percent Severity Weight  I-1 13 52.00% 15.51 1.53
31100740 342 1.52 Excluded: ☐ Comment	5 C ts:	CAPITAL	DURHAM (DURHAM) US 15BUS (MP 2.13) AT SR 1308 (MP 3.94)	51 4.95	WARRANT INFORMATION Warrant Crashes Percent Severity Weight  I-1 29 56.90% 6.93 1.52
73100185 343 1.52 Excluded: ☐ Comment	2 A	EASTERN	PITT (RURAL) SR 1755 (MP 8.08) AT SR 1760 (MP 2.45)	38 6.69	WARRANT INFORMATION Warrant Crashes Percent Severity Weight  I-5 38 CROSSING 7.53 1.52
<b>31100727</b> 344 1.51	5 C	CAPITAL	DURHAM (CHAPEL HILL) MARTIN LUTHER KING (MP 3.20) AT ROXBORO (MP 32.14)	59 4.54	WARRANT INFORMATION Warrant Crashes Percent Severity Weight I-1 27 45.80% 7.37 1.51
31100696  345 1.51  Excluded: Comment	5 C	CAPITAL	DURHAM (DURHAM) NC 98 (MP 3.30) AT SR 1919 (MP 0.00)	61 5.03	WARRANT INFORMATION Warrant Crashes Percent Severity Weight I-1 27 44.30% 7.37 1.51
<b>40100744</b> 346 1.51 Excluded: ☐ Comment	7 D	TRIAD	GUILFORD (GREENSBORO) FRIENDLY (MP 6.12) AT GREENVALLEY (MP 0.63)	66 4.25	WARRANT INFORMATION Warrant Crashes Percent Severity Weight  I-1 43 65.20% 4.61 1.51
<b>59I01249</b> 347 1.51 Excluded: ☐ Comment	10 H ts:	METROLINA	MECKLENBURG (CHARLOTTE) CHURCH (MP 0.91) AT FOURTH (MP 1.16)	41 5.74	WARRANT INFORMATION Warrant Crashes Percent Severity Weight I-1 27 65.90% 7.37 1.51
<b>10I00251</b> 348 1.5 Excluded: ☐ Comment	13 G ts:	BLUE RIDGE	BUNCOMBE (RURAL) SR 1224 (MP 2.71) AT SR 1238 (MP 0.21)	26 4.42	WARRANT INFORMATION           Warrant         Crashes         Percent         Severity         Weight           I-1         21         80.80%         4.17         0.66           I-2         10         38.50%         4.7         0.84
24I00102 349 1.5 Excluded: Comment	2 A 's:	EASTERN	CRAVEN (RURAL) US 17 AT SR 1433 * POSSIBLE LOOP *	26 6.48	WARRANT INFORMATION           Warrant         Crashes         Percent         Severity         Weight           I-1         11         42.30%         10.58         0.88           I-3         12         46.20%         6.48         0.62

Potentially Hazardous Intersection Locations in North Carolina - Statewide Rank of 400 or Higher 2014 Cycle

PH Number State Total Rank Weight	Divison SHP Troop	Region	Location	Overall Crashes Severity Index	
25100426 350 1.5 Excluded: Comm	6 B ents:	SANDHILLS	CUMBERLAND (RURAL) SR 1003 (MP 2.37) AT SR 1137 (MP 0.00)	34 4.92	WARRANT INFORMATION           Warrant         Crashes         Percent         Severity         Weight           I-1         22         64.70%         5.37         0.90           I-4         13         38.20%         3.85         0.60
28I00221  351 1.5  Excluded: Comm	9 E ents:	TRIAD	DAVIDSON (RURAL) I 85BUS (MP 12.97) AT SR 1873 (MP 0.00)	23 10.8	WARRANT INFORMATION Warrant Crashes Percent Severity Weight  I-5 23 CROSSING 12.48 1.50
<b>35100326</b> 352 1.5 Excluded: ☐ Comm	12 H ents:	SHELBY	GASTON (HIGH SHOALS) US 321BUS (MP 6.15) AT SR 1607 * POSSIBLE LOOP *	35 7.61	WARRANT INFORMATION Warrant Crashes Percent Severity Weight I-5 35 CROSSING 8.46 1.50
52100084 353 1.5 Excluded: ☐ Comm	8 D	CAPITAL	LEE (SANFORD) US 1 (MP 13.66) AT US 15 (MP 12.06) * POSSIBLE LOOP *	55 4.93	WARRANT INFORMATION Warrant Crashes Percent Severity Weight I-1 25 45.50% 7.88 1.50
59101953 354 1.5 Excluded: ☐ Comm	10 H	METROLINA	MECKLENBURG (CHARLOTTE) NC 49 (MP 26.22) AT SR 2827 (MP 2.70)	107 3.21	WARRANT INFORMATION Warrant Crashes Percent Severity Weight I-4 44 41.10% 2.85 1.50
<b>59I01772</b> 355 1.5 Excluded: ☐ Comm	10 H ents:	METROLINA	MECKLENBURG (RURAL) SR 3143 (MP 0.00) AT SR 3156 (MP 1.02)	55 4.8	WARRANT INFORMATION Warrant Crashes Percent Severity Weight I-1 33 60.00% 5.99 1.50
69100079 356 1.5 Excluded: Comm	1 A	EASTERN	PASQUOTANK (RURAL) SR 1309 (MP 1.61) AT SR 1333 (MP 5.40) * POSSIBLE LOOP *	58 4.73	WARRANT INFORMATION Warrant Crashes Percent Severity Weight  I-1 33 56.90% 5.99 1.50
91101477 357 1.5  Excluded: Comm	5 C	CAPITAL	WAKE (RALEIGH) SPRUCETREE AT NEW FALLS OF THE NEUSE (MP 0.39)	27 6.82	WARRANT INFORMATION           Warrant         Crashes         Percent         Severity         Weight           I-1         23         85.20%         4.54         0.79           I-3         13         48.10%         6.82         0.71
<b>95100159</b> 358 1.5 Excluded: ☐ Comm	4 C ents:	EASTERN	WAYNE (GOLDSBORO) SR 1556 (MP 10.64) AT SR 1560 (MP 2.66)	31 6.31	WARRANT INFORMATION           Warrant         Crashes         Percent         Severity         Weight           I-1         23         74.20%         4.54         0.79           I-3         14         45.20%         6.31         0.71

Traffic Safety Unit
Transportation Mobility and Safety Division
North Carolina Department of Transportation

State Potal	Divison HP Troop	Region	Location	Overall Crashes Severity Index	
17I00493 359 1.49 Excluded: Comments.	12 F	SHELBY	CATAWBA (HICKORY) EIGHTH AT ELEVENTH	85 4.87	WARRANT INFORMATION Warrant Crashes Percent Severity Weight  I-1 32 37.60% 6.14 1.49
25100438  360 1.49  Excluded: Comments.	6 B	SANDHILLS	CUMBERLAND (RURAL) US 401 AT SR 3569 * POSSIBLE LOOP *	50 6.84	WARRANT INFORMATION Warrant Crashes Percent Severity Weight I-1 24 48.00% 8.17 1.49
<b>40I01160</b> 361 1.49 <i>Excluded:</i> Comments.	7 D	TRIAD	GUILFORD (GREENSBORO) ORCHARD AT RANDLEMAN (MP 10.19)	37 5.6	WARRANT INFORMATION Warrant Crashes Percent Severity Weight I-1 34 91.90% 5.79 1.49
72100038 362 1.49 Excluded: Comments.	5 D	CAPITAL	PERSON (RURAL) NC 157 AT MAIN * POSSIBLE LOOP *	61 2.82	WARRANT INFORMATION Warrant Crashes Percent Severity Weight  I-2 24 39.30% 3.47 1.49
91I01603 363 1.49 Excluded: Comments.	5 C	CAPITAL	WAKE (RALEIGH) US 70 (MP 15.93) AT MAYWOOD (MP 0.61)	30 5.25	WARRANT INFORMATION Warrant Crashes Percent Severity Weight  I-4 12 40.00% 10.4 1.49
10100195 364 1.48 Excluded: Comments.	13 G	BLUE RIDGE	BUNCOMBE (RURAL) US 19 (MP 4.68) AT NC 151 (MP 11.92)	69 4.67	WARRANT INFORMATION Warrant Crashes Percent Severity Weight  I-1 30 43.50% 6.49 1.48
24I00104  365 1.48  Excluded: Comments.	2 A	EASTERN	CRAVEN (HAVELOCK) US 70 (MP 31.49) AT SLOCUMB (MP 0.00)	59 4.67	WARRANT INFORMATION Warrant Crashes Percent Severity Weight  I-1 23 39.00% 8.48 1.48
25100460 366 1.48 Excluded: Comments.	6 B	SANDHILLS	CUMBERLAND (FAYETTEVILLE) US 401 (MP 3.97) AT SR 3138 (MP 0.00)	29 6.68	WARRANT INFORMATION Warrant Crashes Percent Severity Weight    1-2
<b>59I01941</b> 367 1.48 Excluded: ☐ Comments.	10 H	METROLINA	MECKLENBURG (CHARLOTTE) US 521 (MP 1.49) AT SR 3635 (MP 2.06)	44 3.86	WARRANT INFORMATION Warrant Crashes Percent Severity Weight  I-2 16 36.40% 5.16 1.48


PH Numb State To Rank We	otal	Divison HP Troop	Region	Location	Overall Crashes Severity Index	
<b>73100237</b> 368 <i>Excluded:</i>	1.48  Comments:	2 A	EASTERN	PITT (RURAL) SR 1725 (MP 11.43) AT SR 1753 (MP 6.99)	20 15.7	WARRANT INFORMATION Warrant Crashes Percent Severity Weight  I-5 20 CROSSING 14.64 1.48
<b>76100040</b> 369 <i>Excluded:</i>	1.48 Comments:	8 H	CAPITAL	RICHMOND (ROCKINGHAM) US 220 (MP 1.31) AT SR 1405 (MP 1.05)	28 9.26	WARRANT INFORMATION Warrant Crashes Percent Severity Weight  I-5 28 CROSSING 9.71 1.48
<b>40101076</b> 370 <i>Excluded:</i>	1.47 Comments:	7 D	TRIAD	GUILFORD (GREENSBORO) SR 4121 (MP 8.09) AT PATTERSON (MP 2.57)	73 4.55	WARRANT INFORMATION Warrant Crashes Percent Severity Weight  I-1 38 52.10% 5.09 1.47
<b>91I01291</b> 371  Excluded:	1.47 Comments:	5 C	CAPITAL	WAKE (RALEIGH) FOREST PINE AT NEW FALLS OF THE NEUSE (MP 1.53)	52 4.73	WARRANT INFORMATION Warrant Crashes Percent Severity Weight  I-1 29 55.80% 6.68 1.47
91101307	1.47 Comments:	5 C	CAPITAL	WAKE (RALEIGH) SR 3670 (MP 1.52) AT MARTIN LUTHER KING (MP 0.43)	60 4.21	WARRANT INFORMATION Warrant Crashes Percent Severity Weight  I-1 38 63.30% 5.09 1.47
<b>09100038</b> 373 <i>Excluded:</i>	1.46 Comments:	3 B	CAPE FEAR	BRUNSWICK (RURAL) US 17 (MP 6.98) AT NC 904 (MP 10.91)	44 5.58	WARRANT INFORMATION Warrant Crashes Percent Severity Weight  I-1 28 63.60% 6.88 1.46
10100299 374 Excluded:	1.46  Comments:	13 G	BLUE RIDGE	BUNCOMBE (ASHEVILLE) US 70 (MP 17.40) AT SR 2032 (MP 0.00)	84 4.99	WARRANT INFORMATION Warrant Crashes Percent Severity Weight  I-1 44 52.40% 4.36 1.46
<b>40100834</b> 375 <i>Excluded:</i>	1.46  Comments:	7 D	TRIAD	GUILFORD (GREENSBORO) US 29 (MP 21.58) AT CONE (MP 0.00)	64 4.47	WARRANT INFORMATION Warrant Crashes Percent Severity Weight  I-4 26 40.60% 4.7 1.46
<b>54100069</b> 376 <i>Excluded:</i>	1.46 Comments:	12 F	SHELBY	LINCOLN (RURAL) NC 18 (MP 0.93) AT NC 27 (MP 0.05)	25 10.0	WARRANT INFORMATION Warrant Crashes Percent Severity Weight  I-5 25 CROSSING 11.04 1.46

PH Number				<u>Overall</u>	
State Total Rank Weight S	Divison HP Troop	Region	Location	Crashes Severity Index	
59I01835 377 1.46 Excluded: ☐ Comments	10 H ::	METROLINA	MECKLENBURG (RURAL) I 77 AT FIFTH * POSSIBLE LOOP *	56 5.66	WARRANT INFORMATION Warrant Crashes Percent Severity Weight I-1 21 37.50% 9.19 1.46
<b>59I01490</b> 378 1.46 Excluded: ☐ Comments	10 H ::	METROLINA	MECKLENBURG (RURAL) NC 16 (MP 18.12) AT NELSON	51 7.02	WARRANT INFORMATION Warrant Crashes Percent Severity Weight I-1 28 54.90% 6.88 1.46
<b>70100012</b> 379 1.46 Excluded: Comments	3 B	CAPE FEAR	PENDER (RURAL) US 117 (MP 1.78) AT NC 133 (MP 1.78)	36 5.98	WARRANT INFORMATION Warrant Crashes Percent Severity Weight I-1 21 58.30% 9.19 1.46
73I00218  380 1.46  Excluded: Comments	2 A ::	EASTERN	PITT (RURAL) SR 1755 (MP 4.96) AT SR 1774 (MP 0.15)	34 7.15	WARRANT INFORMATION Warrant Crashes Percent Severity Weight  I-5 34 CROSSING 7.5 1.46
<b>06100060</b> 381 1.45 <i>Excluded:</i> ☐ <i>Comments</i>	2 A	EASTERN	BEAUFORT (RURAL) US 264 (MP 11.85) AT SR 1327 (MP 1.10)	22 10.6	WARRANT INFORMATION Warrant Crashes Percent Severity Weight  I-5 22 CROSSING 12.71 1.45
12I00186 382 1.45 Excluded: Comments	10 E ::	METROLINA	CABARRUS (KANNAPOLIS) US 29 (MP 13.88) AT SR 2000 (MP 0.67)	56 5.26	WARRANT INFORMATION Warrant Crashes Percent Severity Weight  I-1 27 48.20% 7.1 1.45
59I01443 383 1.45 Excluded: ☐ Comments	10 H ::	METROLINA	MECKLENBURG (CHARLOTTE) FOURTH (MP 2.68) AT HAWTHORN (MP 0.00)	53 5.08	WARRANT INFORMATION Warrant Crashes Percent Severity Weight I-1 26 49.10% 7.33 1.45
<b>59I01922</b> 384 1.45 Excluded: ☐ Comments	10 H ::	METROLINA	MECKLENBURG (CHARLOTTE) GRAHAM AT TWELFTH	39 4.42	WARRANT INFORMATION           Warrant         Crashes         Percent         Severity         Weight           I-1         22         56.40%         3.69         0.62           I-4         18         46.20%         3.88         0.83
<b>59I01511</b> 385 1.45 Excluded: ☐ Comments	10 H ::	METROLINA	MECKLENBURG (RURAL) I 85 AT I 485 * POSSIBLE LOOP *	78 2.8	WARRANT INFORMATION Warrant Crashes Percent Severity Weight I-2 29 37.20% 2.79 1.45

State Total	Divison HP Troop	Region	Location	Overall Crashes Severity Index	
<b>59I01511</b> 386 1.45 Excluded: ☐ Comments.	10 H	METROLINA	MECKLENBURG (RURAL) I 85 AT I 485 CLOCKWISE * POSSIBLE LOOP *	78 2.8	WARRANT INFORMATION Warrant Crashes Percent Severity Weight  I-2 29 37.20% 2.79 1.45
75I00100 387 1.45 Excluded: Comments.	8 D	CAPITAL	RANDOLPH (RURAL) US 421 AT SR 2407 * POSSIBLE LOOP *	33 7.11	WARRANT INFORMATION Warrant Crashes Percent Severity Weight  I-5 33 CROSSING 8.47 1.45
12l00276  388 1.44  Excluded: Comments.	10 E	METROLINA	CABARRUS (RURAL) I 85 (MP 13.76) AT SR 2180 (MP 2.57)	67 5.69	WARRANT INFORMATION Warrant Crashes Percent Severity Weight I-1 26 38.80% 7.33 1.44
17100429 389 1.44 Excluded: Comments.	12 F	SHELBY	CATAWBA (RURAL) SR 1005 (MP 12.47) AT SR 1468 (MP 2.05)	65 4.9	WARRANT INFORMATION Warrant Crashes Percent Severity Weight  I-1 25 38.50% 7.58 1.44
35100256 390 1.44 Excluded: Comments.	12 H	SHELBY	GASTON (RURAL) US 29 AT CHURCH * POSSIBLE LOOP *	51 5.64	WARRANT INFORMATION Warrant Crashes Percent Severity Weight  I-1 34 66.70% 5.57 1.44
35100203 391 1.44 Excluded: Comments.	12 H	SHELBY	GASTON (RURAL) US 29 AT SR 2339 * POSSIBLE LOOP *	51 5.64	WARRANT INFORMATION Warrant Crashes Percent Severity Weight I-1 34 66.70% 5.57 1.44
<b>40I01155</b> 392 1.44 Excluded: ☐ Comments.	7 D	TRIAD	GUILFORD (GREENSBORO) FRIENDLY (MP 5.20) AT HOLDEN (MP 7.00)	52 5.55	WARRANT INFORMATION Warrant Crashes Percent Severity Weight I-1 35 67.30% 5.44 1.44
<b>40I01117</b> 393 1.44  Excluded: ☐ Comments.	7 D	TRIAD	GUILFORD (HIGH POINT) SR 1896 (MP 0.55) AT JOHNSON (MP 1.79)	44 6.25	WARRANT INFORMATION Warrant Crashes Percent Severity Weight I-1 25 56.80% 7.58 1.44
<b>40I01151</b> 394 1.44 Excluded: ☐ Comments.	7 D	TRIAD	GUILFORD (HIGH POINT) SR 1896 (MP 1.28) AT OLD WINSTON	33 7.11	WARRANT INFORMATION Warrant Crashes Percent Severity Weight I-1 18 54.50% 10.56 1.44

PH Number State Total Rank Weight	Divison SHP Troop	Region	Location	<u>Overall</u> Crashes Severity Index					
	311F 1100p	Region	Location	Seventy maex					
40101261	7	TRIAD	GUILFORD (RURAL)	25		INFORMATION Percent Severity	Weight		
395 1.44	D		SR 4240 (MP 3.95) AT WILLOW (MP 1.67)	5.44					
Excluded: Comr	ments:					68.00% 5.79 36.00% 4.29	0.75 0.69		
44100103	14		HENDERSON (HENDERSONVILLE)	78		INFORMATION	0.00		
396 1.44	G	BLUE RIDGE	US 64 WB COUPLET (MP 10.65) AT US 25BUS (MP	3.18	Warrant Crashes F	Percent Severity	Weight		
390 1.44	G		5.62)	5.10	I-1 64 8	82.10% 2.97	1.44		
Excluded: Comr	ments:		•						
79100205	9	TOLAD	ROWAN (SALISBURY)	54		INFORMATION			
397 1.44	F	TRIAD	SR 1703 (MP 0.53) AT FULTON (MP 1.04)	4.29	Warrant Crashes F	Percent Severity	Weight		
	ments:				I-1 34 6	63.00% 5.57	1.44		
09100043	3		CARE EEAR BRUNSWICK (RURAL)	47	WARRANT INFORMATION				
398 1.43	В	CAPE FEAR	NC 179 (MP 5.92) AT SR 1163 (MP 2.74)	4.66	Warrant Crashes P	Percent Severity	Weight		
	ments:		140 173 (Wil 3.32) AT SIX 1103 (Wil 2.74)	4.00	I-1 31 6	66.00% 6.07	1.43		
45100023	4		HERTFORD (AHOSKIE)	29	WARRANT	INFORMATION			
	1	EASTERN	US 13 (MP 4.75) AT NC 561 (MP 12.11)	11.1		Percent Severity	Weight		
399 1.43 Excluded: Comr	A ments:		03 13 (IVIF 4.73) AT INC 301 (IVIF 12.11)	11.1	I-3 16 5	55.20% 11.14	1.43		
50100115			IOUNOTON (DUDAL)	00	WAPPANIT	INFORMATION			
	4	EASTERN	JOHNSTON (RURAL)	29		Percent Severity	Weight		
400 1.43	С		NC 42 (MP 2.80) AT SR 1800 (MP 0.62)	4.06		55.20% 4.7	0.57		
Excluded: Comr	ments:					37.90% 4.36	0.86		

# Section Listing Top 200 Statewide Locations



PH Number State Total Rank Weight	Divison SHP Troop	Region Milepost Location	Location	<u>Overall</u> Crashes Severity Index	
91S00130 1 460.52 Excluded: Comm	5 C nents:	CAPITAL 13.6 - 14.3	WAKE (RALEIGH) US 70 IN THE VICINITY OF LANE	437 2.95 Warı N- N-	
12S00022 2 52.42 Excluded: Comm	10 E nents:	METROLINA 0 - 0.2	CABARRUS (CONCORD) SR 1305 IN THE VICINITY OF SR 1394	42 6.5 Warı N-	
66\$00075 3 46.37 Excluded: Comm	3 B nents:	CAPE FEAR 1.5 - 4	ONSLOW (RURAL) SR 1509 IN THE VICINITY OF SR 1576	129 6.52 Warı N-2	2 1.50-4.00 129 80 62.0% 8.3 20.48
91\$00077 4 27.46 Excluded: ☐ Comm	5 C	CAPITAL 1 - 1.7	WAKE (RALEIGH) SR 1370 IN THE VICINITY OF SR 1466	58 7.09 Warı N-2	
40S00044 5 26.61 Excluded: Comm	7 D nents:	TRIAD 12.1 - 13.2	GUILFORD (GREENSBORO) I 40 IN THE VICINITY OF VANSTORY	135 7.89 Warı F-:	
77\$00017 6 25.23 Excluded: Comm	6 B nents:	SANDHILLS 3.1 - 4.1	ROBESON (RURAL) SR 1004 IN THE VICINITY OF SR 1971	31 9.71 Wari N-2 N-3 N-4	2 3.10-4.10 31 30 96.8% 9.8 5.40 3 3.10-4.00 30 19 63.3% 8.1 5.98

PH Number State Total	Divison	Region		<u>Overall</u> Crashes					
Rank Weight	SHP Troop	Milepost Location	Location	Severity Index					
66S00098	3	CAPE FEAR	ONSLOW (RURAL)	55	WAR	RANT INFOR			
7 22.59	В	3.8 - 5.6	SR 1324 IN THE VICINITY OF SR 1326	10.0	arrant MP Range	All Warra		Severity	
Excluded: Comme	nto:				N-1 4.00-4.50 N-2 3.80-5.60	20 7 55 47			1.26 9.91
Excluded. — Comme	nis.				N-4 4.00-5.60	53 25		_	11.42
59S00146	10	METROLINA	MECKLENBURG (CHARLOTTE)	28		RANT INFOR			
8 22.12	Н	0 - 0.3	SR 3815 IN THE VICINITY OF GRANVILLE	7.7	arrant MP Range	All Warra		Severity	
Excluded: Comme	nto				N-1 0.10-0.30		47.4%		8.37
Excluded.   Comme	nis.				N-2 0.10-0.30 N-3 0.00-0.30		73.7% 50.0%		4.98 8.77
91S00115	5	CAPITAL	WAKE (RALEIGH)	119	WAR	RANT INFOR	MATION		
9 21.87	С	7.8 - 8.2	I 440 IN THE VICINITY OF SR 1808	3.95 Wa	arrant MP Range	All Warra	_		Weight
Excluded: Comme	nts:			F	F-4 7.80-8.20	119 55	46.2%	5.8	21.87
59S00193	10	METROLINA	MECKLENBURG (CHARLOTTE)	52		RANT INFOR	MATION		
10 21.31	Н	0.4 - 0.7	SR 2939 IN THE VICINITY OF SUTHER	0.00	arrant MP Range	All Warra		Severity	
Excluded: Comme	nts:			N	N-3 0.40-0.70	52 24	46.2%	4.4	21.31
59S00058	10	METROLINA	MECKLENBURG (CHARLOTTE)	41	WAR	RANT INFOR	MATION		
11 20.70	Н	13.5 - 13.7	US 74 IN THE VICINITY OF SR 2940	3.01	arrant MP Range	All Warra		Severity	· ·
Excluded: Comme	nts:			N	N-3 13.50-13.70	41 19	46.3%	8.1	20.70
91S00068	5	CAPITAL	WAKE (RURAL)	40	WAR	RANT INFOR	MATION		
12 20.47	С	9.6 - 10.8	SR 1006 IN THE VICINITY OF WATERVILLE	1.00	arrant MP Range	All Warra	ant %	Severity	-
5					N-1 10.00-10.30	22 14			8.55
Excluded: Comme	nts:				N-2 9.60-10.80	40 25			2.70
					N-3 10.00-10.30 N-4 10.10-10.80	22 15 26 11	68.2% 42.3%		7.61 1.61
				IN	10.10-10.00	20 11	42.370	9 4.4	1.01

PH Number				<u>Overal</u>	<u>l</u>						
State Total	Divison SHP Troop	Region Milepost Location	Logation	Crashes Severity Index							
25S00121	6	SANDHILLS	Location CUMBERLAND (RURAL)	45		WAD.	DANT	INFORM	ATION		
13 20.36	В	6.9 - 8.2	NC 53 IN THE VICINITY OF SR 2022	5.81	Warrant	MP Range		Warran		Severity	Weight
					N-1	7.10-7.80	38		47.4%	7.7	
Excluded: Com	nments:				N-2 N-3	6.90-7.50 7.10-8.20	23 44	17 20	73.9% 45.5%	7.6 7.0	2.96 6.54
						7.10 0.20			40.070	7.0	0.04
91S00152	5	CAPITAL	WAKE (GARNER)	80	) A /			INFORM		0	\A/ - ' - l- (
14 19.46	С	0 - 1.4	SR 5220 IN THE VICINITY OF DENNISON	5.76	warrant N-2	MP Range 0.00-0.70	AII 64	Warran 44	t % 68.8%	Severity 3.7	weight 8.85
Excluded: Con	nments:				N-4	0.00-0.70	80	40	50.0%	5.1	
91S00056	5	CAPITAL	WAKE (RALEIGH)	112		WAD	DANT	INFORM	ATION		
15 19.37	C	3.1 - 3.6	I 540 IN THE VICINITY OF US 70	2.78	Warrant	MP Range		Warran		Severity	Weight
	Ü	0.1 0.0	TOTO IN THE VIOLATE OF GO TO	2.70	F-1	3.10-3.60	112	58	51.8%	2.0	8.21
Excluded: Com	nments:				F-3	3.10-3.60	112	71	63.4%	2.6	11.16
33\$00093	9	TRIAD	FORSYTH (WINSTON-SALEM)	77		WAR	RANT	INFORM	ATION		
16 18.75	E	13.7 - 14.4	NC 67 IN THE VICINITY OF I 40BUS WB COUPLET	3.52		MP Range		Warran		Severity	
Excluded: Com	ments:				N-1 N-3	14.20-14.40 13.70-14.40	25 77	10 35	40.0% 45.5%	1.0 2.7	1.81 12.09
Excluded.   Con	iments.				N-4	13.80-14.10	15		60.0%	11.9	4.85
-											
25\$00053	6	SANDHILLS	CUMBERLAND (RURAL)	58	Warrant	WAR		INFORM Warran		Soverity	\/\eight
17 18.50	В	5.6 - 7	SR 1003 IN THE VICINITY OF SR 3039	6.55	N-1	5.60-6.40	27		37.0%	10.1	4.91
Excluded: Com	nments:				N-2	5.70-6.60	28	20	71.4%	11.5	4.28
					N-3	5.60-6.10	20	9	45.0%	1.8	0.76
					N-4	5.60-7.00	58	24	41.4%	9.5	8.55
95S00034	4	EASTERN	WAYNE (RURAL)	63			RANT	INFORM			
18 17.51	С	0 - 1.6	SR 1918 IN THE VICINITY OF SR 1928	5.02		MP Range		Warran		Severity	-
Excluded: Com	ments:				N-1 N-2	0.10-1.10 0.10-1.60	42 56	15 34	35.7% 60.7%	9.0 6.1	8.21 4.58
LAGIUUGU. 🗀 COII	imenio.				N-3	0.10-1.60	24	-	45.8%	5.0	2.58
					N-4	0.60-1.60	39		41.0%	3.8	2.14

PH Number State Total Rank Weight	Divison SHP Troop	Region Milepost Location	Location	<u>Overall</u> Crashes Severity Index	
95\$00042 19 17.10 Excluded: Commen	4 C	EASTERN 4.6 - 7.8	WAYNE (RURAL) SR 1556 IN THE VICINITY OF SR 1570	115 5.1 Warı N-2 N-2	3 6.90-7.50 20 9 45.0% 11.1 3.87
<b>42S00040</b> 20 16.88  Excluded: ☐ Comment	6 B	SANDHILLS 0.1 - 1.9	HARNETT (RURAL) SR 1121 IN THE VICINITY OF SR 1123	65 9.56 Warı N-2	
55\$00007 21 16.79 Excluded: Comment	14 G	BLUE RIDGE 20.8 - 21.9	MACON (RURAL) US 23 IN THE VICINITY OF SR 1332	46 7.35 Warı N- N-2	
77\$00070 22 16.28  Excluded: Commen	6 B	SANDHILLS 16.7 - 16.9	ROBESON (LUMBERTON) NC 72 IN THE VICINITY OF SR 1535	40 3.22 Warı N-3	WARRANT INFORMATION rant MP Range All Warrant % Severity Weight 3 16.70-16.90 40 18 45.0% 3.9 16.28
28S00019 23 16.12  Excluded: Comment	9 E ots:	TRIAD 12.6 - 13.7	DAVIDSON (LEXINGTON) I 85 IN THE VICINITY OF US 64	82 6.86 Warı F-1 F-2 F-2	2 12.70-13.30 53 40 75.5% 4.8 2.91 3 12.60-13.70 82 50 61.0% 4.4 4.54
10S00076 24 15.41 Excluded: Comment	13 G nts:	BLUE RIDGE 0.6 - 3.3	BUNCOMBE (RURAL) I 40 IN THE VICINITY OF SR 1141	170 3.48 Warı F-1 F-2	2 0.80-1.60 75 58 77.3% 3.7 3.46

PH Number				<u>Overall</u>	
State Total Rank Weight	Divison SHP Troop	Region Milepost Location	Location	Crashes Severity Index	
25S00160 25 14.82 Excluded: Comme	6 B ents:	SANDHILLS 9 - 9.2	CUMBERLAND (FAYETTEVILLE) NC 24 IN THE VICINITY OF ZOLLIE JONES	18 11.9 Warrant MP R N-4 9.00-	• •
66S00071 26 14.68 Excluded: Comme	3 B ents:	CAPE FEAR 9.7 - 10.1	ONSLOW (JACKSONVILLE) SR 1308 IN THE VICINITY OF MAYNARD	30 7.23 Warrant MP R N-2 9.70- N-4 9.70-	-9.90 16 10 62.5% 13.0 6.20
35S00025 27 14.44 Excluded: Comme	12 H ents:	SHELBY 9 - 9.7	GASTON (GASTONIA) I 85 IN THE VICINITY OF SR 2278	117 6.03 Warrant MP R F-3 9.00-	WARRANT INFORMATION ange All Warrant % Severity Weight 9.70 117 71 60.7% 4.4 14.44
67S00037 28 14.14 Excluded: Comme	7 D ents:	TRIAD 3 - 3.7	ORANGE (CHAPEL HILL) SR 1010 IN THE VICINITY OF CAROLINA	61 3.18 Warrant MP R N-2 3.00- N-4 3.00-	-3.70 61 37 60.7% 3.2 6.15
37S00005 29 14.09 Excluded: Comme	14 G ents:	BLUE RIDGE 0.5 - 1.4	GRAHAM (RURAL) NC 143 IN THE VICINITY OF SR 1134	28 27.2 Warrant MP R N-2 0.50-	-
33S00119 30 14.06 Excluded: Comme	9 E ents:	TRIAD 13 - 13.2	FORSYTH (WINSTON-SALEM) I 40 IN THE VICINITY OF NC 109	54 4.6 Warrant MP R F-3 13.00	
25S00119 31 13.91  Excluded: Comme	6 B	SANDHILLS 12.5 - 12.8	CUMBERLAND (FAYETTEVILLE) US 401 IN THE VICINITY OF MCCOWAN	29 9.54 Warrant MP R N-3 12.50	

PH Number State Total Rank Weight	Divison SHP Troop	Region Milepost Location	Location	<u>Overall</u> Crashes Severity Index				
33S00081 32 13.84 Excluded: Co	9 E mments:	TRIAD 0.1 - 0.8	FORSYTH (RURAL) NC 67 IN THE VICINITY OF SR 1600	7.19	WAF Varrant MP Range N-1 0.10-0.80 N-2 0.10-0.80 N-3 0.10-0.80 N-4 0.30-0.80	23 17 23 12		Weight 5.53 2.68 4.50 1.13
09800012 33 13.76 Excluded: ☐ Co	3 B mments:	CAPE FEAR 1.2 - 2.3	BRUNSWICK (RURAL) SR 1115 IN THE VICINITY OF SR 1129	0.01	WAF Varrant MP Range N-1 1.30-2.20 N-2 1.20-2.30 N-3 1.30-2.20	29 11 33 29	ATION % Severity 37.9% 9.2 87.9% 9.3 48.3% 8.0	Weight 4.73 4.82 4.21
66S00086 34 13.75 Excluded: Co	3 B mments:	CAPE FEAR 1.3 - 3.2	ONSLOW (RURAL) SR 1518 IN THE VICINITY OF NC 210	0.0	WAF Varrant MP Range N-2 1.30-2.50 N-4 1.30-1.80 N-4 2.20-3.20	50 32 21 12	ATION % Severity 64.0% 7.4 57.1% 14.3 41.9% 3.9	Weight 5.84 6.50 1.41
00\$00041 35 13.63 Excluded: ☐ Co	7 D mments:	TRIAD 8.1 - 8.8	ALAMANCE (GRAHAM) I 40 IN THE VICINITY OF SR 2100	0.10	WAF Varrant MP Range F-1 8.30-8.60 F-3 8.10-8.80	38 19	% Severity 50.0% 3.0	Weight 2.22 11.41
<b>37S00002</b> 36 13.62  Excluded: □ Co		BLUE RIDGE 4.8 - 5.5	GRAHAM (RURAL) NC 143 IN THE VICINITY OF SR 1134	00.0	WAF Varrant MP Range N-2 4.80-5.50		% Severity	Weight 13.62
75S00057 37 13.51 Excluded: Co	8 D mments:	CAPITAL 0.3 - 0.8	RANDOLPH (TRINITY) I 85 IN THE VICINITY OF SR 1547	0.02	WAF Varrant MP Range F-1 0.30-0.70 F-2 0.30-0.70 F-3 0.30-0.80	51 30 51 39	ATION % Severity 58.8% 4.5 76.5% 3.9 69.1% 4.2	Weight 5.39 3.35 4.77

PH Number State Total	Divison	Region		<u>Overall</u> Crashes	
Rank Weight	SHP Troop	Milepost Location	Location	Severity Index	
<b>11S00010</b> 38 13.27	13 F	BLUE RIDGE 25.8 - 26.7	BURKE (RURAL) I 40 IN THE VICINITY OF SR 1002	118 3.38	WARRANT INFORMATION Warrant MP Range All Warrant % Severity Weight F-1 26.00-26.60 88 44 50.0% 2.7 5.41
Excluded: Commer	nts:				F-3 25.80-26.70 118 71 60.2% 3.1 7.86
25\$00089	6	SANDHILLS	CUMBERLAND (FAYETTEVILLE)	50	WARRANT INFORMATION
39 12.95	В	16.5 - 16.9	US 401 IN THE VICINITY OF KINGS CREEK	5.03	Warrant MP Range All Warrant % Severity Weight N-3 16.50-16.90 50 23 46.0% 6.9 12.95
Excluded: Commer	nts:			L	
66S00077	3	CAPE FEAR	ONSLOW (RURAL)	47	WARRANT INFORMATION
40 12.59	В	0 - 1.2	SR 1519 IN THE VICINITY OF SR 1548	7.57	Warrant MP Range All Warrant % Severity Weight N-2 0.00-1.20 47 42 89.4% 8.0 7.84
Excluded: Commer	nts:				N-4 0.00-1.20 47 21 44.7% 6.4 4.75
12S00037	10	METROLINA	CABARRUS (CONCORD)	76	WARRANT INFORMATION
41 12.56	E	0.4 - 0.9	SR 2894 IN THE VICINITY OF SR 1448	3.04	Warrant MP Range All Warrant % Severity Weight N-4 0.40-0.90 76 32 42.1% 2.9 12.56
Excluded: Commer	nts:				
37S00007	14	BLUE RIDGE	GRAHAM (RURAL)	37	WARRANT INFORMATION
42 12.46	G	22.7 - 23.9	NC 143 IN THE VICINITY OF SR 1118	18.3	Warrant MP Range All Warrant % Severity Weight N-2 22.70-23.90 37 37 100.0% 18.3 12.46
Excluded: Commer	nts:				
84S00005	9	TRIAD	STOKES (RURAL)	27	WARRANT INFORMATION
43 11.90	Е	0.1 - 0.7	NC 8 IN THE VICINITY OF SR 1955	13.5	Warrant MP Range All Warrant % Severity Weight N-2 0.40-0.70 15 9 60.0% 22.0 5.89
Excluded: Commer	nts:				N-3 0.10-0.60 21 10 47.6% 12.3 6.01
59S00088	10	METROLINA	MECKLENBURG (RURAL)	30	WARRANT INFORMATION
44 11.46	Н	0.8 - 1.5	SR 2138 IN THE VICINITY OF MCCOY RIDGE	6.24	Warrant MP Range All Warrant % Severity Weight N-1 1.20-1.50 25 11 44.0% 3.7 4.89
Excluded: Commer	nts:				N-2 0.80-1.50 30 19 63.3% 8.1 3.93
					N-3 0.80-1.50 30 16 53.3% 3.3 2.64

PH Number State Total Rank Weight	Divison SHP Troop	Region Milepost Location	Location	<u>Overall</u> Crashes Severity Index					
15S00022 45 11.33 Excluded: Comme	2 A ents:	EASTERN 0.1 - 1	CARTERET (RURAL) SR 1125 IN THE VICINITY OF SR 1683	29 10.9 Warr N-2	rant MP Range 2 0.10-1.00	ANT INFOR All Warr 29 29 29 14	ant % 5 86.2%	Severity 12.2 13.4	Weight 5.84 5.49
08S00007 46 11.18 Excluded: Comme	6 B ents:	SANDHILLS 18.3 - 19.5	BLADEN (RURAL) NC 131 IN THE VICINITY OF SR 1354	37 3.2 Warr N-1 N-2 N-3	MP Range 1 18.30-19.50 2 18.30-19.50 3 18.30-19.50		ant % 5 70.3%	Severity 3.3 3.1 3.5 3.9	Weight 3.80 2.00 3.37 2.01
12S00029 47 11.13 Excluded: Comme	10 E ents:	METROLINA 14.5 - 15.5	CABARRUS (RURAL) NC 73 IN THE VICINITY OF SR 2522	45 8.48 Warr N-2	rant MP Range 2 14.50-15.50	ANT INFOF All Warr 45 27 19 8	ant %	Severity 8.2 15.1	Weight 5.93 5.20
09S00009 48 11.04 Excluded: Comme	3 B ents:	CAPE FEAR 14.7 - 15.3	BRUNSWICK (RURAL) NC 133 IN THE VICINITY OF SR 1529	18 16.1 Warr N-2 N-3	rant MP Range 2 14.70-15.30 3 14.70-15.20	ANT INFOR All Warr 18 13 15 7	ant % 3 72.2% 7 46.7%	Severity 20.8 4.2 19.1	Weight 4.82 1.02 5.20
66S00057 49 10.92 Excluded: Comme	3 B ents:	CAPE FEAR 4.9 - 5.6	ONSLOW (RURAL) SR 1213 IN THE VICINITY OF SR 1203	21 15 Warr N-2 N-2	rant MP Range 2 4.90-5.60	ANT INFOR All Warr 21 14 18 8	ant %	Severity 20.9 21.8	Weight 5.24 5.68
25S00162 50 10.77 Excluded: Comme	6 B ents:	SANDHILLS 2 - 2.3	CUMBERLAND (RURAL) SR 1003 IN THE VICINITY OF OAKLAND	19 6.94 Warr N-2	rant MP Range 2 2.00-2.30	ANT INFOR All Warr 19 14	ant % 1 73.7%	Severity 8.5 9.9	Weight 4.51 6.26

PH Nun	nber				<u>Overall</u>			-		
State Rank	Total Weight	Divison SHP Troop	Region Milepost Location	Location	Crashes Severity Index					
<b>64S000</b> 51 Excluded	10.51	3 B ats:	CAPE FEAR 5.5 - 6.2	NEW HANOVER (RURAL) SR 1576 IN THE VICINITY OF RIVER VISTA	25 6.99	Warrant N-1 N-2 N-3 N-4	WARF MP Range 5.50-6.20 5.50-6.20 5.50-6.20 5.90-6.20	20 12	Severity 5.3 8.5 5.3 3.5	Weight 3.30 3.61 2.66 0.94
<b>91S000</b> 52 Excluded	59 10.51 : ☐ Commen	5 C	CAPITAL 13.2 - 15.2	WAKE (RALEIGH) I 540 IN THE VICINITY OF SR 2012	157 2.74	Warrant F-1 F-2 F-3	WARF MP Range 13.30-15.20 13.30-14.70 13.20-14.90	72	Severity 2.4 2.4 2.8	Weight 3.32 2.06 5.13
<b>28S000</b> 53  Excluded	10.46 : Commen	9 E nts:	TRIAD 10.6 - 11.5	DAVIDSON (LEXINGTON) I 85 IN THE VICINITY OF SR 2205	57 5.61	Warrant F-1 F-3 F-4	WARF MP Range 10.60-11.40 10.60-11.50 10.70-11.20	35	Severity 8.8 7.2 7.5	Weight 4.57 4.39 1.50
33S001 54 Excluded	9.93	9 E	TRIAD 27.5 - 28	FORSYTH (RURAL) US 311 IN THE VICINITY OF REID FARM	20 7.38	Warrant N-1 N-2 N-3	WARF MP Range 27.50-28.00 27.50-28.00 27.50-28.00	20	Severity 9.0 7.4 9.0	Weight 4.40 1.98 3.55
77\$000 55 Excluded	9.65	6 B	SANDHILLS 5.8 - 6.9	ROBESON (RURAL) SR 1004 IN THE VICINITY OF SR 1969	27 12.4	Warrant N-1 N-2	WARF MP Range 6.10-6.90 5.80-6.50		Severity 13.5 11.2	Weight 5.28 4.37
<b>25S000</b> 56 <i>Excluded</i>	9.59	6 B	SANDHILLS 6.3 - 7.6	CUMBERLAND (RURAL) NC 87 IN THE VICINITY OF SR 2237	48 5.66	Warrant N-2 N-4	WARF MP Range 6.30-7.60 6.80-7.60	INFORM Warran 31 15	Severity 5.8 10.0	Weight 3.98 5.61

PH Nui State Rank	Total	Divison SHP Troop	Region Milepost Location	Location Ser	Overal Crashes verity Index	<del>-</del> S						
33S000 57	9.27	9 E	TRIAD 13.3 - 13.5	FORSYTH (WINSTON-SALEM) I 40 IN THE VICINITY OF SR 2700	36 4.96	Warrant F-1 F-2	MP Range 13.30-13.50	All 36	Warrar 19	52.8%	Severity 3.7	3.99
91S001 58 Excluded	9.26	5 C	CAPITAL 2.5 - 2.8	WAKE (RALEIGH) SR 1728 IN THE VICINITY OF MEREDITH COLLEGE	52 2.71		WARF MP Range 2.50-2.80		NFORN Warrar	75.0% MATION at % \$ 42.3%	6.3 Severity 2.7	5.28 Weight 9.26
77\$000 59 Excluded	9.09	6 B	SANDHILLS 20.4 - 20.9	ROBESON (RURAL) NC 72 IN THE VICINITY OF SR 1647	20 11.9	Warrant N-3 N-4	WARF MP Range 20.40-20.80 20.60-20.90		NFORN Warrar 7 6	MATION at % S 46.7% 40.0%	Severity 4.2 28.7	Weight 1.28 7.81
<b>91S00</b> 1 60 <i>Excluded</i>	8.93	5 C	CAPITAL 0.9 - 2.1	WAKE (RALEIGH) SR 1649 IN THE VICINITY OF MASOTA	36 5.16	Warrant N-1 N-2 N-3 N-4	WARF MP Range 1.10-1.80 0.90-2.10 1.10-2.00 1.10-1.50		NFORM Warrar 17 33 18 6	MATION at % \$ 60.7% 91.7% 58.1% 40.0%	Severity 3.6 3.2 3.5 4.7	Weight 3.55 1.91 2.51 0.96
<b>59S00</b> 1 61 <i>Excluded</i>	8.90	10 H	METROLINA 0.1 - 1.1	MECKLENBURG (RURAL) SR 2464 IN THE VICINITY OF SR 2467	30 6.24	Warrant N-1 N-2 N-3 N-4	WARF MP Range 0.50-1.10 0.10-1.10 0.50-1.10 0.30-1.10		Warrar 7 19 10		Severity 4.2 8.1 3.2 9.1	Weight 1.41 2.75 1.25 3.49
64S000 62 Excluded	8.90	3 B	CAPE FEAR 0 - 0.3	NEW HANOVER (RURAL) SR 1318 IN THE VICINITY OF SR 1302	20 3.96	Warrant N-1 N-3	WARF MP Range 0.00-0.20 0.00-0.30		Warrar 8	MATION at % \$ 42.1% 55.0%	Severity 4.7 4.4	Weight 5.17 3.73

PH Number State Total Rank Weight	Divison SHP Troop	Region Milepost Location	Location	Overall Crashes Severity Index						
59S00076 63 8.89 Excluded: Comme	10 H	METROLINA 0.4 - 0.6	MECKLENBURG (CHARLOTTE) I 77 IN THE VICINITY OF SR 1347	40 5.9	Warrant F-4	WARR MP Range 0.40-0.60	NFORM Warrar 18	MATION it % 3 45.0%	Severity 10.7	Weight 8.89
66\$00042 64 8.83  Excluded: Commen	3 B	CAPE FEAR 0 - 1.4	ONSLOW (RURAL) SR 1316 IN THE VICINITY OF SR 2054	45 K	Warrant N-2 N-4	WARR MP Range 0.00-1.40 0.10-1.30	 Warrar	82.2%	Severity 9.6 4.5	Weight 6.76 2.07
49S00017 65 8.81 Excluded: Commen	14 G nts:	BLUE RIDGE 15.9 - 17.6	JACKSON (RURAL) US 23 IN THE VICINITY OF SR 1709	63 4.2	Warrant N-1 N-2 N-3	WARR MP Range 16.10-17.60 16.10-17.60 15.90-17.10	Warrar 27 42	MATION at % 5 44.3% 68.9% 66.7%	Severity 3.2 2.8 5.2	Weight 2.85 1.58 4.38
25S00142 66 8.58 Excluded: Commen	6 B nts:	SANDHILLS 1.8 - 3.7	CUMBERLAND (RURAL) SR 2220 IN THE VICINITY OF SR 2333	59 8.12	Warrant N-1 N-2 N-3	WARR MP Range 1.90-2.80 1.80-3.70 2.10-2.50	Warrar 12 37		Severity 4.1 4.2 4.4	Weight 2.36 2.87 3.35
66S00084 67 8.57 Excluded: Comme	3 B	CAPE FEAR 0 - 1.8	ONSLOW (RURAL) SR 1501 IN THE VICINITY OF LELAND	54 8.94	Warrant N-2 N-4	WARR MP Range 0.00-1.80 0.40-1.40		MATION at % 5 64.8% 40.6%	Severity 7.9 9.7	Weight 4.92 3.65
58S00031 68 8.41 Excluded: Commen	13 G nts:	BLUE RIDGE 28 - 30.1	MCDOWELL (RURAL) NC 226 IN THE VICINITY OF SR 1563	64 5.08	Warrant N-1 N-2 N-4	WARR MP Range 28.10-28.70 28.00-30.10 28.00-28.80	 Warrar 7 51		Severity 4.2 5.8 4.1	Weight 1.41 5.39 1.61

PH Nun	nber				<u>Overall</u>	
State	Total	Divison	Region	Leading	Crashes	
	Weight	SHP Troop	Milepost Location	Location	Severity Index	
77S000		6	SANDHILLS	ROBESON (RURAL)	78 Marr	WARRANT INFORMATION ant MP Range All Warrant % Severity Weight
69	8.36	В	25.8 - 27.5	NC 41 IN THE VICINITY OF SR 2109	4.98 Warr	, ,
Excluded	: Comme	ents:			N-4	
59S001	96	10	METROLINA	MECKLENBURG (CHARLOTTE)	46	WARRANT INFORMATION
70	8.31	Н	15.6 - 15.8	US 74 IN THE VICINITY OF ASHEMORE	0.01	ant MP Range All Warrant % Severity Weight
Excluded	: Comme	ents:			N-4	15.60-15.80 46 19 41.3% 3.7 8.31
67S000	40	7	TRIAD	ORANGE (CHAPEL HILL)	41	WARRANT INFORMATION
71	8.08	D	4.8 - 5	SR 1010 IN THE VICINITY OF MILTON	2.62 Warra	ant MP Range All Warrant % Severity Weight
Excluded	: Comme	ents:			N-3	3 4.80-5.00 41 19 46.3% 1.8 8.08
10S000	79	13	BLUE RIDGE	BUNCOMBE (RURAL)	37	WARRANT INFORMATION
72	8.06	G	21.1 - 21.7	I 40 IN THE VICINITY OF SR 2748	′	ant MP Range All Warrant % Severity Weight
					F-1	
Excluded	: Comme	ents:			F-2	
					F-3	21.10-21.70 37 24 64.9% 6.3 2.56
59S001	71	10	METROLINA	MECKLENBURG (CHARLOTTE)	17	WARRANT INFORMATION
73	7.96	Н	2.6 - 3.1	SR 2803 IN THE VICINITY OF SR 4594	0.04	ant MP Range All Warrant % Severity Weight
					N-1	
Excluded	: Comme	ents:			N-2	2 2.60-3.10 17 13 76.5% 10.8 2.85
12S000	63	10	METROLINA	CABARRUS (KANNAPOLIS)	22	WARRANT INFORMATION
74	7.93	E	2 - 2.2	SR 1008 IN THE VICINITY OF ELWOOD	0.10	ant MP Range All Warrant % Severity Weight
Excluded	: Comme	ents:			N-3	3 2.00-2.20 22 10 45.5% 6.2 7.93
66S000	40	3	CAPE FEAR	ONSLOW (RURAL)	55	WARRANT INFORMATION
75	7.73	В	5.5 - 6.6	SR 1308 IN THE VICINITY OF SR 1353	4.67 Warra	ant MP Range All Warrant % Severity Weight
					N-2	
Excluded	: Comme	ents:			N-4	5.80-6.40 30 12 40.0% 5.9 3.22

PH Numb		Distance	Davis		<u>Overal</u>	-				
	Total	Divison HP Troop	Region Milepost Location	Location	Crashes Severity Index					
<b>09S0004</b> 76 Excluded:	1 7.67 Comments:	3 B	CAPE FEAR 39.1 - 39.9	BRUNSWICK (RURAL) US 17 IN THE VICINITY OF SR 1414	45 4.99	Warrant N-1 N-2 N-3	WARR MP Range 39.10-39.90 39.10-39.90 39.10-39.80	 Warran 16 27	Severity 3.3 6.3 3.0	Weight 2.43 3.19 2.05
25\$00166 77 Excluded:	6 7.52 Comments:	6 B	SANDHILLS 1 - 1.2	CUMBERLAND (FAYETTEVILLE) SR 1415 IN THE VICINITY OF NATHAN	17 8.07	Warrant N-4	WARR MP Range 1.00-1.20	<i>N</i> arran	Severity 13.9	Weight 7.52
<b>79S0005</b> : 78  Excluded:	7.49  Comments:	9 E	TRIAD 22.3 - 22.9	ROWAN (RURAL) SR 1002 IN THE VICINITY OF SR 2551	20 8.86	Warrant N-2 N-4	WARR MP Range 22.30-22.90 22.40-22.90	Narrant 17	Severity 9.8 16.0	Weight 3.31 4.18
<b>86S0000</b> 79 Excluded:	7.41 Comments:	14 G	BLUE RIDGE 2.2 - 2.9	SWAIN (RURAL) US 129 IN THE VICINITY OF NC 28	28 22.9	Warrant N-2	WARR MP Range 2.20-2.90	<i>N</i> arran	Severity 23.0	Weight 7.41
<b>50S0002</b> 9 80 <i>Excluded:</i>	9 7.33 Comments:	4 C	EASTERN 2.6 - 3.3	JOHNSTON (RURAL) SR 1330 IN THE VICINITY OF SR 1511	28 4.17	Warrant N-1 N-2 N-3 N-4	WARR MP Range 2.60-3.20 2.70-3.30 2.60-3.20 2.70-3.30	Warrant 10 14 14	Severity 4.7 4.2 4.2 2.9	Weight 2.83 1.04 2.84 0.62
85S00026 81 Excluded:	7.31	11 E	SHELBY 11.6 - 13.4	SURRY (RURAL) SR 1003 IN THE VICINITY OF SR 2203	58 10.5	Warrant N-2 N-4	WARR MP Range 11.60-13.40 12.30-12.80	Warrani 37	Severity 9.4 3.1	Weight 6.64 0.67

PH Nur	nber				Overall	
State Rank	Total Weight	Divison SHP Troop	Region Milepost Location	Location	Crashes Severity Index	
28\$000 82 Excluded	7.29	9 E	TRIAD 6.3 - 7.3	DAVIDSON (RURAL) NC 47 IN THE VICINITY OF SR 2432	29	
67\$000 83 Excluded	7.20	7 D	TRIAD 1.2 - 2	ORANGE (RURAL) SR 1005 IN THE VICINITY OF SR 1941	26 15.5 Warı N-2	WARRANT INFORMATION rant MP Range All Warrant % Severity Weight 2 1.20-2.00 26 17 65.4% 21.9 7.20
81S000 84 Excluded	7.20	3 B	CAPE FEAR 4.4 - 5.5	SAMPSON (RURAL) NC 403 IN THE VICINITY OF SR 1752	30 7.23 Wari N- N-2 N-3	2 4.40-5.20 25 16 64.0% 9.4 2.81
<b>66S000</b> 85 <i>Excluded</i>	7.12	3 B	CAPE FEAR 3.5 - 4.4	ONSLOW (RURAL) SR 1213 IN THE VICINITY OF SR 1134	29 10.6 Warı N-2 N-4	
63\$000 86	7.11	4 C	EASTERN 9.5 - 9.8	NASH (ROCKY MOUNT) US 301 IN THE VICINITY OF SR 1604	33 5.32 Warı N-4	WARRANT INFORMATION rant MP Range All Warrant % Severity Weight 4 9.50-9.80 33 14 42.4% 9.1 7.11
<b>59S000</b> 87 <i>Excluded</i>	6.91 Commer	10 H	METROLINA 2 - 3.3	MECKLENBURG (HUNTERSVILLE) SR 2136 IN THE VICINITY OF BRADFORD HILL	5.92 Warı N-2	
91S001 88 Excluded	6.76	5 C	CAPITAL 2.9 - 3.2	WAKE (CARY) SR 1152 IN THE VICINITY OF SR 3917	38 3.14 Wari N-2	WARRANT INFORMATION rant MP Range All Warrant % Severity Weight 2 2.90-3.20 38 23 60.5% 3.9 6.76

PH Number State Total Rank Weight	Divison SHP Troop	Region Milepost Location	Location	<u>Overall</u> Crashes Severity Index	- 3
<b>49S00018</b> 89 6.61  Excluded: Commen	14 G nts:	BLUE RIDGE 7.7 - 9.1	JACKSON (RURAL) US 74 IN THE VICINITY OF SR 1388	57 8.75	WARRANT INFORMATION Warrant MP Range All Warrant % Severity Weight N-1 8.30-8.90 24 9 37.5% 5.9 1.74 N-2 7.70-9.10 57 43 75.4% 8.3 4.87
13\$00036 90 6.60 Excluded: Commen	11 F nts:	SHELBY 1.3 - 3.3	CALDWELL (RURAL) SR 1130 IN THE VICINITY OF SR 1920	81 5.52	WARRANT INFORMATION Warrant MP Range All Warrant % Severity Weight N-2 1.50-3.30 66 43 65.2% 5.0 4.70 N-3 1.30-1.50 15 7 46.7% 3.1 1.90
39\$00004 91 6.60 Excluded: Commen	2 C	EASTERN 10.8 - 11.7	GREENE (RURAL) US 13 IN THE VICINITY OF SR 1328	35 5.49	WARRANT INFORMATION Warrant MP Range All Warrant % Severity Weight N-1 11.20-11.70 20 7 35.0% 2.1 0.47 N-2 10.80-11.60 33 22 66.7% 7.8 2.38 N-3 10.90-11.30 20 9 45.0% 12.7 3.75
90\$00026 92 6.57 Excluded: ☐ Commer	5 C	CAPITAL 0.6 - 1.1	VANCE (RURAL) SR 1105 IN THE VICINITY OF US 1	16 8.05	WARRANT INFORMATION Warrant MP Range All Warrant % Severity Weight N-1 0.60-1.10 16 6 37.5% 14.9 4.13 N-2 0.60-1.10 16 15 93.8% 8.5 2.44
66S00108 93 6.56 Excluded: Commen	3 B	CAPE FEAR 1.8 - 3.9	ONSLOW (RURAL) SR 1308 IN THE VICINITY OF SR 1311	72 6.39	WARRANT INFORMATION Warrant MP Range All Warrant % Severity Weight N-2 1.80-3.90 72 44 61.1% 7.3 6.56
<b>28S00047</b> 94 6.49  Excluded: Commen	9 E nts:	TRIAD 4.4 - 5.2	DAVIDSON (RURAL) SR 1755 IN THE VICINITY OF SR 1760	28 3.38	WARRANT INFORMATION Warrant MP Range All Warrant % Severity Weight N-1 4.40-5.20 28 12 42.9% 4.1 2.48 N-2 4.40-5.20 28 22 78.6% 4.0 1.85 N-3 4.40-5.20 28 16 57.1% 3.3 2.16

PH Number State Total Rank Weight	Divison SHP Troop	Region Milepost Location	Location	Overall Crashes Severity Index	
28S00076 95 6.42 Excluded: Comm	9 E ments:	TRIAD 3.8 - 4.5	DAVIDSON (RURAL) SR 1741 IN THE VICINITY OF SR 1735	19 6.94 Warrar N-1 N-2 N-3	WARRANT INFORMATION  MP Range All Warrant % Severity Weight 4.00-4.50 17 6 35.3% 4.7 1.39 3.80-4.30 16 10 62.5% 4.0 0.75 4.00-4.50 17 10 58.8% 10.8 4.28
<b>59S00142</b> 96 6.33 Excluded: ☐ Comm	10 H ments:	METROLINA 5.8 - 7.4	MECKLENBURG (CHARLOTTE) I 485 CLOCKWISE IN THE VICINITY OF SR 2803	104 3.08 Warrar F-1 F-2 F-3	WARRANT INFORMATION  MP Range All Warrant % Severity Weight  5.80-7.40 104 57 54.8% 2.3 2.66  5.80-6.20 35 28 80.0% 2.9 1.21  5.80-7.40 104 64 61.5% 2.2 2.46
<b>14S00002</b> 97 6.30 Excluded: ☐ Comm	1 A ments:	EASTERN 3.9 - 4.1	CAMDEN (RURAL) SR 1224 IN THE VICINITY OF SR 1225	16 2.85 Warrar N-1 N-2 N-3	WARRANT INFORMATION  MP Range All Warrant % Severity Weight 3.90-4.10 16 9 56.3% 2.6 2.75 3.90-4.10 16 13 81.3% 2.1 1.33 3.90-4.10 16 9 56.3% 2.6 2.22
73\$00041 98 6.30 Excluded: Comm	2 A ments:	EASTERN 4.5 - 5.1	PITT (RURAL) NC 43 IN THE VICINITY OF SR 1793	18 25.8 Warrar N-2	WARRANT INFORMATION nt MP Range All Warrant % Severity Weight 4.50-5.10 18 12 66.7% 29.4 6.30
<b>43S00024</b> 99 6.29 Excluded: ☐ Comm	14 G ments:	BLUE RIDGE 0.6 - 1.5	HAYWOOD (RURAL) US 19 IN THE VICINITY OF BLUE RIDGE	36 13.3 Warrar N-2	WARRANT INFORMATION nt MP Range All Warrant % Severity Weight 0.60-1.50 36 33 91.7% 14.2 6.29
64S00054 100 6.21 Excluded: Comm	3 B	CAPE FEAR 4 - 4.7	NEW HANOVER (WILMINGTON) SR 1492 IN THE VICINITY OF SR 1517	27 7.64 Warrar N-1 N-2	WARRANT INFORMATION  th MP Range All Warrant % Severity Weight 4.00-4.60 19 7 36.8% 6.3 2.01 4.00-4.70 27 18 66.7% 10.1 4.20

	o <b>er</b> Γotal Veight	Divison SHP Troop	Region Milepost Location	Location	<u>Overal</u> Crashes Severity Index	es es
25\$00102 101 Excluded:	6.15  Commer	6 B nts:	SANDHILLS 1.1 - 1.5	CUMBERLAND (FALCON) SR 1102 IN THE VICINITY OF SR 1103	22 3.69	
31S00076 102 Excluded:	6 6.09 Commer	5 C nts:	CAPITAL 0 - 0.7	DURHAM (RURAL) SR 1709 IN THE VICINITY OF CUSTOM	26 3.85	
66S0004- 103 Excluded:	6.08 Commer	3 B nts:	CAPE FEAR 1.6 - 2.2	ONSLOW (RURAL) SR 1413 IN THE VICINITY OF LASSO	18 8.91	
66S0011! 104 Excluded:	5 6.06 Commer	3 B	CAPE FEAR 4.6 - 4.8	ONSLOW (SNEADS FERRY) NC 172 IN THE VICINITY OF SR 1548	15 7.53	
<b>91S0007</b> ( 105 <i>Excluded:</i>	6 6.02 — Commer	5 C	CAPITAL 0.1 - 0.9	WAKE (RALEIGH) SR 1348 IN THE VICINITY OF SR 1449	26 6.19	The state of the s
<b>59S00182</b> 106 <i>Excluded:</i>	2 5.97 — Commer	10 H nts:	METROLINA 7.1 - 7.3	MECKLENBURG (CHARLOTTE) NC 16 IN THE VICINITY OF TURNBRIDGE	24 2.85	
<b>59S0017</b> 0 107 <i>Excluded:</i>	5.95  Commer	10 H nts:	METROLINA 7.9 - 8.3	MECKLENBURG (CHARLOTTE) NC 16 IN THE VICINITY OF GRELYN	42 3.29	

PH Number				<u>Overall</u>	
State Total Rank Weight	Divison SHP Troop	Region Milepost Location	Location	Crashes Severity Index	
81S00010 108 5.95 Excluded: Comment	3 B	CAPE FEAR 2.6 - 3.3	SAMPSON (RURAL) NC 403 IN THE VICINITY OF SR 1904	26	WARRANT INFORMATION Warrant MP Range All Warrant % Severity Weight N-1 2.60-3.10 16 7 43.8% 5.2 1.70 N-2 2.60-3.30 26 16 61.5% 8.1 2.85 N-3 2.60-3.10 16 8 50.0% 4.7 1.40
91S00150 109 5.95 Excluded: Comment	5 C	CAPITAL 1.9 - 2.7	WAKE (RURAL) SR 2700 IN THE VICINITY OF CHAPEL FIELDS	24 8.17	WARRANT INFORMATION Warrant MP Range All Warrant % Severity Weight N-2 1.90-2.70 24 18 75.0% 8.9 2.87 N-4 2.10-2.70 18 8 44.4% 14.2 3.08
<b>40S00059</b> 110 5.86  Excluded: ☐ Comment	7 D ts:	TRIAD 1.4 - 2	GUILFORD (RURAL) SR 1355 IN THE VICINITY OF SR 1432	19 8.11	WARRANT INFORMATION Warrant MP Range All Warrant % Severity Weight N-2 1.40-2.00 19 16 84.2% 8.5 2.57 N-4 1.40-1.90 18 10 55.6% 10.1 3.29
<b>40S00142</b> 111 5.83  Excluded: Comment	7 D ts:	TRIAD 2.2 - 2.9	GUILFORD (GREENSBORO) CONE IN THE VICINITY OF CAVALIER	42 8.66	WARRANT INFORMATION Warrant MP Range All Warrant % Severity Weight N-2 2.20-2.90 42 27 64.3% 10.7 5.83
40\$00047 112 5.74 Excluded: Comment	7 D ts:	TRIAD 26.8 - 27.6	GUILFORD (RURAL) I 40 IN THE VICINITY OF NC 61	59 3.63	WARRANT INFORMATION Warrant MP Range All Warrant % Severity Weight F-1 26.80-27.20 46 23 50.0% 3.9 3.22 F-3 26.80-27.60 59 36 61.0% 3.5 2.52
<b>89S00036</b> 113 5.67  Excluded: Comment	10 H ts:	METROLINA 0.8 - 1.3	UNION (INDIAN TRAIL) NC 218 IN THE VICINITY OF SR 1525	16 8.51	WARRANT INFORMATION Warrant MP Range All Warrant % Severity Weight N-2 0.80-1.30 16 16 100.0% 8.5 2.60 N-4 0.80-1.30 16 8 50.0% 13.3 3.07
<b>42S00043</b> 114 5.62  Excluded: Comment	6 B ts:	SANDHILLS 16.4 - 16.9	HARNETT (RURAL) NC 27 IN THE VICINITY OF SR 1234	16 8.98 V	WARRANT INFORMATION Warrant MP Range All Warrant % Severity Weight N-1 16.40-16.90 16 7 43.8% 5.2 1.70 N-2 16.40-16.90 16 10 62.5% 11.5 2.20 N-3 16.40-16.90 16 9 56.3% 5.1 1.72

PH Nur State Rank	<b>nber</b> Total Weight	Divison SHP Troop	Region Milepost Location	Location	Overall Crashes Severity Index	
75\$000 115 Excluded	5.62 : Comm	8 D ents:	CAPITAL 5 - 5.6	RANDOLPH (ARCHDALE) I 85 IN THE VICINITY OF SR 1577	65 3.99 Warı F	
66\$000 116 Excluded	5.59	3 B ents:	CAPE FEAR 3.6 - 4.2	ONSLOW (RURAL) US 258 IN THE VICINITY OF SR 1212	26 13.8 Warı N-4	WARRANT INFORMATION rant MP Range All Warrant % Severity Weight 4 3.60-4.20 26 11 42.3% 23.0 5.59
91S002 117 Excluded	5.56	5 C ents:	CAPITAL 1.2 - 2.3	WAKE (RURAL) SR 2044 IN THE VICINITY OF FALCONHURST	41 7.22 Wari N-2	WARRANT INFORMATION rant MP Range All Warrant % Severity Weight 2 1.20-2.30 41 25 61.0% 10.0 5.56
<b>85S000</b> 118  Excluded	5.54 Comm	11 E ents:	SHELBY 31.4 - 32	SURRY (RURAL) NC 89 IN THE VICINITY OF NC 18	19 3.73 Warı N- N-2	2 31.40-32.00 19 18 94.7% 3.5 1.18
<b>75S000</b> 119  Excluded	5.42	8 D ents:	CAPITAL 1.8 - 3	RANDOLPH (TRINITY) I 85 IN THE VICINITY OF SR 1558	80 2.85 Warı F	
17\$000 120 Excluded	5.40	12 F ents:	SHELBY 3.2 - 4.1	CATAWBA (RURAL) NC 16 IN THE VICINITY OF SR 1816	27 6.55 Warı N- N-	2 3.20-4.10 27 19 70.4% 7.3 2.49
75\$000 121 Excluded	5.39	8 D ents:	CAPITAL 0.9 - 1.2	RANDOLPH (TRINITY) I 85 IN THE VICINITY OF SR 1547	51 3.5 Warı F-4	WARRANT INFORMATION rant MP Range All Warrant % Severity Weight 4 0.90-1.20 51 24 47.1% 5.7 5.39

PH Nur	mber				<u>Overa</u>	_				
State Rank	Total Weight	Divison SHP Troop	Region Milepost Location	Location	Crashe Severity Inde	-				
<b>49S000</b> 122  Excluded	5.38	14 G nts:	BLUE RIDGE 2.1 - 2.6	JACKSON (RURAL) SR 1359 IN THE VICINITY OF NC 116	15 4.45	Warrant N-1 N-2 N-3	WARR MP Range 2.10-2.60 2.10-2.60 2.10-2.60	FORMATION 'arrant % 9 60.0% 15 100.0% 9 60.0%	Severity 5.9 4.5	Weight 2.32 1.19 1.87
91S002 123 Excluded	5.38	5 C nts:	CAPITAL 1 - 1.5	WAKE (RALEIGH) SR 2042 IN THE VICINITY OF I 540 WB COUPLET	20 6.64	Warrant N-3	WARF MP Range 1.00-1.50	FORMATION 'arrant % 10 50.0%	Severity	•
51S000 124 Excluded	5.31	2 A nts:	EASTERN 11.5 - 12	JONES (RURAL) US 17 IN THE VICINITY OF SR 1002	21 8.49	Warrant N-2 N-3	WARF MP Range 11.50-12.00 11.50-12.00	FORMATION 'arrant % 16 76.2% 10 47.6%	Severity 9.4	Weight 2.13 3.18
<b>59S001</b> 125  Excluded	5.31	10 H <i>nt</i> s:	METROLINA 3.3 - 3.9	MECKLENBURG (CHARLOTTE) SR 2805 IN THE VICINITY OF SR 2815	31 4.82	Warrant N-3	WARF MP Range 3.30-3.90	FORMATION arrant % 14 45.2%	Severity	-
77\$000 126 Excluded	5.28	6 B nts:	SANDHILLS 5.1 - 5.7	ROBESON (RURAL) SR 1339 IN THE VICINITY OF SR 1676	18 10.6	Warrant N-2 N-4	WARF MP Range 5.10-5.70 5.10-5.70	FORMATION 'arrant % 18 100.0% 10 55.6%	Severity 5 10.6	3.40
64\$000 127 Excluded	5.26	3 B	CAPE FEAR 9.2 - 9.9	NEW HANOVER (RURAL) US 117 IN THE VICINITY OF I 40	44 2.18	Warrant N-1 N-2 N-3	WARF MP Range 9.20-9.90 9.30-9.90 9.20-9.90	FORMATION /arrant % 20 45.5% 21 63.6% 23 52.3%	Severity 2.1 2.4	2.16 0.93
35\$000 128	5.24	12 H nts:	SHELBY 2.2 - 2.8	GASTON (RURAL) SR 2439 IN THE VICINITY OF SR 2792	25 10.0	Warrant N-2	WARF MP Range 2.20-2.80	FORMATION 'arrant % 15 60.0%	Severity	Weight 5.24

PH Number State Total Rank Weight	Divison SHP Troop	Region Milepost Location	Location	Overall Crashes Severity Index
<b>29S00020</b> 129 5.22  Excluded: Common	9 E ents:	TRIAD 6.2 - 6.7	DAVIE (RURAL) I 40 IN THE VICINITY OF US 64	WARRANT INFORMATION  Warrant MP Range All Warrant % Severity We  F-1 6.20-6.70 30 17 56.7% 6.3 2  F-2 6.20-6.70 30 25 83.3% 4.9 1  F-3 6.20-6.70 30 19 63.3% 6.2 1
53S00008 130 5.21 Excluded: Commo	2 A ents:	EASTERN 9.3 - 10	LENOIR (RURAL) US 258 IN THE VICINITY OF SR 1908	29 10.9 Warrant MP Range All Warrant % Severity We N-1 9.40-9.90 23 18 78.3% 2.6 1 N-2 9.40-10.00 26 21 80.8% 6.0 1 N-3 9.30-9.90 26 19 73.1% 3.0 1
66S00121 131 5.14 Excluded: Comme	3 B ents:	CAPE FEAR 16.7 - 17.2	ONSLOW (RURAL) US 17 IN THE VICINITY OF SR 1107	22 7.47 Warrant MP Range All Warrant % Severity We N-2 16.70-17.20 22 15 68.2% 10.5 2 N-4 16.70-17.20 22 13 59.1% 9.7 2
32\$00019 132 5.08 Excluded: Commo	4 C ents:	EASTERN 12.2 - 12.6	EDGECOMBE (RURAL) NC 111 IN THE VICINITY OF SR 1006	19 6.94 WARRANT INFORMATION Warrant MP Range All Warrant % Severity We N-1 12.20-12.60 19 9 47.4% 1.8 1 N-2 12.20-12.60 19 13 68.4% 8.0 2 N-3 12.20-12.60 19 11 57.9% 1.7 1
<b>40S00113</b> 133 4.97  Excluded: ☐ Comm	7 D	TRIAD 20.6 - 20.9	GUILFORD (GREENSBORO) US 70 IN THE VICINITY OF WILLARD	31 5.54 WARRANT INFORMATION Warrant MP Range All Warrant % Severity We N-3 20.60-20.90 31 14 45.2% 5.2
00\$00055 134 4.96 Excluded: ☐ Comm	7 D ents:	TRIAD 4 - 4.5	ALAMANCE (BURLINGTON) SR 1529 IN THE VICINITY OF SMITH	7.92 WARRANT INFORMATION Warrant MP Range All Warrant % Severity We N-2 4.00-4.50 27 19 70.4% 8.1

PH Number				<u>Overall</u>	
State Total Rank Weight	Divison SHP Troop	Region Milepost Location	Location	Crashes Severity Index	
91S00191 135 4.91 Excluded: Comme	5 C nts:	CAPITAL 4.4 - 5.4	WAKE (RURAL) SR 2320 IN THE VICINITY OF CHAD	N-	WARRANT INFORMATION arrant MP Range All Warrant % Severity Weight N-2 4.40-5.40 30 28 93.3% 6.9 3.44 N-4 4.90-5.40 18 8 44.4% 5.6 1.47
91S00110 136 4.86 Excluded: Comme	5 C nts:	CAPITAL 0 - 0.5	WAKE (RALEIGH) PLEASANT VALLEY IN THE VICINITY OF REECE	1.0	WARRANT INFORMATION arrant MP Range All Warrant % Severity Weight I-3 0.00-0.50 65 35 53.8% 1.6 4.86
<b>49S00031</b> 137 4.82  Excluded: ☐ Commen	14 G nts:	BLUE RIDGE 21.4 - 21.8	JACKSON (RURAL) US 441 IN THE VICINITY OF SR 1424	11.2	WARRANT INFORMATION arrant MP Range All Warrant % Severity Weight J-4 21.40-21.80 20 8 40.0% 23.7 4.82
59S00140 138 4.80 Excluded: Comme.	10 H nts:	METROLINA 1.4 - 1.8	MECKLENBURG (CHARLOTTE) I 85 IN THE VICINITY OF SR 1197		WARRANT INFORMATION arrant MP Range All Warrant % Severity Weight F-4 1.40-1.80 52 24 46.2% 6.6 4.80
<b>40S00067</b> 139 4.75  Excluded: Comme.	7 D nts:	TRIAD 25.8 - 26.3	GUILFORD (RURAL) I 40 IN THE VICINITY OF SR 3056	F-	WARRANT INFORMATION  arrant MP Range All Warrant % Severity Weight  -1 25.80-26.10 34 17 50.0% 2.7 1.65  -3 25.80-26.20 43 27 62.8% 2.6 2.10  -4 25.90-26.30 37 17 45.9% 2.7 1.00
66S00054 140 4.68 Excluded: Comme	3 B	CAPE FEAR 8.3 - 8.9	ONSLOW (RURAL) SR 1105 IN THE VICINITY OF SR 1173	N-	WARRANT INFORMATION arrant MP Range All Warrant % Severity Weight N-2 8.30-8.90 18 14 77.8% 8.0 2.00 N-4 8.30-8.90 18 8 44.4% 12.3 2.68

PH Number State Total Rank Weight	Divison SHP Troop	Region Milepost Location	Location	<u>Overall</u> Crashes Severity Index	
44\$00035 141 4.65 Excluded: ☐ Comme	14 G ents:	BLUE RIDGE 1.7 - 2.4	HENDERSON (RURAL) SR 1365 IN THE VICINITY OF SR 1467	22 2.35 Warra N-1 N-2 N-3 N-4	WARRANT INFORMATION  nt MP Range All Warrant % Severity Weight  1.80-2.40 21 10 47.6% 2.5 1.25  1.70-2.40 22 22 100.0% 2.4 0.97  1.80-2.40 21 10 47.6% 2.5 1.01  2.20-2.40 15 6 40.0% 3.5 1.42
<b>97S00027</b> 142 4.65  Excluded: ☐ Comme	4 C ents:	EASTERN 0.3 - 0.7	WILSON (WILSON) SR 1184 IN THE VICINITY OF FAIRVIEW	25 4.55 Warra N-3	WARRANT INFORMATION nt MP Range All Warrant % Severity Weight 0.30-0.70 25 12 48.0% 5.3 4.65
89S00039 143 4.64 Excluded: Comme	10 H ents:	METROLINA 6.2 - 6.5	UNION (WEDDINGTON) SR 1315 IN THE VICINITY OF SR 1336	15 3.96 Warra N-1 N-2 N-3	WARRANT INFORMATION  nt MP Range All Warrant % Severity Weight 6.20-6.50 15 7 46.7% 3.1 1.58 6.20-6.50 15 12 80.0% 3.5 1.24 6.20-6.50 15 9 60.0% 3.5 1.82
37\$00004 144 4.62 Excluded: Comme	14 G ents:	BLUE RIDGE 20.2 - 20.8	GRAHAM (RURAL) NC 28 IN THE VICINITY OF SR 1246	18 14.4 Warra N-2	WARRANT INFORMATION nt MP Range All Warrant % Severity Weight 20.20-20.80 18 18 100.0% 14.4 4.62
<b>59S00133</b> 145  4.60  Excluded:	10 H ents:	METROLINA 0.7 - 1.5	MECKLENBURG (MATTHEWS) SR 3168 IN THE VICINITY OF SR 3165	24 7.86 Warra N-2 N-3	WARRANT INFORMATION nt MP Range All Warrant % Severity Weight 0.70-1.30 18 11 61.1% 12.6 2.48 0.80-1.50 23 11 47.8% 5.0 2.12
00\$00034 146 4.59 Excluded: Comme	7 D ents:	TRIAD 9.6 - 10	ALAMANCE (GRAHAM) I 40 IN THE VICINITY OF SR 1928	43 3.24 Warra F-1 F-3	WARRANT INFORMATION  nt MP Range All Warrant % Severity Weight 9.70-10.00 35 20 57.1% 2.9 2.08 9.60-10.00 43 26 60.5% 3.3 2.51

PH Nur	nber				<u>Overall</u>	
State Rank	Total Weight	Divison SHP Troop	Region Milepost Location	Location	Crashes Severity Index	
28\$000 147 Excluded	4.59	9 E nts:	TRIAD 21.9 - 22.5	DAVIDSON (RURAL) I 85 IN THE VICINITY OF SR 2055	44 4.57 Warra F-1 F-2 F-3	WARRANT INFORMATION  nt MP Range All Warrant % Severity Weight 21.90-22.50 44 25 56.8% 2.8 1.59 22.10-22.50 36 27 75.0% 2.9 1.23 21.90-22.50 44 29 65.9% 3.0 1.77
91S001 148 Excluded	4.57	5 C	CAPITAL 1.2 - 1.8	WAKE (RALEIGH) I 540 IN THE VICINITY OF SR 1644	70 4.75 Warra F-1 F-3	WARRANT INFORMATION nt MP Range All Warrant % Severity Weight 1.20-1.60 54 27 50.0% 2.6 3.01 1.40-1.80 41 26 63.4% 2.1 1.56
73 <b>S000</b> 149 <i>Excluded</i>	4.54	2 A nts:	EASTERN 11.3 - 12	PITT (GREENVILLE) NC 33 IN THE VICINITY OF OXFORD	39 3.85 Warra N-3	WARRANT INFORMATION nt MP Range All Warrant % Severity Weight 11.30-12.00 39 18 46.2% 3.9 4.54
<b>43S000</b> 150  Excluded	4.52	14 G nts:	BLUE RIDGE 2 - 2.8	HAYWOOD (RURAL) SR 1004 IN THE VICINITY OF SR 1603	25 7.29 Warra N-1 N-2	WARRANT INFORMATION  nt MP Range All Warrant % Severity Weight 2.10-2.50 16 6 37.5% 4.7 1.63 2.00-2.80 25 20 80.0% 7.8 2.89
67\$000 151 Excluded	4.52	7 D	TRIAD 0.9 - 1.3	ORANGE (RURAL) SR 1588 IN THE VICINITY OF US 70	17 6.76 Warra N-3	WARRANT INFORMATION nt MP Range All Warrant % Severity Weight 0.90-1.30 17 8 47.1% 11.4 4.52
<b>40S000</b> 152  Excluded	4.51 : Commer	7 D	TRIAD 23.8 - 24.2	GUILFORD (GREENSBORO) I 40 IN THE VICINITY OF SR 3045	43 3.07 Warra F-1 F-3	WARRANT INFORMATION  nt MP Range All Warrant % Severity Weight 23.90-24.20 38 19 50.0% 3.0 2.22 23.80-24.20 43 26 60.5% 3.0 2.29
<b>59S001</b> 153 Excluded	4.50	10 H	METROLINA 2.8 - 3	MECKLENBURG (CHARLOTTE) NC 16 IN THE VICINITY OF COUNTRY	20 3.96 Warra N-3	WARRANT INFORMATION nt MP Range All Warrant % Severity Weight 2.80-3.00 20 9 45.0% 4.3 4.50

	Total	Divison	Region		Overall Crashes	- s
28\$0007 154 Excluded:	4.45	SHP Troop  9 E	Milepost Location TRIAD 8.2 - 8.8	DAVIDSON (RURAL) NC 150 IN THE VICINITY OF SR 1275	Severity Index 20 8.12	
<b>15S000</b> 2		2 A	EASTERN 4 - 5.2	CARTERET (RURAL) SR 1124 IN THE VICINITY OF SR 1125	36 7.68	WARRANT INFORMATION Warrant MP Range All Warrant % Severity Weight N-2 4.00-5.20 36 29 80.6% 8.5 4.42
<b>42S000</b> 2 156 Excluded:	4.42	6 B	SANDHILLS 3.8 - 4.2	HARNETT (RURAL) SR 1779 IN THE VICINITY OF SR 2022	23 4.22	WARRANT INFORMATION Warrant MP Range All Warrant % Severity Weight N-1 3.90-4.20 17 7 41.2% 4.2 2.39 N-2 3.80-4.20 23 15 65.2% 4.0 2.03
<b>37S000</b> 0 157 <i>Excluded:</i>	4.39 Comme	14 G ents:	BLUE RIDGE 18 - 18.7	GRAHAM (RURAL) NC 28 IN THE VICINITY OF SR 1245	21 11.7	WARRANT INFORMATION Warrant MP Range All Warrant % Severity Weight N-2 18.00-18.70 21 20 95.2% 12.3 4.39
<b>89S000</b> ° 158  Excluded:	4.39 Comme	10 H ents:	METROLINA 3.1 - 4	UNION (INDIAN TRAIL) SR 1004 IN THE VICINITY OF SR 2333	31 5.83	WARRANT INFORMATION Warrant MP Range All Warrant % Severity Weight N-1 3.30-3.80 17 9 52.9% 3.5 1.53 N-2 3.10-4.00 31 23 74.2% 3.3 1.53 N-3 3.20-4.00 26 13 50.0% 2.7 1.33
<b>03S000</b> 159 Excluded:	4.37 Comme	10 H ents:	METROLINA 4.1 - 4.8	ANSON (RURAL) NC 218 IN THE VICINITY OF SR 1413	21 7.43	WARRANT INFORMATION Warrant MP Range All Warrant % Severity Weight N-1 4.30-4.80 16 6 37.5% 2.2 0.62 N-2 4.10-4.80 21 17 81.0% 8.1 2.45 N-4 4.10-4.80 21 11 52.4% 4.4 1.30
<b>25S001</b> 4 160 Excluded:	4.37 Comme	6 B ents:	SANDHILLS 2.8 - 3	CUMBERLAND (RURAL) SR 1003 IN THE VICINITY OF PRICE	16 3.78	WARRANT INFORMATION Warrant MP Range All Warrant % Severity Weight N-1 2.80-3.00 16 6 37.5% 2.2 1.55 N-3 2.80-3.00 16 8 50.0% 3.8 2.82

PH Nu	mber				<u>Overall</u>	
State Rank	Total Weight	Divison SHP Troop	Region Milepost Location	Location	Crashes Severity Index	
25\$001 161 Excluded	4.35	6 B ents:	SANDHILLS 0.4 - 0.8	CUMBERLAND (RURAL) CAIN IN THE VICINITY OF BOSS	25 3.96 War N- N-	
96S000 162 Excluded	4.35	11 F ents:	SHELBY 23.1 - 24.1	WILKES (RURAL) NC 268 IN THE VICINITY OF SR 1984	30 10.5 War N-	WARRANT INFORMATION rrant MP Range All Warrant % Severity Weight 2 23.10-24.10 30 18 60.0% 13.5 4.35
<b>04S000</b> 163 <i>Excluded</i>	4.34 d: Comme	11 F ents:	SHELBY 19.7 - 20.8	ASHE (RURAL) NC 88 IN THE VICINITY OF SR 1130	34 4.26 War N- N-	2 19.70-20.80 34 29 85.3% 4.1 2.17
66S000 164 Excluded	4.29 d: Comme	3 B ents:	CAPE FEAR 18.1 - 18.6	ONSLOW (RURAL) US 17 IN THE VICINITY OF SR 1113	21 7.78 War N-	
15S000 165 Excluded	4.28	2 A ents:	EASTERN 10.2 - 11	CARTERET (RURAL) NC 101 IN THE VICINITY OF SR 1155	25 10.3 War N-	WARRANT INFORMATION rrant MP Range All Warrant % Severity Weight 2 10.20-11.00 25 19 76.0% 12.1 4.28
<b>91S00</b> 1 166 <i>Excluded</i>	4.27	5 C	CAPITAL 6.8 - 7	WAKE (RALEIGH) I 440 IN THE VICINITY OF YADKIN	43 4.66 War F-:	WARRANT INFORMATION rrant MP Range All Warrant % Severity Weight 3 6.80-7.00 43 28 65.1% 2.6 4.27
66S000 167 Excluded	083 4.25 d: Comme	3 B	CAPE FEAR 4.5 - 4.8	ONSLOW (RURAL) SR 1423 IN THE VICINITY OF SR 1426	15 9.51 War N-	WARRANT INFORMATION rrant MP Range All Warrant % Severity Weight 2 4.50-4.80 15 15 100.0% 9.5 4.25

PH Number State Total Rank Weight	Divison SHP Troop	Region Milepost Location	Location	<u>Overa</u> Crashe Severity Inde	S					
<b>59S00164</b> 168 4.22  Excluded: Comm	10 H ents:	METROLINA 1 - 2	MECKLENBURG (CHARLOTTE) NC 160 IN THE VICINITY OF ASHEFORD WOODS	44 4.7	Warrant N-2 N-3	WARF MP Range 1.00-1.80 1.70-2.00	RANT INFOI All Wari 30 1 17	ant %	Severity 5.5	Weight 2.22 2.00
95S00047 169 4.22 Excluded: ☐ Comm	4 C ents:	EASTERN 9.1 - 9.6	WAYNE (RURAL) NC 111 IN THE VICINITY OF CARE	27 4.84	Warrant N-2 N-4	WARF MP Range 9.30-9.60 9.10-9.50	RANT INFOI All Warı 16 1 19	ant %	Severity 6.2	Weight 1.96 2.26
31S00083 170 4.17 Excluded: Comm	5 C ents:	CAPITAL 0.9 - 1.4	DURHAM (DURHAM) SR 1669 IN THE VICINITY OF KISS	30 3.71	Warrant N-1	WARF MP Range 0.90-1.40	RANT INFOI All Wari 30 1		Severity	Weight 4.17
<b>35800047</b> 171 4.13  Excluded: ☐ Comm	12 H ents:	SHELBY 1.4 - 2.2	GASTON (RURAL) SR 2040 IN THE VICINITY OF SR 2050	39 5.74	Warrant N-2	WARF MP Range 1.40-2.20		RMATION ant % 4 61.5%	Severity	Weight 4.13
<b>91S00240</b> 172 4.11 Excluded: ☐ Comm	5 C ents:	CAPITAL 9.7 - 10.4	WAKE (RURAL) US 64BUS IN THE VICINITY OF SR 2236	28 12.3	Warrant N-2	WARF MP Range 9.70-10.40		RMATION rant % 0 71.4%	Severity	Weight 4.11
12S00019 173 4.10 Excluded: Comm	10 E ents:	METROLINA 2.8 - 3.6	CABARRUS (CONCORD) SR 1431 IN THE VICINITY OF OLD HARMONY	27 4.56	Warrant N-1 N-2	WARF MP Range 2.80-3.20 2.80-3.60	-		Severity 5.9	Weight 2.06 2.04
<b>89S00033</b> 174 4.10  Excluded: Comm	10 H ents:	METROLINA 0.7 - 1.6	UNION (WESLEY CHAPEL) SR 1377 IN THE VICINITY OF SR 3122	30 8.52	Warrant N-2	WARF MP Range 0.70-1.60	RANT INFOI All Wari 30 1		Severity	Weight 4.10

PH Number State Total Rank Weight	Divison SHP Troop	Region Milepost Location	Location	<u>Overall</u> Crashes Severity Index	
40S00081 175 4.05 Excluded: Comm	7 D	TRIAD 2 - 2.6	GUILFORD (GREENSBORO) I 40 IN THE VICINITY OF SR 1850	7.11 Warrant MP Range All Warrant % Severity F-4 2.00-2.60 53 24 45.3% 8.2	
37\$00006 176 4.02 Excluded: Comm	14 G	BLUE RIDGE 21.7 - 22.2	GRAHAM (RURAL) NC 143 IN THE VICINITY OF SR 1125	15 WARRANT INFORMATION 15.1 Warrant MP Range All Warrant % Severity N-2 21.70-22.20 15 14 93.3% 16.1	
<b>40S00101</b> 177 4.02 Excluded: ☐ Comm	7 D nents:	TRIAD 1.9 - 2.1	GUILFORD (GREENSBORO) SR 2133 IN THE VICINITY OF SR 4156	15 4.45 Warrant MP Range All Warrant % Severity N-3 1.90-2.10 15 9 60.0% 5.1	
11S00032 178 4.01 Excluded: Comm	13 F nents:	BLUE RIDGE 1.8 - 2.2	BURKE (MORGANTON) NC 181 IN THE VICINITY OF SR 1419	27 3.74 WARRANT INFORMATION Warrant MP Range All Warrant % Severity N-3 1.80-2.20 27 14 51.9% 3.6	
66S00109 179 4.00 Excluded: Comm	3 B nents:	CAPE FEAR 15 - 15.9	ONSLOW (RURAL) NC 53 IN THE VICINITY OF SR 1109	30 WARRANT INFORMATION 9.01 Warrant MP Range All Warrant % Severity N-4 15.00-15.90 30 12 40.0% 11.0	y Weight 4.00
00\$00032 180 3.98 Excluded: ☐ Comm	7 D nents:	TRIAD 4.4 - 5.6	ALAMANCE (BURLINGTON) I 40 IN THE VICINITY OF SR 1154	95 WARRANT INFORMATION 3.43 Warrant MP Range All Warrant % Severity F-4 4.40-5.60 95 45 47.4% 4.8	,
66S00100 181 3.98 Excluded: Comm	3 B nents:	CAPE FEAR 0 - 1.1	ONSLOW (RURAL) SR 1423 IN THE VICINITY OF SR 1411	36 WARRANT INFORMATION 5.57 Warrant MP Range All Warrant % Severity N-2 0.00-1.10 36 24 66.7% 6.3 N-4 0.10-0.60 18 9 50.0% 3.5	2.96


	Total	Divison SHP Troop	Region Milepost Location	Location	Overal Crashes Severity Index	3						
<b>28S0005</b> 182	3.97	9 E	TRIAD 35.5 - 36.7	DAVIDSON (WALLBURG) NC 109 IN THE VICINITY OF SR 1928	42 6.5	Warrant N-2	WARR MP Range 35.50-36.70	ANT INI All W 42	/arrant		Severity 7.3	Weight 3.97
Excluded:	Comments.	:										
<b>00S0004</b> 183 <i>Excluded:</i>	3.96	7 D	TRIAD 0.3 - 0.9	ALAMANCE (BURLINGTON) I 40 IN THE VICINITY OF SR 1226 SB COUPLET	56 6.22	Warrant F-1 F-3 F-4	WARR MP Range 0.30-0.80 0.30-0.90 0.30-0.90	ANT INI All W 39 45 56	Varrant 21 5 27 6		Severity 1.7 2.1 7.1	Weight 0.87 1.17 3.96
64S0004 184 Excluded:	3.96	3 B	CAPE FEAR 0 - 0.7	NEW HANOVER (WILMINGTON) SR 1576 IN THE VICINITY OF SR 2419	33 4.36	Warrant N-2 N-4	WARR MP Range 0.00-0.70 0.10-0.60	ANT INI All W 33 16	/arrant 21 6		Severity 5.2 3.8	Weight 3.08 0.88
<b>59S0015</b> 185 Excluded:	3.94	10 H	METROLINA 1.2 - 1.8	MECKLENBURG (MINT HILL) SR 1004 IN THE VICINITY OF SUNRISE	19 12.5	Warrant N-2	WARF MP Range 1.20-1.80	RANT INI All W 19	/arrant		Severity 16.1	Weight 3.94
31S0009 186 Excluded:	3.92	5 C	CAPITAL 6.3 - 6.7	DURHAM (RURAL) NC 157 IN THE VICINITY OF SR 1456	15 14.6	Warrant N-2	WARF MP Range 6.30-6.70	RANT INI All W 15	/arrant		Severity 19.5	Weight 3.92
<b>59S0018</b> 187 <i>Excluded:</i>	3.91	10 H	METROLINA 2.4 - 2.9	MECKLENBURG (RURAL) NC 218 IN THE VICINITY OF SR 4274	23 7.19	Warrant N-2	WARF MP Range 2.40-2.90	RANT INI All W 23	/arrant		Severity 9.5	Weight 3.91
<b>91S0016</b> 188 <i>Excluded:</i>	3.91	5 C	CAPITAL 3.6 - 4.1	WAKE (MORRISVILLE) NC 54 IN THE VICINITY OF HENRICO	36 3.67	Warrant N-3	WARF MP Range 3.60-4.10	ANT INI All W 36	FORMA` /arrant 17 4	% S	Severity 2.7	Weight 3.91

PH Nur	mber				<u>Overall</u>		
State Rank	Total Weight	Divison SHP Troop	Region Milepost Location	Location	Crashes Severity Index		
77\$000 189 Excluded	3.87	6 B ents:	SANDHILLS 5.3 - 5.9	ROBESON (RURAL) SR 1340 IN THE VICINITY OF BALTIMORE	0.0 N	WARRANT INFORMATION arrant MP Range All Warrant % N-2 5.30-5.90 18 12 66.7% N-4 5.30-5.90 18 11 61.1%	Severity Weight 11.0 2.36
<b>96S000</b> 190	3.87	11 F ents:	SHELBY 22.6 - 22.8	WILKES (NORTH WILKESBORO) NC 268 IN THE VICINITY OF SR 1966	3.10	WARRANT INFORMATION arrant MP Range All Warrant % N-4 22.60-22.80 16 9 56.3%	Severity Weight
66S001 191 Excluded	<b>05</b> 3.81 d: ☐ Comm	3 B	CAPE FEAR 4.3 - 4.7	ONSLOW (RURAL) SR 1413 IN THE VICINITY OF SR 1886	7.00	WARRANT INFORMATION arrant MP Range All Warrant % N-2 4.30-4.70 20 15 75.0%	Severity Weight
31S001 192 Excluded	3.80	5 C ents:	CAPITAL 0.3 - 0.8	DURHAM (RURAL) SR 1794 IN THE VICINITY OF SR 1632	N N	WARRANT INFORMATION arrant MP Range All Warrant % N-1 0.30-0.80 15 8 53.3% N-2 0.30-0.80 15 11 73.3% N-3 0.30-0.80 15 8 53.3%	Severity Weight 4.7 1.63 4.4 0.86
<b>62S000</b> 193 <i>Excluded</i>	3.79	8 H ents:	CAPITAL 1.6 - 2.2	MOORE (RURAL) NC 690 IN THE VICINITY OF SR 2082		WARRANT INFORMATION arrant MP Range All Warrant % N-2 1.60-2.20 19 12 63.2%	Severity Weight
<b>78S000</b> 194  Excluded	3.78	7 D	TRIAD 3.6 - 4.8	ROCKINGHAM (RURAL) NC 87 IN THE VICINITY OF SR 2619	7.11	WARRANT INFORMATION arrant MP Range All Warrant % N-2 3.60-4.80 43 27 62.8%	Severity Weight
<b>91S002</b> 195 <i>Excluded</i>	3.77	5 C	CAPITAL 1.7 - 2.2	WAKE (FUQUAY-VARINA) SR 1119 IN THE VICINITY OF SR 1123	0.50 N	WARRANT INFORMATION arrant MP Range All Warrant % N-1 1.70-2.20 18 7 38.9% N-2 1.70-2.20 18 16 88.9%	Severity Weight 4.2 1.52

PH Number				<u>Overa</u>	<u>I</u>					
State Total Rank Weight	Divison SHP Troop	Region Milepost Location	Location	Crashes Severity Inde						
<b>09\$00020</b> 196 3.75  Excluded: □ Comm	3 B ents:	CAPE FEAR 2.3 - 3.2	BRUNSWICK (RURAL) SR 1500 IN THE VICINITY OF SR 1501	27 8.81	Warrant N-2	WARF MP Range 2.30-3.20	Warran	IATION t % 77.8%	Severity	Weight 3.75
11S00016 197 3.74 Excluded: Commo	13 F ents:	BLUE RIDGE 0 - 0.6	BURKE (RURAL) SR 1576 IN THE VICINITY OF SR 1572	18 3.06	Warrant N-1 N-2 N-3	WARF MP Range 0.10-0.60 0.10-0.60 0.00-0.60	 	IATION t % 52.9% 88.2% 61.1%	Severity 3.5 3.5	Weight 1.53 1.05 1.16
<b>91S00161</b> 198 3.73  Excluded: Comme	5 C ents:	CAPITAL 3.6 - 4.4	WAKE (RALEIGH) US 64BUS IN THE VICINITY OF AUSTON GROVE	47 4.19	Warrant N-4	WARF MP Range 3.60-4.40	 	IATION t % 40.4%	Severity	Weight 3.73
<b>46S00006</b> 199 3.70  Excluded: Comme	8 H ents:	CAPITAL 3.8 - 4.5	HOKE (RURAL) NC 211 IN THE VICINITY OF SR 1459	21 7.08	Warrant N-2 N-4		NFORM Warran 17 9	IATION t % 81.0% 47.4%	Severity 8.5	Weight 2.59 1.11
35\$00054 200 3.69 Excluded: Commo	12 H ents:	SHELBY 3 - 3.7	GASTON (RURAL) SR 2416 IN THE VICINITY OF US 321	23 5.18	Warrant N-2 N-4	WARF MP Range 3.00-3.70 3.00-3.70	NFORM Warran 21 10	IATION t % 91.3% 43.5%	Severity 5.6	Weight 2.29 1.40

# **Bicycle and Pedestrian Intersection Listing**

**All Statewide Locations** 



	Total Weight	SHP Troop	Region	Divison	Location	10 yrs BP Crashes	,	st 5 Yrs Percent	PH Number
1	6.98		METROLINA	10	MECKLENBURG (CHARLOTTE) COLLEGE (MP 10.28) AT STONEWALL	14		50.0%	59P00101 59P00101
Exclude	ed: 🔳 C	omments:							
2	4.59	G	BLUE RIDGE	13	BUNCOMBE (RURAL) US 25 (MP 12.00) AT CHESTNUT	9		66.7%	10X00067
Exclude	ed: 🔳 C	omments:							
3	4.27	С	CAPITAL	5	DURHAM (DURHAM) NC 55 (MP 7.98) AT LINWOOD	9		55.6%	31P00041
Exclude	ed: 🔳 C	omments:							
4	4.07	Н	METROLINA	10	MECKLENBURG (CHARLOTTE) NC 16 (MP 11.64) AT CHEROKEE	7		71.4%	59X00150
Exclude	ed: 🔳 C	omments:							
5	4.05	В	CAPE FEAR	3	NEW HANOVER (RURAL) US 117 (MP 5.10) AT HOGGARD	6		50.0%	64X00030
Exclude	ed: 🔳 C	omments:							
6	3.89	D	TRIAD	7	GUILFORD (GREENSBORO) I 40 (MP 14.53) AT I 85BUS (MP 14.82)	6		50.0%	40X00026
Exclude	ed: 🔳 C	omments:							
6	3.89	Н	METROLINA	10	MECKLENBURG (CHARLOTTE) 36TH AT PLAZA (MP 1.95)	6		50.0%	59X00140
Exclude	ed: 🔳 C	omments:							
8	3.86	Н	METROLINA	10	MECKLENBURG (CHARLOTTE) COLLEGE AT TRADE (MP 0.77)	14		50.0%	59X00144 59X00144
Exclude	ed: 🔳 C	omments:							
8	3.86	Н	METROLINA	10	MECKLENBURG (CHARLOTTE) CENTRAL (MP 1.63) AT KILBORNE (MP 0.00)	5		60.0%	59X00133
Exclude	ed: 🔳 C	omments:							

	e Total Weight	SHP Troop	Region	Divison	Location	10 yrs BP Crashes	Severity Index	Last 5 Yrs Percent	PH Number
10	3.66	Н	METROLINA	10	MECKLENBURG (CHARLOTTE) NC 27 (MP 12.12) AT FOURTH (MP 1.92)	12		66.7%	59X00126
Exclud	led: 🔳 C	Comments:							
11	3.29	Н	METROLINA	10	MECKLENBURG (CHARLOTTE) CHURCH AT TRADE (MP 0.95)	10		60.0%	59P00086 59P00086
Exclud	led: 🔳 C	Comments:							
12	3.11	Н	METROLINA	10	MECKLENBURG (CHARLOTTE) SR 2935 (MP 0.43) AT SR 2940 (MP 0.77)	9		55.6%	59P00103
Exclud	led: 🔳 C	Comments:							
13	2.93	G	BLUE RIDGE	13	BUNCOMBE (ASHEVILLE) I 240 (MP 3.63) AT US 70 (MP 13.59) * POSSIBLE LOOP *	8		50.0%	10X00149
Exclud	led: 🔳 C	comments:							
13	2.93	Н	METROLINA	10	MECKLENBURG (CHARLOTTE) NC 16 (MP 13.09) AT HAWTHORN (MP 0.07)	8		50.0%	59X00151
Exclud	led: 🔳 C	comments:							
13	2.93	G	BLUE RIDGE	13	BUNCOMBE (ASHEVILLE) I 240 (MP 5.12) AT US 70 (MP 14.76) * POSSIBLE LOOP *	8		50.0%	10X00011
Exclud	led: 🔳 C	Comments:							
16	2.75	Н	METROLINA	10	MECKLENBURG (CHARLOTTE) US 29 (MP 10.13) AT FIFTH (MP 1.06)	7		71.4%	59X00165
Exclud	led: 🔳 C	comments:							
16	2.75	Н	METROLINA	10	MECKLENBURG (CHARLOTTE) NC 27 (MP 7.82) AT SR 1662 (MP 0.14)	7		57.1%	59X00162
Exclud	led: 🔳 C	comments:							
18	2.57	В	CAPE FEAR	3	NEW HANOVER (WILMINGTON) US 17BUS (MP 1.54) AT DOCK (MP 0.33)	6		50.0%	64X00035
Exclud	led: 🔳 C	comments:							

State Rank	Total Weight	SHP Troop	Region	Divison	Location	10 yrs BP Crashes	Severity Index	Last 5 Yrs Percent	PH Number
18	2.57		TRIAD	7	GUILFORD (GREENSBORO) SR 4240 (MP 2.19) AT EUGENE (MP 0.86)	6		66.7%	40X00029
Exclude	ed: 🔳 C	omments:							
18	2.57	D	TRIAD	7	ORANGE (CHAPEL HILL) NC 86 (MP 2.34) AT HILLSBORO (MP 10.00)	6		50.0%	67X00021
Exclude	ed: 🔳 C	omments:							
18	2.57	D	TRIAD	7	GUILFORD (GREENSBORO) EUGENE (MP 0.43) AT WHITTINGTON	6		50.0%	40P00022
Exclude	ed: 🔳 C	omments:							
22	2.41	С	CAPITAL	5	WAKE (RALEIGH) SR 1012 (MP 2.48) AT DAN ALLEN (MP 0.13)	6		50.0%	91X00099
Exclude	ed: 🔳 C	omments:							
22	2.41	В	SANDHILLS	6	ROBESON (LUMBERTON) NC 41 (MP 22.39) AT NC 72 (MP 11.84)	6		50.0%	77X00011
Exclude	ed: 🔳 C	omments:							
24	2.39	С	CAPITAL	5	DURHAM (DURHAM) SR 1320 (MP 1.46) AT TRENT (MP 0.44)	5		100.0%	31X00009
Exclude	ed: 🔳 C	omments:							
24	2.39	Н	METROLINA	10	MECKLENBURG (CHARLOTTE) NC 27 (MP 10.88) AT NC 49 (MP 15.14)	5		80.0%	59X00173
Exclude	ed: 🔳 C	omments:							
24	2.39	G	BLUE RIDGE	13	BUNCOMBE (ASHEVILLE) US 25 (MP 11.34) AT COLLEGE (MP 0.19)	5		80.0%	10X00151
Exclude	ed: 🔳 C	omments:							
27	2.25	Н	METROLINA	10	MECKLENBURG (CHARLOTTE) CALDWELL (MP 0.82) AT TRADE (MP 0.53)	6		100.0%	59X00169
Exclude	ed: 🔳 C	omments:							

State Rank	Total Weight	SHP Troop	Region	Divison	Location	10 yrs BP Crashes	Severity Index	Last 5 Yrs Percent	PH Number
28	2.23		EASTERN	2	CARTERET (EMERALD ISLE) NC 58 (MP 20.23) AT LOON	5		60.0%	15X00045
Exclude	ed: 🔳 C	omments:							
28	2.23	С	CAPITAL	5	WAKE (RALEIGH) SR 2921 (MP 1.75) AT MILBURNIE (MP 0.28)	5		60.0%	91X00106
Exclude	ed: 🔳 C	omments:							
28	2.23	D	TRIAD	7	GUILFORD (GREENSBORO) SR 4121 (MP 6.64) AT KOURY	5		80.0%	40X00066
Exclude	ed: 🔳 C	omments:							
31	2.09	Н	METROLINA	10	MECKLENBURG (CHARLOTTE) BEATTIES FORD (MP 1.53) AT KELLER	6		50.0%	59X00138
Exclude	ed: 🔳 C	omments:							
32	1.86	D	TRIAD	7	GUILFORD (GREENSBORO) AYCOCK (MP 1.02) AT WALKER (MP 2.34)	12		75.0%	40X00023
Exclude	ed: 🔳 C	omments:							
33	1.84	G	BLUE RIDGE	13	BUNCOMBE (ASHEVILLE) COX (MP 0.00) AT PATTON (MP 5.53)	11		54.5%	10X00148
Exclude	ed: 🔳 C	omments:							
34	1.82	Α	EASTERN	2	PITT (GREENVILLE) SR 1598 (MP 1.99) AT COLLEGE HILL	10		80.0%	73X00007
Exclude	ed: 🔳 C	omments:							
34	1.82	Н	METROLINA	10	MECKLENBURG (CHARLOTTE) NC 160 (MP 13.64) AT REMOUNT (MP 1.35)	10		50.0%	59X00152
Exclude	ed: 🔳 C	omments:							
36	1.66	Н	METROLINA	10	MECKLENBURG (CHARLOTTE) BEATTIES FORD (MP 1.38) AT LASALLE (MP 0.87)	10		50.0%	59X00142
Exclude	ed: 🔳 C	omments:							

State Rank	Total Weight	SHP Troop	Region	Divison	Location	10 yrs BP Crashes	Severity Index	Last 5 Yrs Percent	PH Number
37	1.63		METROLINA	10	MECKLENBURG (CHARLOTTE) ELIZABETH (MP 0.50) AT KING (MP 1.64)	9		55.6%	59X00146
Exclude	ed: 🔳 C	omments:							
38	1.5	D	TRIAD	7	GUILFORD (RURAL) KENILWORTH AT SPRING GARDEN (MP 3.52)	10		100.0%	40X00068
Exclude	ed: 🔳 C	omments:							
39	1.47	С	CAPITAL	5	DURHAM (DURHAM) NC 55 (MP 8.49) AT MAIN (MP 3.74)	9		66.7%	31P00046
Exclude	ed: 🔳 C	omments:							
40	1.45	Н	METROLINA	10	MECKLENBURG (CHARLOTTE) I 277 (MP 1.99) AT I 277 SB COUPLET (MP 2.15)	8		50.0%	59X00172
Exclude	ed: 🔳 C	omments:							
40	1.45	Н	METROLINA	10	MECKLENBURG (CHARLOTTE) CENTRAL (MP 4.08) AT PECAN (MP 0.81)	8		50.0%	59P00030
Exclude	ed: 🔳 C	omments:							
40	1.45	Н	METROLINA	10	MECKLENBURG (CHARLOTTE) TRADE (MP 0.86) AT TRYON (MP 15.77)	8		62.5%	59X00158
Exclude	ed: 🔳 C	omments:							
40	1.45	С	CAPITAL	5	WAKE (RALEIGH) SR 2542 (MP 8.02) AT SR 2911 (MP 0.81)	8		50.0%	91X00007
Exclude	ed: 🔳 C	omments:							
44	1.29	С	CAPITAL	5	WAKE (RALEIGH) US 1 (MP 27.65) AT BRENTWOOD (MP 0.94)	8		50.0%	91P00087
Exclude	ed: 🔳 C	omments:							
45	1.27	Н	METROLINA	10	MECKLENBURG (CHARLOTTE) MARTIN LUTHER KING AT TRYON	7		71.4%	59X00149
Exclude	ed: 🔳 C	omments:							

State Rank	Total Weight	SHP Troop	Region	Divison	Location	10 yrs BP Crashes	Severity Index	Last 5 Yrs Percent	PH Number
46	1.15	С	CAPITAL	5	WAKE (RALEIGH) SR 3007 (MP 1.31) AT BROOK (MP 0.00)	9		66.7%	91P00072 91P00072
Exclude	ed: 🔳 C	omments:							
47	1.13	С	CAPITAL	5	WAKE (RALEIGH) I 40 (MP 15.55) AT US 70 (MP 16.40)	8		50.0%	91X00096 91X00096
Exclude	ed: 🔳 C	omments:							
48	1.11	С	CAPITAL	5	WAKE (RALEIGH) CATES (MP 0.00) AT DAN ALLEN (MP 0.40)	7		71.4%	91X00110
Exclude	ed: 🔳 C	omments:							
48	1.11	Н	METROLINA	10	MECKLENBURG (CHARLOTTE) CENTRAL (MP 2.82) AT WEMBLEY	7		71.4%	59X00002
Exclude	ed: 🔳 C	omments:							
48	1.11	Н	METROLINA	10	MECKLENBURG (CHARLOTTE) NINTH AT TRYON (MP 16.17)	7		71.4%	59X00174
Exclude	ed: 🔳 C	omments:							
51	1.09	D	TRIAD	7	GUILFORD (GREENSBORO) CHAPMAN (MP 0.90) AT SPRING GARDEN (MP 2.88)	6		100.0%	40X00071
Exclude	ed: 🔳 C	omments:							
51	1.09	D	TRIAD	7	GUILFORD (GREENSBORO) SR 1008 (MP 1.74) AT GREEN * POSSIBLE LOOP *	6		66.7%	40X00067
Exclude	ed: 🔳 C	omments:							
51	1.09	Н	METROLINA	10	MECKLENBURG (CHARLOTTE) US 29 (MP 12.25) AT 30TH (MP 0.28)	6		83.3%	59X00175
Exclude	ed: 🔳 C	omments:							
51	1.09	С	CAPITAL	5	WAKE (RALEIGH) SR 2298 (MP 0.07) AT TARBORO (MP 0.10)	6		83.3%	91X00116
Exclude	ed: 🔳 C	omments:							

# Potentially Hazardous Bicycle and Pedestrian Intersection Locations in North Carolina 2014 Cycle

	Total Weight	SHP Troop	Region	Divison	Location	10 yrs BP Crashes	Severity Index	Last 5 Yrs Percent	PH Number
51	1.09	С	CAPITAL	5	DURHAM (DURHAM) US 501BUS (MP 6.69) AT SR 1669 (MP 2.02)	6		50.0%	31X00008
Exclud	ed: 🔳 C	Comments:							
51	1.09	D	TRIAD	7	GUILFORD (GREENSBORO) EUGENE (MP 1.41) AT MARKET (MP 2.64)	6		66.7%	40X00025
Exclud	ed: 🔳 C	Comments:							
51	1.09	Н	METROLINA	10	MECKLENBURG (CHARLOTTE) FOURTH (MP 1.24) AT TRYON (MP 15.69)	6		66.7%	59X00160
Exclud	ed: 🔳 C	Comments:							
51	1.09	Н	METROLINA	10	MECKLENBURG (CHARLOTTE) CENTRAL (MP 1.13) AT ROSEHAVEN	6		66.7%	59X00164
Exclud	ed: 🔳 C	Comments:							
51	1.09	Н	METROLINA	10	MECKLENBURG (CHARLOTTE) SR 2480 (MP 1.27) AT SR 2620 (MP 0.00)	6		66.7%	59X00153
Exclud	ed: 🔳 C	Comments:							
51	1.09	Н	METROLINA	10	MECKLENBURG (CHARLOTTE) COLLEGE (MP 10.57) AT FOURTH (MP 1.33)	6		66.7%	59X00171
Exclud	ed: 🔳 C	Comments:							
61	0.95	С	CAPITAL	5	WAKE (RALEIGH) SR 2921 (MP 2.11) AT GLASCOCK (MP 1.00)	7		57.1%	91P00078 91P00078
Exclud	ed: 🔳 C	Comments:							
61	0.95	Н	METROLINA	10	MECKLENBURG (CHARLOTTE) SIXTH (MP 0.48) AT TRYON (MP 15.94)	7		57.1%	59X00168
Exclud	ed: 🔳 C	Comments:							
61	0.95	С	CAPITAL	5	WAKE (RALEIGH) SR 3007 (MP 1.97) AT PULLEN (MP 0.54)	7		71.4%	91X00115
Exclud	ed: 🔳 C	Comments:							

Traffic Safety Unit
Transportation Mobility and Safety Division
North Carolina Department of Transportation

	Total Weight	SHP Troop	Region	Divison	Location	10 yrs BP Crashes	Severity Index	Last 5 Yrs Percent	PH Number
61	0.95		TRIAD	7	GUILFORD (GREENSBORO) SR 4121 (MP 6.35) AT HOLDEN (MP 3.75)	7		85.7%	40X00062
		omments:							
65	0.93	Н	METROLINA	10	MECKLENBURG (CHARLOTTE) SR 2940 (MP 2.36) AT KILBORNE (MP 1.10)	6		66.7%	59X00154
Exclude	ed: 🔳 C	omments:							
65	0.93	С	CAPITAL	5	WAKE (RALEIGH) I 440 (MP 4.66) AT LAKE BOONE (MP 0.81)	6		66.7%	91X00108
Exclude	ed: 🔳 C	omments:							
65	0.93	Н	METROLINA	10	MECKLENBURG (CHARLOTTE) ELIZABETH (MP 0.00) AT HAWTHORN (MP 0.07)	6		50.0%	59X00137 59X00137
Exclude	ed: 🔳 C	omments:							
65	0.93	Н	METROLINA	10	MECKLENBURG (CHARLOTTE) JOYCE AT MILTON (MP 0.08)	6		66.7%	59X00136
Exclude	ed: 🔳 C	omments:							
69	0.91	Н	METROLINA	10	MECKLENBURG (RURAL) FAIRVIEW AT PARK * POSSIBLE LOOP *	5		60.0%	59X00177
Exclude	ed: 🔳 C	omments:							
69	0.91	Н	METROLINA	10	MECKLENBURG (CHARLOTTE) THIRD (MP 0.32) AT TRYON (MP 15.62)	5		60.0%	59X00157
Exclude	ed: 🔳 C	omments:							
69	0.91	В	SANDHILLS	6	COLUMBUS (WHITEVILLE) US 701 (MP 18.29) AT BURKHEAD	5		80.0%	23X00001
Exclude	ed: 🔳 C	omments:							
69	0.91	G	BLUE RIDGE	13	BUNCOMBE (ASHEVILLE) LEXINGTON (MP 0.33) AT PATTON (MP 5.69)	5		60.0%	10X00150
Exclude	ed: 🔳 C	omments:							

State T Rank W		SHP Troop	Region	Divison	Location	10 yrs BP Crashes	Severity Index	Last 5 Yrs Percent	PH Number
69 Excluded:	0.91	D comments:	TRIAD	7	GUILFORD (GREENSBORO) ELM (MP 15.71) AT FRIENDLY (MP 8.52)	5		100.0%	40X00064
69 Excluded:	0.91	D	TRIAD	7	GUILFORD (RURAL) GREEN AT MARKET * POSSIBLE LOOP *	5		60.0%	40X00072
69 Excluded:	0.91		METROLINA	10	MECKLENBURG (CHARLOTTE) NC 27 (MP 12.04) AT NC 16 SB COUPLET (MP 13.14)	5		80.0%	59X00167
69	0.91	С	CAPITAL	5	WAKE (RALEIGH) SR 1664 (MP 2.22) AT LAKE BOONE (MP 0.00)	5		80.0%	91X00124
Excluded: 69	0.91	Н	METROLINA	10	MECKLENBURG (CHARLOTTE) SR 2940 (MP 1.72) AT SHAMROCK (MP 2.07)	5		60.0%	59P00077
69	0.91		TRIAD	7	GUILFORD (GREENSBORO) DOLLY MADISON (MP 1.03) AT FRIENDLY (MP 2.91)	5		60.0%	40X00073
Excluded: 69	0.91	A	EASTERN	2	CARTERET (EMERALD ISLE) NC 58 (MP 19.80) AT MANGROVE	5		60.0%	15X00044
69 Excluded:	0.91	D	TRIAD	7	GUILFORD (GREENSBORO) SR 4121 (MP 7.59) AT FLORIDA (MP 0.73)	5		60.0%	40X00022
81 Excluded:	0.81	В	SANDHILLS	6	CUMBERLAND (FAYETTEVILLE) US 401 (MP 12.03) AT NC 210 (MP 31.50)	8		62.5%	25X00013

# Potentially Hazardous Bicycle and Pedestrian Intersection Locations in North Carolina 2014 Cycle

	Total Weight	SHP Troop	Region	Divison	Location	10 yrs BP Crashes	Severity Index	Last 5 Yrs Percent	PH Number
82	0.77		TRIAD	7	ORANGE (CHAPEL HILL) SR 1010 (MP 2.58) AT HENDERSON	6		83.3%	67X00026
Exclude	ed: 🗏 C	omments:							
82	0.77	Н	METROLINA	10	MECKLENBURG (CHARLOTTE) HASKINS AT ROZZELLS FERRY (MP 2.34)	6		66.7%	59X00132
Exclude	ed: 🔳 C	omments:							
84	0.75	Н	METROLINA	10	MECKLENBURG (CHARLOTTE) CEDAR AT FOURTH (MP 0.72)	5		60.0%	59X00170
Exclude	ed: 🔳 C	omments:							
84	0.75	В	SANDHILLS	6	CUMBERLAND (FAYETTEVILLE) US 401BUS (MP 9.06) AT EASTWOOD	5		60.0%	25X00015
Exclude	ed: 🔳 C	omments:							
84	0.75	С	EASTERN	4	NASH (ROCKY MOUNT) US 301BUS (MP 4.34) AT US 64BUS WB COUPLET (MP 12.55)	5		80.0%	63X00005
Exclude	ed: 🔳 C	omments:			•				
84	0.75	D	TRIAD	7	GUILFORD (GREENSBORO) SR 1421 (MP 0.00) AT SR 4240 (MP 0.91)	5		80.0%	40X00028
Exclude	ed: 🔳 C	omments:							
84	0.75	С	CAPITAL	5	WAKE (RALEIGH) US 1 (MP 30.17) AT SR 2108 (MP 1.48)	5		60.0%	91X00120
Exclude	ed: 🔳 C	omments:							
84	0.75	Н	METROLINA	10	MECKLENBURG (CHARLOTTE) SOUTH (MP 8.15) AT TREMONT (MP 0.77)	5		80.0%	59X00161
Exclude	ed: C	omments:							
84	0.75	Н	METROLINA	10	MECKLENBURG (CHARLOTTE) SEVENTH (MP 2.52) AT TRYON (MP 16.02)	5		60.0%	59X00135
Exclude	ed: 🔳 C	omments:							

Traffic Safety Unit
Transportation Mobility and Safety Division
North Carolina Department of Transportation

State Rank	Total Weight	SHP Troop	Region	Divison	Location	10 yrs BP Crashes	Severity Index	Last 5 Yrs Percent	PH Number
84	0.75		METROLINA	10	MECKLENBURG (CHARLOTTE) I 85 (MP 10.14) AT BEATTIES FORD (MP 1.90)	5		60.0%	59X00148
Exclude	ed: 🔳 C	omments:							
84	0.75	D	TRIAD	7	GUILFORD (GREENSBORO) AYCOCK (MP 0.75) AT SPRING GARDEN (MP 3.37)	5		80.0%	40X00069
Exclude	ed: 🔳 C	omments:							
84	0.75	Н	METROLINA	10	MECKLENBURG (CHARLOTTE) CEDAR AT FIFTH (MP 0.81)	5		60.0%	59X00166
Exclude	ed: 🔳 C	omments:							
84	0.75	D	TRIAD	7	ORANGE (CARRBORO) SR 1772 (MP 0.25) AT SHELTON	5		60.0%	67X00024
Exclude	ed: 🔳 C	omments:							
84	0.75	С	CAPITAL	5	WAKE (RALEIGH) HILLSBORO (MP 0.59) AT SAINT MARY (MP 0.14)	5		60.0%	91X00111
Exclude	ed: 🔳 C	omments:							
96	0.61	С	CAPITAL	5	WAKE (RALEIGH) HARGETT (MP 0.98) AT WILMINGTON (MP 0.68)	6		100.0%	91X00121
Exclude	ed: 🔳 C	omments:							
97	0.59	Н	METROLINA	10	MECKLENBURG (CHARLOTTE) US 74 (MP 10.99) AT CENTRAL (MP 4.87)	5		60.0%	59X00176
Exclude	ed: 🔳 C	omments:							
97	0.59	С	CAPITAL	5	WAKE (RALEIGH) SR 1005 (MP 10.77) AT LASSITER MILL (MP 0.15)	5		60.0%	91X00123
Exclude	ed: 🔳 C	omments:							
97	0.59	D	TRIAD	7	ORANGE (CHAPEL HILL) MANNING AT PAUL HARDIN	5		60.0%	67X00027
Exclude	ed: 🔳 C	omments:							

State Total Rank Weight	SHP Troop	Region	Divison	Location	10 yrs BP Crashes	Severity Index	Last 5 Yrs Percent	PH Number
100 0.43	С	CAPITAL	5	WAKE (RALEIGH) HILLSBORO (MP 1.28) AT WOODBURN (MP 0.00)	5		60.0%	91X00122
Excluded: C	omments:							