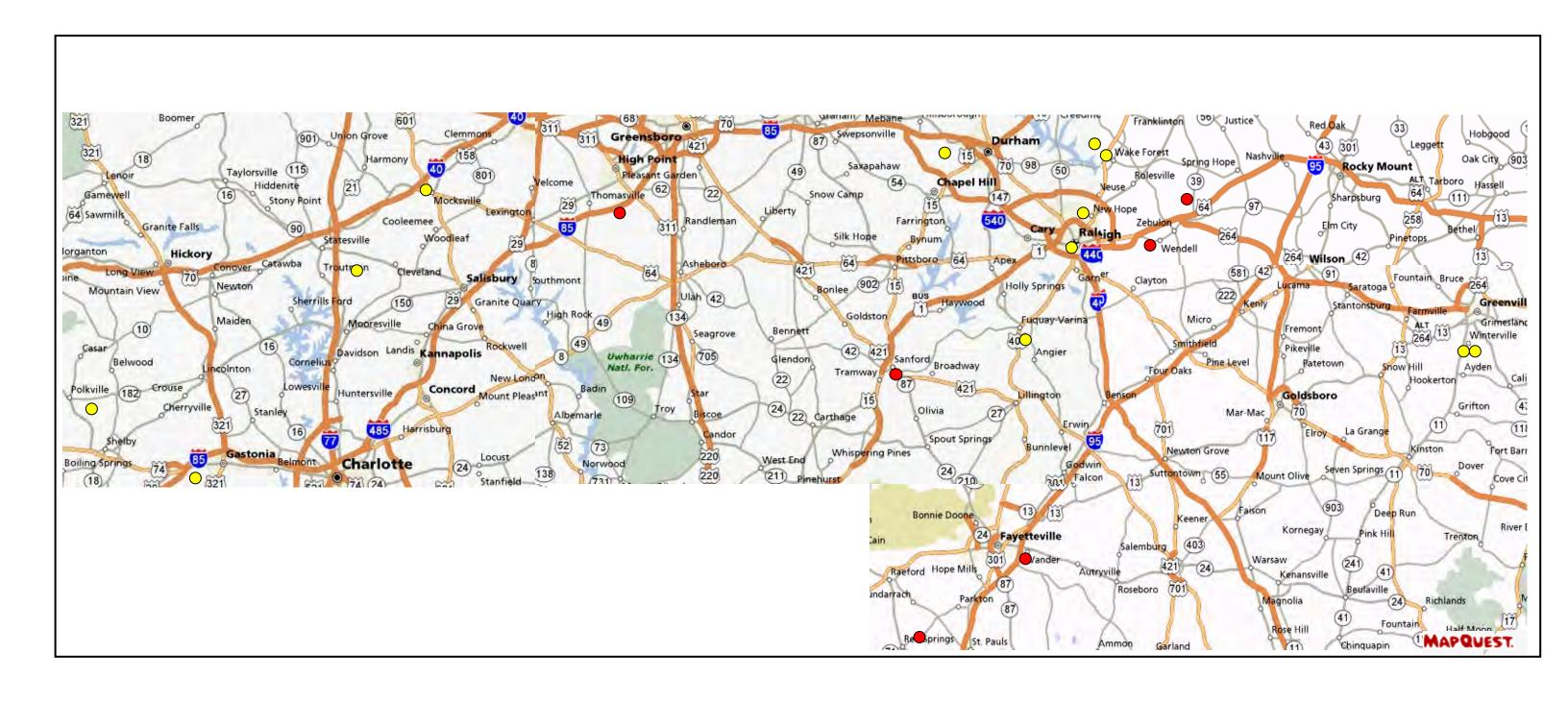
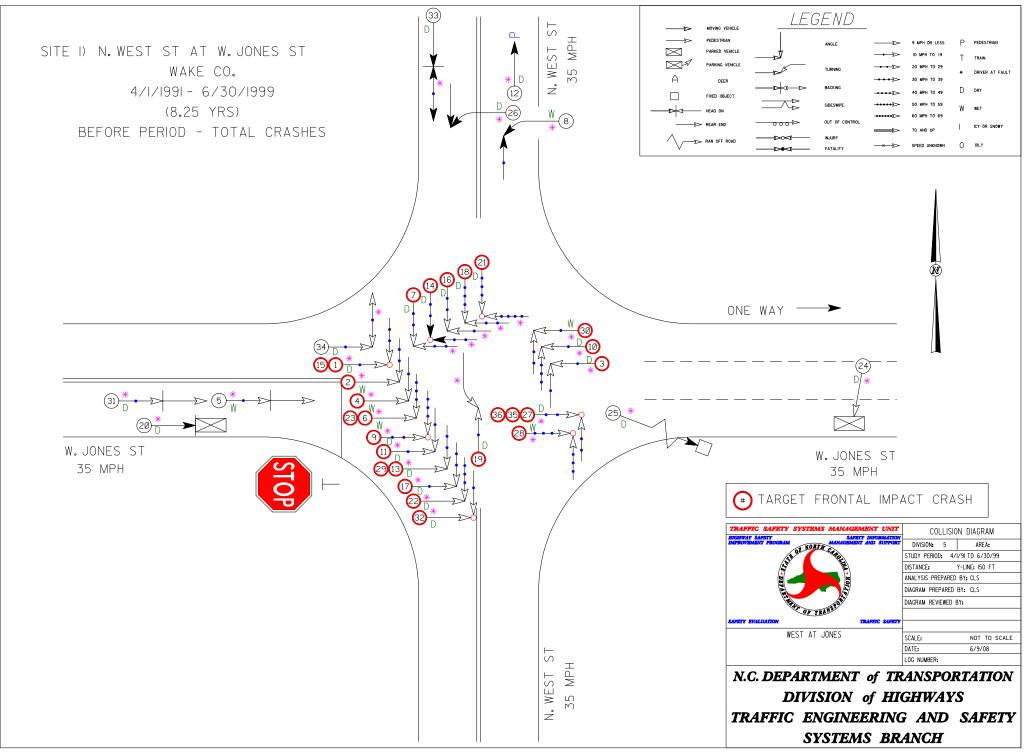
18 BEFORE & AFTER COLLISION DIAGRAMS AT ALL-WAY STOP INTERSECTIONS IN NORTH CAROLINA

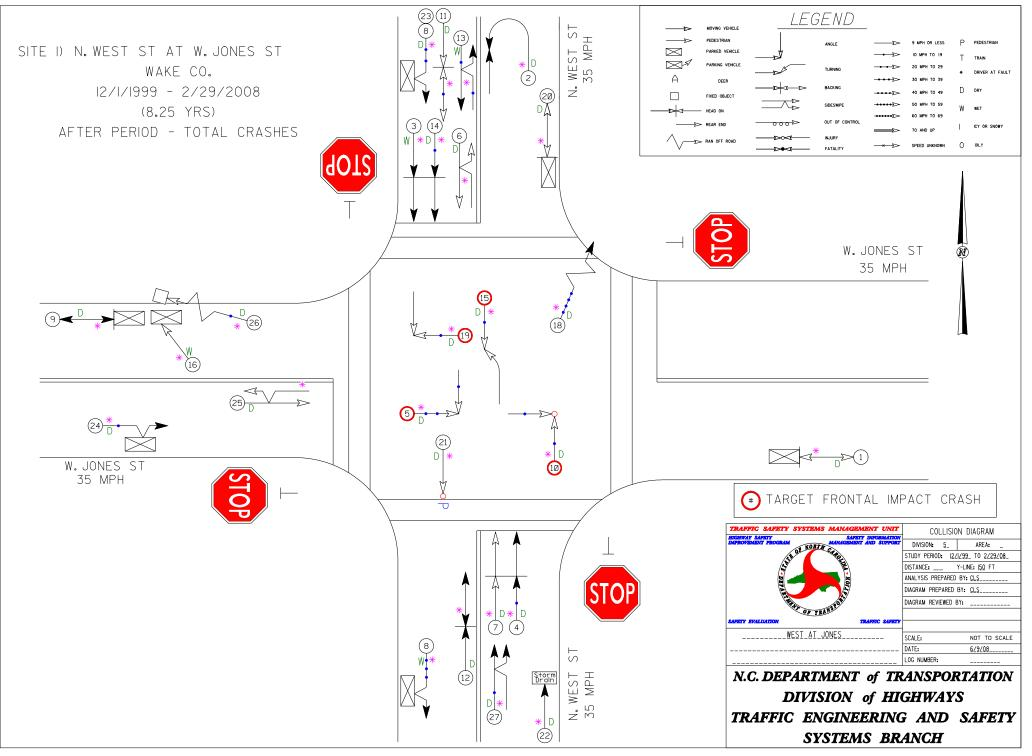
LOCATION MAP: All-Way Stop Locations for Preliminary Evaluation

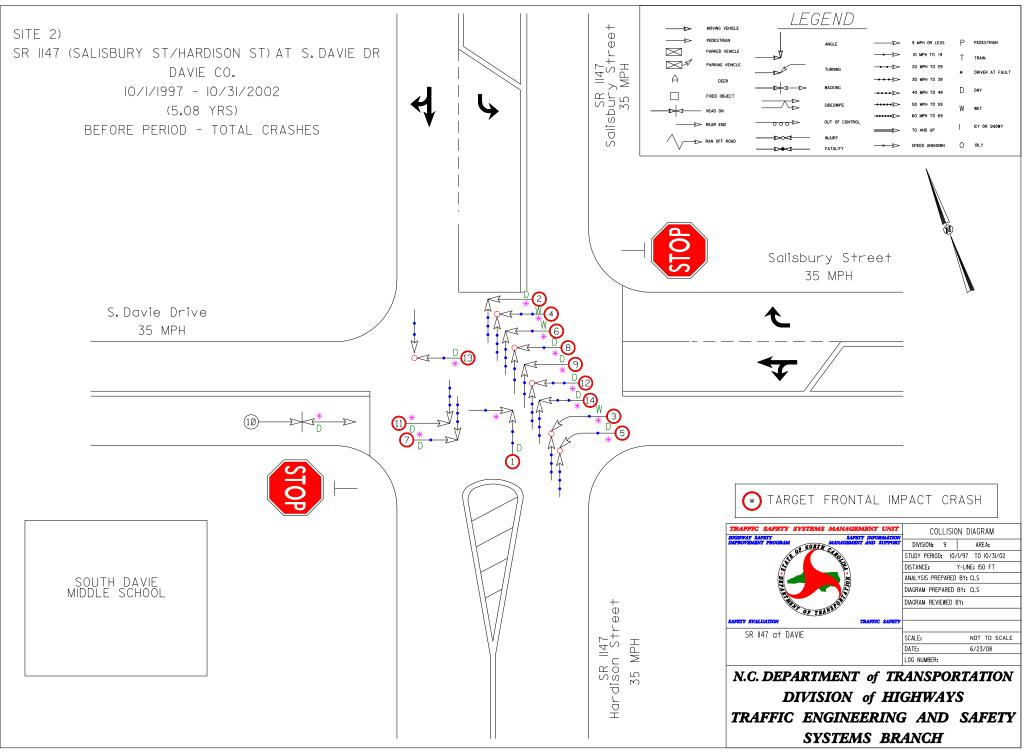
- O Group 1. 12 Locations without Flashers
- Group 2. 6 Locations with Flashers

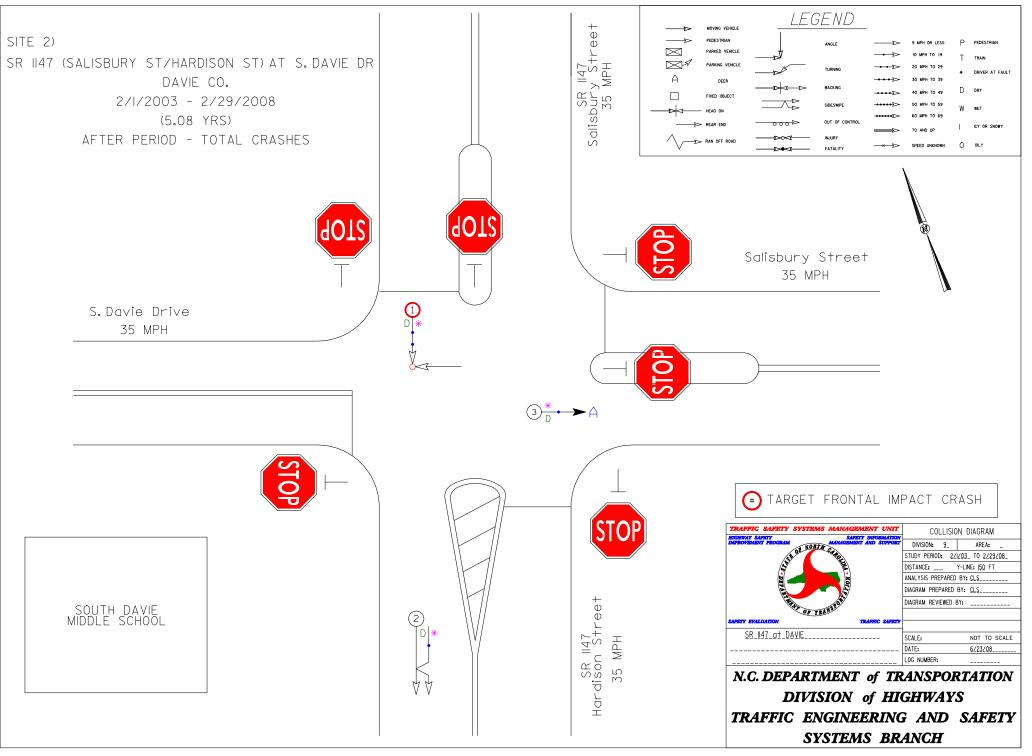


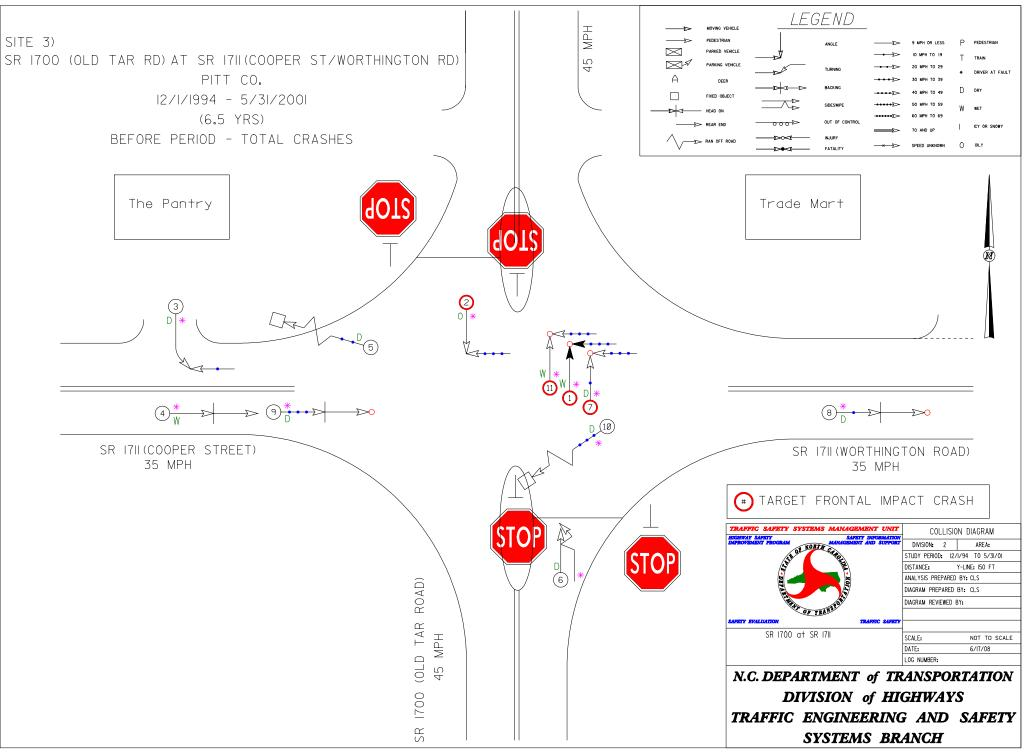
GROUP 1

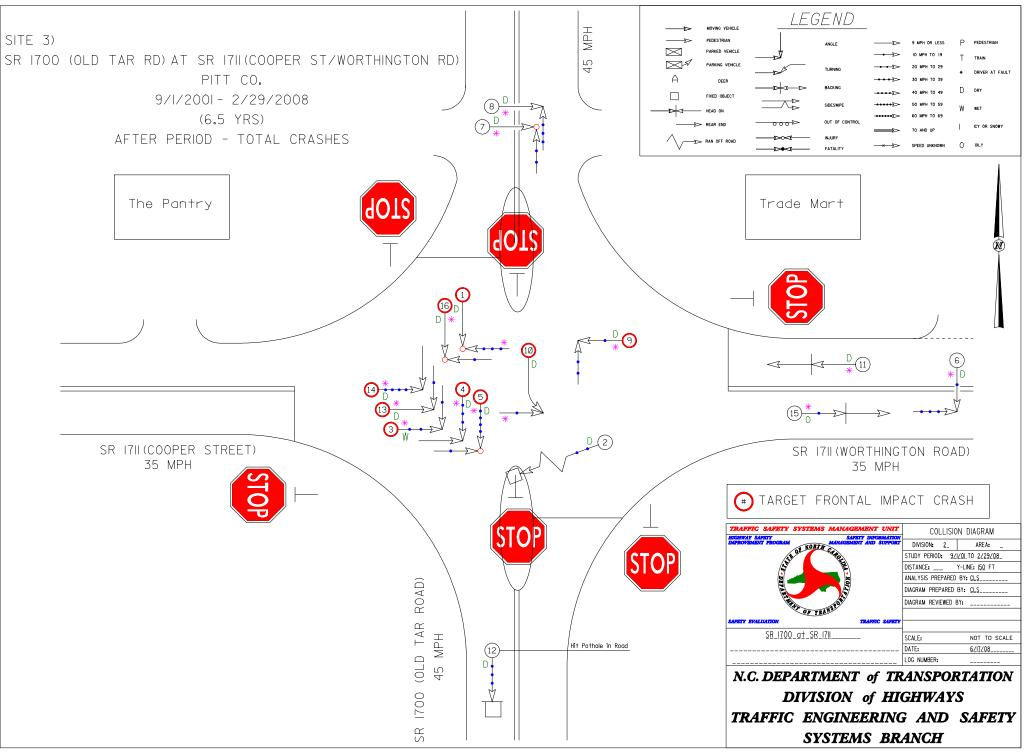


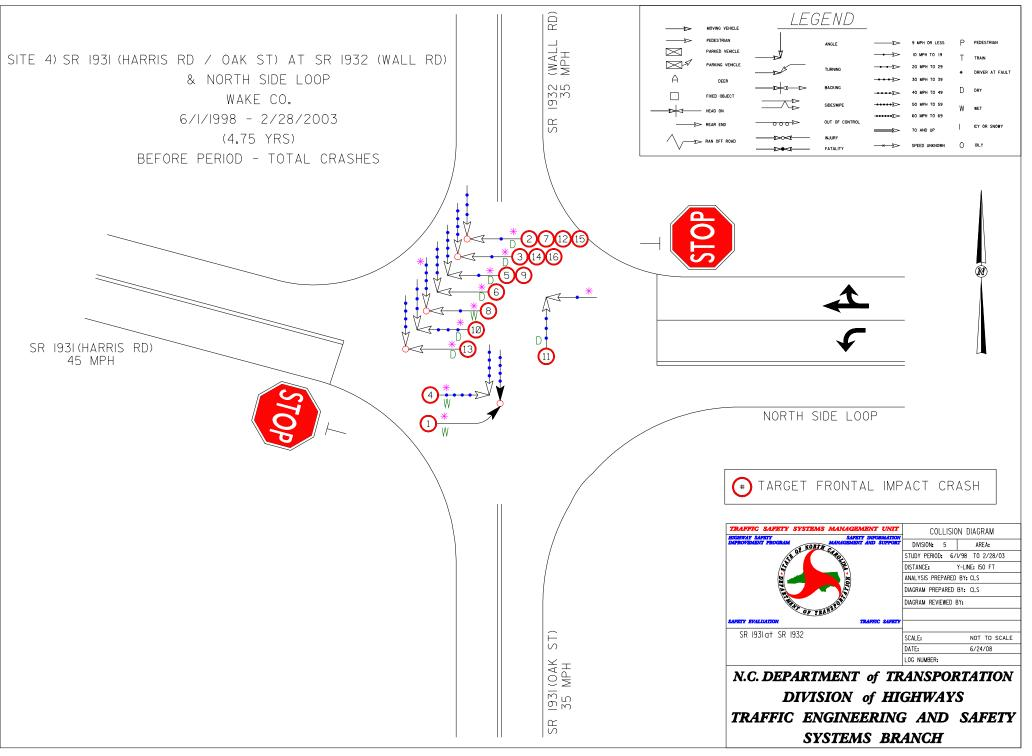


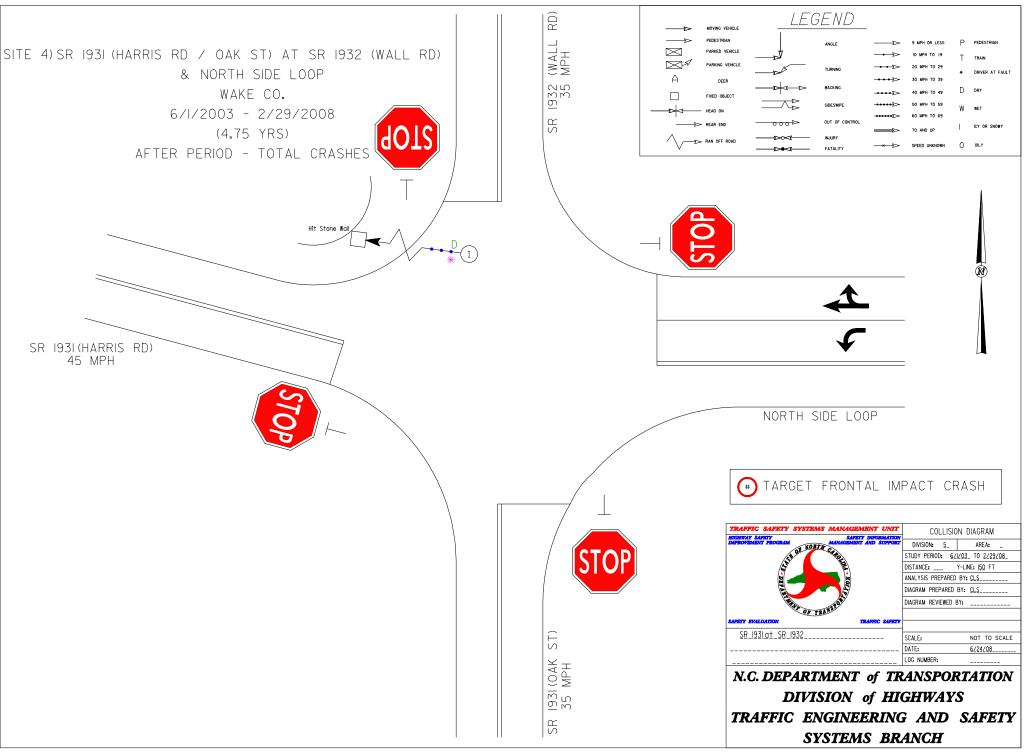


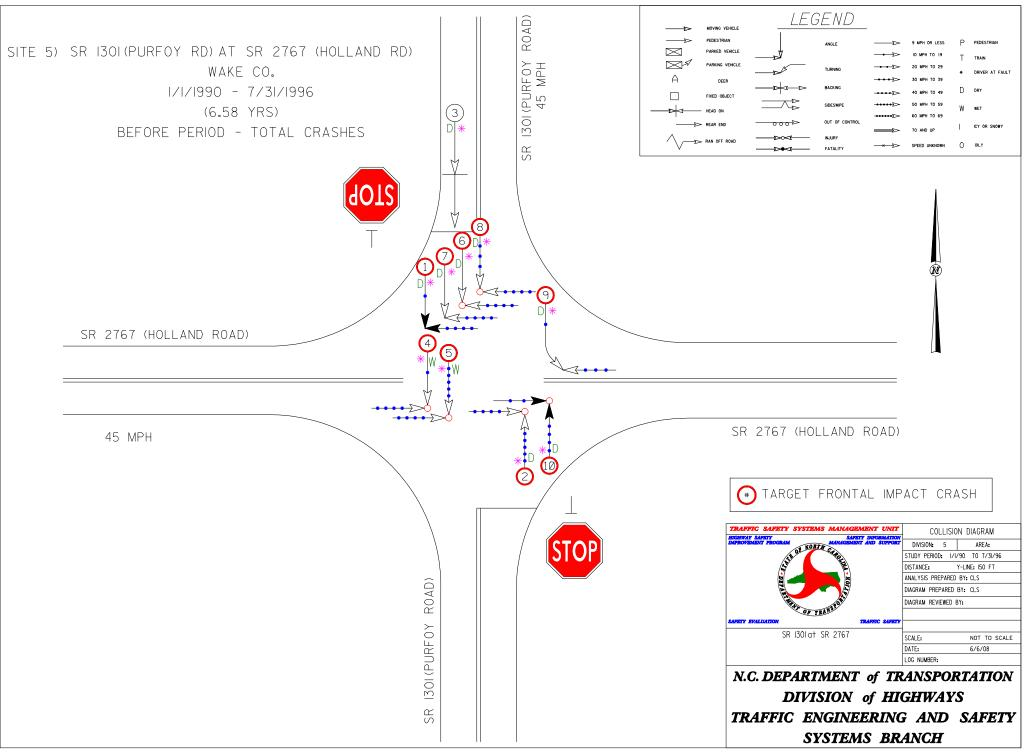


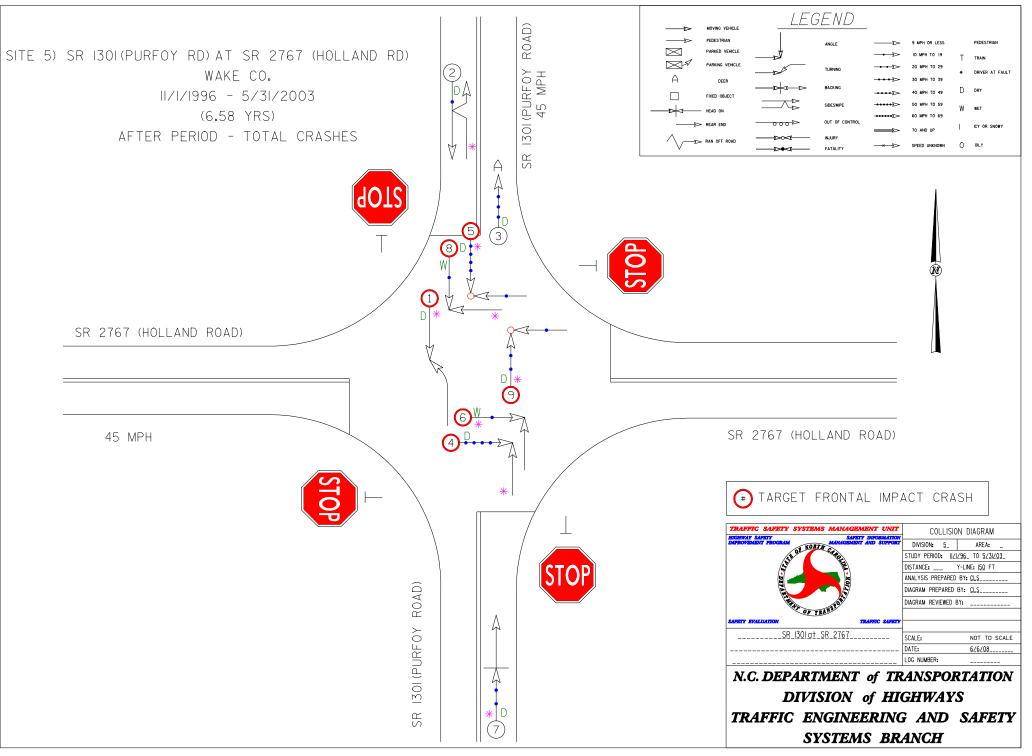


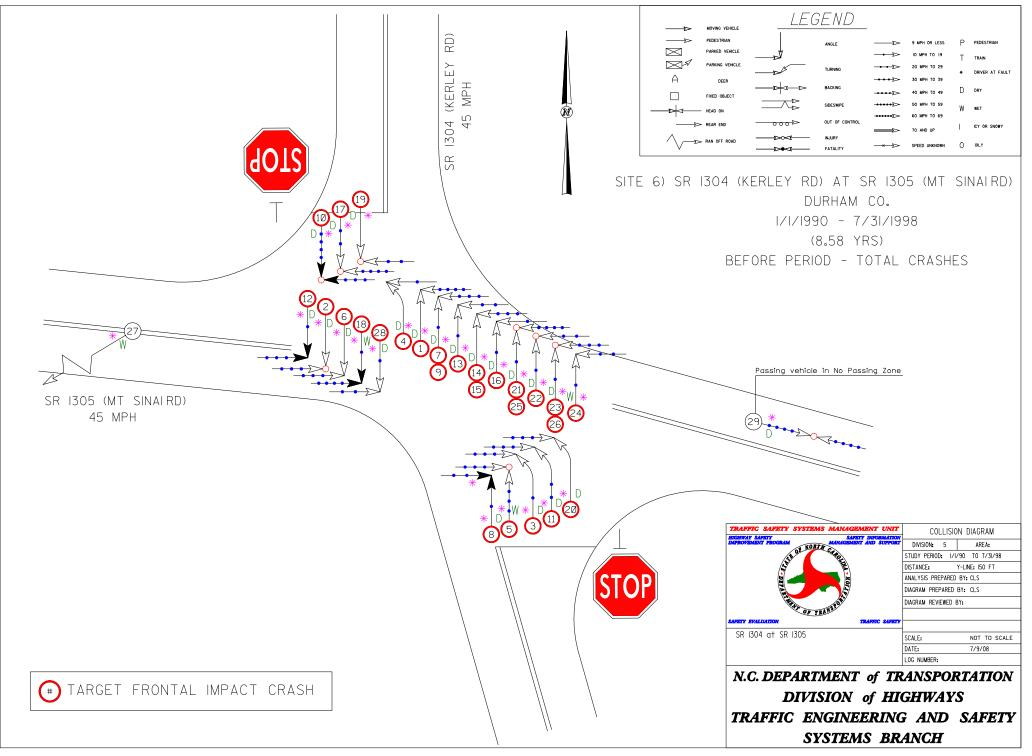


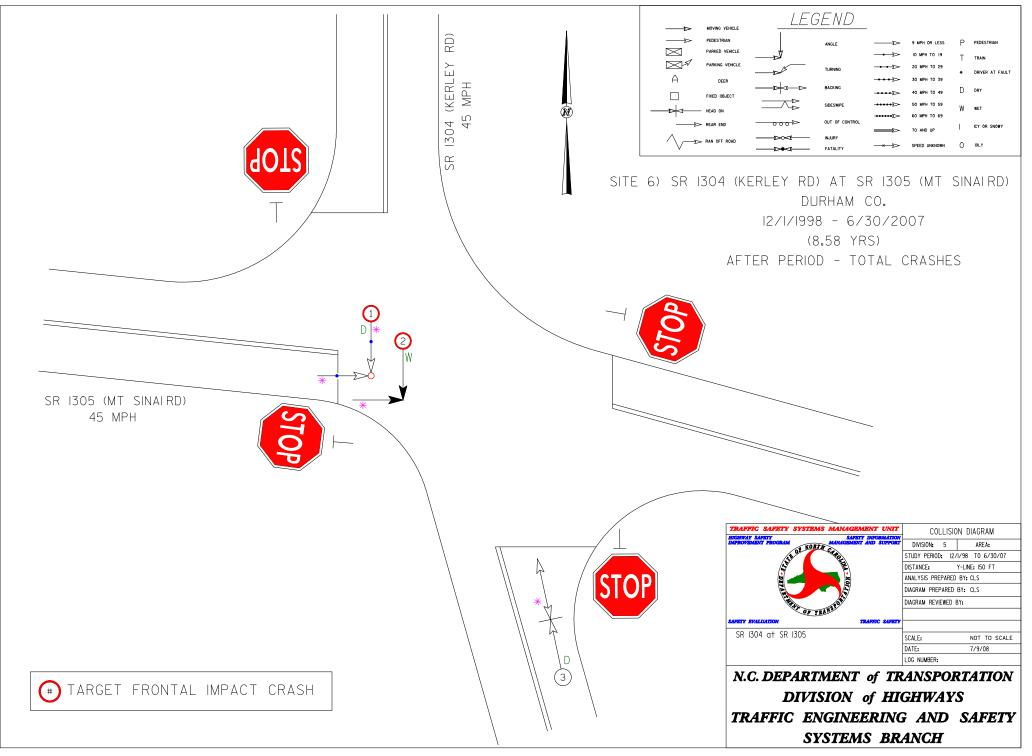


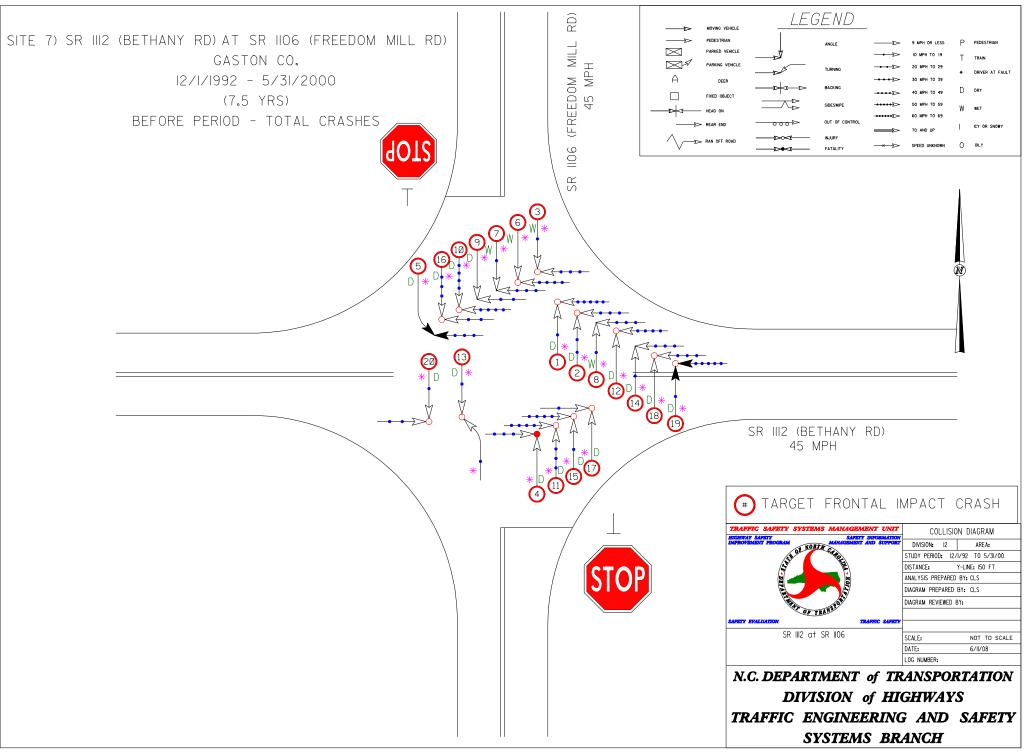


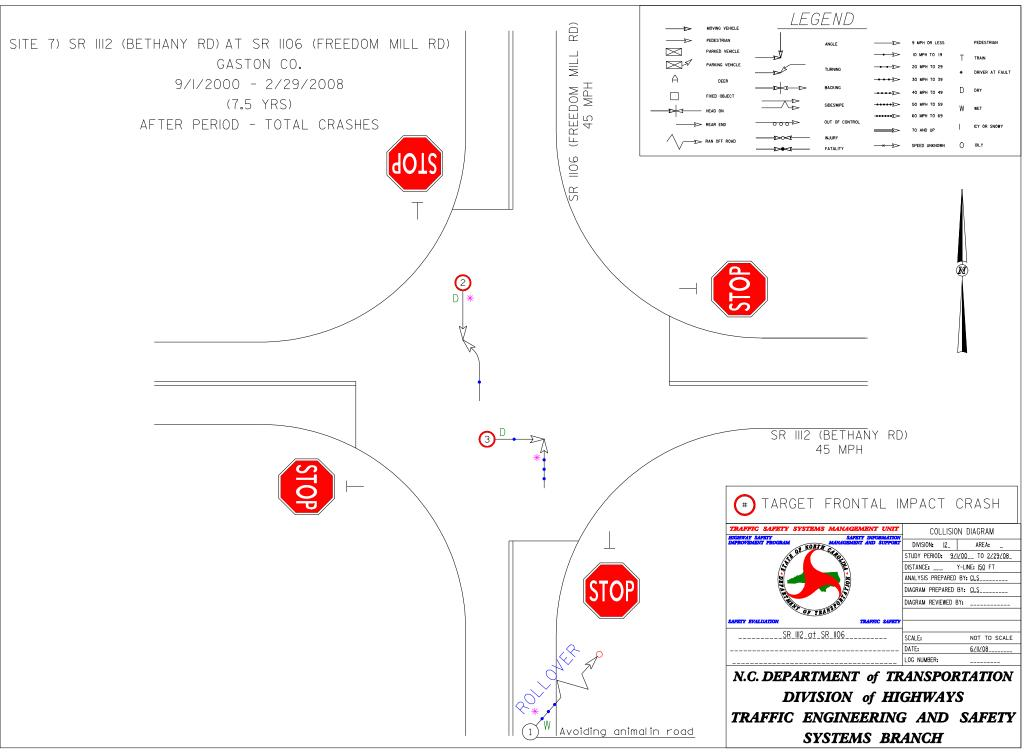


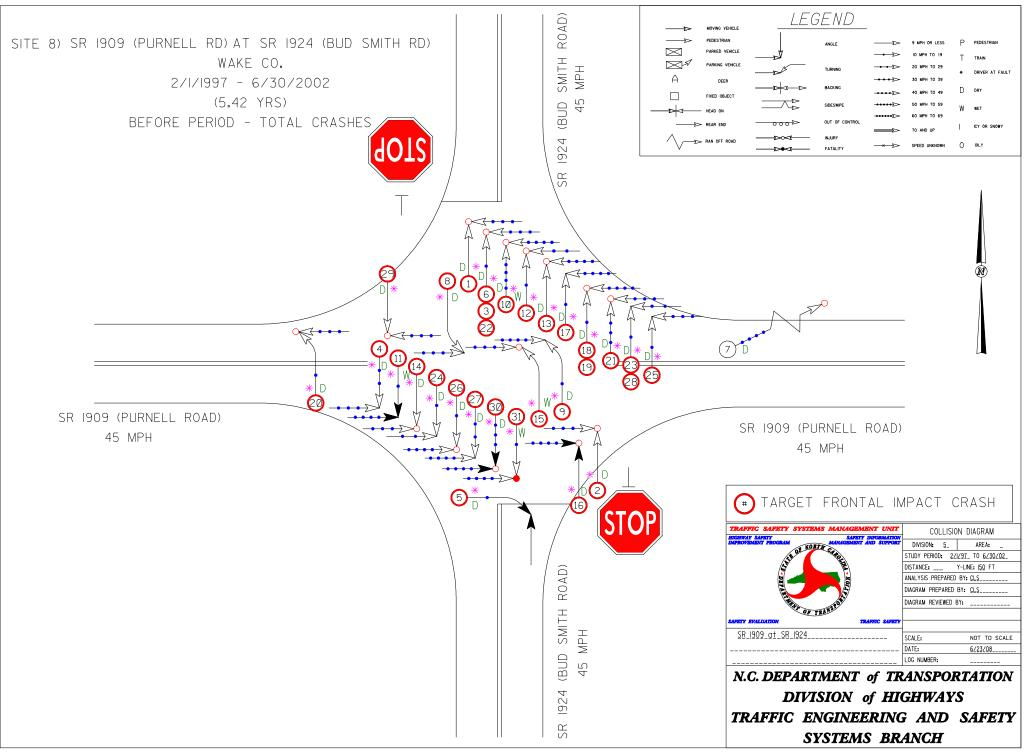


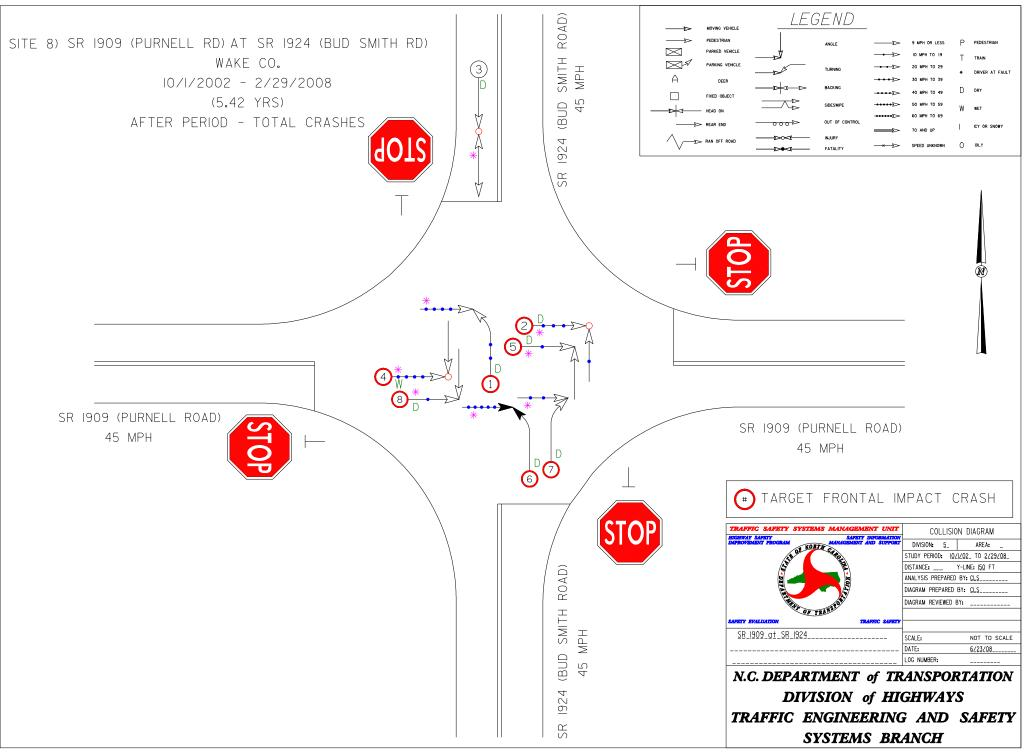


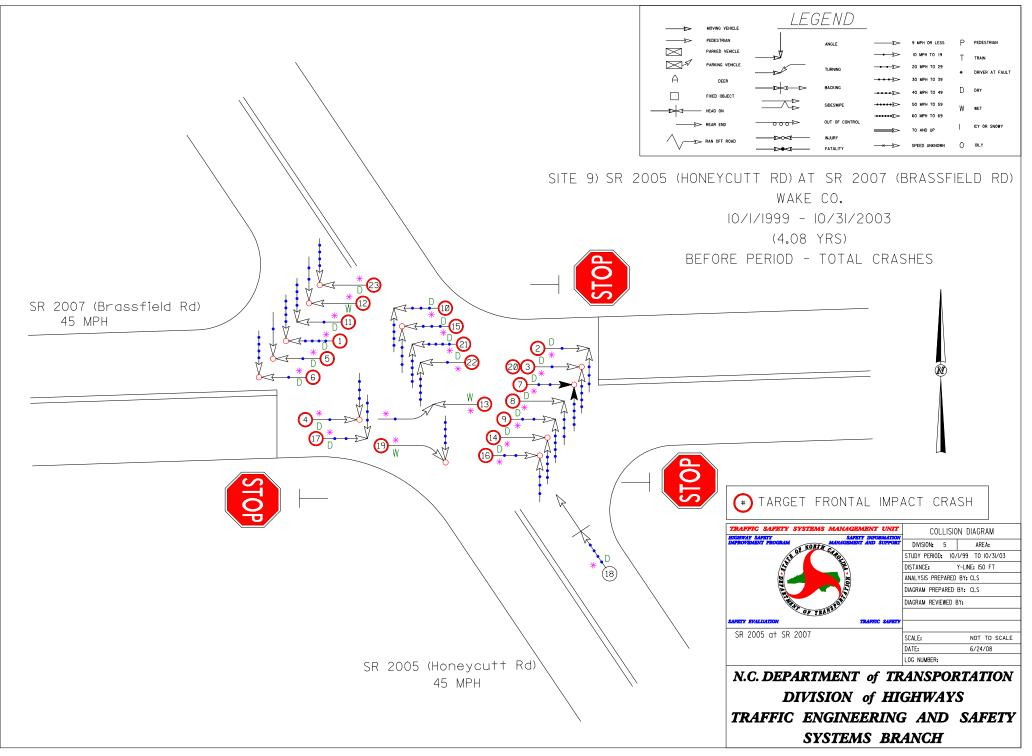


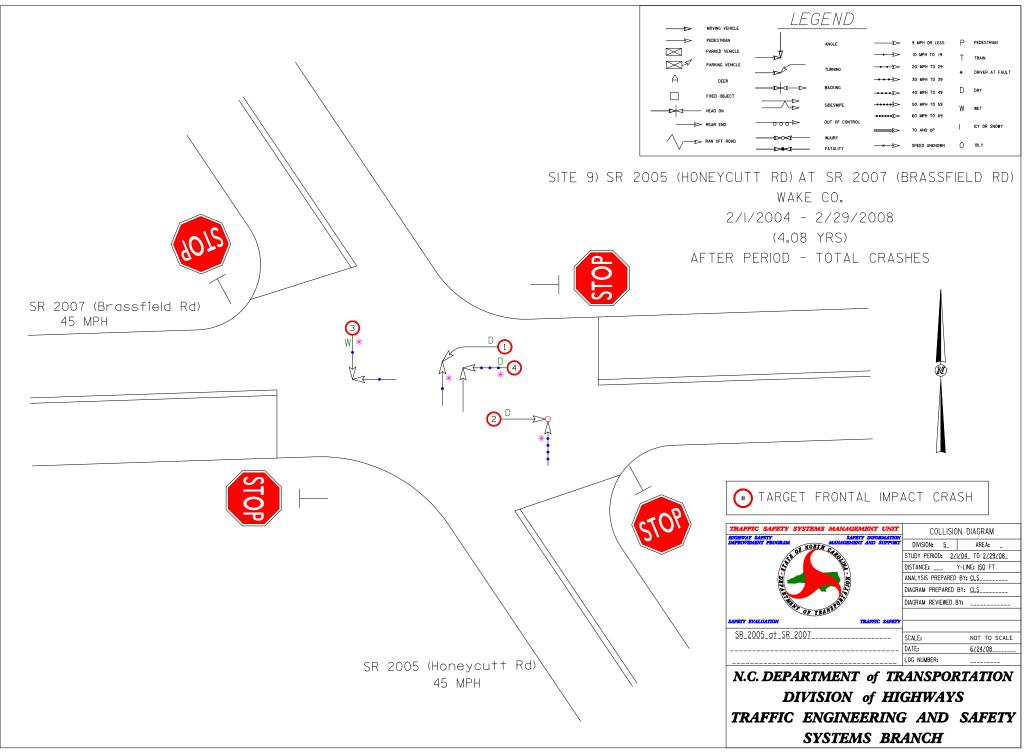


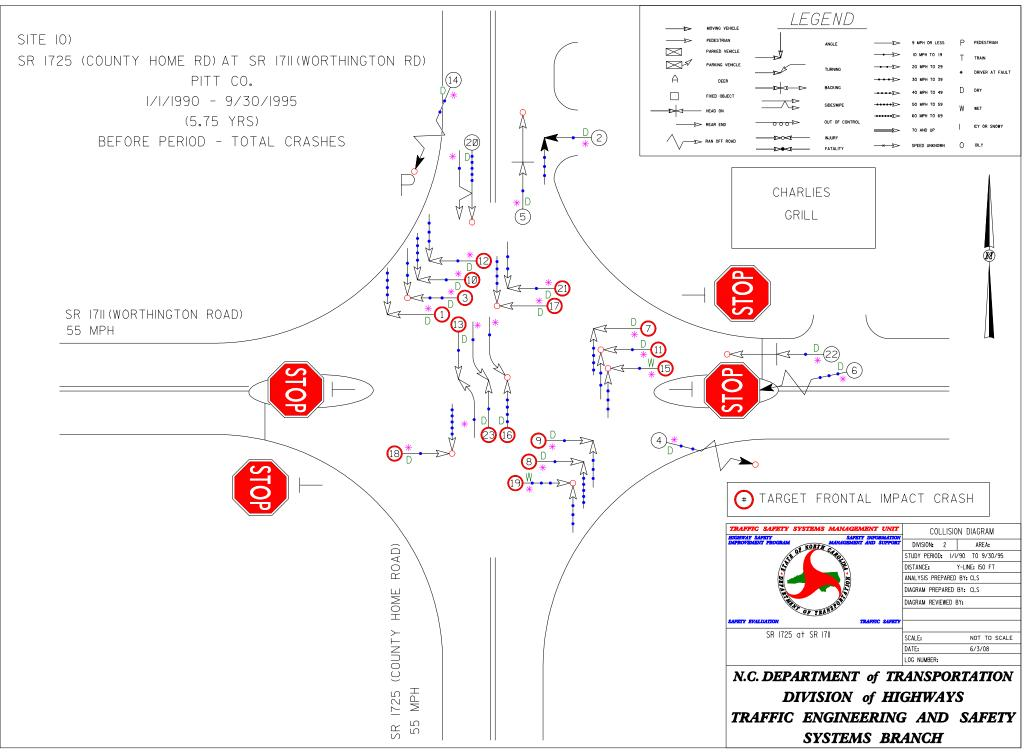


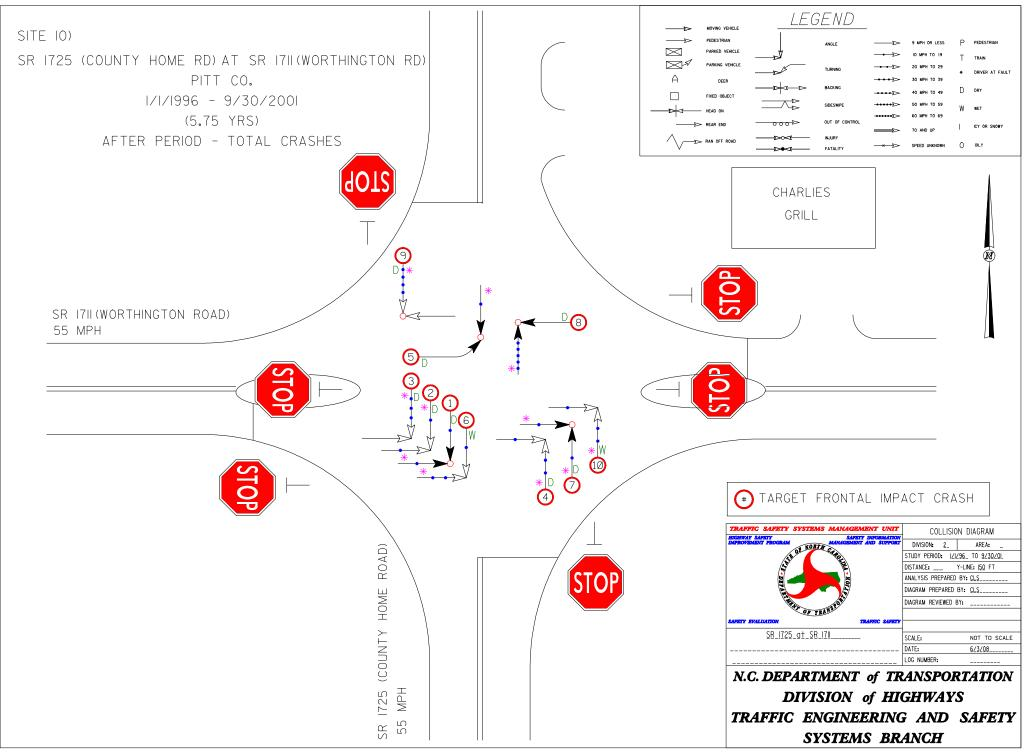


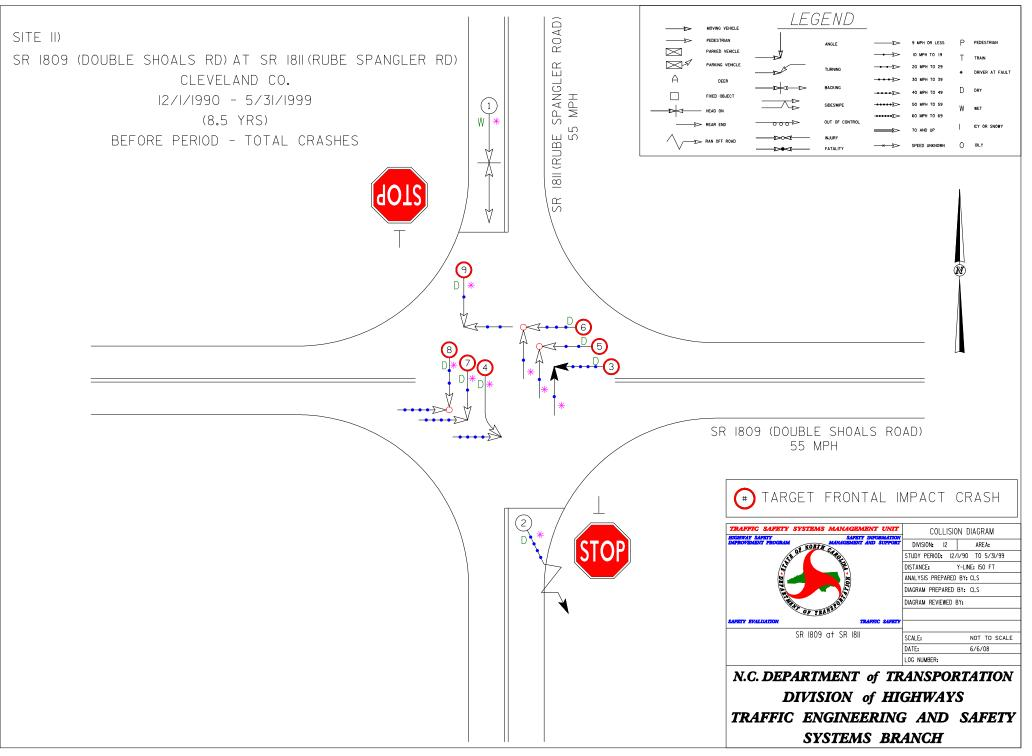


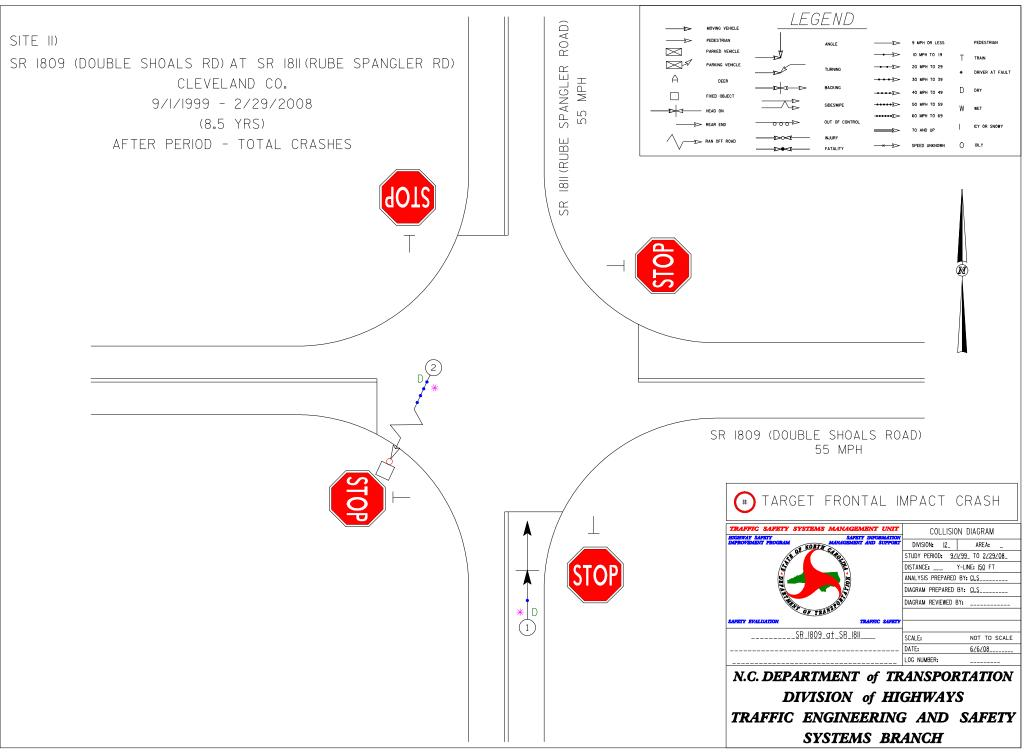


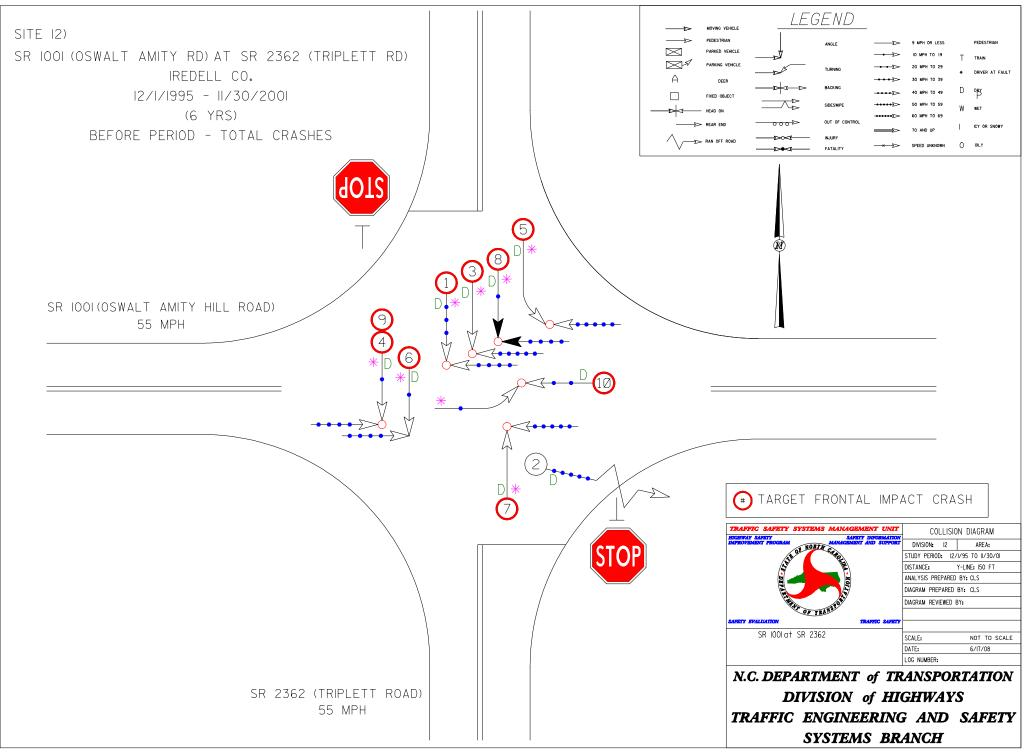


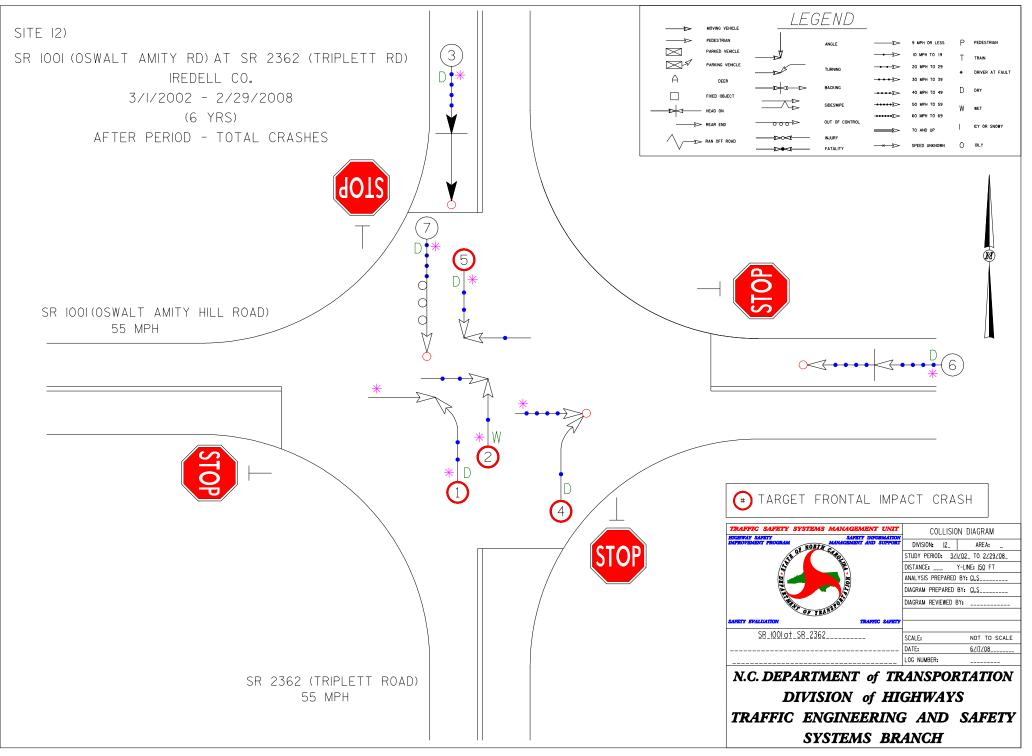












GROUP 2

