North Carolina Truck Parking Study

Phase II

Final Report

Volume 2. Appendices

prepared for North Carolina Department of Transportation

prepared by Cambridge Systematics, Inc. with

American Transportation Research Institute HNTB, Inc.

February 28, 2020

North Carolina Truck Parking Study— Phase II

Final Report

Volume 2. Appendices

prepared for North Carolina Department of Transportation

prepared by Cambridge Systematics, Inc.

date February 28, 2020

Table of Contents

Appendix A. I-95 TPAS Location Aerial Images		
Appendix	B. ATRI Speed and Truck Parking Cluster Images	B-1
B.1	Speed Maps	B-1
B.2	Truck Stop Cluster Maps	B-7
Appendix	C. New or Expanded Use of NCDOT Right-of-Way Aerial Images	C-1
C.1	I-26 Corridor Assessment	C-1
C.2	I-85 Corridor Assessment	C-7

List of Figures

Figure A.1	Northampton County Welcome Center Southbound	A-1
Figure A.2	Nash County Rest Area Northbound	A-2
Figure A.3	Nash County Rest Area Southbound	A-3
Figure A.4	Johnston County Rest Area Northbound	A-4
Figure A.5	Johnston County Rest Area Southbound	A-5
Figure A.6	Cumberland County Rest Area Northbound	A-6
Figure A.7	Cumberland County Rest Area Southbound	A-7
Figure A.8	Roberson County Welcome Center Northbound	A-8
Figure B.1	Truck Speeds February 13, 2019	B-1
Figure B.2	Truck Speeds February 22, 2019—7:00 p.m. to Midnight	B-2
Figure B.3	Truck Speeds Rockslide Area Detail February 22, 2019-7:00 p.m. to Midnight	B-3
Figure B.4	Truck Speeds February 23, 2019	B-4
Figure B.5	Truck Speeds, North Carolina Detail February 23, 2019	B-5
Figure B.6	Truck Speeds February 24, 2019	B-6
Figure B.7	Stopped Truck Clusters, North Carolina Detail February 13, 2019	B-7
Figure B.8	Stopped Truck Clusters, North Carolina Detail February 22, 2019	B-8
Figure B.9	Stopped Truck Clusters, North Carolina Detail February 23, 2019	B-9
Figure B.10	Stopped Truck Clusters, North Carolina Detail February 24, 2019	B-10
Figure B.11	Stopped Truck Clusters February 13, 2019	B-11
Figure B.12	Stopped Truck Clusters February 22, 2019	B-12
Figure B.13	Stopped Truck Clusters February 23, 2019	B-13
Figure B.14	Stopped Truck Clusters February 24, 2019	B-14
Figure B.15	Stopped Truck Clusters, Alternate Route Detail February 13, 2019	B-15
Figure B.16	Stopped Truck Clusters, Alternate Route Detail February 22, 2019	B-16
Figure B.17	Stopped Truck Clusters, Alternate Route Detail February 23, 2019	B-17
Figure B.18	Stopped Truck Clusters, Alternate Route Detail February 24, 2019	B-18
Figure B.19	Stopped Truck Clusters, Normal Operations (Western North Carolina) December 2018	B-19
Figure B.20	Stopped Truck Clusters, During Snowstorm (Western North Carolina) December 8 2018	
Figure B.21	Stopped Truck Clusters, During Snowstorm (Western North Carolina) December 9, 2018	B-21
Figure B.22	Stopped Truck Clusters, During Snowstorm (Western North Carolina) December 10, 2018	B-22
Figure B.23	Stopped Truck Clusters, Post Snowstorm (Western North Carolina) December 11, 2018	B-23
Figure B.24	Stopped Truck Clusters, Normal Operations (North of Charlotte) December 2018	B-24

Figure B.25	Stopped Truck Clusters, During Snowstorm (North of Charlotte) December 8, 2018 B-25
Figure B.26	Stopped Truck Clusters, During Snowstorm (North of Charlotte) December 9, 2018 B-26
Figure B.27	Stopped Truck Clusters, During Snowstorm (North of Charlotte) December 10, 2018 B-27
Figure B.28	Stopped Truck Clusters, Post Snowstorm (North of Charlotte) December 11, 2018 B-28
Figure B.29	Stopped Truck Clusters, Normal Operations (Fayetteville) December, 2018B-29
Figure B.30	Stopped Truck Clusters, During Snowstorm (Fayetteville) December 8, 2018B-30
Figure B.31	Stopped Truck Clusters, During Snowstorm (Fayetteville) December 9, 2018B-31
Figure B.32	Stopped Truck Clusters, During Snowstorm (Fayetteville) December 10, 2018B-32
Figure B.33	Stopped Truck Clusters, Post Snowstorm (Fayetteville) December 11, 2018 B-33
Figure B.34	Stopped Truck Clusters, Normal Operations (North of Raleigh) December, 2018B-34
Figure B.35	Stopped Truck Clusters, During Snowstorm (North of Raleigh) December 8, 2018 B-35
Figure B.36	Stopped Truck Clusters, During Snowstorm (North of Raleigh) December 9, 2018 B-36
Figure B.37	Stopped Truck Clusters, During Snowstorm (North of Raleigh) December 10, 2018 B-37
Figure B.38	Stopped Truck Clusters, Post Snowstorm (North of Raleigh) December 11, 2018B-38
Figure C.1	I-26 EB Welcome Center Madison CountyC-1
Figure C.2	I-26 WB Scenic Overlook Madison CountyC-2
Figure C.3	I-26 at SR 2207 N Buncombe School Rd, Buncombe CountyC-2
Figure C.4	I-26 at NC 251 Broadway Street, Buncombe CountyC-3
Figure C.5	I-26 at NC 191 Brevard Rd/SR 3651 (Shelburne Rd), Buncombe CountyC-3
Figure C.6	I-26 at NC 191 Brevard Rd, Buncombe CountyC-4
Figure C.7	I-26 at Weigh Station Henderson CountyC-4
Figure C.8	DOT Storage Yard Henderson CountyC-5
Figure C.9	I-26 at SR 1142 Holbert Cove Rd, Polk CountyC-5
Figure C.10	I-26 WB Welcome Center Polk CountyC-6
Figure C.11	I-85 SB Welcome Center Warren CountyC-7
Figure C.12	I-85 at SR 1210 Oine Rd, Warren CountyC-7
Figure C.13	I-85 at U.S. 1/158 Flemingtown Rd, Vance CountyC-8
Figure C.14	I-85 at SR 1319 Satterwhite Point Rd, Vance CountyC-8
Figure C.15	I-85 at SR 1126 Poplar Creek Rd, Vance CountyC-9
Figure C.16	I-85 at Granville Rest Area Granville CountyC-9
Figure C.17	I-85 at SR 1103 Gate #2 Road, Granville CountyC-10
Figure C.18	I-85 at SR 1637 Redwood Rd, Durham CountyC-10
Figure C.19	I-85 at NC 86 Orange CountyC-11
Figure C.20	I-85 Weigh Station Orange County Orange CountyC-11
Figure C.21	I-85 at SR 1114 Buckhorn Rd, Orange CountyC-12
Figure C.22	I-85 Alamance Rest Area Alamance CountyC-12
Figure C.23	I-85 at SR 3056 Rock Creek Dairy Rd, Guilford CountyC-13

Figure C.24	I-85 at SR 1005 Alamance Church Rd, Guilford County	C-13
Figure C.25	I-85 at SR 1547 Finch Farm Rd, Randolph County	C-14
Figure C.26	I-85 at SR 2085 Lake Rd, Davidson County	C-14
Figure C.27	I-85 SB Davidson Rest Area Davidson County	C-15
Figure C.28	I-85 NB Davidson Rest Area Davidson County	C-15
Figure C.29	I-85 at NC 8 Cotton Grove Rd, Davidson County	C-16
Figure C.30	I-85 at NC 47 Hargrave Rd, Davidson County	C-16
Figure C.31	I-85 at SR 3159 Belmont Rd, Davidson County	C-17
Figure C.32	I-85 at SR 2120 Long Ferry Rd, Rowan County	C-17
Figure C.33	I-85 at SR 1500 Webb Rd, Rowan County	C-18
Figure C.34	I-85 at Old Beatty Ford Rd Relocation Rowan County	C-18
Figure C.35	I-85 at SR 2126 Copperfield Blvd, Cabarrus County	C-19
Figure C.36	I-85 SB Cabarrus Rest Area Cabarrus County	C-19
Figure C.37	I-85 NB Cabarrus Rest Area Cabarrus County	C-20
Figure C.38	I-85 Weigh Station Mecklenburg County Mecklenburg County	C-20
Figure C.39	I-85 NB Weigh Station Gaston County Gaston County	C-21
Figure C.40	I-85 at NC 161 York Rd, Cleveland County	C-21
Figure C.41	I-85 SB North of SR 2305 Dixon School Rd, Cleveland County	C-22
Figure C.42	I-85 NB Welcome Center Cleveland County	C-22
Figure C.43	I-85 at NC 216 Battleground Rd, Cleveland County	C-23

Appendix A. I-95 TPAS Location Aerial Images

Figure A.1 Northampton County Welcome Center Southbound




Figure A.2 Nash County Rest Area Northbound



Figure A.3 Nash County Rest Area

Southbound



Figure A.4 Johnston County Rest Area Northbound



Figure A.5 Johnston County Rest Area Southbound



Figure A.6 Cumberland County Rest Area Northbound



Figure A.7 Cumberland County Rest Area Southbound

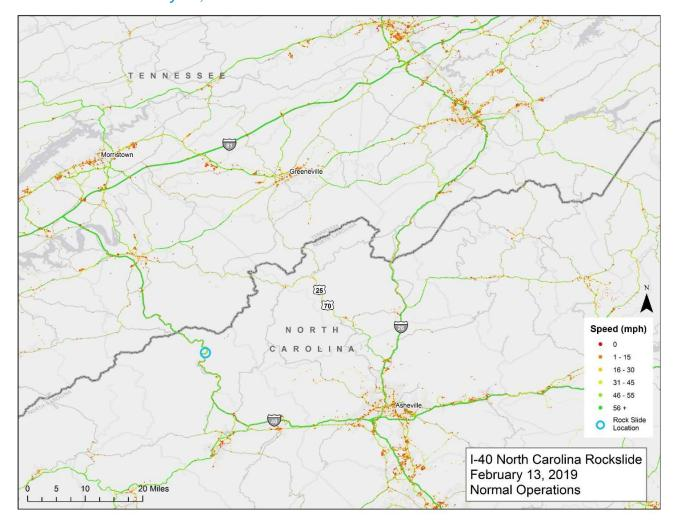


Figure A.8 Roberson County Welcome Center Northbound



Appendix B. ATRI Speed and Truck Parking Cluster Images

- B.1 Speed Maps
- Figure B.1 Truck Speeds February 13, 2019



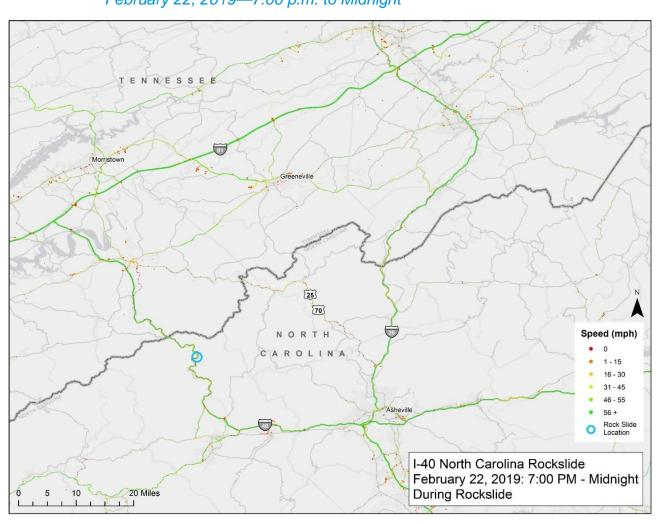


Figure B.2 Truck Speeds February 22, 2019—7:00 p.m. to Midnight

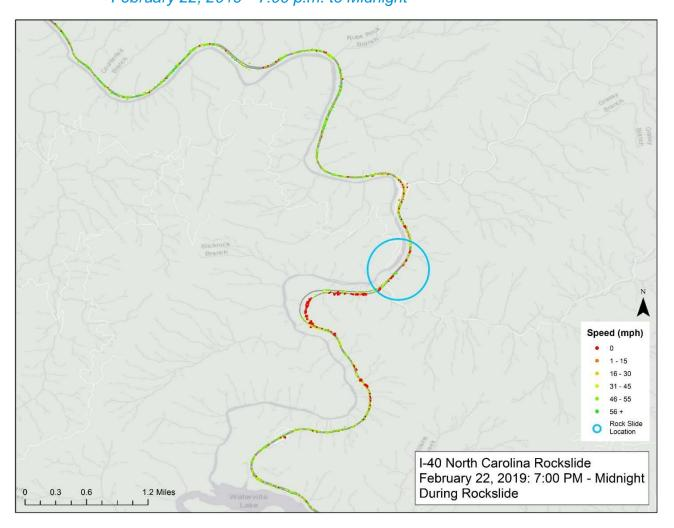
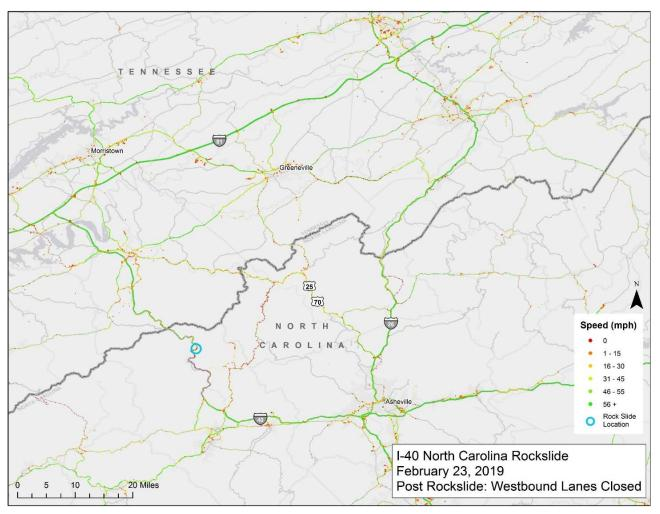


Figure B.3 Truck Speeds Rockslide Area Detail February 22, 2019—7:00 p.m. to Midnight

Figure B.4Truck SpeedsFebruary 23, 2019



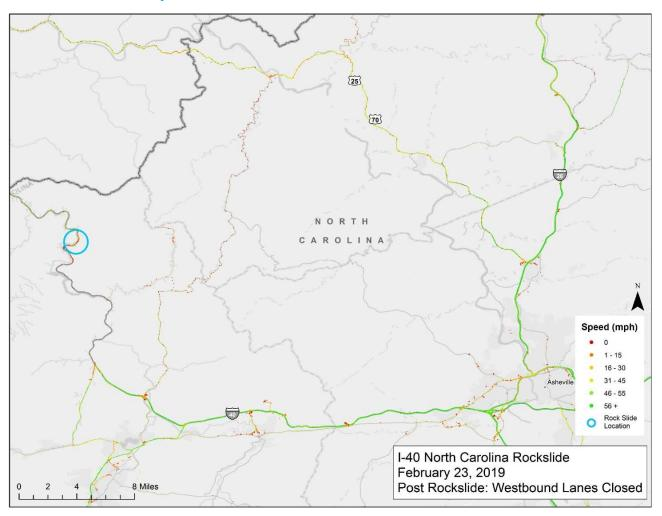
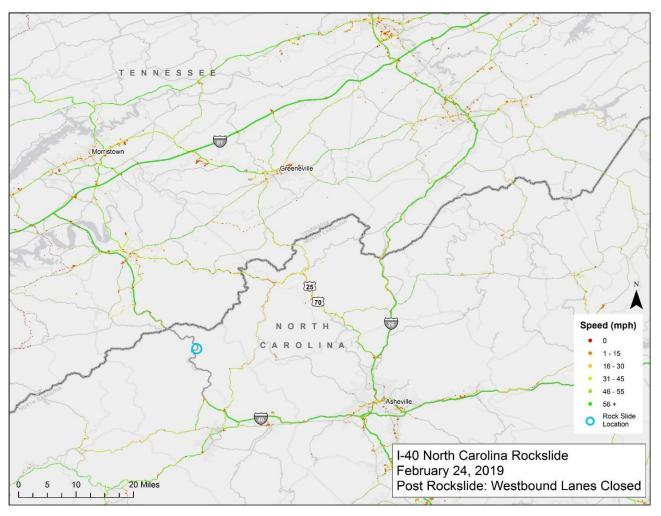


Figure B.5 Truck Speeds, North Carolina Detail February 23, 2019

Figure B.6Truck SpeedsFebruary 24, 2019



B.2 Truck Stop Cluster Maps

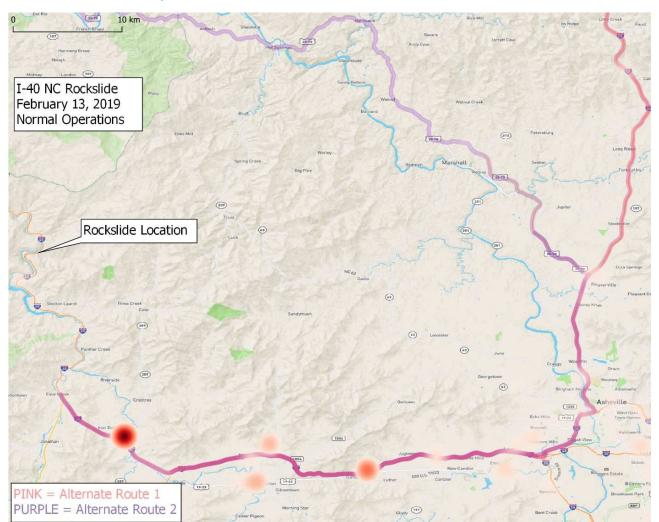
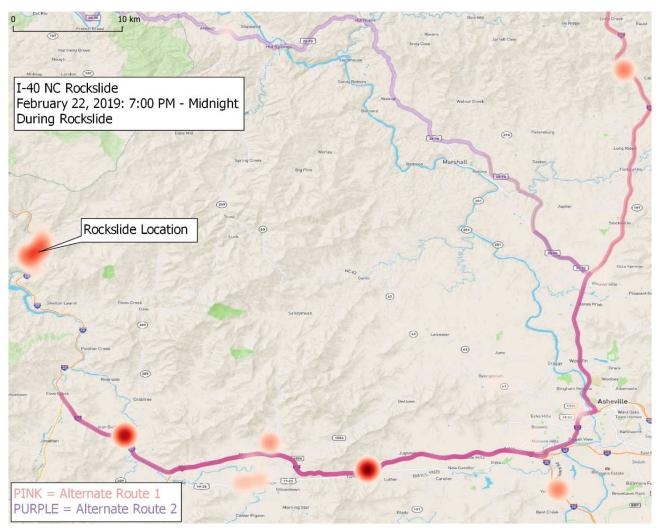


Figure B.7 Stopped Truck Clusters, North Carolina Detail February 13, 2019

Figure B.8 Stopped Truck Clusters, North Carolina Detail February 22, 2019



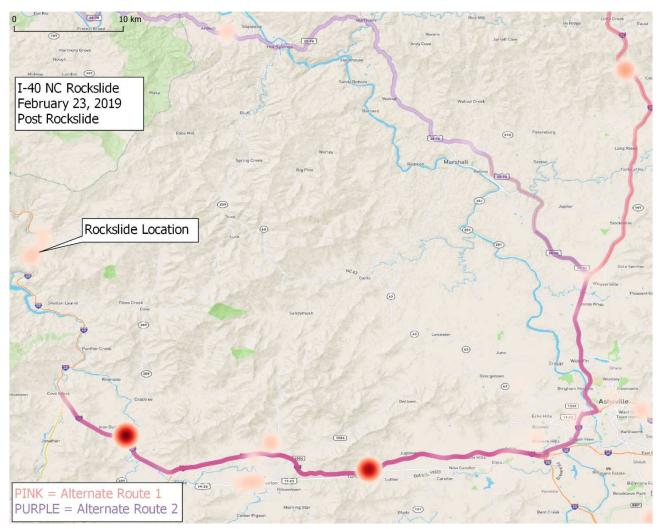


Figure B.9 Stopped Truck Clusters, North Carolina Detail February 23, 2019

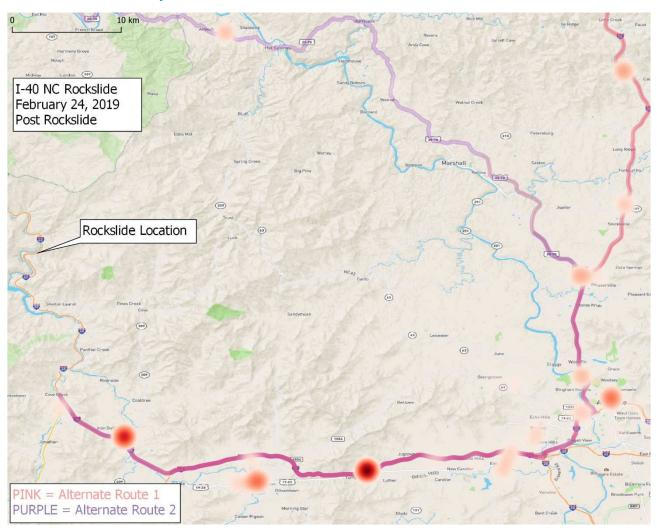


Figure B.10 Stopped Truck Clusters, North Carolina Detail February 24, 2019

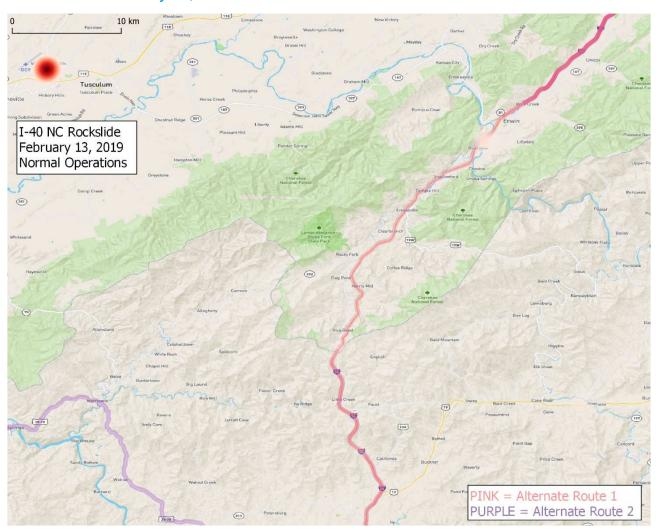
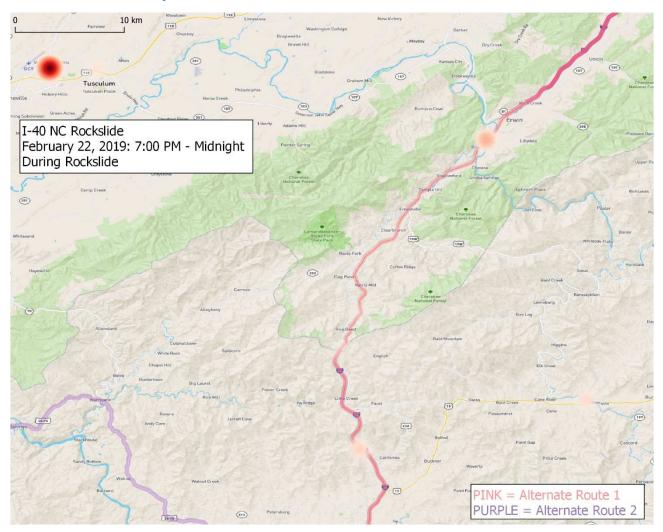


Figure B.11 Stopped Truck Clusters February 13, 2019

Figure B.12 Stopped Truck Clusters February 22, 2019



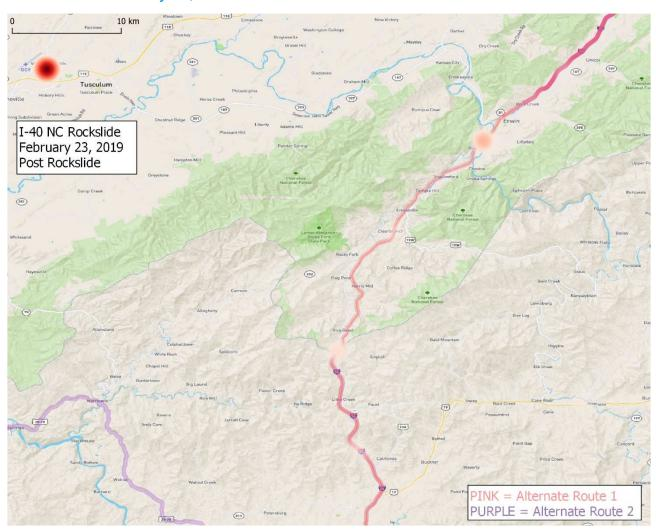
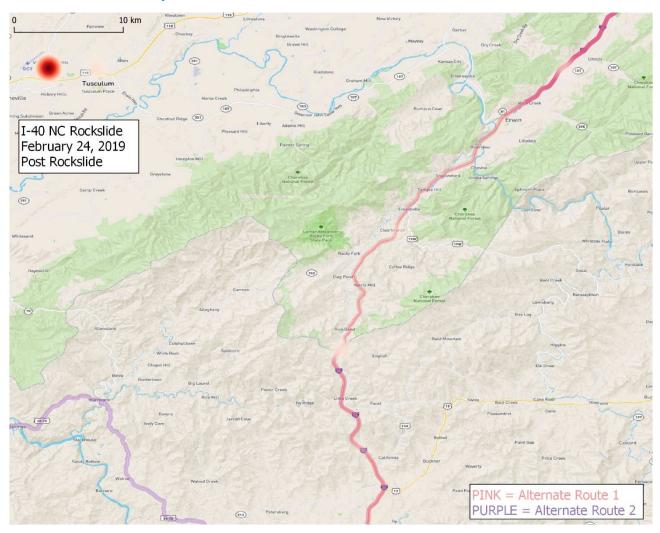


Figure B.13 Stopped Truck Clusters February 23, 2019

Figure B.14 Stopped Truck Clusters February 24, 2019



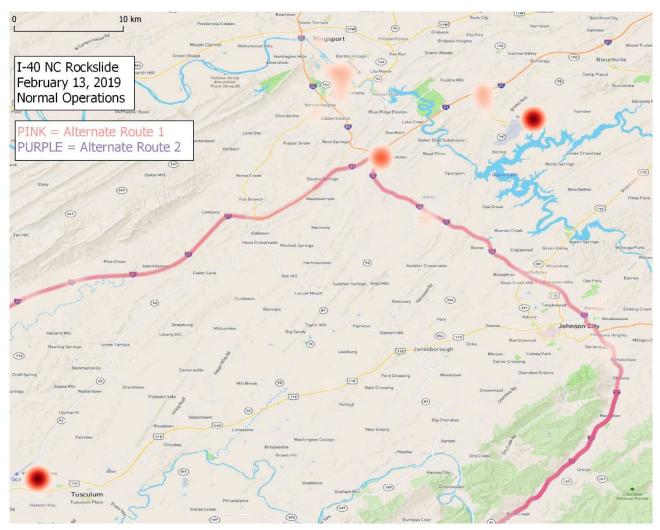
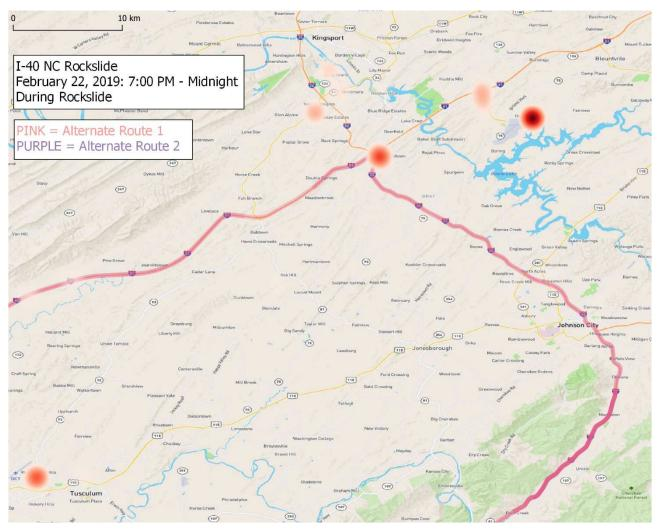


Figure B.15 Stopped Truck Clusters, Alternate Route Detail February 13, 2019

Figure B.16 Stopped Truck Clusters, Alternate Route Detail February 22, 2019



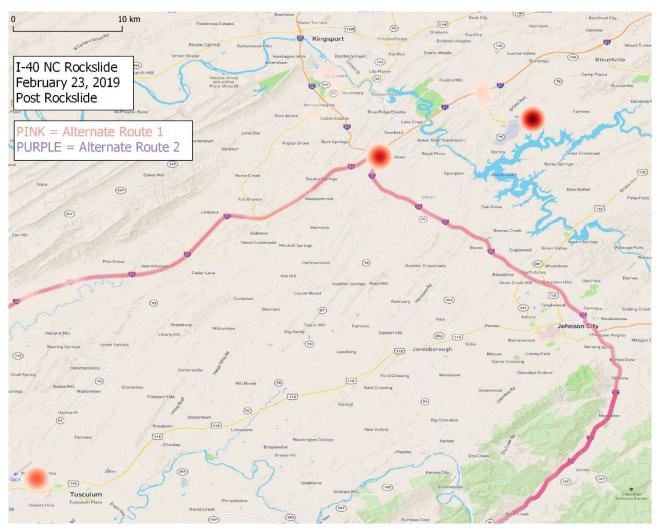


Figure B.17 Stopped Truck Clusters, Alternate Route Detail February 23, 2019

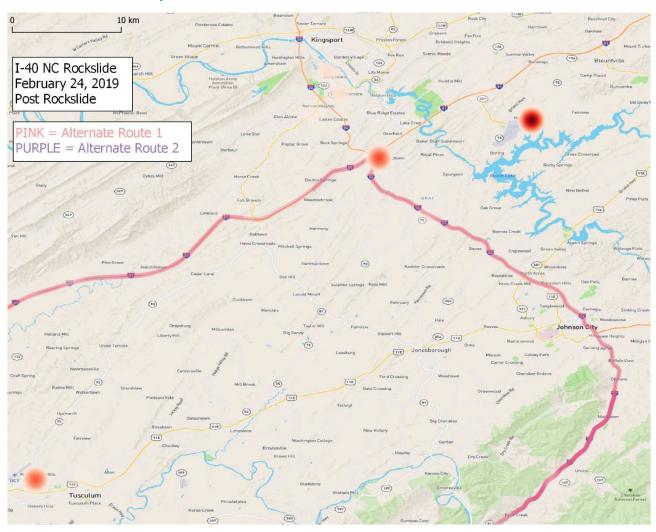


Figure B.18 Stopped Truck Clusters, Alternate Route Detail February 24, 2019

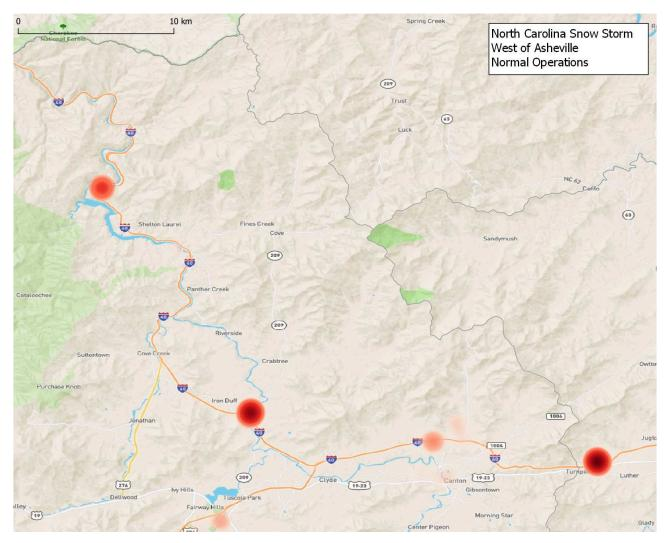


Figure B.19 Stopped Truck Clusters, Normal Operations (Western North Carolina) December 2018

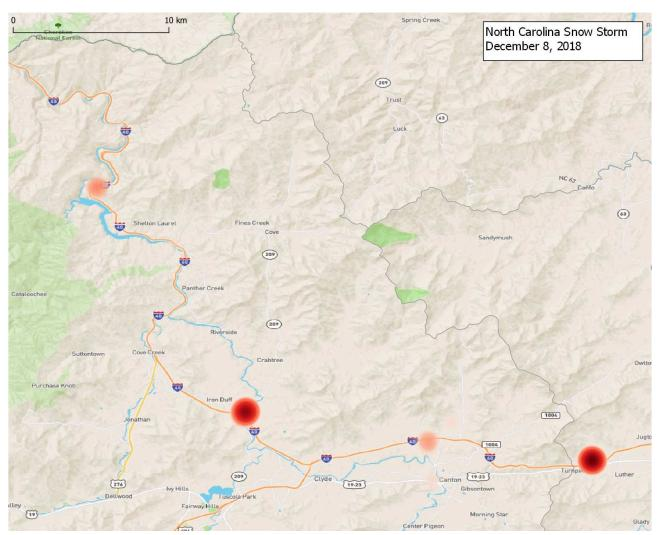


Figure B.20 Stopped Truck Clusters, During Snowstorm (Western North Carolina) December 8 2018

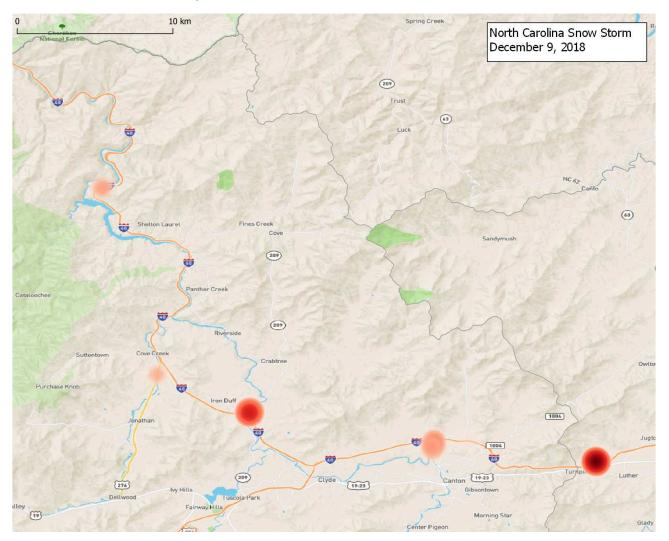


Figure B.21 Stopped Truck Clusters, During Snowstorm (Western North Carolina) December 9, 2018

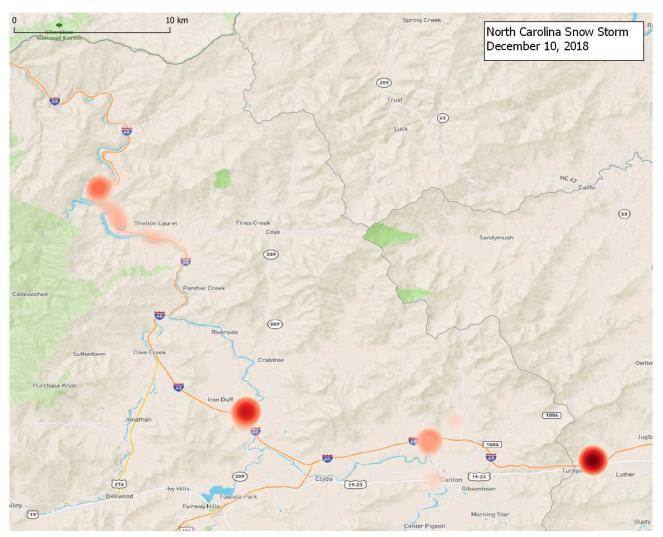


Figure B.22 Stopped Truck Clusters, During Snowstorm (Western North Carolina) December 10, 2018

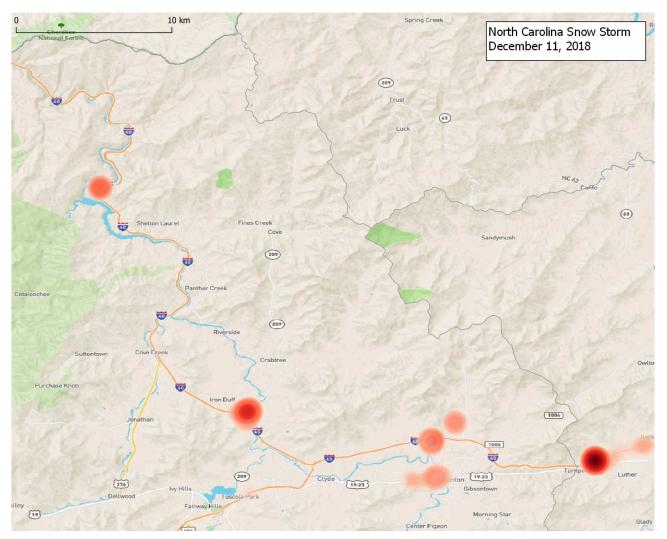


Figure B.23 Stopped Truck Clusters, Post Snowstorm (Western North Carolina) December 11, 2018

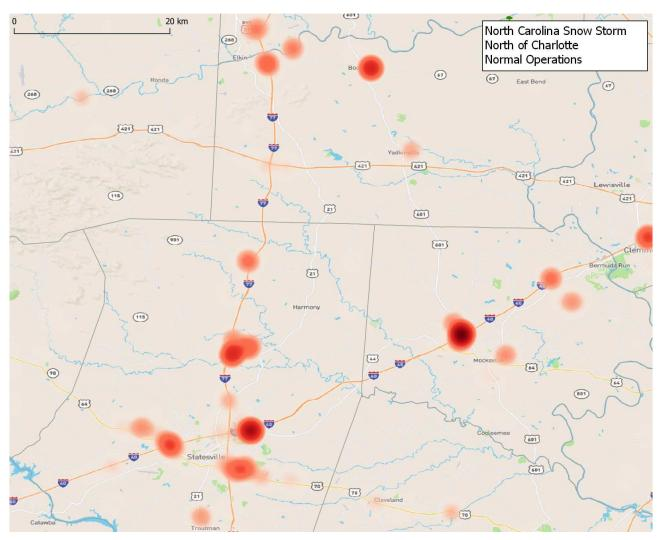


Figure B.24 Stopped Truck Clusters, Normal Operations (North of Charlotte) December 2018

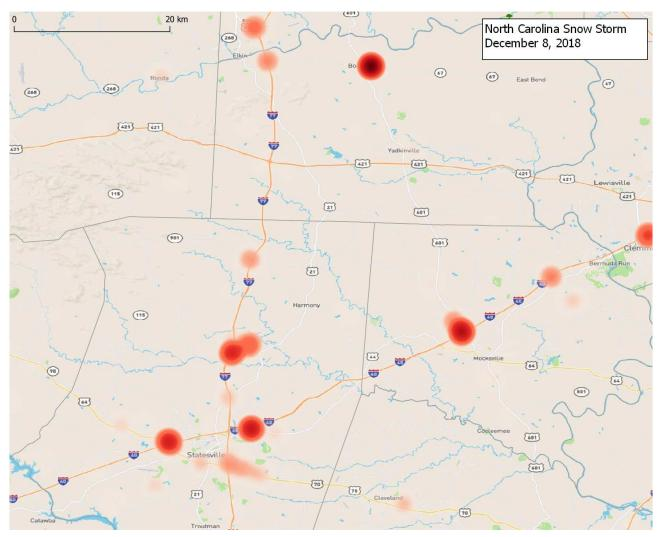


Figure B.25 Stopped Truck Clusters, During Snowstorm (North of Charlotte) December 8, 2018

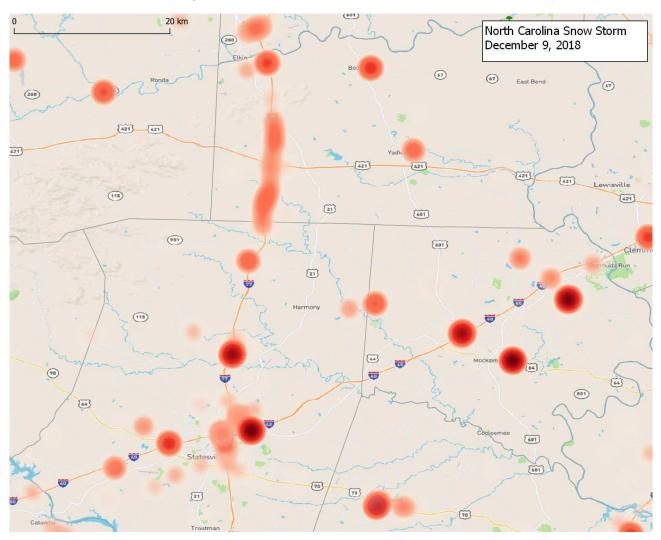


Figure B.26 Stopped Truck Clusters, During Snowstorm (North of Charlotte) December 9, 2018

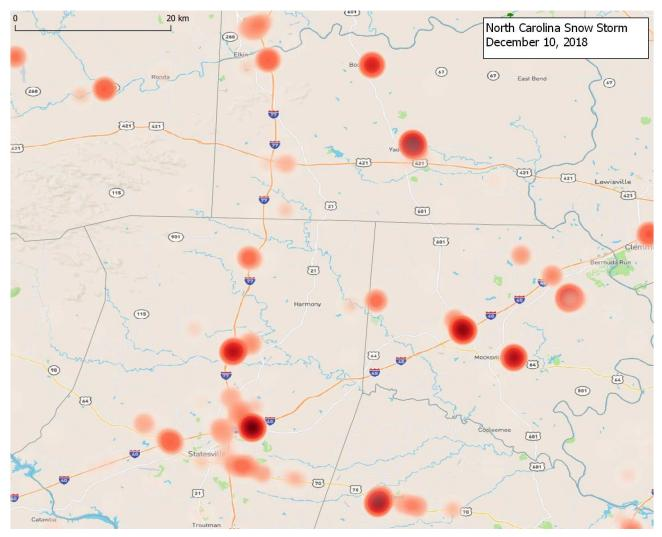


Figure B.27 Stopped Truck Clusters, During Snowstorm (North of Charlotte) December 10, 2018

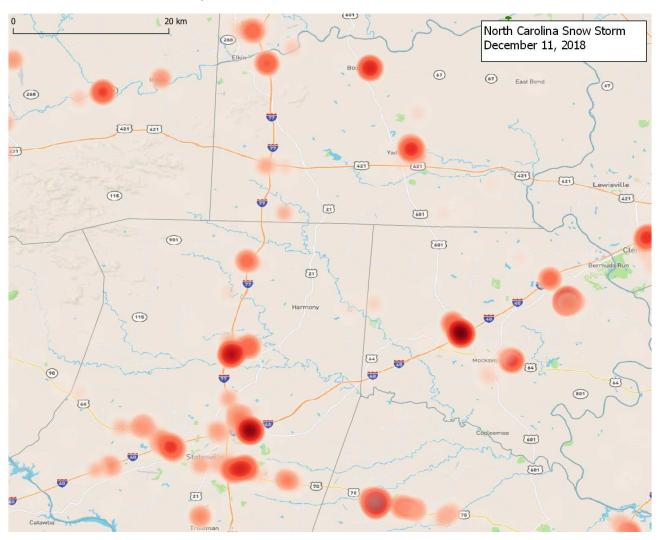


Figure B.28 Stopped Truck Clusters, Post Snowstorm (North of Charlotte) December 11, 2018

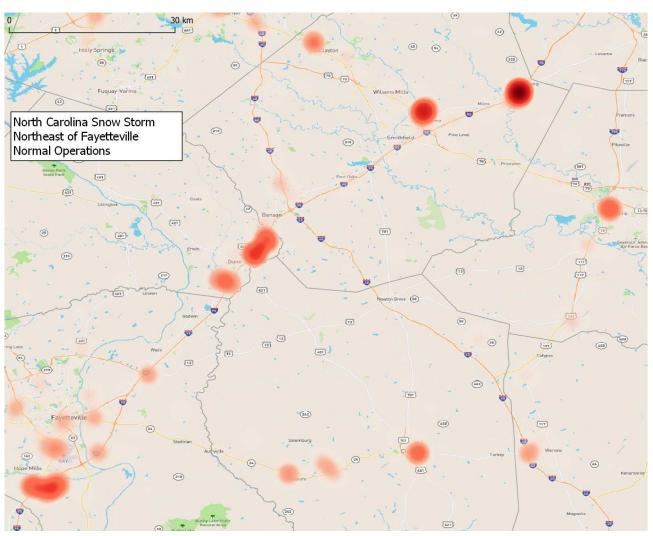


Figure B.29 Stopped Truck Clusters, Normal Operations (Fayetteville) December, 2018

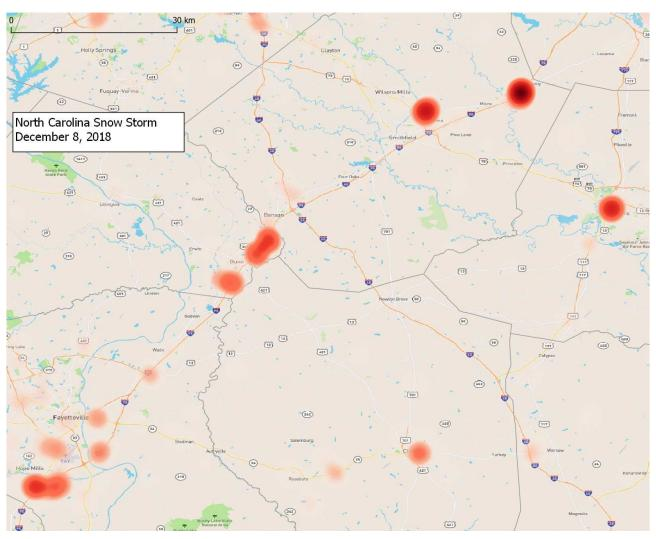


Figure B.30 Stopped Truck Clusters, During Snowstorm (Fayetteville) December 8, 2018

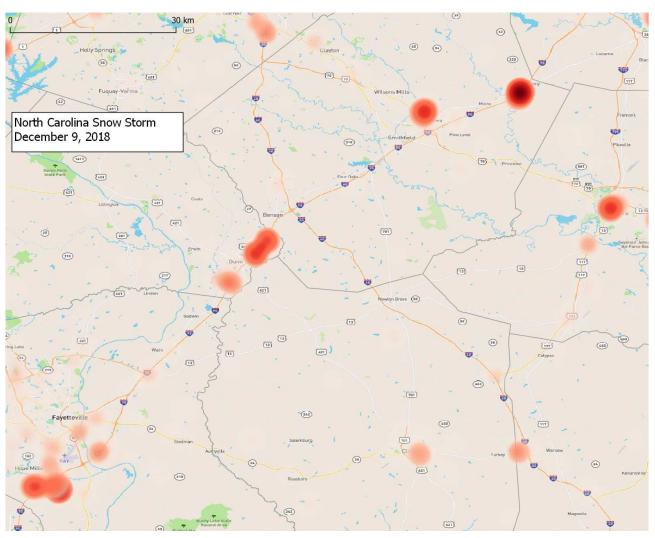


Figure B.31 Stopped Truck Clusters, During Snowstorm (Fayetteville) December 9, 2018

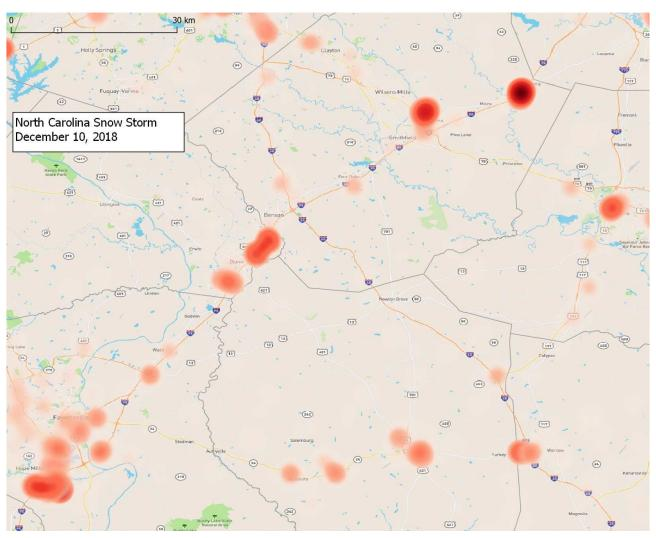


Figure B.32 Stopped Truck Clusters, During Snowstorm (Fayetteville) December 10, 2018

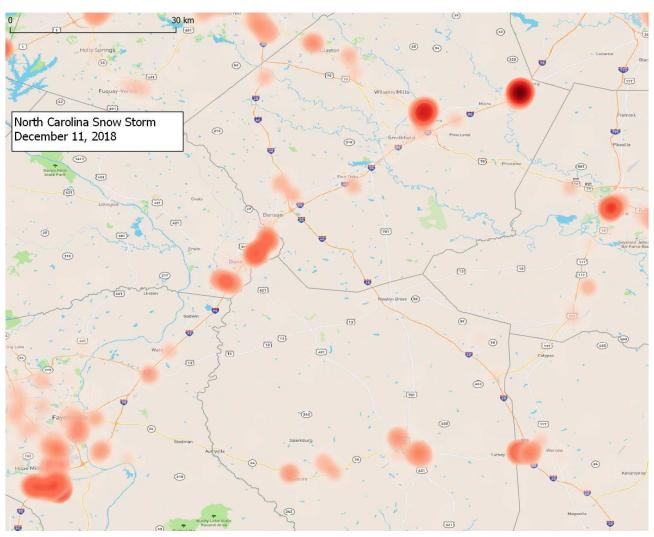


Figure B.33 Stopped Truck Clusters, Post Snowstorm (Fayetteville) December 11, 2018

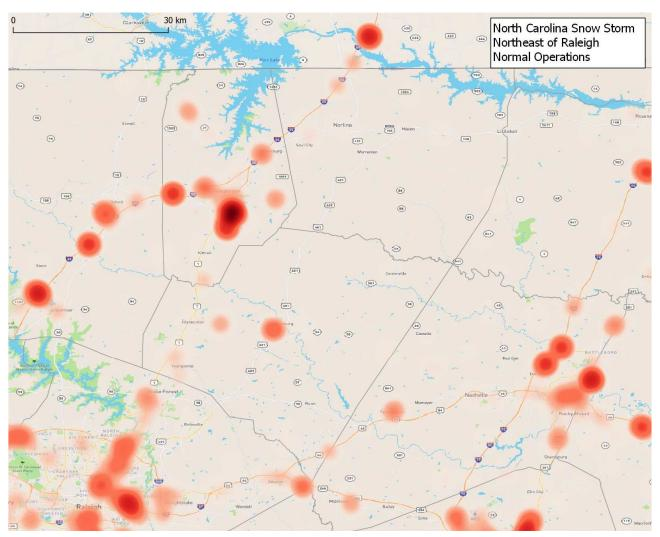


Figure B.34 Stopped Truck Clusters, Normal Operations (North of Raleigh) December, 2018

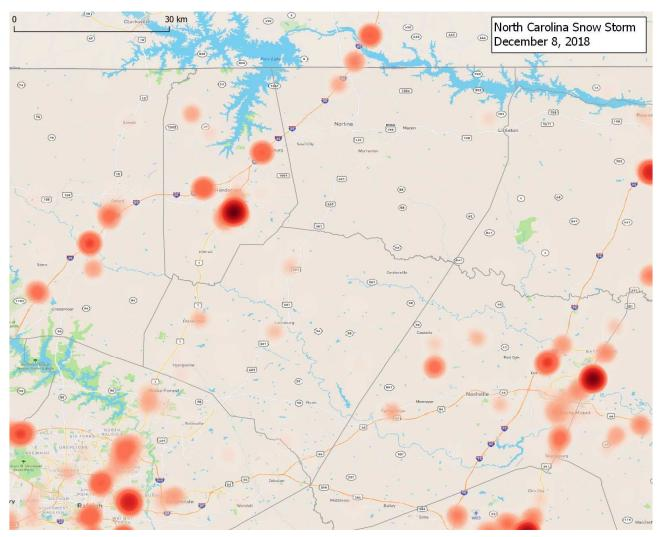


Figure B.35 Stopped Truck Clusters, During Snowstorm (North of Raleigh) December 8, 2018

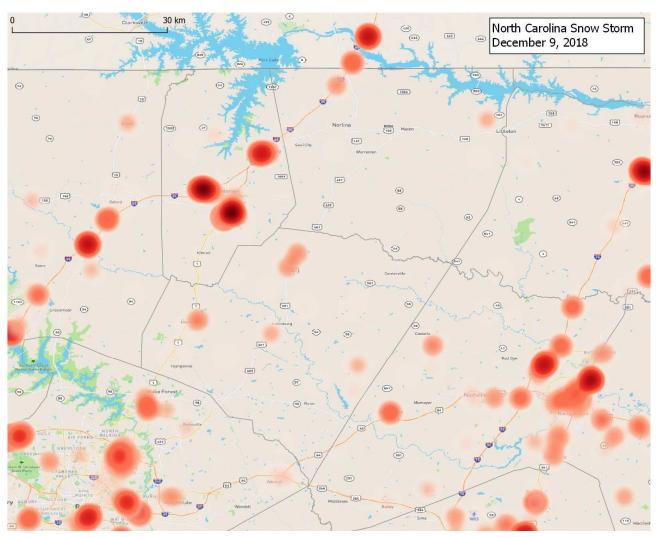


Figure B.36 Stopped Truck Clusters, During Snowstorm (North of Raleigh) December 9, 2018

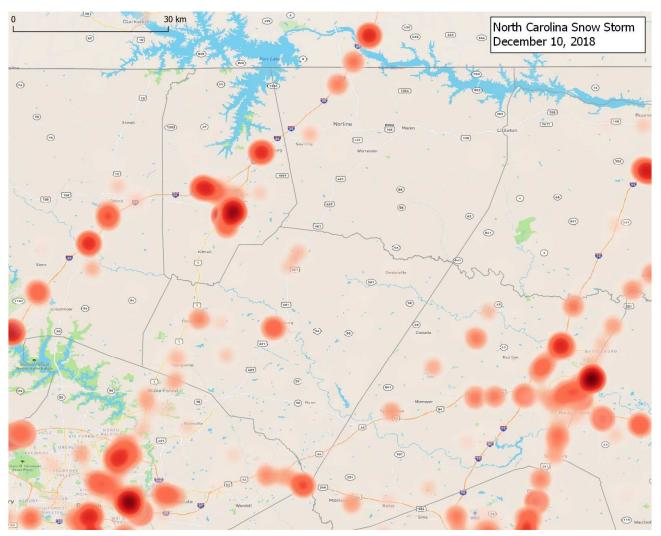


Figure B.37 Stopped Truck Clusters, During Snowstorm (North of Raleigh) December 10, 2018

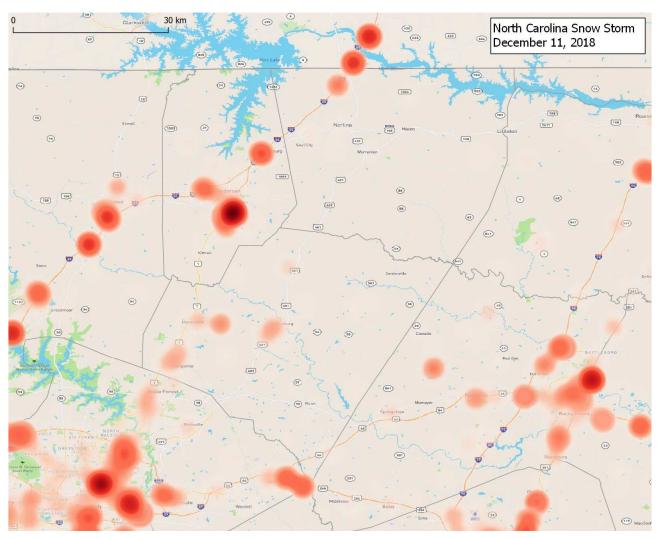


Figure B.38 Stopped Truck Clusters, Post Snowstorm (North of Raleigh) December 11, 2018

Appendix C. New or Expanded Use of NCDOT Right-of-Way Aerial Images

Note that for all aerial images in this appendix, the following color legend applies:

- Yellow—Existing truck parking area.
- Blue—Existing recreational vehicle/car with trailer parking.
- Red—Potential area for new truck parking.

All images are sourced from Google Earth.

C.1 I-26 Corridor Assessment

Figure C.1 I-26 EB Welcome Center Madison County



Figure C.2 I-26 WB Scenic Overlook Madison County



Figure C.3 I-26 at SR 2207 N Buncombe School Rd, Buncombe County




Figure C.4 I-26 at NC 251 Broadway Street, Buncombe County



Figure C.5 I-26 at NC 191 Brevard Rd/SR 3651 (Shelburne Rd), Buncombe County



Figure C.6 I-26 at NC 191 Brevard Rd, Buncombe County



Note: Location was considered for loop quadrant lots but due to cross-street geometry, terrain, and traffic volumes location was deemed not feasible.

Figure C.7 I-26 at Weigh Station Henderson County



Figure C.8DOT Storage YardHenderson County



Note: Location considered for conversion to truck parking although access back to I-26 would be difficult.

Figure C.9 I-26 at SR 1142 Holbert Cove Rd, Polk County



Figure C.10 I-26 WB Welcome Center Polk County



C.2 I-85 Corridor Assessment

Figure C.11 I-85 SB Welcome Center

Warren County



Figure C.12 I-85 at SR 1210 Oine Rd, Warren County



Figure C.13 I-85 at U.S. 1/158 Flemingtown Rd, Vance County



Figure C.14 I-85 at SR 1319 Satterwhite Point Rd, Vance County



Figure C.15 I-85 at SR 1126 Poplar Creek Rd, Vance County



Figure C.16 I-85 at Granville Rest Area Granville County



Figure C.17 I-85 at SR 1103 Gate #2 Road, Granville County



Figure C.18 I-85 at SR 1637 Redwood Rd, Durham County



Figure C.19 I-85 at NC 86 Orange County



Figure C.20 I-85 Weigh Station Orange County Orange County



Figure C.21 I-85 at SR 1114 Buckhorn Rd, Orange County



Figure C.22 I-85 Alamance Rest Area Alamance County



Figure C.23 I-85 at SR 3056

Rock Creek Dairy Rd, Guilford County



Figure C.24 I-85 at SR 1005 Alamance Church Rd, Guilford County



Figure C.25 I-85 at SR 1547 Finch Farm Rd, Randolph County



Figure C.26 I-85 at SR 2085 Lake Rd, Davidson County



Cambridge Systematics, Inc. C-14	

Figure C.27 I-85 SB Davidson Rest Area Davidson County



Figure C.28 I-85 NB Davidson Rest Area Davidson County



Figure C.29 I-85 at NC 8 Cotton Grove Rd, Davidson County



Figure C.30 I-85 at NC 47 Hargrave Rd, Davidson County





Figure C.31 I-85 at SR 3159 Belmont Rd, Davidson County



Note: Loop quadrants were looked at for potential truck parking however due to concrete median and cross-street geometry it would be difficult.

Figure C.32 I-85 at SR 2120 Long Ferry Rd, Rowan County



Figure C.33 I-85 at SR 1500 Webb Rd, Rowan County



Figure C.34 I-85 at Old Beatty Ford Rd Relocation Rowan County



Note: Interchange currently being built (i-3804) which could accommodate truck lots in the loops postconstruction.

Cambridge Systematics, Inc. C-18

Figure C.35 I-85 at SR 2126 Copperfield Blvd, Cabarrus County



Figure C.36 I-85 SB Cabarrus Rest Area Cabarrus County



Figure C.37 I-85 NB Cabarrus Rest Area Cabarrus County



Figure C.38 I-85 Weigh Station Mecklenburg County Mecklenburg County



Figure C.39 I-85 NB Weigh Station Gaston County Gaston County




Figure C.40 I-85 at NC 161 York Rd, Cleveland County



Figure C.41 I-85 SB North of SR 2305 Dixon School Rd, Cleveland County



Figure C.42 I-85 NB Welcome Center Cleveland County



Figure C.43 I-85 at NC 216

Battleground Rd, Cleveland County

